



Australian Government

Australian Greenhouse Office

Australia's National Carbon Accounting System

Dr Gary Richards Director and Principal Scientist







Government Commitment



- The Australian Government has committed to a 10 year, 3 phase, ~\$35M program for a national, comprehensive (all pools, gases and processes) and integrated (mass balance, process driven) capability to:
 - account for all land based emissions (C & N)
 - singular multi-scale (bottom-up) project to national
 - sub-hectare monthly reporting
 - provide projections and scenario capability



Ten Year 3 Stage Plan



- Phase 1 (1998-2002)
 - Establish comprehensive framework
 - Provide Land Use Change 1990 baseline primarily CO2
- Transitional (2002-2004)
 - Consolidate Phase 1
 - Development Activities for Phase 2 (particularly n-cycle)
- Phase 2 (2004-2008)
 - Develop comprehensive capability (all pools, gases and activities)
 - Public tools and data dissemination



Key Characteristics



- Centralised and integrated national programs to support a spatially based, mass balance process model (FullCAM)
 - Based around CO2Fix, RothC, Gendec, Century, 3PG, Gorcam, Boundary Line, Palisade @Risk
- Founded on key national datasets
 - 13 Landsat coverages 1972-2004
 - Monthly climate surfaces
 - Physical inventories
 - Land management, land use data



Implementation



- Critical mass and coordination
 - Remote sensing at < 20% of benchmark costs
 - Structured programs for verification, continuous improvement and uncertainty management
- Systems of relationships for data and human resources
- Focus on extending applications and therefore partnerships
- Public accessibility to support individual action



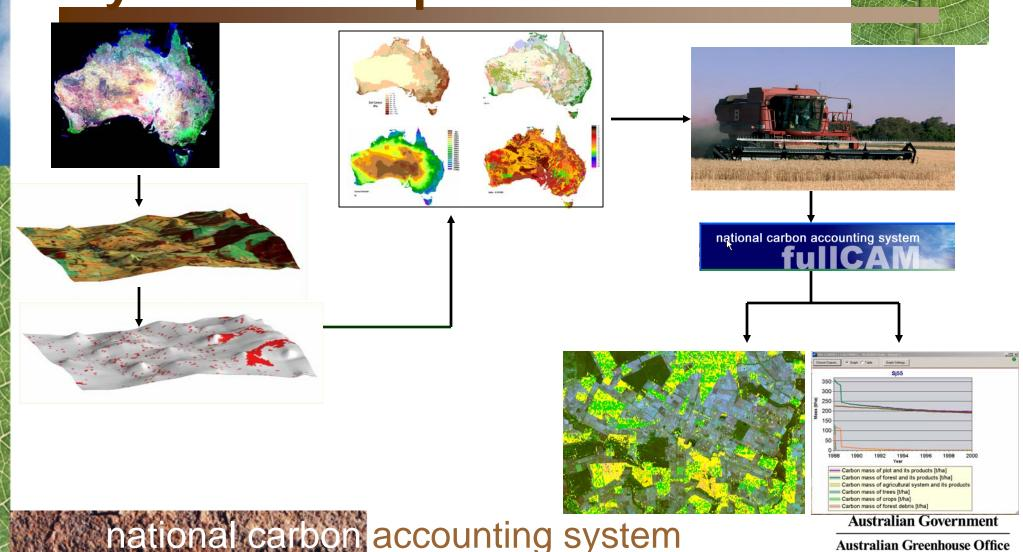
Barriers



- Data availability
- Model capability
- Systems and business models
- Skills technical and administrative
- Governance issues largely around whole of government support and usage



National Carbon Accounting System – the process



Australian Greenhouse Office

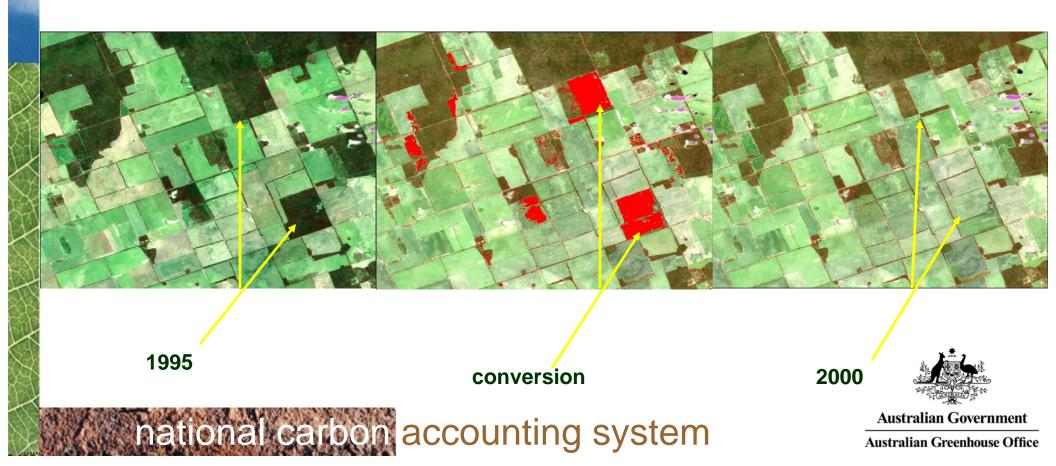
Time Series Change (02 backdrop)





Forest Conversion

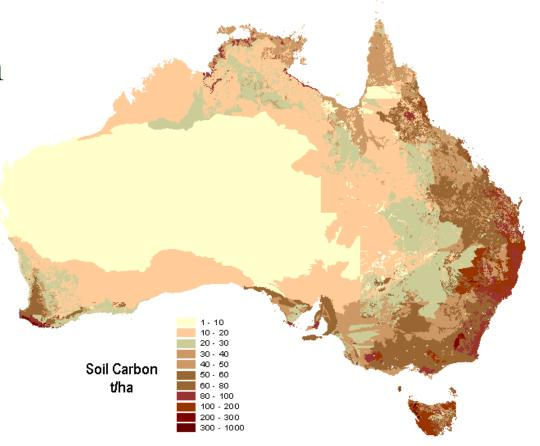




Resource Inventory (eg Soil Carbon)

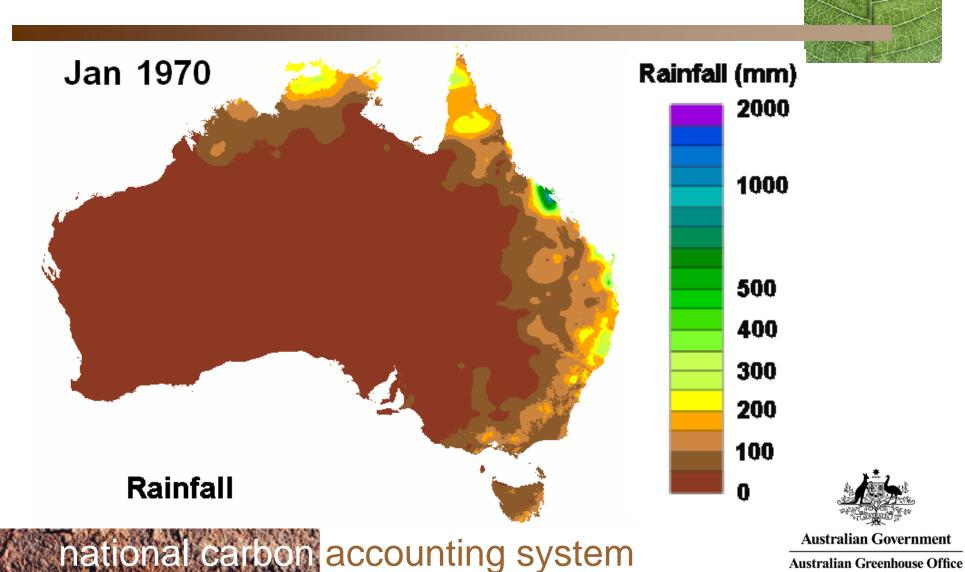


Initial Soil C inventory from available data

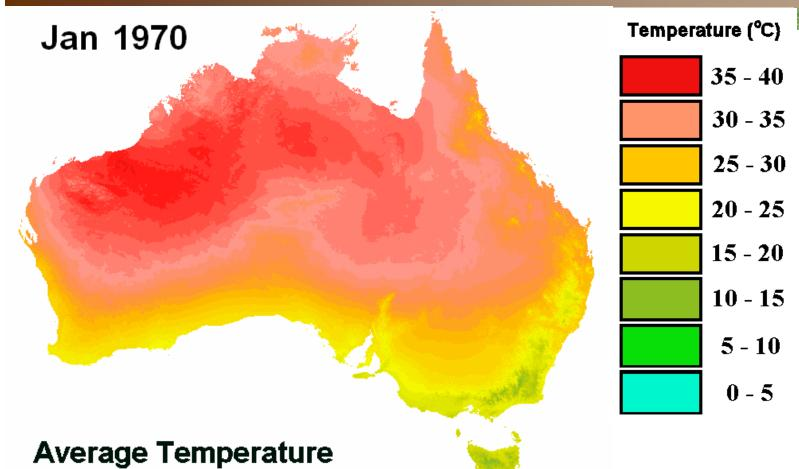




Climate (eg Rainfall)



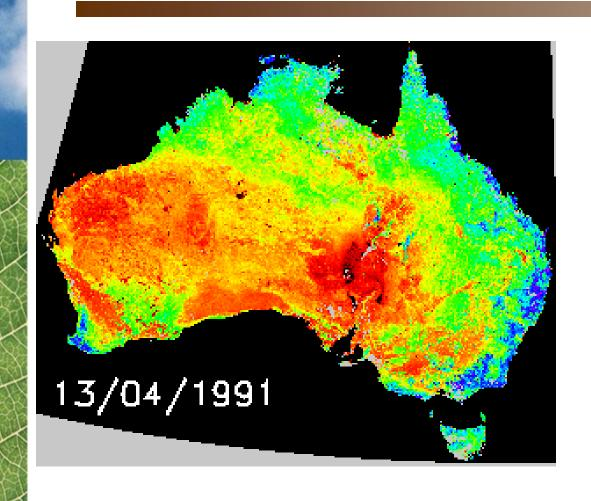
Average Temperature

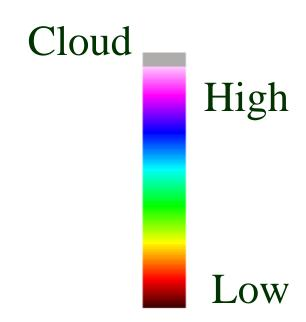




NDVI





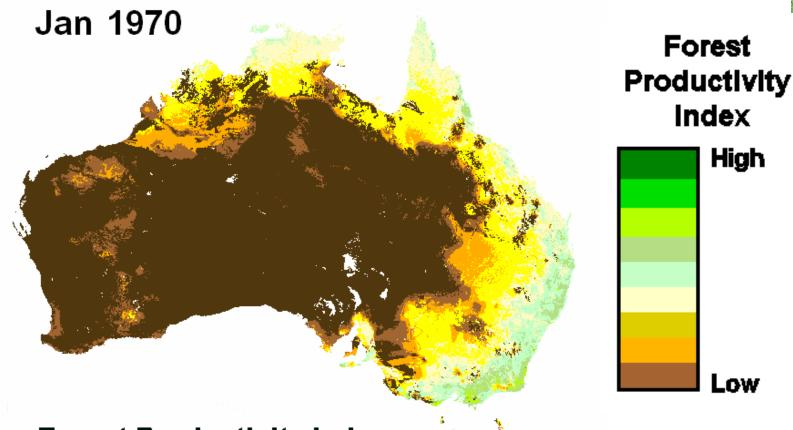


national carbon accounting system



Model subroutines (eg Forest Productivity Index)





Forest Productivity Index



Australian Government

Australian Greenhouse Office

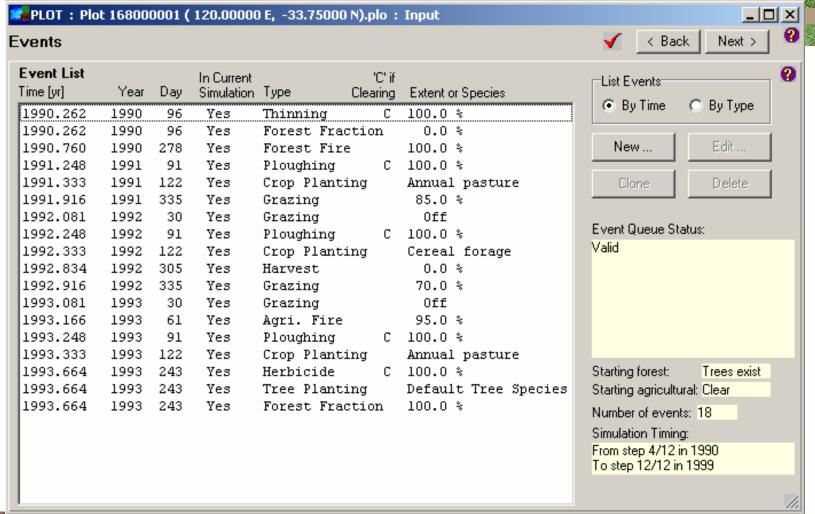
Land Use



- Currently by regional survey of agricultural and forestry management practices – mapped to soil types
- Proposed move from regional survey to spatially relevant 'mapping' using historic (remote sensing) AVHRR and current MODIS data



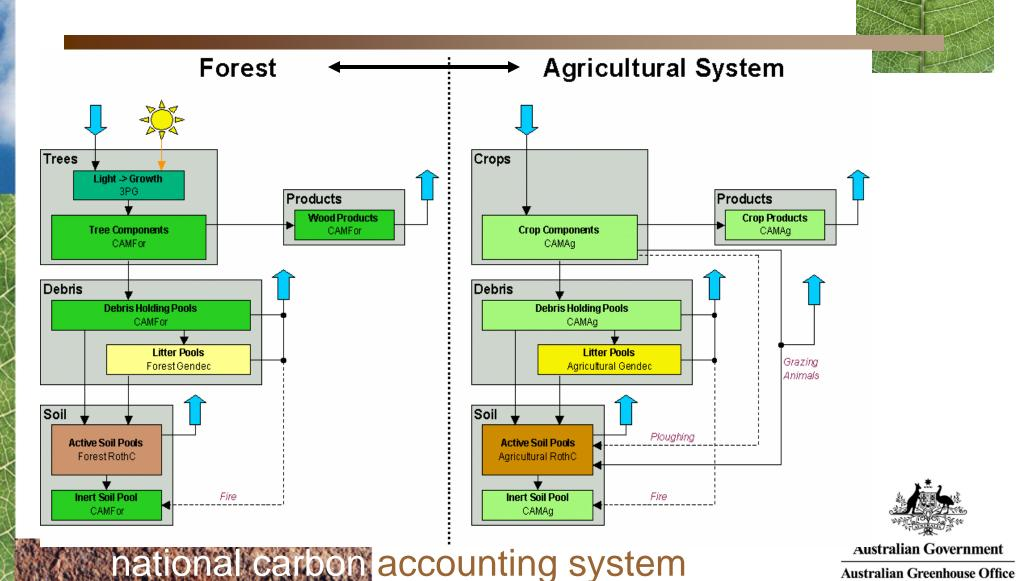
Land Use & Management





Australian Government

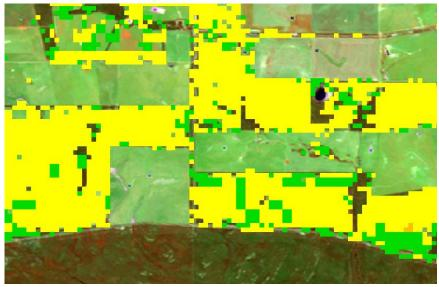
FullCAM Model



Carbon Stock Change Output









Verification Principles

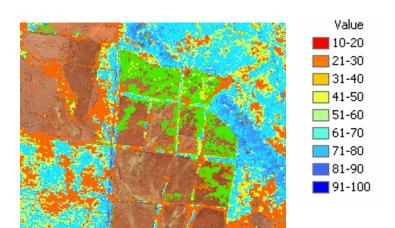


- Physically measurable
- Transparent and visible
- Contribute to continuous improvement
- Progressively reduce uncertainty
- Provide input to sensitivity analysis
- Top-down & bottom-up



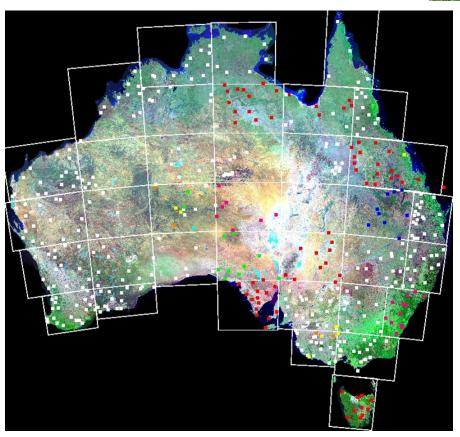
Remote Sensing - Verification













Australian Government

national carbon accounting system

Australian Greenhouse Office

Biomass Verification

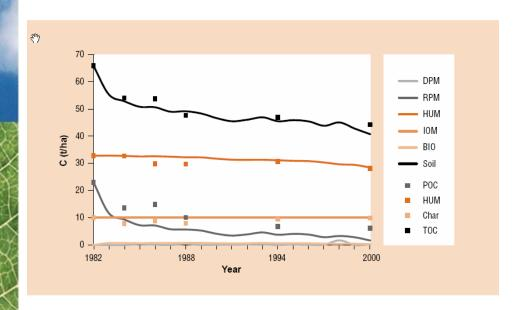


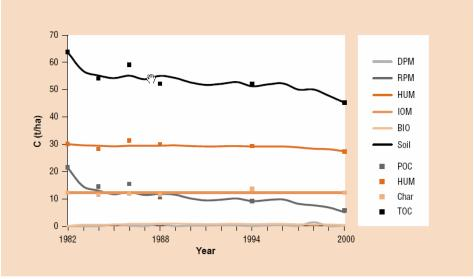




Soil Model Verification









Current Developments

- a non-CO2 national account coupled to current carbon accounts
- provide a publicly available carbon accounting toolbox representing full NCAS capability
- further develop the Image Viewer product as the primary vehicle for general dissemination of NCAS data; and provide ready access to the NCAS data library
- integrate carbon accounting and economic scenarios to provide a sound biophysical and economic basis for greenhouse emissions projections
- review, maintain and enhance system hardware and software capability and systematize and catalogue the recording and access to data holdings



Product Releases



- Base natural resource and satellite data via Geoscience Australia
- In 2005 (March):
 - NCAT
 - FullCAM model and webserver and database access to the NCAS data holdings
 - NCAS Technical support documentation in a searchable format
 - Image Viewer vers. 2.0
 - 13 time series of satellite data 1972-2004
 - Select spatial data
 - Regionalised statistics (natural resource and economic)

