

# **Catalog of New York City Subway Maps**

Peter B. Lloyd, V2.12, February 21st, 2018

# **Contents:**

- 0. Preamble
- 1. Z-Card® subway maps
- 2. Pocket subway maps
- 3. Car subway maps
- 4. Station subway maps
- 5. Subway maps of other forms
- 6. Subway maps of unknown usage
- 7. Regional transit maps
- 8. End notes
  - 8.1 Design attribution
  - 8.2 Rumor of the 1939 joint edition
- 9. References

The main sets of maps (Z-Card® maps, pocket maps, car maps, and station maps) are each divided into historical series (except Z-Card® maps exist only from 1997):

Series: IRT (1918-1942) Series: BMT (1924-1942) Series: IND (1931-1942)

- sub-series: Franklin Bank (1931-1937) - pocket maps only

Series: Hagstrom (1943-1956)

Series: Voorhies (1954-1958) – pocket maps only

Series: Salomon (1958-1969)

sub-series: D'Adamo (1967-1969)

Series: Vignelli (1972-1978) Series: Tauranac (1979-1997) Series: Jenkins (1985-1997) Series: Gordanier (1998-)

Series: Vignelli redux (2008-) – Z-Card® maps and poster maps only

# 0. Preamble

This catalog aims to document all published official maps of the New York City subway system. It is a personal project of Peter B. Lloyd. I am not employed by the Metropolitan Transportation Authority (MTA) or the New York Transit Museum (TM), and any opinions or beliefs stated here are my own. I am deeply indebted to many people who have shared information with me, and I appreciate especially the assistance of the MTA and TM. All errors are my responsibility, so please let me know if you find any: peter@peterblloyd.com.

# 0.1 Sources:

Large	collections examined
TM	New York Transit Museum Archives (http://nytm.pastperfectonline.com/)
	Database extract June 1, 2016.
LF	Larry Fendrick ('xtimx' on SubChat), private collection (http://subway.com.ru/maps.htm)
TF	Tim Fredricksen, private collection
SP	Shaul Picker ('Union Tpike' on SubChat), private collection
	(https://en.wikipedia.org/wiki/User:Kew_Gardens_613/Transit_Memorabilia#NYC_Subway_Map)
PL	Peter B. Lloyd, private collection
Smalle	er institutional collections referenced
NYPL	New York Public Library, Map Room, 5 <sup>th</sup> Avenue Branch, NY (http://catalog.nypl.org/)
NYSL	New York State Library, NY (https://nysl.nysed.gov/)
LoC	Library of Congress, DC (https://www.loc.gov/search/)
AGS	American Geographical Society, NY
PUL	Princeton University Library, NJ (http://library.princeton.edu/find/all)
UCL	University of Chicago Library, IL (https://catalog.lib.uchicago.edu/vufind/Search/)
MoMA	Museum of Modern Art, New York City, NY
VA	Vignelli Archives, Rochester Institute of Technology, NY
NYHS	The New-York Historical Society (http://dlib.nyu.edu/findingaids/html/nyhs/weindorf/)
	Arthur Weindorf Subway Collection, PR 127, Department of Prints, Photographs, and Architectural
	Collections
Smalle	er personal collections referenced
TG	Todd Glickman (http://web.mit.edu/glickman/www/submaps.htm)
JP	Jim Poulos, Mapping the BMT, 1924-1939, privately published (2010)
MR	Max Roberts, private collection
JR	John Rofrano, private collection
CS	Charlie Sokol, private collection
PMG	Philip M. Goldstein, private collection
Map s	ources
AZ	Annette Zaner, donation to TM
BC	Ben Chiaro, donation to TM
BHS	Brooklyn Historical Society, donation to TM
BLM	Bernhard L. Mecke, donation to TM
BM	Brian Merlis, sale to PL
CG	Chuck Gordanier, donation to PL
CMK	Charlotte & Mel Kamenir, sale to TM
CR	Christopher Raley, donation to TM
CS	Carey Stumm, donation to TM
DL	David Lippman, donation to TM
FA	Fred Alexander, donation to TM
GHA	Geoffrey H. Arnold, donation to TM + PL
HBC	Harcourt and Bette Carrington, donation to TM
HD	Hugh Dunne, posthumous estate sale to BM, thence to PL
HL	Harold Wright, donation to TM and GHA
JP	Joanne Polster in Memory of Max Albert Polster
JT	Junnko Tozaki, donation to TM
JW	Julien Wolfe, donation to TM
KCB	Katie Courtice Basquin, donation to TM
MD	Mrs Mabel Davidson, donation to NYHS
MH	Mayer Horn, donation to TM
MR	Miriam Rothberg, donation to TM
NW	Neil Wotherspoon, donation to TM

RCC	Richard C Carpenter, donation to TM
RD	R. Raleigh D'Adamo, donation to PL
RGJ	Richard Greene, Jr, donation to TM
RI	Robert Illing, donation to TM
RS	Richard Schulman, donation to TM
RU	Russell Ubele, donation to TM
SR	Steven Rappaport, donation to TM
SJV	Squire Joseph Vickers (1872-1947), donation to TM
WJJ	William J. Jones (son of cartoonist "Oppy") and Margaritta J. Friday, donation to TM

<sup>&</sup>quot;Smaller" and "larger" in the above table refers to the holding of NYC subway maps, not to the size of the institution.

# 0.2 Explanatory notes

**Dating:** I have tried to give the date of issue of each map, or at least the best approximation to it. Where possible, I have used the printed date; otherwise I have used other information to infer a date. Normally a map will have been designed, and printed, at an earlier date – and I have used those dates if I cannot get a date of issue. The Hagstrom dating code was provided by Gregory Christiano, a former employee of Hagstrom Map Co. (http://www.myrecollection.com/christianog/hagstromcode.html).

**Size:** Unless otherwise stated, the physical sizes of the maps are measurements taken by me. In some series there seems to be a random variation of up to 1/8 inch in the size of the paper. Therefore I have given an average to the nearest quarter of an inch. If the size given in the TM catalog differs by more than ½ inch from my own measurement, I have flagged it in red.

**Design:** The ascription of designer is often based on my continuing research: you will find some of this information in my book *Vignelli: Transit Maps* (RIT Press, 2012) and the rest in the forthcoming self-published volumes.

**Holdings:** Where a map is known to be held in by the TM, the object codes for their specimens are listed. Likewise where reference numbers are known for holdings in other institutions, such as the NYPL. Gaps in my collection are highlighted in <a href="yellow">yellow</a>, and those of the TM are highlighted in <a href="blue">blue</a>. If you have spare copies of these missing maps that you wish to let go of, please let me know.

**Series:** The titles of the *Series* of the maps are for convenience only and have no official standing and are not ascriptions of design credit. I have named each Series after the company or individual that can be considered to have initiated the series. Ditto for the *Sub-Series*.

**Provenance**, or curatorial history, is only briefly indicated. Where a map is known to have been donated or sold by someone, the donor is indicated by a 'map source' (see list above).

# Copyright

- Except where stated otherwise, all images of maps are © Metropolitan Transportation Authority. Used with permission. They cannot be used elsewhere without the permission of the MTA.
- Except where stated otherwise, all images are scans by me from my personal collection.
- This collation of information is © Peter B. Lloyd. Permission is granted to reproduce this textual information on the strict condition that the source is clearly stated as "Peter B. Lloyd."
- For the removal of doubt, most of the specific data in this document are in the public domain: material published in print or on the internet, or available for inspection by researchers at public institutions. Some material is in private hands, or is derived from interviews and correspondence conducted by Peter B. Lloyd. Copyright is asserted for the discovery and collation of data, not for the individual data themselves.

# Corrigenda

- This is an incomplete and imperfect work-in-progress. Corrections, additions, and updates are welcomed.
- Updates will be issued on an irregular basis.

# Sources of data

- In the right-hand column is a statement of known holdings of the maps. The abbreviations used are listed above.
- Maps that are currently in my collection are labelled "PL:Y (ex eBay)" (or, if formerly in my collection but now I have only a high-resolution scan, PL:S). In these cases, the details about the map are based on inspection of that specimen. Otherwise the information is based on the other stated collections. For example, "NYPL:Y | PL:N" means that I don't have the map and the information is taken from the NYPL's web site or from inspection of their map specimen.

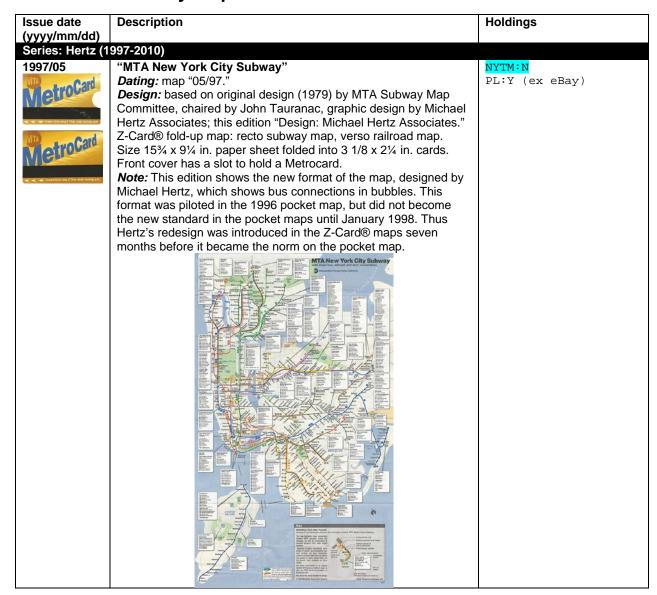
# **New York Transit Museum**

Housed in a historic 1936 IND subway station in Brooklyn Heights, and easily accessible by subway, the New York Transit Museum is the largest museum in the United States devoted to urban public transportation history, and one of the premier institutions of its kind in the world. The Museum explores the development of the greater New York metropolitan region through the presentation of exhibitions, tours, educational programs and workshops dealing with the cultural, social, and technological history of public transportation. Go to <a href="www.mta.info">www.mta.info</a> for details of current exhibits and programs, or to shop at the Museum's online store. *Note:* this project is indebted to the Museum but is independent of it.

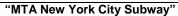
# **Funding**

• This project (the catalog and the books) is funded out of my own pocket, so if you buy my books when I self-publish them, you will be helping to keep this thing going. Buying my book *Vignelli: Transit Maps* will help RIT, but not me!

# 1. Z-Card ® subway maps



# 1998/09 MetroCard MetroCard



**Dating:** map "09/98."

**Design:** based on original design (1979) by MTA Subway Map Committee, chaired by John Tauranac, graphic design by Michael Hertz Associates; this edition "Design: Michael Hertz Associates." Z-Card® fold-up map: recto subway map, verso railroad map. Size 15¾ x 9¼ in. paper sheet folded into 3 1/8 x 2¼ in. cards. Front cover has slot to hold a Metrocard.



#### NYTM:N

PL:Y (ex eBay)

# 1999/09





"MTA New York City Subway"

Dating: map "09/99."

**Design:** based on original design (1979) by MTA Subway Map Committee, chaired by John Tauranac, graphic design by Michael Hertz Associates; this edition "Design: Michael Hertz Associates." Z-Card® fold-up map: recto subway map, verso railroad map. Size 15¾ x 9¼ in. paper sheet folded into 3 1/8 x 2¼ in. cards. Front cover has slot to hold a Metrocard.

#### NYTM:N

PL:Y (ex eBay)

# 2000/08



troCard

"MTA New York City Subway"

Dating: map "08/00."

**Design:** based on original design (1979) by MTA Subway Map Committee, chaired by John Tauranac, graphic design by Michael Hertz Associates; this edition "Design: Michael Hertz Associates." Z-Card® fold-up map: recto subway map, verso railroad map. Size 15¾ x 9¼ in. paper sheet folded into 3 1/8 x 2¼ in. cards. Front cover has slot to hold a Metrocard.

# NYTM:N

PL:Y (ex eBay)

#### 2002/12





"MTA New York City Subway"

**Dating:** map "12/02."

**Design:** has 12/02. **Design:** based on original design (1979) by MTA Subway Map Committee, chaired by John Tauranac, graphic design by Michael Hertz Associates; this edition "Design: Michael Hertz Associates." Z-Card® fold-up map: recto subway map, verso railroad map. Size 15¾ x 9¼ in. paper sheet folded into 3 1/8 x 2¼ in. cards. Front cover has slot to hold a Metrocard.

**Note:** In December 2001, the MTA created the post of Director of Security following the 9/11 attack; the following year, he commissioned Allen Kay for a slogan, and in late 2002 the MTA introduced Kay's message, "If you see something, say something" [ref.16,17]. From this edition forwards, the Z-Card® map has this slogan on the reverse cover (except the centennial edition of 2004).

#### NYTM:N

PL:Y (ex eBay)

2004/02	"MTA New York City Subway"	PMG:Y
	<b>Dating:</b> map "09/02."	
	Design: based on original design (1979) by MTA Subway Map	
	Committee, chaired by John Tauranac, graphic design by Michael	
	Hertz Associates; this edition "Design: Michael Hertz Associates."	
	Z-Card® fold-up map: recto subway map, verso "New Subway	
	Service BDMNQRW" (colored subway line bullets).	
	Size 15¾ x 9¼ in. paper sheet folded into 3 1/8 x 2¼ in. cards.	
	Front cover has slot to hold a Metrocard.	
222112	Back cover centennial ad.	
2004/05	"MTA New York City Subway"	PMG:Y
	<b>Dating:</b> map "09/02."	
	<b>Design:</b> based on original design (1979) by MTA Subway Map	
	Committee, chaired by John Tauranac, graphic design by Michael	
	Hertz Associates; this edition "Design: Michael Hertz Associates."	
	Z-Card® fold-up map: recto subway map, verso: dark blue with	
	white text "Now That's HIP" (advertisement for Health Insurance	
	Plan hipusa.com).	
	Size 15 <sup>3</sup> / <sub>4</sub> x 9 <sup>1</sup> / <sub>4</sub> in. paper sheet folded into 3 1/8 x 2 <sup>1</sup> / <sub>4</sub> in. cards. Front cover has slot to hold a Metrocard.	
	Back cover centennial ad.	
2004/09	"MTA New York City Subway"	NYTM:N
	Dating: map "09/04."	PL:Y (ex eBay)
MetroCard	<b>Design:</b> based on original design (1979) by MTA Subway Map	IIII (CR CDay)
Men	Committee, chaired by John Tauranac, graphic design by Michael	
✓ ✓ Install this war #20th side letting your	Hertz Associates; this edition "Design: Michael Hertz Associates."	
	Z-Card® fold-up map: recto subway map, verso reproduction of	
TOTAL CONTINUES	1901 subway map.	
PROGRESS IN MOTION	Size 15¾ x 9¼ in. paper sheet folded into 3 1/8 x 2¼ in. cards.	
COMMENDATINE CONTEMENT HAP	Front cover has slot to hold a Metrocard.	
	Back cover centennial ad.	
2007/11	"MTA New York City Subway"	NYTM:N
MetroCard	<b>Dating:</b> map "11/07."	PL:Y (ex eBay)
Metroval	Design: based on original design (1979) by MTA Subway Map	
	Committee, chaired by John Tauranac, graphic design by Michael	
<ul> <li>ment this way / This are those post</li> </ul>	Hertz Associates; this edition "Design: Michael Hertz Associates."	
IF YOU SEE SOMETHING,	Z-Card® fold-up map: recto subway map, verso railroad map.	
SAY SOMETHING. We've counting on corryone.	Size 15¾ x 9¼ in. paper sheet folded into 3 1/8 x 2¼ in. cards.	
1488-NYC-6-07K	Front cover has slot to hold a Metrocard.	
Description 6	From sever has slot to held a Monoscia.	

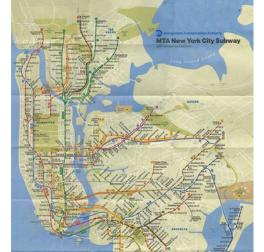
# 2010/11

# "MTA New York City Subway"

**Dating:** map "11/10."

Design: based on original design (1979) by MTA Subway Map Committee, chaired by John Tauranac, graphic design by Michael Hertz Associates; redesign by Chuck Gordanier.

Z-Card® fold-up map: recto subway map, verso railroad map. Size 15¾ x 9¼ in. paper sheet folded into 3 1/8 x 2¼ in. cards. Front cover has slot to hold a Metrocard.



# NYTM:N

PL:Y (ex eBay)

# 2011/10



"MTA New York City Subway"

**Dating:** map "10/11." **Design:** based on original design (1979) by MTA Subway Map Committee, chaired by John Tauranac, graphic design by Michael

Hertz Associates; redesign by Chuck Gordanier. Z-Card® fold-up map: recto subway map, verso railroad map. Size  $15\frac{3}{4}$  x  $9\frac{1}{4}$  in. paper sheet folded into  $3\frac{1}{8}$  x  $2\frac{1}{4}$  in. cards. Front cover has slot to hold a Metrocard.

Series: Vignelli redux (2014-)

NYTM:N
PL:Y (ex eBay)

# 2014/02





"Super Bowl XLVIII Pocket Guide - Regional Transit Diagram, 2014"

**Dating:** cover "2014."

**Design:** Waterhouse Cifuentes Design (designer Yoshiki Waterhouse); project conceived & directed by Chuck Gordanier (MTA).

Recto: "Regional Transit Diagram," verso: floor plan of Penn Station.

Z-Card® fold-up map.

**Size:** 11½ x 22 in., folding to 4 x 2 ¾ in.

**Notes:** First ever cross-state transit map (NJ+NY). First MTA-

issued printed map in the Vignelli style since 1978.



NYTM:Y 2014.14.1 2014.14.2 2014.14.3 2014.14.4 2014.14.5 LF:N

PL:Y (ex CG)



# "Welcome to Penn Station New York"

Dating: map "© 2015"; December 2015 [ref.18].

**Design:** Waterhouse Cifuentes Design (designer Yoshiki Waterhouse); project conceived & directed by Chuck Gordanier

[ref.19]. Recto: "Regional Transit Diagram," verso: floor plan of Penn Station, with safety advice.

Format: Z-Card® fold-up map.

Size: 111/4 x 22 in., folding to 4 x 2 3/4 in.

**Note**: This is an update of the Super Bowl 2014 Z-card® map, minus the Super Bowl items. The official reason for the map was to promote safety in Penn Station. The same map sheet was issued in six decoratively colored covers, proposed by Waterhouse.



NYTM:Y 2016.9 (2 specimens of each color)

Out France Committee	
(a) Red cover	NYTM:Y
	PL:Y (ex CG)
(b) Blue cover	NYTM:Y
	PL:Y (ex CG)
(c) Orange cover	NYTM:Y
	PL:Y (ex CG)
(d) Yellow cover	NYTM:Y
	PL:Y (ex CG)
(e) Green cover	NYTM:Y
	PL:Y (ex CG)
(f) Purple cover	NYTM:Y
	PL:Y (ex CG)

# 2. Pocket subway maps

Issue date	Description	Holdings
(yyyy/mm/dd)	40.4043\	
Series: IRT (19 1918/08/03	"How to get up and down town on the West Side Subway    East Side Subway"  Dating: No printed date; but the text refers to the new 42 <sup>nd</sup> Street Shuttle, which opened on August 3, 1918.  Format: Two-sided leaflet with simplified maps of the West-Side and East-Side branches of the IRT. Black and white.  Size: 7½ x 8.5 in.  Note: Both maps have north at the bottom, south at the top.	NYTM:N LF:N PL:Y (ex eBay)
	Single and significant and sig	
1924 ?	<ul> <li>"Routes of the Interborough Rapid Transit Co." It is not known whether the IRT issued a pocket map in 1924. The following circumstantial information may be of interest: <ul> <li>It is known that a design existed in that year as the Library of Congress has a specimen of a car map of the same title, dated March 17, 1924, 28¾ x 17 in. This matches the size of the map display (29 x 17 in.) on the IRT Lo-V cars, which were in use from 1917. The design is almost the same as that of the 1925 pocket map. So, the IRT could have printed this as a pocket map. But did they?</li> <li>John Tauranac's survey of transit maps at NYPL revealed two maps with the above title, dated 1924, size unknown.</li> <li>A 1925 poster by Ivy Lee advertising free pocket maps indicates that 1925 maps might have been the first [ref.14].</li> </ul> </li> </ul>	NYTM:N LF:N PL:N
1925/03/01	"Routes of the Interborough Rapid Transit Co."  Dating: verso heading "March 1st, 1925," map bottom right corner "3/1/25."  Verso: tables of "Distance and running time between stations."  Size: 18¼ x 11¾ in (TM).	NYTM:Y 2010.29.147 (ex RCC) LF:Y PL:N

# 1925/04/06 "Routes of the Interborough Rapid Transit Co." NYTM:N Dating: verso heading "April 6th, 1925" but map has "3/1/25" in LF:Y bottom right corner, which suggests that the map itself did not change PL:S (scan only) from March 1st. Design: "H.L.S." and "J.W.G." near bottom right corner; "Ohman Map Co. Inc., 258 Broadway N.Y." below bottom left corner. (J.W.G might be John William Grolz?). Verso: tables of "Distance and running time between stations." Size: 18 x 12 in. Notes: "Flushing Creek" name included; 34th Street Elevated spur from 2<sup>nd</sup> & 3<sup>rd</sup> Avenues to the East River Ferry is still shown. 1927/05/02 "Routes of the Interborough Rapid Transit Co." NYTM:N Dating: verso heading "May 2nd, 1927." LF:Y Design: "H.L.S." and "J.W.G." near bottom right corner; "Ohman Map PL:Y Co. Inc., 258 Broadway N.Y." below bottom left corner. Verso: tables of "Distance and running time between stations." Map details: "Flushing Creek" name omitted; 34th Street Elevated spur from 2<sup>nd</sup> & 3<sup>rd</sup> Avenues to the East River Ferry is gone (which is puzzling because it did not close until July 14, 1930, as reported in the New York Times the next day). **Size:** 18 x 12 in. 1928 "Routes of the Interborough Rapid Transit Co." LF:Y PL:N Dating: Fendrick labels it "1928" Size: 201/2 x 14 in. (LF implied). 1928/05/01 "Routes of the Interborough Rapid Transit Company" NYTM:Y 1998.8.2 (ex SJV) Seemingly a black-and-white map following the same design as the regular IRT pocket maps. TM catalog says: "photomechanical PL:N reproduction mounted on linen, with graphite and orange pencil notations indicating route and section numbers and yard locations ~ 05/01/1928" from the estate of Squire Vickers. The Velodrome still shown, confirming its date before 1930. This is probably a copy of the same map that LF lists but I would need to see them both to judge. Size: 201/2 x 14 in. (TM)

# 1930/12/01

Apple Transit Co.
Tree Betwee States.

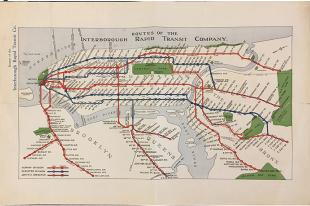
Tree Betwee

"Routes of the Interborough Rapid Transit Co."

Dating: verso heading "December 1st, 1930."

**Verso:** tables of "Distance and running time between stations." **Notes:** 

- Map redrawn with many small changes: "Flushing River" name added; several road names have been added in very small lettering where a rapid transit line runs along a road: mainline railroad terminals are left blank rather than shaded in.
- Bronx velodrome is still shown, although it was burned down on August 4, 1930.



Photograph by Tim Fredricksen

# 1931 [no cover]

"Routes of the Interborough Rapid Transit Co."

**Dating:** Estimate of Spring or Summer 1931 as the velodrome has gone (burned down on August 4, 1930, but still appearing in the edition of December 1930) but the George Washington Bridge has not yet arrived (opened Fall 1931).

Verso: blank Size: 18 x 12 in. Note:

- The map itself is identical to the edition of December 1930 except for removal of velodrome.
- This map has a triple vertical fold, arranged asymmetrically (i.e. the three panels get smaller from left to right) and left-hand margin is trimmed. This strongly indicates that this specimen was disbound from a book. (The excellent condition of the paper is consistent with its having been protected within the pages of a book for much of its life.) It is therefore only hypothetical whether this design was actually issued also as a pocket map.



TF:Y

NYTM:N

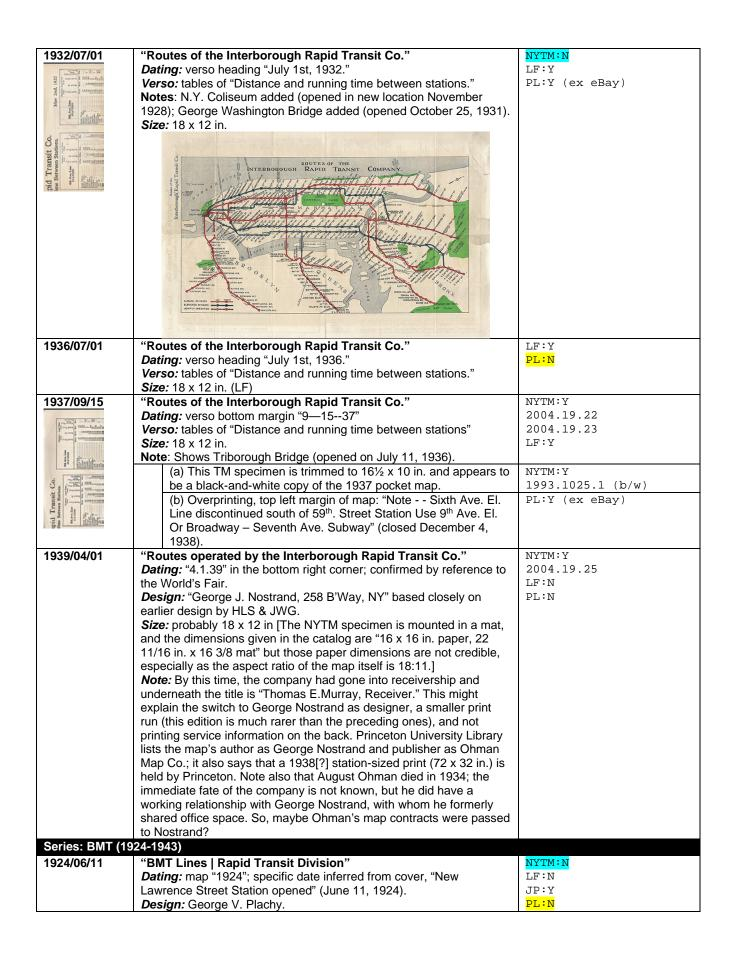
LF:N

PL:N

NYTM:N

LF:N

PL:Y (ex eBay)



1924/06/24  Special Convention Edition  MAP and OUIDE  Rapid Trainel Declara  All Pains of Imperiment  Renders, Company, Manchese  DORECT SERVICE  MARSHOR SQUARE CANDER  CONTINUE TO THE CONT	"BMT Lines   Rapid Transit Division"  Dating: map "1924"; specific date inferred from cover, "Convention" (assumed to refer to the Democratic National Convention, Madison Square Garden, June 24 to July 9, 1924). Cover: "Special Convention Edition"; map: cartouche "To and from the Convention ~ Madison Square Gardens ~ use the 23 <sup>rd</sup> Street B.M.T. Station."  Design: George V. Plachy.	NYTM:N LF:N JP:Y PL:Y (ex eBay)
1924/06/30	"BMT Lines   Rapid Transit Division"  Dating: map "1924"; specific date inferred from cover, "New 14 <sup>th</sup> Street Line ~ Western Section" (referring to opening of western half of Canarsie Line, June 30, 1924).  Design: George V. Plachy.	NYTM:N LF:Y JP:Y PL:N
MAP  MAP  MAP  MAP  MAP  MAP  MAP  MAP	"Map and Guide to BMT Lines   Rapid Transit Division"  Dating: map "1925."  Size: 14% x 11% in. (TM).  Design: George V. Plachy.  Note: the NYTM specimen is accompanied by John Tauranac's exhibition caption (1978).	NYTM:Y 2004.19.13 LF:Y JP:Y PL:S (scan)
1926/01  MAP  CALIDIE  No  Papel Transit Database  Pap	"Map and Guide to BMT Lines   Rapid Transit Division"  Dating: map "1926"; narrower date inferred from: shows 95 <sup>th</sup> Street terminal on the 4 <sup>th</sup> Avenue Line open, which opened October 31, 1925, a month later than the advertised date of September 1925.  Size: 12 x 15½ in.  Design: George V. Plachy.	NYTM:Y 2012.27.1.28 (ex SR) LF:N JP:N PL:Y (ex eBay)

4029	"Mon and Cuide to DMT Lines   Devid Transit Division"	NINZERM - NI
1928	"Map and Guide to BMT Lines   Rapid Transit Division"  Dating: map "1928."	NYTM:N LF:Y
MAP	<b>Size:</b> 12 x 15½ in.	JP:Y
and GUEDE to	<b>Design:</b> George V. Plachy ("G.V. Plachy," bottom right).	PL:S (scan only)
BMT	<b>Design</b> Goorge V. Flaciny ( C.V. Flaciny, Bottom ngm).	
Rapid Transit Division		
2.5		
Supres of this May and South may be consumed at all Statute or at		
SE PLATFORM AND ALTERNATION AND THE SECOND		
1931/05	"Map and Guide to BMT Lines   Rapid Transit Division"	NYTM:Y
6-7-33 MAP and GUIDR	<b>Dating:</b> no year on map; but it describes the Nassau Street Subway	2010.29.149 (ex RCC)
GUIDE to	service, which opened on May 30, 1931; verso does not yet list connections with the IND, which opened September 10, 1932.	2010.29.150 (ex RCC) LF:Y
BMT	Design: George V. Plachy.	JP:Y
Rapid Transit Division name and Marka SP TO Marka Story and Andrew	<b>Size:</b> 12 x 15½ in.	
the law names or beautiful to the place of the particular of the p	Note: The NYTM entry describe it as "ca. 1932" but inspection of the	
March County Day County	online image looks the same as what LF and JP are labelling the 1931	
White Safe Used 1,000 years of the com- er to the bearing the come of the com- ner to the complete of the complete of the com- tended to the complete of the complete of the com- tended to the complete of the complete of the com- tended to the complete of the complete of the com- tended to the complete of the complete of the com- tended to the complete of the complete of the com- tended to the complete of the complete of the com- lete of the complete of the complete of the complete of the com- lete of the complete of the	edition.	DI · W (or a Da)
Company of the Way and Facility to the Section of the Company of the Section of t	(a) Hand-written note "6-7-33." This is puzzling, and is probably just a mistake. This map is definitely not a 1933 edition, as it	PL:Y (ex eBay)
	does not show connections to the IND.	
	(b) Clean specimen.	PL:S (ex eBay)
1933/06	"Map and Guide to BMT Lines   Rapid Transit Division"	NYTM:N
Gregori Childre	Dating: cover "100M - 6-33"; no year on map.	LF:Y
MAP and GUIDE	<b>Size:</b> 12 x 15½ in.	JP:N
IBINSE	<b>Design:</b> George V. Plachy ("G.V. Plachy," bottom right). <b>Note</b> : Verso shows connections to the IND system, which opened on	PL:Y (ex eBay)
A CHICKE A	September 10, 1932.	
Hagid Transit Division	Coptombol 10, 1002.	
Copins of this May and Guide may be		
DE PLATECHE AVE. EXPENSION AND DESCRIPTION BROADLING, N. Y.		
1937 ?	"Map and Guide to BMT Lines   Rapid Transit Division"	TF:N
	Dating: Uncertain. LF lists it as 1937, but the cover looks the same	NYTM:N
	as the 1931 map, and LF does not present any evidence for its being	LF:Y
	a 1937 map. Other collectors have not seen this edition.	JP:N PL:N
1937/09	"Map and Guide to BMT Lines   Rapid Transit Division"	NYTM:N
MAP AND GUIDE TO	<b>Dating:</b> cover "100M – 9-37"; no year on map.	LF:Y
BMT	<b>Size:</b> 12 x 15½ in.	JP:Y
BAPIC TRANSIT CIVILIZAN Special Supress Services	Design: George V. Plachy; map "G.V. Plachy."	PL:Y (ex eBay)
MANNE III — mee II Canadille Inter mercy and nature, and have or metter larger facilities on an electrical interest of the control of the control of the selection for facing (Share). Market large put to An Yorky (Share). Market large	<b>Note</b> : Green overprinted notice for the site of the 1939 World's Fair.	
Description of the State of Committee of the State of the		
their second of bear on which the transport of the bear of the the factor of the late and beginn their transport of their transport of the lates the factor than to a final-bear their the factor transport of their their transport of their transport of their transport of their transport of their second of their transport of their transport of their transport transport of		
William to the fine and the county of the co		
Self Main Softs Moreov Street SE Prefer ton Street SE Street Anneas Se Street Se Stree		
1939/04	"Map and Guide to BMT Lines   Rapid Transit Division"	NYTM:Y
BMT	<b>Dating:</b> no year on map, but date inferred from World's Fair (April 30,	2010.29.151 (ex RCC)
INE TO	1939 to October 27, 1940).	LF:Y
TARVEL GUIDE	<b>Size:</b> 20 x 16¼ in.	JP:Y
WORLDS	Edition: World's Fair special.	PL:Y (ex eBay)
DEIII	<b>Design:</b> George V. Plachy. <b>Note:</b> This is a larger size sheet than previous editions, with	
YORK	illustrations around the edges.	
1		
	20.4000	
Series: IND (193	741(BBS)	

The IND does not appear to have mass-produced pocket maps, as the IRT and BMT had done. Nevertheless ...

- There is a 1934 map listed below, a single-sided print, which *can* be folded into pocket size. As this is fairly rare, I surmise it was not mass-produced as a pocket map.
- Meanwhile, the Franklin Savings Bank in New York published a map of the IND subway in 1931 and again in 1937. The second edition was designed by Arthur Weindorf, Rapid Transit Construction Commissioner at the Board of Transportation, which owned the IND. (Possibly the 1931 edition was done by him too.) The fact that it was designed by a senior official of the BoT makes it a kind of quasi-official map. Furthermore, Sidney Bingham implies it was officially issued by the BoT. For, in a memo to the NYCTA on December 17, 1953, he urges that copies of Stephen Voorhies' map, published by Union Dime Savings Bank "could be distributed to all change booths and made available to our passengers. This has been done in the past on the IND Division" (my emphasis). At the time, there were many promotional maps in circulation but only the Franklin Savings Bank's map was specific to the IND. Therefore I deduce that the Weindorf map, published by Franklin Savings Bank, was issued by IND as an official map, at least in 1937 and 1939.

# 1934/05/01 [no cover]

# "Location of Stations – Independent City Owned Rapid Transit

Railroad"

Dating: cartouche, "May 1, 1934."

Size: 14 x 12 in. Folded into 2 x 4 panels.

Verso: blank.

**Note:** This map folds into a size 3 x 7 in, which is perfect for pockets; and the first two panels of the verso show grubby marks, confirming

that at least this specimen was used as pocket map.



#### MVTM · N

PL:Y (ex eBay)

# 1936/05/01 [no cover]

# "Location of Stations – Independent City Owned Rapid Transit Railroad"

**Dating:** margin, "5-1-1936." Includes Fulton Street Line, which opened April 9, 1936.



© 1941 MTA original map; © 2016 photo by Joe Catalano. Collection of the New-York Historical Society.

Series: IND / sub-series Franklin Bank (1931 - 1937

Maps and covers in this sub-series are © Franklin Savings Bank, https://www.fsbnh.com/ and not the MTA.

NYHS:Y (ex MD) Box 1, Folder 12

# NYTM:Y "The New Eighth Avenue Subway" 1931 Dating: map "1931." 2004.19.17 Published by Franklin Savings Bank; design might be by Arthur 2010.29.148 (ex RCC) PL:Y (ex eBay) Weindorf but no firm evidence. **AVENUE** SUBWAY Size: 121/4" x 101/4 in. folded into six panels. EIGHTH AVENUE SUBWAY 1931/09 "The New Eighth Avenue Subway" NYTM:N Dating: map "1931, Reprinted September 1933." PL:Y (ex eBay) EIGHTH AVENUE SUBWAY Published by Franklin Savings Bank; design might be by Arthur Weindorf but no firm evidence. Size: 121/4" x 101/4 in. folded into six panels. 1937/02 "Independent Subway System" NYTM:N Dating: cover "February 1937." PL:Y (ex eBay) INDEPENDENT Design: Arthur Weindorf (monogram "A" and "W" superimposed). Publisher: Franklin Savings Bank. Distribution: branches of Franklin Savings Bank, and probably change booths of IND stations. Size: 121/4" x 101/4 in. folded into eight panels. THE FRANKLIN SAVINGS BANK INDEPENDENT

# 1937/04



# "Independent Subway System"

Dating: cover "February 1937" but overprinting blocks out

announcement that the Queens extension is not opened yet; in fact it opened in April 1937.

Design: Arthur Weindorf (monogram "A" and "W" superimposed).

Publisher: Franklin Savings Bank.

Size: 121/4" x 101/4 in. folded into eight panels.

Distribution: branches of Franklin Savings Bank, and probably

change booths of IND stations.

# Series: Hagstrom (1943-1956)

Maps in this series are © Hagstrom Map Company (1916-c.2010), not the MTA. But, AFAIK, the covers are © MTA.

1944 [no cover]

# "New York Transit System | Operated by the | Board of Transportation | New York City"

**Dating:** code "R-SG" (= 6-43 = June 1943), but the map omits the Myrtle Avenue Elevated across Brooklyn Bridge westward to Bridge Station, which was closed on March 5, 1944 [Ref.36,37]. A suggestion that Bridge St changed it name soon after is not correct [Ref.38]. The map also shows the City hall IRT station, which closed at midnight, December 30, 1945. So, the map was issued between March 1944 and December 1945. We have to assume that the date code was simply not updated.

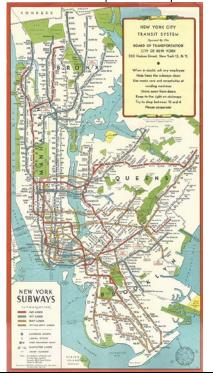
**Design:** Hagstrom Maps, Inc. (proprietor Andrew C. Hagstrom, subway design Emanuel Scheyer).

Recto: Hagstrom subway map + BoT cartouche. *Verso:* blank. Distribution: change booths and BoT/PICR postal inquiries.

Size: 171/2 x 91/4 in. Horizontal trifold.

#### Note:

- This is the first known edition in which the BoT started issuing Hagstrom maps.
- The BMT is shown in orange.
- Cartouche text: "When in doubt ask any employee | Help keep the subways clean | Use waste cans and receptacles at vending machines | Move away from doors. Keep to the right on stairways | Try to shop between 10 and 4 | Please cooperate!"



# NYTM:N

PL:Y (ex eBay)

#### NYTM:N

LF:N

PL:Y (ex eBay)

	(N) V 1 = 10	T
1946	"New York Transit System   Operated by the   Board of	NYTM:N
	Transportation   New York City"	LF:N
	<b>Dating:</b> code "R-SG" (= 6-43 = June 1943), but the map omits City	PL:Y (ex eBay)
	hall IRT station, which closed at midnight, December 30, 1945. On	
	the other hand, the 3 <sup>rd</sup> Avenue El spur along White Plains Road is	
	shown. But that service was discontinued on November 5, 1946. So	
	the map was issued some time in January to October 1946; we have	
	to assume that the date code was simply not updated.	
	Design: Hagstrom Maps, Inc. (proprietor Andrew C. Hagstrom,	
	subway design Emanuel Scheyer).  Recto: Hagstrom subway map + BoT cartouche. <i>Verso:</i> blank.	
	Distribution: change booths and BoT/PICR postal inquiries./	
	Size: 17½ x 9¼ in. Horizontal trifold.	
	Notes:	
	BMT has changed from orange to yellow.	
	Cartouche text changed to: "Please cooperate!   When in doubt	
	ask any employee.   Help keep the subways clean.   Use	
	receptacles for papers.   Do not rush – Let 'em off first.   Move	
	away from doors.   Keep to the right on stairways.   Try to shop	
	between 10 and 4.   Always be courteous"	
1948/06	"New York Transit System   Operated by the   Board of	NYTM:N
[no cover]	Transportation   New York City"	LF:N
[ 0010.]	<b>Dating:</b> There is no date code. The Fulton Street Line west of	
	Broadway E.N.Y. (IND) is under construction: Broadway East New	
	York opened on December 30, 1946, while the next station , Liberty	
	Avenue, opened November 28, 1948. Therefore this map is from	
	1947 or 1948.	
	Size: 17½ x 9¼ in. Horizontal bifold.	
	Design: Hagstrom Maps, Inc. (proprietor Andrew C. Hagstrom,	
	subway design Emanuel Scheyer).	
	Recto: Hagstrom subway map + BoT cartouche.	
	Verso: blank.	
	Note: It is assumed that this edition would have been issued to the	
	public.	
	(a) This particular specimen is of great interest, as it was	PL:Y (ex eBay)
	included in a BoT Press Release dated June 21, 1948, and it	
	has hand-drawn markings of 31 blue circles on the subway	
	lines, indicating where discounted transfers can be made to	
	surface lines as of July 1. These circles were later incorporated	
	into the published Hagstrom subway maps.	
1948/10/01	"Information Guide to Subways and Elevated Lines"	NYTM:N
	<b>Dating:</b> cover "October 1, 1948," map code "X-SM" (= 10-48 =	LF:Y
	October 1948).	PL:N
	<b>Design:</b> Hagstrom Maps, Inc. (proprietor Andrew C. Hagstrom,	JR:Y
	subway design Emanuel Scheyer).	
	Recto: Hagstrom subway map + BoT cartouche.	
	Verso: BoT service information.	
	Size: 17½ x 9¼ in. Folded into 3 x 3 panels.	
	Distribution: change booths and BoT/PICR postal inquiries.	
	<b>Note:</b> this seems to be the first edition printed on the verso and	
4040/44/00	hence the first to have a non-blank cover panel,	NIVERM - NI
1948/11/28	"Information Guide to Subways and Elevated Lines"  Pating: cover "Nevember 28, 1048," man code "Y SM" (- 10.48 -	NYTM:N
	<b>Dating:</b> cover "November 28, 1948," map code "X-SM" (= 10-48 =	LF:Y
NEW YORK CITY TRANSIT SYSTEM	October 1948).	PL:Y (ex eBay)
Information Guide	Design: Hagstrom Maps, Inc. (proprietor Andrew C. Hagstrom,	
SUBWAYS ELEVATED LINES	subway design Emanuel Scheyer).	
SATIS OF FARE SATIS FOR TRANSFER SETWEEN SAND TRANSF	Recto: Hagstrom subway map + BoT cartouche.  Verso: BoT service information.	
SURFACE LINES	Size: 17½ x 9¼ in. Folded into 3 x 3 panels.	
GENERAL INFORMATION  Secret by  Based of Transportation  200 Februar Bread, New York 12, St. Y.	Distribution: change booths and BoT/PICR postal inquiries	
Mar. H. Old William O'Dean, Agen	Note:	
	The number of stations that have free transfers has increased from 7	
	to 22. The Free Transfer boxes now have both a red border and red	
	text, where previously they had red text in black boxes.	
	ton, micro providedly they had red text in black boxes.	l .

10.10/16/51		
1948/12/01	"Information Guide to Subways and Elevated Lines"	NYTM:Y
	<b>Dating:</b> cover "December 1, 1948," map code "X-SM" (= 10-48 =	2004.19.33
NEW YORK CITY TRANSIT SYSTEM	October 1948).	2004.19.36
Information Guide	<b>Design:</b> Hagstrom Maps, Inc. (proprietor Andrew C. Hagstrom,	2007.19.1 (ex RGJ) 2007.19.2 (ex RGJ)
SUBWAYS ELEVATED LINES	subway design Emanuel Scheyer)	2012.27.1.29 (ex RG0)
RATES OF FARE  RATES FOR TRANSFER  BETWEEN RAPID TRANSIT	Recto: Hagstrom subway map + BoT cartouche  Verso: BoT service information	2012.27.1.25 (CX SR) 2014.4.112 (ex JW)
SURFACE LINES	Size: 17½ x 9¼ in. Folded into 3 x 3 panels.	LF:Y
GENERAL BYCHMATION  Send of Transportation  100 black Transportation	Distribution: change booths and BoT/PICR postal inquiries	PL:Y (ex eBay)
OSS PARTITION NO.	<b>Notes</b> : The fare for transferring <i>from</i> privately-operated surface lines	
	(i.e. buses and trolleys) to non-surface lines (i.e. subway and	
	elevated) has been increased from 5¢ to 6¢. The latter seems to be in	
	a slightly different font, and there are some tiny black dots around the	
	"6", suggesting that it was inserted over a scratched-out "5"	
1949/02	"Information Guide to Subways and Elevated Lines"	NYTM:N
	Dating: map code "A-SC" (=2-49)	LF:N
	Design: Hagstrom Maps, Inc. (proprietor Andrew C. Hagstrom,	PL:N
	subway design Emanuel Scheyer).	JR:Y
	Recto: Hagstrom subway map + BoT cartouche	
	Verso:.blank	
	Note: known only from an email from John Rofrano.	
1949/07/01	"Information Guide to Subways and Elevated Lines"	NYTM:N
	Dating: cover "July 1, 1949," map code "A-SC" (=2-49)	LF:Y
NEW YORK CITY	Design: Hagstrom Maps, Inc. (proprietor Andrew C. Hagstrom,	PL:S (scan)
NEW YORK CITY TRANSIT SYSTEM Information Guide	subway design Emanuel Scheyer)	
SUBWAYS	Recto: Hagstrom subway map + BoT cartouche	
ELEVATED LINES	<i>Verso:</i> BoT service information.	
RATES FOR TRANSFER BETWEEN RAND TRANSIT	Size: 17½ x 9¼ in. Folded into 3 x 3 panels.	
SURFACE LINES GENERAL INFORMATION based to	Distribution: change booths and BoT/PICR postal inquiries.	
broad by Board of Transportation 200 Rether Done, New York 13, M. Y. Ant 1. Not White O'Draw, Stage	Note: Map adds lots of riverside piers.	
1949/10/23	"Information Guide to Subways and Elevated Lines"	NYTM:N
63,20	<b>Dating:</b> cover "October 23, 1949," code "HH-SC" (= 11-49 =	LF:Y
	November 1949).	PL:Y (ex eBay)
HEW YORK CITY TRANSIT SYSTEM Information Guide	<b>Design:</b> Hagstrom Maps, Inc. (proprietor Andrew C. Hagstrom,	
SUBWAYS	subway design Emanuel Scheyer).	
ELEVATED LINES RATES OF FAME	Recto: Hagstrom subway map + BoT cartouche.	
RATES FOR TRANSFER BETWEEN RAPO TRANSIT	Verso: BoT service information.	
SURFACE LINES GENERAL INFORMATION Insel to	Size: 17½ x 9¼ in. Folded into 3 x 3 panels.	
Named by Books of Transportation 200 Statemen Season, New York 13, M.Y. On 37 thin Statement of Transportation 200 Marie Place (Place Mayor Mayor	Distribution: change booths and BoT/PICR postal inquiries	
1950/03/04	"Information Guide to Subways and Elevated Lines"	NYTM:N
1930/03/04	<b>Dating:</b> cover "March 4, 1950," map code "HH-SC" (= 11-49 =	LF:Y
	November 1949).	PL:Y (ex eBay)
NEW YORK CITY TRANSIT SYSTEM	<b>Design:</b> Hagstrom Maps, Inc. (proprietor Andrew C. Hagstrom,	
Information Guide SUBWAYS	subway design Emanuel Scheyer).	
ELEVATED LINES	Recto: Hagstrom subway map + BoT cartouche	
RATES OF FARE RATES FOR TRANSFER BETWEEN RAPID TRANSIT	Verso: BoT service information.	
SURFACE LINES GENERAL INFORMATION	Size: 17½ x 9¼ in. Folded into 3 x 3 panels.	
Board of Transportation 250 Hudson Street, New York 13, N.Y.	Distribution: change booths and BoT/PICR postal inquiries.	
William O'Deport, Mapor		
1951/05/15	"Information Guide to Subways and Elevated Lines"	NYTM: N
	<b>Dating:</b> cover "May 15, 1951," map code "S-TH" (= 4-51 = April	LF:Y
	1951).	PL:Y (eBay)
	<b>Design:</b> Hagstrom Maps, Inc. (proprietor Andrew C. Hagstrom,	
	subway design Emanuel Scheyer)	
	Recto: Hagstrom subway map + BoT cartouche	
	Verso: BoT service information Size: 171/ x 91/ in // E implied   Folded into 3 x 3 panels	
	Size: 17½ x 9¼ in. (LF implied). Folded into 3 x 3 panels.	
	Distribution: change booths and BoT/PICR postal inquiries.	

1952/02/01	"Information Guide to Subways and Elevated Lines"	NYTM:N
	Dating: cover "February 1, 1952," map code "S-TH" (= 4-51 = April	LF:Y
NEW YORK CITY TRANSIT SYSTEM	1951). So it seems the map is the same as in the previous edition,	PL:Y (ex TF)
Information Guide	only the service information changed.	
SUBWAYS	<b>Design:</b> Hagstrom Maps, Inc. (proprietor Andrew C. Hagstrom,	
ELEVATED LINES	subway design Emanuel Scheyer).	
RATES OF FARE  RATES FOR TEAMSER BETWEEN RAPID TEAMSET	Recto: Hagstrom subway map + BoT cartouche.	
SURFACE LINES GENERAL INFORMATION	Verso: BoT service information.	
Board of Transportation 250 Hoters Street, New York 13, N. Y.	<b>Size:</b> 17½ x 9¼ in. Folded into 3 x 3 panels.	
Miller C'Ount Ages	Distribution: change booths and BoT/PICR postal inquiries	
1952/08/15	"Information Guide to Subways and Elevated Lines"	eBay(roger999)
	Dating: cover is "August 15, 1952," map code "S-TH" (= 4-51 = April	PL:N
	1951).	
	<b>Design:</b> Hagstrom Maps, Inc. (proprietor Andrew C. Hagstrom,	
	subway design Emanuel Scheyer)	
	Recto: Hagstrom subway map + BoT cartouche.	
	Verso: BoT service information	
	<b>Size:</b> 17½ x 9¼ in. Folded into 3 x 3 panels.	
	Distribution: change booths and BoT/PICR postal inquiries	
	<b>Note:</b> Unlike the next edition, which also has the same cover date of	
1000/05/11	August 15, this one still has the coloured transfer symbols	
1952/08/15	"Information Guide to Subways and Elevated Lines"	NYTM: N
	<b>Dating:</b> cover is "August 15, 1952," map code "M-TA" (= 8-52 =	LF:Y
NEW YORK CITY TRANSIT SYSTEM	August 1952).	PL:Y (ex TF)
Information Guide	<b>Design:</b> Hagstrom Maps, Inc. (proprietor Andrew C. Hagstrom,	
SUBWAYS	subway design Emanuel Scheyer)	
ELEVATED LINES	Recto: Hagstrom subway map + BoT cartouche.	
TOWORN A DOMESTER	Verso: BoT service information	
anne or monetarion	<b>Size:</b> 17½ x 9¼ in. Folded into 3 x 3 panels.	
Square of Stones-Statement States St. Elizaben, Continues St. Stage Statement Joseph F. Dirilgen, Control-stones Joseph F. Dirilgen, Control-stones States St. Dirilgen, Control-stones States St. States States St. States	Distribution: change booths and BoT/PICR postal inquiries	
	<b>Note</b> : Omits information about transfers to surface lines: the coloured	
	transfer symbols have been dropped from the map, and the	
	paragraphs about transfer fares have been dropped from the text	
4050/40/45	panels.	
1952/12/15	"Information Guide to Subways and Elevated Lines"	NYTM:Y
	<b>Dating:</b> cover "December 15, 1952," map code "M-TA" (= 8-52 =	2004.19.50
NEW YORK CITY	August 1952).	2004.19.51
Information Guide	<b>Design:</b> Hagstrom Maps, Inc. (proprietor Andrew C. Hagstrom,	2004.19.57 (photocopy)
SUBWAYS	subway design Emanuel Scheyer).	
ELEVATED LINES	Recto: Hagstrom subway map + BoT cartouche	PL:Y (ex eBay)
PRODUCE MODULITIES	Verso: BoT service information	
Margar Talantina Margarian	Size: 17½ x 9¼ in. Folded into 3 x 3 panels.	
Blook Baylor, Carbon B. Insphillor, Carbon Insphillor, Carbon	Distribution: change booths and BoT/PICR postal inquiries  Note: Last issue by the BoT	
1052/00/04		NINZERM - NT
1953/09/01	"Information Guide to Subways and Elevated Lines"	NYTM:N LF:Y
	Dating: cover "September 1, 1953," map code "M-TG" (= 8-53 =	PL:S (scan only)
NEW YORK CITY TRANSIT SYSTEM	August 1953).	FL-S (Scall Ollry)
Information Guide	<b>Design:</b> Hagstrom Maps, Inc. (proprietor Andrew C. Hagstrom,	
SUBWAYS	subway design Emanuel Scheyer)	
ELEVATED LINES	Recto: Hagstrom subway map + NYCTA cartouche	
hand by New York Cry Senik Archarby 370 by Streek Breddyn I, N. T.	Verso: NYCTA service information	
MANAGES  Work A. Comp., Chicken  William G. Frider  Homin J. Kinin Honey K. Norses	Size: 17½ x 9¼ in. Folded into 3 x 3 panels.	
5. H. Kinghon, General Hamagur 4000- Supender 1, 1923	Distribution: change booths and NYCTA/PICR postal inquiries.	
	<b>Note</b> : This is the first edition under the NYCTA: the BoT and the mayor are dropped from the cover and instead we have "Issued by	
	New York City Transit Authority," listing the five members (Casey,	
	Fullen, Klein, Moran, Norton) and "S. H. Bingham, General Manager."	
	In the map itself, remarkably little changes, even the three networks are still called "IRT Lines", "BMT Lines", and "IND Lines" with no	
	mention yet of Divisions.	
	וויפוווטוו אפנ טו טואוסוטווס.	

1955/06	"Rapid Transit Lines of the New York City Transit System"	eBay(ats4824):Y
[no cover]	<b>Dating:</b> map code "R-TT" (= 6-55 = June 1956).	PL:N
	Design: Hagstrom Maps, Inc. (proprietor Andrew C. Hagstrom,	
	subway design Emanuel Scheyer).	
	Recto: Hagstrom subway map + NYCTA cartouche.	
	Verso: blank. Size: 17½ x 9¼ in. Horizontal trifold.	
	Distribution: PICR postal inquiries.	
1956/05	"Rapid Transit Lines of the New York City Transit System"	NYTM:N
[no cover]	<b>Dating:</b> map code "T-TR" (= 5-56 = May 1956).	LF:N
[ 00.0.]	<b>Design:</b> Hagstrom Maps, Inc. (proprietor Andrew C. Hagstrom,	PL:S (scan only)
	subway design Emanuel Scheyer).	
	Recto: Hagstrom subway map + NYCTA cartouche.	
	Verso: blank.	
	Size: 17½ x 9¼ in. Horizontal trifold.	
	Distribution: PICR postal inquiries.	
	Notes:	
	The cartouche text has been shortened, and now lists the three	
	members of the TA board, and Sidney Bingham is dropped. The	
	TA changed from five unsalaried members to three salaried members (Patterson, Curtayne, O'Grady) on July 1, 1955.	
	<ul> <li>The key box has been compressed. Beneath it is an inset map of</li> </ul>	
	the Rockaway Line extension (IND) labelled "Open June 1956"	
	(actually opened June 28 <sup>th</sup> , 1956). On this line, Hamilton Beach is	
	printed as a station just south of Howard Beach, but has been	
	crossed out by hand. (Like other stations on this line, this was a	
	former LIRR station that was closed in 1955. But Hamilton Beach	
	never reopened as a subway station. Evidently Hagstrom drew	
	the map before this was known.)	
	Letterte Au March	
	Lefferts Av Solution NEW YORK NASSA U INTERNATIONAL COUNTY	
	Greenwood AV AIRPORT	
	Rockaway Blvd Oxford Av - 104 (Idlewild)	
	96 Aqueduct Rockaway  Boyd Av  Housed Posch	
	Howard Beach Hudson	
	Grant Av.	
	Broak Channel Channel Channel Straiton Av (Arverne)  Gastori Av (Arverne)  Halland	
	Gaston Av (Arverne)	
	Playland 2 C	
	Social Div. of Social	
	FATELOLO 1 (0) ROCKAWAY PK.	
	EXTENSION B. 116	
	Open June 1956	
Sarias: Voorbie	es (8 editions 1940-1961, issued by NYCTA 1954-1958)	
	es to editions 1940-1961, Issued by NTCTA 1954-1956) is in this series are © Union Dime Savings Bank (1859-1991), not the M	ΤΔ
<u>iviaps and cover</u> 1940	"New York Subways"	LF:N
	Dating: map "©1940."	777 - 11/
SUBWAYS	Design: Stephen Voorhies, sponsor: Union Dime Bank.	
Submais	Recto: Voorhies subway map.	
	Verso: Union Dime promotional material.	
	Distribution: Union Dime Bank Branches.	
	<b>Size:</b> 11.5 x 18 in.	
	(a) "Federal Deposit Insurance Corporation" (FDIC) omitted	NYTM:

(b) FDIC membership on recto

1992.1015.1 (ex AZ)

2010.29.152 (ex RCC)

2004.52.10 (ex RI) PL:Y (ex eBay)

2004.19.28

PL:Y (ex eBay)
NYTM:

	(c) FDIC membership on verso	PL:Y (ex eBay)
1948	"New York Subways"	NYTM:N
NEW YORK SUBWAYS	Dating: "©1948."  Designer: Stephen Voorhies, sponsor: Union Dime Bank.  Recto: subway map, Verso: Union Dime promotional material.  Size: 11.5 x 18 in.  Distribution: Union Dime Bank Branches.	LF:N PL:Y (ex eBay)
1954/03	"New York Subways"	NYTM:N
NEW YORK SUBWAYS	Dating: "© 1954."  Designer: Stephen Voorhies, sponsor: Union Dime Bank. Recto: Voorhies subway map, Verso: NYCTA service information.  Size: 11.5 x 18 in.  Distribution: Union Dime Bank Branches, NYCTA change booths and PICR postal inquiries.  Note: This was the first edition issued by the NYTCA. Bingham authorised distribution of the first 50,000 copies on March 25, 1954, and added the instruction, "Prior to distribution of the map, please stamp the IND Division Service information 'Effective on or before June 1, 1954" [ref.26]. But, in fact, the specimen here is stamped "Effective on or about September 1, 1954." (Copies of the map distributed through the bank would not have been stamped, as this seems to have been internal to the BoT.)	LF:N PL:Y (ex eBay)
NEW YORK SUBWAYS  Discording Sciences Basic Water of the Ave yet t	"New York Subways"  Dating: "©1955."  Designer: Stephen Voorhies, sponsor: Union Dime Bank.  Recto: Voorhies subway map, Verso: NYCTA service information.  Size: 11.5 x 18 in.  Distribution: Union Dime Bank Branches, NYCTA change booths and PICR postal inquiries.	NYTM:N LF:N PL:Y (ex eBay)
1957  NEW YORK SUBWAYS  Dissort Sunder Black United States of the States	"New York Subways"  Dating: "©1957."  Designer: Stephen Voorhies, sponsor: Union Dime Bank Recto: subway map, Verso: NYCTA service information  Size: 11.5 x 18 in.  Distribution: Union Dime Bank Branches, NYCTA change booths and PICR postal inquiries	NYTM:N LF:N PL:Y (ex eBay)
1958 SUBWAYS  WATER THE STATE FROM T	"New York Subways"  Dating: map "©1958," verso service information "Effective April 8, 1960"  Designer: Stephen Voorhies, sponsor: Union Dime Bank Recto: subway map, Verso: NYCTA service information  Size: 11.5 x 18 in.  Distribution: Union Dime Bank Branches (also NYCTA?).  Note: at the end of 1958, the TA started issuing the Salomon map, so it is unlikely that they would have carried on with the Voorhies map. But the Union Dime map continued to bear TA service information.	NYTM:N LF:N PL:Y (ex eBay)

"New York Subways" 1961 NYTM:N Dating: "©1961," verso service information "Effective July 1961" LF:N SUBWAYS Designer: Stephen Voorhies, sponsor: Union Dime Bank PL:Y (ex eBay) Recto: subway map, Verso: NYCTA service information **Size:** 11.5 x 18 in. Distribution: Union Dime Bank Branches **Series: Salomon (1958-1967)** Official New York Subway Map and Guide" 1958/10/08 NYTM:Y Dating: cover "1958," map first issued to the public on October 8, LF:Y 1958 [Ref.27]. SUBWAY Designer: George Salomon (recto & verso, including cover). MAP AND GUIDE Recto: subway map, verso "The NYC Transit System: its past and present" + service information. Size: 161/4 x 191/2 in. folded into 3 1/8 x 61/2 in. Note: Second paragraph of Note A is short form in all 1958 pocket maps seen so far. (a) Patterson's name printed on the left of the board members. NYTM:Y **NEW YORK CITY TRANSIT AUTHORITY** 2003.37.13 (ex JP) 2011.12.13 (ex RCC) 370 Jay Street, Brooklyn 1, New York 2014.4.111 (ex JW) Charles L. Patterson E. Vincent Curtayne Joseph E. O'Grady 2010.20.30.44 (ex BHS) Members PL:Y (ex eBay) (b) Patterson's name printed between the board members. NYTM: **NEW YORK CITY TRANSIT AUTHORITY** 2004.19.61 2004.19.62 370 Jay Street, Brooklyn 1, New York 2007.56.16 (ex MH) Charles L. Patterson E. Vincent Curtayne Joseph E. O'Grady Chairman PL:Y (ex eBay) 1959 "Official New York Subway Map and Guide" NYTM:Y Dating: cover "1959," map "©1958." 2005.36.1 (ex FA) 2010.20.30.44 (ex BHS) Design: original by George Salomon (1958), updated anonymously SUBWA in-house by NYCTA. 2012.27.1.33 (ex SR) MAP AND GUID Recto: subway map, verso "The NYC Transit System: its past and 2012.27.1.39 (ex SR) PL:Y (ex eBay) present" + service information. LF:Y Size: 161/4 x 191/2 in. folded into 3 1/8 x 61/2 in.

Note: Second paragraph of Note A is long form from this edition

onwards, even though map copyright remains at 1958.

1961 OFFICIAL NEW YORK SUBWAY MAP AND QUIDE	"Official New York Subway Map and Guide"  Dating: cover "1961," map "©1961."  Design: original by George Salomon (1958), updated anonymously in-house by NYCTA.  Recto: subway map, verso "The NYC Transit System: its past and present" + service information.  Size: 16¼ x 19½ in. folded into 3 1/8 x 6½ in.  Note: George Salomon's name omitted from this edition onwards.	NYTM:Y 1996.1002.4 2004.19.71 2004.19.72 2004.55.7 (ex BLM) 2010.20.30.45 (ex BHS) 2012.27.1.40 (ex SR) PL:Y (ex eBay) LF:Y
1963 OFFICIAL NEW YORK SUBWAY MAP AND GUIDE	"Official New York Subway Map and Guide"  Dating: map "© 1963."  Design: original by George Salomon (1958), updated anonymously in-house by NYCTA.  Recto: subway map, verso "The NYC Transit System: its past and present" + service information.  Size: 15½ x 18¾ in. folded into 3 x 6¼ in.  Note: paper size has been reduced slightly.	NYTM:Y 1993.1008.1 2007.56.13 (ex MH) 2007.56.14 (ex MH) 2007.56.15 (ex MH) 2010.20.30.45 (ex BHS) 2012.27.1.41 (ex SR) LF:Y TG:Y PL:Y (ex eBay)
1964 proof	"World's Fair Subway Map" (proof)  Dating: map "© 1964."  Design: George Salomon (1958), updated anonymously in-house by NYCTA.  Recto: subway map, verso "The NYC Transit System: its past and present" + service information.  NB: This is a proof copy: recto and verso side by side.  Size: 35 x 23 in. (TM).	NYTM:Y 2004.19.76

# "World's Fair Subway Map" 1964 LF:Y **Dating:** map "© 1964." TG:Y **Design:** George Salomon (1958), updated anonymously in-house by NYCTA. Verso: subway map; verso: plan and information on World's Fair. NB Table of service information omitted. Cover: Salomon's graphic for the front cover is replaced by a bluetoned illustration of an R33 Bluebird car (introduced on the Flushing line for World's Fair)—specifically #9306, which was the first one built and is now preserved in the Transit Museum. Behind the car is scene of the World's Fair **Size:** 15½ x 18¾ in. folded into 3¾ x 5¼ in. Note: During the world's fair from May 1964 to September 1965, several editions were issued, all copyright "© 1964" but with changes on the verso side. AFAIK there was only one 1964 edition, and it was distinguished by the omission of the table of service information. But other collectors suggest there was a Fall edition too: see below. Note: The map (in both 1964 & 1965) is dominated by a thick blue line from Times Square to Willets Point. In the 1964 edition, the verso also has a huge, four-panel Blue Arrow graphic. NYTM:Y (a) Spring edition. 1996.1002.5 2004.19.73 1999.28.1 (ex JWd) 2007.37.5 (ex DL) 2007.56.3 (ex MH) 2007.56.4 (ex MH) 2010.20.30.45 (ex BHS)

(b) Spring edition with Chemical Bank and in bottom left of

ad for Chase Bank.

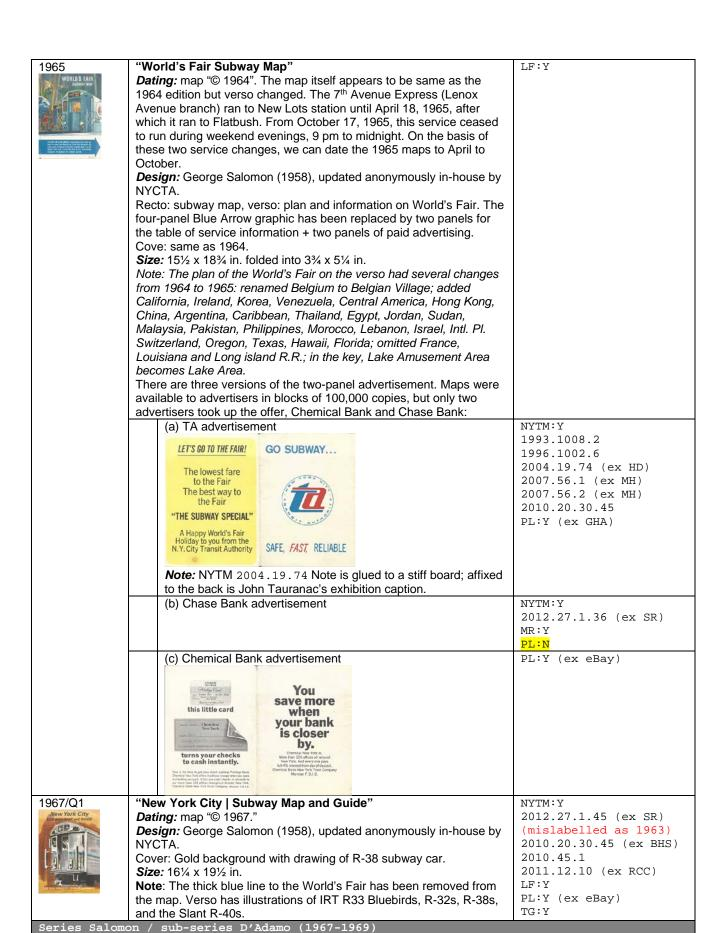
(b) Fall edition. Charlie Sokol says that in the Fall of 1964 there was an edition that had the 1965 World's Fair Plan, and had an

PL:Y (ex eBay)

2005.11.2 (ex MR)

NYTM:

CS:Y ?



Salomon /

# 1967/11/26

New Subway Subwa

# "New Subway Routes"

**Dating:** No printed date. A specific date is inferred from the opening of the Chrystie Street Connection: the map was distributed during November 1967 and effective from November 26.

Design: unknown.

Recto side has a schematic map (in the style of Vignelli) showing the routes that were changed or new after the opening of the Chrystie Street Connection (November 26, 1967).

Size: 10 x 8.5 in. Trifold card.



NYTM:Y

2004.19.78

2011.12.1 (ex RCC) 2010.20.30.45 (ex BHS)

LF:N

PL:Y (ex eBay)

1967/12



# "New York City | Subway Map and Guide"

**Dating:** map "© 1967," effective from November 26, 1967, but not issued until about a month later.

**Design:** Based approximately on the design of George Salomon (1958), this map introduces the use of color-coding by route. This design feature is based on the successive work of Raleigh D'Adamo, Dr Stanley Goldstein (Hofstra University), Jerome Adler (NYCTA), and Dante Calise (Diamond Packaging): there was no overall designer.

Size: 1534 x 19 in.



NYTM:Y

2010.20.30.45 (ex BHS)

1996.1002.7

1996.1002.8 2004.19.79

2012.27.1.44 (SR)

LF:Y

PL:Y (ex eBay)

1968/07/01



# "Rapid Transit Guide"

**Dating:** map "© 1968," July 1—the map incorporates service changes that came into effect on this date, such as the introduction of the KK train [Ref.35].

**Design:** Based approximately on the design of George Salomon (1958), this map uses color-coding by route. This design feature is based on the successive work of Raleigh D'Adamo, Dr Stanley Goldstein (Hofstra University), Jerome Adler (NYCTA), and Dante Calise (Diamond Packaging): there was no overall designer. **Size:** 15¾ x 19 in.

NYTM:Y

1992.1014.2

2008.16.1.4 (ex RU) 2010.20.30.45 (ex BHS)

2012.27.1.38 (ex SR)

LF:Y

TG:Y


PL:Y (ex eBay)

1969/10/03	"Rapid Transit Guide"	NYTM:Y
Rapid	Dating: map "© 1968   1969 Revision." Estimated October, as train	1992.1014.3
Transit Guide	MJ (Myrtle Avenue Local) has been omitted, the old El from Bridge-	2004.19.86
Guide	Jay Street to Broadway in Brooklyn was closed on 3rd October 1969.	2010.20.30.45 (ex BHS)
M	<b>Design:</b> Based approximately on the design of George Salomon	LF:Y
New York City Transit Authority	(1958), this map uses color-coding by route. This design feature is	PL:Y (ex eBay)
Authority	based on the successive work of Raleigh D'Adamo, Dr Stanley	
	Goldstein (Hofstra University), Jerome Adler (NYCTA), and Dante Calise (Diamond Packaging): there was no overall designer.	
	Size: 1534 x 19 in.	
	Trial printing from Diamond to decided which printer to use for	NYTM:Y
	the Vignelli map. Not circulated to the public.	2010.45.2
	Trial printing from Geographia to decided which printer to use	NYTM:Y
	for the Vignelli map. Not circulated to the public.	2010.45.3
Carias, Vienalli		2010.13.3
Series: Vignelli		
1972	"New York Subway Guide"	
	<b>Dating:</b> map "© 1972," unveiled August 4, 1972 [Ref.3].	
	Map design: Unimark International: design direction by Massimo	
	Vignelli, execution by Joan Charysyn. [Ref.2]	
	Size: 18 x 21 in.	
	Note: New MTA logo (blue "M" on white) introduced in this edition,	
	and continued in use until 24th May 1987.	
	The control of the co	
	The state of the s	
	CONTRACTOR OF THE PROPERTY OF	
	The Brown and American American	
	Mornatur	
	Anna Anna Anna Anna Anna Anna Anna Anna	
	Brookyn	
(Care	(a) Line 2 3 4 5 6 7 8 9 th	NYTTINGAY
New York Subway Guide	(a) Lines cover; verso downtown zoom-in.	NYTM:Y
M New York Cities have an Authority Statement Statement James Train	(Vignelli design of verso including cover.)	2004.19.88
Space Aug.		PL:Y (ex GHA) LF:Y
Charles Laborate As Security S		TG:Y
mant.		10.1
San		
New York	(b) Circles cover; verso line maps.	NYTM:Y
New York Subway Guide	(TA design of verso including cover).	2012.27.1.19 (ex SR)
FT Toron Authority	(17) design of verso including cover).	2003.37.12 (ex JP)
2 E AA		2007.56.18 (ex MH)
		LF:Y
RR		TG:Y
4 KK 6		PL:Y (ex GHA)
SS OB 5		

4070	"Now York Cubway Cuida"	NINZTON - NZ
1973	"New York Subway Guide"  **Pating: man "© 1072 (2)" but man was issued in January 1073	NYTM:Y 2007.37.7 (ex DL)
	<b>Dating:</b> map "© 1972 (2)" but map was issued in January 1973 [Ref.6,7]. Work on the map commenced in September [Ref.4] and the	2007.37.7 (ex DL) 2010.20.30.45 (ex BHS)
		2010.20.30.45 (ex Bh5)
	map was scheduled for distribution in mid-December in readiness for	
	the network changes on January 2, 1973 [Ref.5], but production was	
	delayed.	
	Map design: Unimark International: design direction by Massimo	
	Vignelli, execution by Joan Charysyn, updated anonymously in-house	
	by NYCTA.	
	<b>Size:</b> 18 x 21 in.	
	Note: KK (blue) cut back to Eastern Parkway and renamed K; QJ cut	
	back to Broad Street and renamed J. ? M cut back to Broad Street; E	
Studylights Most for	cut back to Beach 67 St.	NYTM:Y
New York Subway Guide	(a) Lines cover; verso downtown zoom-in.	
Man Sain City Small Anthrop Bothson Newson	(Vignelli design of verso including cover.)	PL:Y (ex GHA) LF:Y
State to the		LF·I
Washington & Catagorie de		
MARCH MARCH		
Affairs Ar-		
The same of the sa		
nds 15 Branch	(1) 0: 1	2777776-77
New York Subway Guide	(b) Circles cover; verso line maps.	NYTM:Y
M See Total Co.	(TA design of verso including cover.)	2004.19.90
		2004.19.89
		2012.27.1.20 (ex SR)
B 7 RR		PL:Y (ex GHA)
4 6		LF:Y
SS 0B 5		
1974/09	"New York Subway Guide"	NYTM:Y
	Dating: cover "1974," map "© 1974." Both editions (circles & lines	
	covers) were first issued in September with a number of errors (e.g.	
	the old 5000 telephone number) and later with corrections (e.g. 1234	
	number). [Ref. 7] The date of reissue is unknown but probably	
	December.	
	Map design: Unimark International: design direction by Massimo	
	Vignelli, execution by Joan Charysyn, updated anonymously in-house	
	by NYCTA.	
	Size: 18 x 22 in (increased from previous editions).	
New York	(a) Lines cover; verso downtown zoom-in.	LF:Y
Subway Guide	(Vignelli design of verso including cover.)	TG:Y
Bellevi School Charles Common		
Literatus for Contracts		
Andre &		
Maria he		
	(a1) Early version (phone "5000")	NYTM:Y
		2010.20.30.45 (ex BHS)
Strate S		2012.27.1.22 (ex SR)
		2004.19.92
		PL:Y (ex RD)
	(a2) Late version (phone "1234")	NYTM:Y
		1996.1002.11
		PL:Y (ex GHA)
NowYork	(b) Circles cover; verso line maps.	NYTM:Y
New York Subway Guide	(TA design of verso including cover.)	LF:Y
M transferring	Note: NYTM 2012.27.1.21 comprises 4 x maps, two are	
2 E AA	early version 1974, two are late version 1974	
6		
4 K 6	(b1) Early version (phone "5000")	NYTM:Y
	(bi) Laily version (phone5000 )	
		2007 56 17 (△▽ M¤)
SS 0B 5		2007.56.17 (ex MH)
SS 0B 5		2007.56.17 (ex MH) 2012.27.1.21 (ex SR) PL:Y (ex RD)

	(b2) Late version (phone "1234")	NYTM:Y 2010.20.30.45 (ex BHS)
		2012.27.1.21 (ex SR) PL:Y (ex GHA)
1975  New York Subway Guide  A BETTELL  A BE	"New York Subway Guide"  Dating: map "© 1974," but the map omits the Culver Shuttle which was closed on May 10, 1975.  Map design: Unimark International: design direction by Massimo Vignelli, execution by Joan Charysyn, updated anonymously in-house by NYCTA. Lines cover; verso downtown zoom-in.  (Vignelli design of verso including cover.)  Size: 18 x 22 in.	NYTM:N PL:Y (ex eBay)
1976  New York Subway Guide  A market  A marke	"New York Subway Guide"  Dating: Cover "1976," map "© 1976."  Map design: Unimark International: design direction by Massimo Vignelli, execution by Joan Charysyn, updated anonymously in-house by NYCTA. Lines cover; verso downtown zoom-in.  (Vignelli design of verso including cover.)  Size: 18 x 22 in.	NYTM:Y 2004.19.94 2007.37.8 (ex DL) 2012.27.1.23 (ex SR) LF:Y TG:Y PL:Y (ex GHA)
New York Subway Guide  A transmission of the control of the contro	"New York Subway Guide"  Dating: Cover "1977," map "© 1977."  Map design: Unimark International: design direction by Massimo Vignelli, execution by Joan Charysyn, updated anonymously in-house by NYCTA. Lines cover; verso downtown zoom-in.  (Vignelli design of verso including cover.)  Size: 18 x 22 in.	NYTM:Y 2004.19.95 2015.18 (ex CR) LF:Y PL:Y (ex GHA)
1978  New York Subway Guide  A translation  The Control of the Con	"New York Subway Guide"  Dating: Cover "1978," map "© 1978."  Map design: Unimark International: design direction by Massimo Vignelli, execution by Joan Charysyn, updated anonymously in-house by NYCTA. Lines cover; verso downtown zoom-in. (Vignelli design of verso including cover.)  Size: 18 x 22 in.	NYTM:Y 2012.27.1.24 (ex SR) 2004.19.98 2007.42.14 (ex BC) 2011.12.14 (ex RCC) LF:Y PL:Y (ex GHA)

Series: Tauranac (1979-1997)



# "Subway Map" (regular)

**Dating:** map "© 1979"; the map was released on June 25, 1979 [Ref.8].

**Design:** MTA Subway Map Committee, chaired by John Tauranac, graphic design by Michael Hertz Associates.

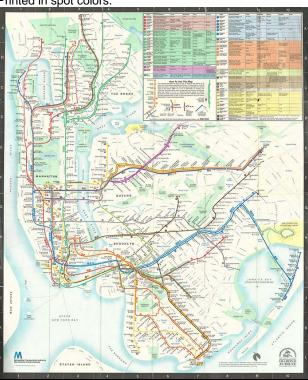
Folding pattern: primary folds vertical; second column forms front cover

Size: 23 x 28 in.

#### Notes:

 Shows skip-stop service on the J train by suffixing "(A)" and "(B)" to the station names.

• Printed in spot colors.



NYTM:Y 1996.1002.13 2004.19.102 2004.19.103 2007.42.15 (ex BC) 2007.56.42 (ex MH) 2010.20.30.45 (ex BHS) 2012.27.1.5 (ex SR) PL:Y (ex GHA) LF:Y

LF:Y

1980/Q3 "Subway Map" (regular)
Dating: map "© 1979 | Revised Fall 1980."

Design: MTA Subway Map Committee, chaired by John Tauranac,

graphic design by Michael Hertz Associates. **Size:** 22<sup>3</sup>/<sub>4</sub> x 28 in. (slight change of paper size).

**Notes**: Printed in process colors (& subsequent editions likewise). See below comparison of 1979 (left) and 1980 (right) printing.



NYTM:Y



(a) Cover panel shows uptown B train.

- Shows skip-stop service on the J train by suffixing "(A)" and "(B) on the station names.
- JFK Express every 20 minutes every day including Sunday.
- Folding pattern: primary folds horizontal; second column forms front cover.

NYTM:Y 2004.19.337 2004.19.338 LF:Y PL:Y (ex GHA)

Subway Map  A strain substantial  A strain s	<ul> <li>(b) Cover panel shows uptown 5,6 trains.</li> <li>No more skip-stop on the J train. Map issued right after end of skip-stop, on December 1, 1980 [ref.28].</li> <li>JFK Express every 24 minutes on Sunday.</li> <li>Folding pattern: primary folds vertical; rightmost column forms front cover.</li> <li>(These features continue in subsequent editions.)</li> </ul>	NYTM:Y 2007.56.25 (ex MH) 2007.56.26 (ex MH) 2007.56.27 (ex MH) 2012.27.1.6 (ex SR) LF:Y PL:Y (ex GHA)
1983		TG:Y
1983/Q2	"Subway Map" (regular)	NYTM:Y
Subway Map	Dating: map "© 1979   Revised Summer 1983,"	2007.56.28 (ex MH)
M =======	verso: "© 1979   Revised Summer 1983."	PL:Y (ex eBay)
0 00	Design: MTA Subway Map Committee, chaired by John Tauranac,	
TOTAL STATE OF THE	graphic design by Michael Hertz Associates.  Size: 22% x 28 in.	
Table - Table	Note: NYTM specimen has handwritten "belt" annotation.	
TANK PARKET	Note: 11 Thi opening that an armited is sold annotation.	
1983/Q3	"Subway Map" (regular)	NYTM:Y
	<b>Dating:</b> map "© 1979   Revised Fall 1983,"	2004.19.339
NEW YORK CITY Subway Map	verso: "© 1979   Revised Summer 1983."	PL:Y (ex eBay)
<u>•</u> ••	Design: MTA Subway Map Committee, chaired by John Tauranac,	
Pro America con	graphic design by Michael Hertz Associates.  Size: 22% x 28 in.	
Statement and the statement hand to be a stat	Size. 2274 X 20 III.	
The state of the s		
Table 1 Find 1 Orange		
Specimen And Company C		
1985	This entry in the TM catalog has no month and no size. It is not	NYTM:Y
4005/04	known whether it is a pocket map; and, if so, which edition.	2007.36.708 ("1985")
1985/Q1	"Subway Map" (regular) Dating: map "© 1979   Revised Spring 1985,"	NYTM:Y (see below)
	verso "© 1979   Revised Spring 1985."	
	Design: MTA Subway Map Committee, chaired by John Tauranac,	
	graphic design by Michael Hertz Associates.	
	Size: 22% x 28 in.	
	<b>Note</b> : This seems to be the first edition to display a print run code. In this edition, it is printed on the verso; in all subsequent editions it is	
	on the recto.	
	<b>Printing:</b> run "12345678" on verso	NYTM:Y
		2004.19.346 ("Spring")
		PMG:Y
1985/Q2	"Subway Map" (regular)	NYTM:Y (see below)
Subway Map	<b>Dating:</b> map "© 1979   Revised Summer 1985," verso "© 1979   Revised Spring 1985."	TG:Y
M Strengthan I amount which had been to	Design: MTA Subway Map Committee, chaired by John Tauranac,	
- O O	graphic design by Michael Hertz Associates.	
Manager of	<b>Size:</b> 22¾ x 28 in.	
STATE STATE OF THE PARTY OF THE	(a) <b>Printing:</b> run "45678"	PL:Y (ex eBay)
Ministra Santana Santa	(b) <b>Printing:</b> run "5678"	PL:Y (ex eBay)
Statistical Control of Statistics	(c) <b>Printing:</b> run "678"	NYTM:Y 2004.19.347 ("Summer")
		2011.12.12 (ex RC)
		PL:Y (ex eBay)
1985/Q3	"Subway Map" (regular)	NYTM:Y see below
	Dating: map "© 1979, revised Fall 1985."	
	Design: MTA Subway Map Committee, chaired by John Tauranac,	
	graphic design by Michael Hertz Associates.  Diamond 6 service dropped from front cover.	
	<b>Size:</b> 22¾ x 28 in.	
	Note: Map shows changes due to the start of two decades of	
	complex renovation work on the Manhattan Bridge, which involved	
1	shutting down two of the four tracks on the bridge for months.	

NEW YORK CITY Subway Map Museum read Flags	(a) No extra info on Manhattan Bridge Diversion.	LF:Y
	(a1) <i>Printing:</i> run "12345678."	PL:Y (ex eBay)
NEW YORK CITY	(b) Cover adds "Important: Contains Manhattan Bridge	LF:Y
Subway Map	Diversion Information" and map has new inset showing diversion.	TG:Y
The state of the s	(b1) <b>Printing:</b> run "45678"	PL:Y (ex eBay)
Major Vicinic City  Subway Map  A structure standard and and and and and and and and and an	(c) Cover announcement highlighted in blue. Text in inset map changed: gives start date of April 26.	LF:Y
To the second se	(c1) <b>Printing:</b> run "2345678"	PL:Y (ex eBay)
2 00000 0000 2 00000 3 00000 4 00000 4 00000 6 000000 6 00000 6 00000 6 00000 6 00000 6 00000 6 00000 6 0000000 6 000000 6 00000 6 000000 6 000000 6 00000 6 00000 6	(c2) <b>Printing:</b> run "345678"	NYTM:Y 2012.27.1.7 PL:Y (ex eBay)
Series: Jenkins	(1987-1997)	
1987/05/24	"Subway Map" (regular)  Dating: cover "Effective May 24, 1987," map "© 1987."	LF:Y
Security of the Control of the Contr	<b>Design:</b> MTA Subway Map Committee, chaired by John Tauranac, graphic design by Michael Hertz Associates.	
	Size: 22 x 26½ in (changed size).  Note: This appears to be the first edition in which the edition code "22-30- <nn>" is used. It seems there were seven print runs that had no edition code, with the run code going down from "1234578" to "8", and I am speculating that when the MTA wanted to do more prints, they added the edition code "22-30-1065" and restarted the run codes</nn>	
	at "12345678". <b>Note</b> : According to a report by Charlie Sokol, the maps with the edition codes "22-30-1065" have the old style logo, blue on white background, while the others have the new style logo, white on blue disk	
	(a) <b>Printing:</b> no edition code, run "12345678"	PL:Y (ex eBay)
	(b) <i>Printing:</i> no edition code, run "2345678" [Ref.32]	PL:N CS:Y
	(c) <i>Printing:</i> no edition code, run "345678" [Ref.32]	PL:N CS:Y
	(d) <b>Printing:</b> no edition code, run "34567" [Ref.32]	PL:N CS:Y
	(e) <b>Printing:</b> no edition code, run "3456"	NYTM:Y 2004.19.354
	(f) <b>Printing:</b> no edition code, run "45678" (g) <b>Printing:</b> no edition code, run "5678" [Ref.32]	PL:Y (ex eBay) PL:N JR:Y
	(h) <i>Printing:</i> no edition code, run "678" [Ref.32]	NYTM:Y 2012.27.1.8 (ex SR) PL:N CS:Y
	(i) <b>Printing:</b> no edition code, run "78"	PL:Y (ex eBay)
	(j) <b>Printing:</b> no edition code, run "8"	PL:Y (ex eBay)
	(k) <b>Printing:</b> edition code "22-30-1065," run "2345678" [Ref.32]	PL:N CS:Y
	(I) <i>Printing:</i> edition code "22-30-1065," run "345678" [Ref.32]	PL:N CS:Y

	(m) Printings edition and "22.20.4065" run "45670" [Def 22]	I DI - M
	(m) <i>Printing:</i> edition code "22-30-1065," run "45678" [Ref.32]	PL:N CS:Y
1988/06	"The Art of Getting There. MTA"  Dating: map "© 1988," verso: festival dates June 11 to July 11.  Special edition of the subway map for the First International Festival of the Arts. The sheet has a subway map on one side and a bus map on the reverse.  Design: MTA Subway Map Committee, chaired by John Tauranac, graphic design by Michael Hertz Associates, modified by MTA.  Size: 22 x 26½ in.	NYTM: 2007.37.4 (ex DL) LF:Y PL:Y (ex GHA)
1988	"Museums of New York City   Subway and Bus Guide to the Museums of New York City"  Design: MTA Subway Map Committee, chaired by John Tauranac, graphic design by Michael Hertz Associates.  Size: 26½ x 32¾ in (TM).	NYTM: 2012.27.1.25 (ex SR) 2004.19.379 LF:Y PL:N
1988 /12/11  Reproduct of the Control of the Contro	"Subway Map" (regular)  Dating: cover "Effective December 11, 1988," map "© 1988." And mapside announcement "As of December 11, 1988, subway service is revised."  Design: MTA Subway Map Committee, chaired by John Tauranac, graphic design by Michael Hertz Associates.  Size: 22 x 26½ in.  Printingl: edition code "22-30-1080" (NYTM) but PBL reports "22-30-1075."	NYTM:Y (see below)
	(a) <b>Printing:</b> run "12345678"	PL:Y (ex eBay)
	(b) <b>Printing:</b> run "2345678"	NYTM:Y 2012.27.1.9 (ex SR) PL:Y (ex eBay)
1988/12  NOW YORK CITY Subway Map  O TOTAL	"Subway Map" (regular)  Dating: map "© 1988," mapside announcement: "As of December 11, 1988, subway service is revised." Assumed to be issued after December 11, 1988.  Design: MTA Subway Map Committee, chaired by John Tauranac, graphic design by Michael Hertz Associates.  Size: 22 x 26½ in.  Printing: edition code "22-30-1080."	NYTM:N LF:Y
The second secon	(a) <b>Printing:</b> run "2345678"	PL:Y (ex eBay)
1989/08/21 Subway Map	"Subway Map" (regular)  Dating: cover "Effective August 21, 1988," map "© 1989."  Design: MTA Subway Map Committee, chaired by John Tauranac, graphic design by Michael Hertz Associates.  Size: 22 x 26½ in  Printing: edition code "22-30-1085."	LF:Y
The state of the s	(a) <b>Printing:</b> run "123456789"	NYTM:Y 2012.27.1.10 (ex SR) PL:Y (ex eBay)
1989/10/29 Subway Map	"Subway Map" (regular)  Dating: cover "Effective October 29, 1989," map "© 1989."  Design: MTA Subway Map Committee, chaired by John Tauranac, graphic design by Michael Hertz Associates.  Size: 22 x 26½ in  Printing: editor code "22-30-1090."	LF:Y
Section 1 and 1 an	(a) <b>Printing:</b> run "23456789"	NYTM:Y 2004.19.389 2012.27.1.11 (ex SR) PL:Y (ex eBay)
1989/11	"Subway Map" (regular)  Dating: map "© 1989," and map still bears legend "As of Sunday, October 28" but the cover no longer has "Effective October 29, 1989." Assumed to be issued in early November.  Design: MTA Subway Map Committee, chaired by John Tauranac, graphic design by Michael Hertz Associates.  Size: 22 x 26½ in.  Printing: edition code "22-30-1090."	NYTM:Y LF:Y

NEW YORK CITY Subway Map	(a) <b>Printing:</b> run "23456789"	NYTM:Y 2013.7.1.4 (ex NW)
		2013.7.1.5 (ex NW) PL:Y (ex eBay)
4.000	"The tare of New York City LOukures and Due Orida to the	NYZTIMANZ
1989  Granular Installation  The National Control of t	"Theaters of New York City   Subway and Bus Guide to the Broadway and Off-Broadway Theaters of New York City"  Dating: map "© 1989."  Design (of subway map): MTA Subway Map Committee, chaired by John Tauranac, graphic design by Michael Hertz Associates.  Recto: standard subway map plus street map of midtown Manhattan annotated with theatre locations.  Verso: Alphabetic directory of theaters.	NYTM:Y 2012.27.1.26 (ex SR) LF:Y PL:Y (ex eBay)
	<b>Size:</b> 29 x 261/4 in.	
1990/04/15 Subway Map	"Subway Map" (regular)  Dating: cover "Effective April 15, 1990," map "© 1990."  Design: MTA Subway Map Committee, chaired by John Tauranac, graphic design by Michael Hertz Associates.  Mapside announcement "As of Sunday, April 15, 1990, JFK Express service will be discontinued."  Size: 22 x 26½ in.	LF:Y
Form Control of the C	(a) <b>Printing:</b> run "12345678"	NYTM:Y 2004.19.391 2012.27.1.12 (ex SR) PL:Y (ex eBay)
1990  NOW YORK CITY Subway Map  Subway Map	"Subway Map" (regular)  Design: MTA Subway Map Committee, chaired by John Tauranac, graphic design by Michael Hertz Associates.  Size: 22 x 26½ in.	LF:Y
TO 1 1000 0 0 0 0 0 0 0 0 0 0 0 0 0 0 0 0	(a) <b>Printing:</b> "2345678."	NYTM:Y 2004.19.390 PL:Y (ex eBay)
1990/09/30  Subway Map  O market market  The state of the	"Subway Map" (regular)  Dating: cover "Effective September 30, 1990," map "© 1990."  Design: MTA Subway Map Committee, chaired by John Tauranac, graphic design by Michael Hertz Associates.  Mapside announcement that "The Manhattan Bridge is temporarily closed to N trains This change will be reflected in future maps." (Actually stayed open only till December 27.)  Size: 22 x 26½ in.  (a) Printing: run "12345678."	LF:Y
		2004.19.392 PL:Y (ex eBay)
1991/12  NOW YORK ONLY  Subway Map  Only  The base of	"Subway Map" (regular)  Dating: cover "December 1991," map "© 1991."  Design: MTA Subway Map Committee, chaired by John Tauranac, graphic design by Michael Hertz Associates.  Mapside announcement: "Manhattan Bridge / Broadway Express Service Suspended."  Size: 22 x 26½ in.	NYTM: Y 2004.19.395 2004.19.396 LF: Y
0 0 1 1 1 1 1 1 1 1 1 1 1 1 1 1 1 1 1 1	(a) <b>Printing:</b> run "12345678."	NYTM:Y 2007.56.29 (ex MH) XX.2011.31 (ex MH) PL:Y (ex eBay)

4000/00	(Out Man 2 (na nut na	
1992/03	"Subway Map" (regular)	NYTM:N
Subway Map	Dating: cover "March 1992," map "© 1992."	LF:Y
0 0	<b>Design:</b> MTA Subway Map Committee, chaired by John Tauranac,	
Name - series	graphic design by Michael Hertz Associates.	
	<b>Size:</b> 22 x 26½ in.	
100 000 000 000 000 000 000 000 000 000		
	(a) <b>Printing:</b> run "12345678."	DI:V (or oberr)
- Francisco	(a) <b>Frinding.</b> 1011 12343076.	PL:Y (ex eBay)
1992/10	"Subway Map" (regular)	NYTM:N
Subway Map	<b>Dating:</b> cover "October 1992," map "© 1992."	LF:Y
0 0	Design: MTA Subway Map Committee, chaired by John Tauranac,	
**************************************	graphic design by Michael Hertz Associates.	
	<b>Note:</b> From this edition onwards, the print run codes are reversed,	
	from "123456789" (old style) to "987654321" (new style).	
1000	<b>Printing:</b> run "987654321."	PL:Y (ex TF)
	<b>Printing:</b> run "98765."	SP:Y
0 0		
1992	"NYC Subway Map" (multilingual)	NYTM:Y
NVO	<b>Dating:</b> cover "1992," map "© 1992."	<mark>2004.19.401</mark>
NYU	Design: MTA Subway Map Committee, chaired by John Tauranac,	2004.19.402
SUBWAY B	graphic design by Michael Hertz Associates.	LF:Y
MAD	Edition: Multilingual (5 languages: English, French, Spanish,	
i inivi	German, Italian).	
	<b>Size:</b> 18½ x 22¼ in.	
Francis - Barrers Burrers - Harris - Brown	( ) <b>B</b> : ( ) = "007054004"	
O'man binding for the shadowith	(a) <b>Printing:</b> "987654321."	NYTM:Y
		2012.22.8.3 (ex JW)
1992	"Manhattan Transit I Manhattan Suhway and Dua Cuida"	PL:Y (ex eBay)
1992	"Manhattan Transit   Manhattan Subway and Bus Guide"  Dating: map "© 1992."	NYTM:Y 2004.19.397
MANHATTAN	<b>Size:</b> 9 x 18¾ in (TM).	2004.19.397
TRANSIT	<b>Printing:</b> edition code "58-12-3900."	2004.19.396 2007.3.1 (ex KCB)
######################################	<b>Note:</b> Includes standard subway map, plus bus map, for Manhattan	LF:Y
BOAT TOTAL	only. This seems to be only an occasional product; see also 1997.	
	Siny, Time docume to 20 drilly air documental product, doc also form	
	(a) Drintings was "400"	DI W (are a Dass)
MES () The Travel Authority	(a) <b>Printing:</b> run "123"	PL:Y (ex eBay)
1002	"NVC Subway Man" (multilingual)	LF:Y
1993	"NYC Subway Map" (multilingual)	LF · I
NVC I	Dating: Cover "1993," Recto: "© 1993." Design: MTA Subway Map Committee, chaired by John Tauranac,	
OUDWAY	graphic design by Michael Hertz Associates.	
<b>ONDANAL</b>	Edition: multilingual (8 languages: English, Chinese, French,	
MAP M	German, Italian, Japanese, Korean, Spanish).	
	Size: 18½ x 22¼ in.	
1992 \$1994 \$1994	(a) <b>Printing:</b> run "987654321"	NYTM:Y
Paragram - Maradan Ban-sam - Maradan - Malayan GAB - 4-2	(-)	2010.20.30.46 (ex BHS)
Grant State Con Secret Address?		PL:Y (ex eBay)
	(b) <b>Printing:</b> run "98765432"	PL:Y (ex eBay)
	(c) <i>Printing:</i> run "9876543"	PL:Y (ex eBay)
	(d) Sponsored by Daily News & Consumers	LF:Y
	<b>Printing:</b> run "987654321"	PL:Y (ex eBay)
1993/04	"Subway Map" (regular)	NYTM:Y
Subway Map	Dating: Cover "April 1993."	2004.19.419
O O	<b>Design:</b> MTA Subway Map Committee, chaired by John Tauranac,	LF:Y
TOTAL STATE OF THE PARTY OF THE	graphic design by Michael Hertz Associates.	
**CONT.** **CONT	<b>Size:</b> 18½ x 22¼ in.	
United Services of the Control of th		
**************************************		
	(a) <b>Printing:</b> run "987654321."	PL:Y (ex eBay)
• •	(b) <b>Printing:</b> run "98765432."	PL:Y (ex eBay)
Annual An	1 1 1 7 2 2 2 2 2 2 2 2 2 2 2 2 2 2 2 2	

4000/00	((Cubuser Mon?) (resember)	NUMBER
1993/06	"Subway Map" (regular) Dating: cover "June 1993", map "© 1993."	NYTM:N LF:Y
Subway Map	Design: MTA Subway Map Committee, chaired by John Tauranac,	TL . 1
0 0		
Total Book - Total - T	graphic design by Michael Hertz Associates. <i>Edition:</i> regular.	
Name of the last o	<b>Size:</b> 18½ x 22¼ in.	
TOTAL STATE OF THE	3/26: 10/2 X 22/4 III.	
TOTAL STATE OF THE PARTY OF THE	(a) <b>Printing:</b> run "9876543"	PL:Y (ex eBay)
	(b) <b>Printing</b> : run "987654"	PL:Y (ex eBay)
0 0	, ,	
1993/06	"NYC Subway Map" (multilingual)	NYTM:Y
NVP B	Dating: cover "June 1993," map "© 1993."	2004.19.420
OHDWAY	Design: MTA Subway Map Committee, chaired by John Tauranac,	2004.19.421
<b>SUBWAY</b>	graphic design by Michael Hertz Associates.	LF:Y
MAP M	Edition: multilingual (English, Chinese, French, German, Italian,	
	Japanese, Korean, Spanish).  Size: 18½ x 22¼ in.	
ALC: YOU		DI:X (are aDare)
* Secretar Security COM - + 4	(a) <b>Printing:</b> run "987654"	PL:Y (ex eBay)
	(b) <b>Printing:</b> run "9876"	PL:Y (ex eBay)
	(c) <b>Printing:</b> run "987"	PL:Y (ex eBay)
1994/01	"Subway Map" (regular)	NYTM:N
Subway Map	<b>Dating:</b> cover "January 1994," map "© 1994."	LF:Y
O O O Company of the party	Design: MTA Subway Map Committee, chaired by John Tauranac,	
	graphic design by Michael Hertz Associates.	
TOTAL TEACH	Edition: regular.	
- 100 A	<b>Size:</b> 18½ x 22¼ in.	
	Printing: edition code "22-30-1200."	
	(a) <b>Printing:</b> run "987654321."	PL:Y (ex eBay)
AND STREET STREET	(b) <b>Printing</b> : run "98765432."	PL:Y (ex eBay)
1994/01	"NYC Subway Map" (multilingual)	NYTM:Y
1994/01	Dating: cover "January 1994," map "© 1994."	11777
NVC B	Design: MTA Subway Map Committee, chaired by John Tauranac,	11778
CIIDWAY	graphic design by Michael Hertz Associates.	2012.22.8.5 (ex JW)
SUBWAY	Edition: multilingual (English, Chinese, French, German, Italian,	LF:Y
E MAP E	Japanese, Korean, Spanish).	
	Size: 18½ x 22¼ in.	
A. A	<b>Printing:</b> edition code "22-30-1210."	
Bearing Lincoln - Sames (SER) - + 4	(a) <b>Printing:</b> run "987654321."	PL:Y (ex eBay)
4004/00	1 , ,	LF:Y
1994/06	"Subway Map" (regular)	LF·I
Subway Map	Dating: cover "June 1994," map "© 1994."	
0 0	Design: MTA Subway Map Committee, chaired by John Tauranac,	
Military - "Military State" Military - "Military State" Military - "Military State"	graphic design by Michael Hertz Associates. <i>Edition:</i> regular.	
1000 - 1000 100 100 100 100 100 100 100	Size: 18½ x 22¼ in.	
TOTAL CONTROL OF THE PARTY OF T	Printing: edition code "22-30-1202."	
1 1 1 1 1 1 1 1 1 1 1 1 1 1 1 1 1 1 1	7 mang. calaon code 22-30-1202.	
	( ) <b>D</b> ( ( ) ( ) ( ) ( ) ( )	1 27 17 ( 2 )
1004/00	(a) <b>Printing:</b> run "54321."	PL:Y (ex eBay)
1994/06	"NYC Subway Map" (multilingual)	LF:Y
NVC B	Dating: cover "June 1994," map "© 1994."	
CHDMMA	Design: MTA Subway Map Committee, chaired by John Tauranac,	
200MAX	graphic design by Michael Hertz Associates.	
MAP H	Edition: multilingual (English, Chinese, French, German, Italian,	
	Japanese, Korean, Spanish).	
1000	Size: 18½ x 22¼ in.  Printing: edition code "22-30-1212."	
PRINTED - MATERIAL STREET, STR	Finang. edition code 22-30-1212.	
New York City Transact	(a) <b>Printing:</b> run "54321"	PL:Y (ex eBay)
1994	"Manhattan Transit   Manhattan Subway and Bus Guide"	NYTM:Y
	Includes standard subway map, plus bus map, for Manhattan only.	2004.19.424
	<b>Dating:</b> map "© 1994."	LF:N
	Size: 9 x 18¾ in (TM).	PL:N

1994/08	"NYC Subway Map" (regular)	NYTM:N
Subway Map	Dating: cover "August 1994," map "© 1994"	LF:Y
0 0	<b>Design:</b> MTA Subway Map Committee, chaired by John Tauranac,	
TOTAL STATE OF THE PARTY OF THE	graphic design by Michael Hertz Associates. <i>Edition:</i> regular.	
	<b>Size:</b> 18½ x 22¼ in.	
**************************************	<b>Printing:</b> edition code "22-30-1202."	
	(a) <b>Printing:</b> run "54321."	PL:Y (ex eBay)
The second secon	(b) <b>Printing:</b> run "5432."	PL:Y (ex eBay)
1994/08	"NYC Subway Map" (multilingual)	LF:Y
NVC	Dating: cover "August 1994," map "© 1994"	
N I U	Design: MTA Subway Map Committee, chaired by John Tauranac,	
20RMAA	graphic design by Michael Hertz Associates. <i>Edition:</i> multilingual (English, Chinese, French, German, Italian,	
MAP B	Japanese, Korean, Spanish).	
	<b>Size:</b> 18½ x 22¼ in.	
Same ton.	Printing: edition code "22-30-1212."	
Samuel Carlotte	(a) <b>Printing:</b> run "54321."	PL:Y (ex eBay)
1995/02	"Subway Map" (regular)	NYTM:Y
1000/02	Oubway map (regular)	
No. of Contract of	<b>Dating:</b> cover "February 1995," map "© 1995."	11774
Subway Map	Dating: cover "February 1995," map "© 1995." Design: MTA Subway Map Committee, chaired by John Tauranac,	11774 LF:Y
No. of Contract of	<ul> <li>Dating: cover "February 1995," map "© 1995."</li> <li>Design: MTA Subway Map Committee, chaired by John Tauranac, graphic design by Michael Hertz Associates.</li> </ul>	11774
No. of Contract of	Dating: cover "February 1995," map "© 1995."  Design: MTA Subway Map Committee, chaired by John Tauranac, graphic design by Michael Hertz Associates.  Edition: regular.	11774 LF:Y
No. of Contract of	Dating: cover "February 1995," map "© 1995."  Design: MTA Subway Map Committee, chaired by John Tauranac, graphic design by Michael Hertz Associates.  Edition: regular.  Size: 18½ x 22¼ in.	11774 LF:Y
NAME OF TAXABLE PARTY.	Dating: cover "February 1995," map "© 1995."  Design: MTA Subway Map Committee, chaired by John Tauranac, graphic design by Michael Hertz Associates.  Edition: regular.  Size: 18½ x 22⅓ in.  Printing: edition code "22-30-1203."	11774 LF:Y
NAME OF TAXABLE PARTY.	Dating: cover "February 1995," map "© 1995."  Design: MTA Subway Map Committee, chaired by John Tauranac, graphic design by Michael Hertz Associates.  Edition: regular.  Size: 18½ x 22¼ in.	11774 LF:Y PL:Y (ex eBay) NYTM:Y 2004.19.478
Subvay Map	Dating: cover "February 1995," map "© 1995."  Design: MTA Subway Map Committee, chaired by John Tauranac, graphic design by Michael Hertz Associates.  Edition: regular.  Size: 18½ x 22¼ in.  Printing: edition code "22-30-1203."  Printing: run "54321"	11774 LF:Y PL:Y (ex eBay) NYTM:Y 2004.19.478 2004.19.479
NAME OF TAXABLE PARTY.	Dating: cover "February 1995," map "© 1995."  Design: MTA Subway Map Committee, chaired by John Tauranac, graphic design by Michael Hertz Associates.  Edition: regular.  Size: 18½ x 22¼ in.  Printing: edition code "22-30-1203."  Printing: run "54321"  "NY Subway Map" (multilingual)	11774 LF:Y PL:Y (ex eBay) NYTM:Y 2004.19.478 2004.19.479 LF:Y
Subway Map  O O O O O O O O O O O O O O O O O O O	Dating: cover "February 1995," map "© 1995."  Design: MTA Subway Map Committee, chaired by John Tauranac, graphic design by Michael Hertz Associates.  Edition: regular.  Size: 18½ x 22¼ in.  Printing: edition code "22-30-1203."  Printing: run "54321"  "NY Subway Map" (multilingual)  Dating: cover "February 1995," map "© 1995."	11774 LF:Y PL:Y (ex eBay) NYTM:Y 2004.19.478 2004.19.479
Subway Map  O O O O O O O O O O O O O O O O O O O	Dating: cover "February 1995," map "© 1995."  Design: MTA Subway Map Committee, chaired by John Tauranac, graphic design by Michael Hertz Associates.  Edition: regular.  Size: 18½ x 22¼ in.  Printing: edition code "22-30-1203."  Printing: run "54321"  "NY Subway Map" (multilingual)  Dating: cover "February 1995," map "© 1995."  Design: MTA Subway Map Committee, chaired by John Tauranac,	11774 LF:Y PL:Y (ex eBay) NYTM:Y 2004.19.478 2004.19.479 LF:Y
Subvay Map	Dating: cover "February 1995," map "© 1995."  Design: MTA Subway Map Committee, chaired by John Tauranac, graphic design by Michael Hertz Associates.  Edition: regular.  Size: 18½ x 22¼ in.  Printing: edition code "22-30-1203."  Printing: run "54321"  "NY Subway Map" (multilingual)  Dating: cover "February 1995," map "© 1995."  Design: MTA Subway Map Committee, chaired by John Tauranac, graphic design by Michael Hertz Associates.	11774 LF:Y PL:Y (ex eBay) NYTM:Y 2004.19.478 2004.19.479 LF:Y
Subvay Map	Dating: cover "February 1995," map "© 1995."  Design: MTA Subway Map Committee, chaired by John Tauranac, graphic design by Michael Hertz Associates.  Edition: regular.  Size: 18½ x 22¼ in.  Printing: edition code "22-30-1203."  Printing: run "54321"  "NY Subway Map" (multilingual)  Dating: cover "February 1995," map "© 1995."  Design: MTA Subway Map Committee, chaired by John Tauranac,	11774 LF:Y PL:Y (ex eBay) NYTM:Y 2004.19.478 2004.19.479 LF:Y
Subvay Map	Dating: cover "February 1995," map "© 1995."  Design: MTA Subway Map Committee, chaired by John Tauranac, graphic design by Michael Hertz Associates.  Edition: regular.  Size: 18½ x 22¼ in.  Printing: edition code "22-30-1203."  Printing: run "54321"  "NY Subway Map" (multilingual)  Dating: cover "February 1995," map "© 1995."  Design: MTA Subway Map Committee, chaired by John Tauranac, graphic design by Michael Hertz Associates.  Edition: multilingual (English, Chinese, French, German, Italian, Japanese, Korean, Spanish).  Size: 18½ x 22¼ in.	11774 LF:Y PL:Y (ex eBay) NYTM:Y 2004.19.478 2004.19.479 LF:Y
Subvay Map	Dating: cover "February 1995," map "© 1995."  Design: MTA Subway Map Committee, chaired by John Tauranac, graphic design by Michael Hertz Associates.  Edition: regular.  Size: 18½ x 22¼ in.  Printing: edition code "22-30-1203."  Printing: run "54321"  "NY Subway Map" (multilingual)  Dating: cover "February 1995," map "© 1995."  Design: MTA Subway Map Committee, chaired by John Tauranac, graphic design by Michael Hertz Associates.  Edition: multilingual (English, Chinese, French, German, Italian, Japanese, Korean, Spanish).	11774 LF:Y PL:Y (ex eBay)  NYTM:Y 2004.19.478 2004.19.479  LF:Y PL:N
Subway Map  O O O O O O O O O O O O O O O O O O O	Dating: cover "February 1995," map "© 1995."  Design: MTA Subway Map Committee, chaired by John Tauranac, graphic design by Michael Hertz Associates.  Edition: regular.  Size: 18½ x 22¼ in.  Printing: edition code "22-30-1203."  Printing: run "54321"  "NY Subway Map" (multilingual)  Dating: cover "February 1995," map "© 1995."  Design: MTA Subway Map Committee, chaired by John Tauranac, graphic design by Michael Hertz Associates.  Edition: multilingual (English, Chinese, French, German, Italian, Japanese, Korean, Spanish).  Size: 18½ x 22¼ in.	11774 LF:Y PL:Y (ex eBay)  NYTM:Y 2004.19.478 2004.19.479 LF:Y PL:N

1995/05	"NYC Subway Map" (Manhattan Bridge)	
	Dating: cover "May-November 1995," map "© 1995." Map probably	
	issued in April as service disruptions commenced April 30	
	[Ref.34,35].	
	<b>Design:</b> MTA Subway Map Committee, chaired by John Tauranac,	
	graphic design by Michael Hertz Associates.	
	Edition: Manhattan Bridge special.	
	<b>Size:</b> 18½ x 22¼ in.	
	Notes:	
	Cover says "Includes Manhattan Bridge Reroutes." Both sides of	
	sheet show the regular subway map, but recto has "Rush Hour,	
	Weekday Evening & Late Night Service   Manhattan Bridge open"	
	while verso has "Weekday Midday& Weekend Service	
	Manhattan Bridge Closed." An unusual arrangement.	
	<ul> <li>The day-time closure of Manhattan Bridge disrupted the B,D,Q</li> </ul>	
	services that normally ran over the bridge, for the whole period	
	May to November.	
	Unrelated to the Manhattan Bridge rebuild, the N train was cut	
	back from Stillwell Avenue to 86 <sup>th</sup> Street from November 5, 2001	
	to May 29, 1995.	
	Tim Fredricksen describes three variants (a,b,c); Larry Fendrick	
	shows two variant covers (x = richer colors and wider red band, y	
	= paler colors & narrower red band). Variant a has cover x; variant	
	b has cover y; variant c we don't know the cover.	
	A tunnel from 6 <sup>th</sup> Avenue, underneath Central Park to 63 <sup>rd</sup> Street	
	and out to Queens, is shown throughout this period, carrying the	
	Q train. This the first time the tunnel has appeared on the official	
	subway map. The next will be 1998.	
	There is a rumor, probably false, that there was variant that	
	omitted Grand Street Station.	
NYC Subway Map	(a) <i>Dating:</i> April 1995.	LF:Y
May have also tree!	• <b>Printing:</b> edition code "22-30-1204", run "54321"	PL:Y (ex TF)
	69 stations accept Metrocards.	
	N trains <b>not</b> running to Stillwell. ("N trains will resume	
	to/from Stillwell Avenue-Coney Island in mid 1995"	
	Grand Street shuttle <b>not</b> running on weekends.	
	Cover has paler colors & narrower red band.	
	Cotor had paid tollold a hallower four band.	
NYC Subway Map	(b) Dating: June 1995—"N service has been restored to/from	NYTM:Y
The forester 1995  The last the forest to the page forester  NOT TAKE The COLUMN COLUM	Stillwell Avenue-Coney Island," which took place on May 29.	2004.19.464
20 V 1	<ul> <li>Printing: edition code "22-30-1204", run "54321"</li> </ul>	2004.19.465
	69 stations accept Metrocards.	LF:Y
A HOUSE	N trains running to Stillwell.	TF:Y
	Grand Street shuttle running on weekends.	PL:Y (ex eBay)
	Cover has richer colors and wider red band.	
	(c) <b>Dating:</b> late summer 1995—because the number of stations	TF:Y
	accepting Metrocards has increased.	PL:N
	• <b>Printing:</b> edition code "22-30-1206", run "54321"	
	93 stations accept Metrocards	
	N train runs to Stillwell	
	Grand Street shuttle running on weekends	
1995	"Manhattan Transit   A Visitors Guide to the NYCT Subway and	NYTM:Y
	Buses"	2004.19.441
	<b>Dating:</b> map "© 1995."	2004.19.474
	Includes standard subway map, plus bus map, for Manhattan only.	LF:Y
4005/11	Size: 9 x 18¾ in. (TM).	PL:N
1995/11	"Subway Map" (regular)	LF:Y
	Dating: cover "November 1995," map "© 1995."	
	<b>Design:</b> MTA Subway Map Committee, chaired by John Tauranac,	
	graphic design by Michael Hertz Associates.	
	Edition: regular.	
	Size: 18½ x 22¼ in.  Printing: edition code "22-30-1207"	
	Printing: edition code "22-30-1207."	

SUBWAY		
2 n D m H I	(a) <b>Printing:</b> run "54321."	NYTM:Y
	Advertisement: Manhattan Mall	2004.19.460/461
The state of the s	7 ta volta om om a manatan man	PL:Y (ex eBay)
		PL:1 (ex ebay)
里歌 60人		
1 1 1 1 1 1 1 1 1 1 1 1 1 1 1 1 1 1 1		
On the Street Street		
Burnan DB		
119		
1995/11	"Subway Map" (multilingual)	LF:Y
1993/11		Dr · 1
SHRIIAY	Dating: cover "November 1995," map "© 1995."	
O O D O H I	Design: MTA Subway Map Committee, chaired by John Tauranac,	
MALTI MONA -	graphic design by Michael Hertz Associates.	
	Edition: multilingual (English, Chinese, French, German, Italian,	
other the second	Japanese, Korean, Spanish).	
700	<b>Size:</b> 18½ x 22¼ in.	
The same of the sa		
Englis Persy	Printing: edition code "22-30-1214."	
3 market replacement	(a) <b>Printing:</b> run "54321."	PL:Y (ex eBay)
	(b) <b>Printing:</b> run "5432."	NYTM:Y
	Advertisement: Metrocard	2004.19.466/467
		2004.19.468
		2004.19.469
		2004.19.470
1996/07	"Manhattan Transit: A Visitor's Guide to New York City Transit	NYTM:Y
	Subway and Buses"	2004.19.446
	Recto has subway map and bus map for Manhattan, side-by-side.	LF:N
	<b>Size:</b> 18.75 x 8 7/8 in., folding into 5 panels.	PL:N
	Code: "02966008 7/96 22-30-0612."	
	<b>Note:</b> This is a predecessor to "Manhattan by Subway and Bus:	
4000/00	Visitor's Map" (1997).	ATTEMPAN ( )
1996/03	"Subway Map" (multilingual)	NYTM:Y (see * above)
CHRILDA	<b>Dating:</b> cover "March 1996," map "© 1996."	11768
000011	<b>Design:</b> MTA Subway Map Committee, chaired by John Tauranac,	LF:Y
MOLTEL MODIAL 1982 CE	graphic design by Michael Hertz Associates.	
	Edition: multilingual (English, Chinese, French, German, Italian,	
	Japanese, Korean, Spanish).	
	<b>Size:</b> 18½ x 22¼ in.	
Broad Street	Printing code "22-30-1214."	
South Ferry	1 = 2	NYTM:Y
3		
	Advertisement: "Steel, Stone and Backbone."	2004.19.451
		2004.19.452
		2004.19.453
		0004 10 454
1		2004.19.454
		2004.19.455
	R Printing: run "5/32"	2004.19.455 PL:Y (ex eBay)
1006/04	B <b>Printing:</b> run "5432."	2004.19.455 PL:Y (ex eBay) PL:Y (ex eBay)
1996/04	"MTA Regional Transit Map"	2004.19.455 PL:Y (ex eBay) PL:Y (ex eBay) TF:Y
	"MTA Regional Transit Map"  Dating: "© 1996" on subway map; and "4/96" in bottom left corner of	2004.19.455 PL:Y (ex eBay) PL:Y (ex eBay) TF:Y NYTM:N
	"MTA Regional Transit Map"  Dating: "© 1996" on subway map; and "4/96" in bottom left corner of subway & regional maps.	2004.19.455 PL:Y (ex eBay) PL:Y (ex eBay) TF:Y NYTM:N LF:N
	"MTA Regional Transit Map"  Dating: "© 1996" on subway map; and "4/96" in bottom left corner of subway & regional maps.  Recto: subway map; verso: regional map.	2004.19.455 PL:Y (ex eBay) PL:Y (ex eBay) TF:Y NYTM:N
	"MTA Regional Transit Map"  Dating: "© 1996" on subway map; and "4/96" in bottom left corner of subway & regional maps.  Recto: subway map; verso: regional map.	2004.19.455 PL:Y (ex eBay) PL:Y (ex eBay) TF:Y NYTM:N LF:N
THAN SIT MAP	"MTA Regional Transit Map"  Dating: "© 1996" on subway map; and "4/96" in bottom left corner of subway & regional maps.  Recto: subway map; verso: regional map.  Design: design direction David Jenkins, graphic design Michael	2004.19.455 PL:Y (ex eBay) PL:Y (ex eBay) TF:Y NYTM:N LF:N
	"MTA Regional Transit Map"  Dating: "© 1996" on subway map; and "4/96" in bottom left corner of subway & regional maps.  Recto: subway map; verso: regional map.  Design: design direction David Jenkins, graphic design Michael Hertz Associates; "Design: Michael Hertz Associates."	2004.19.455 PL:Y (ex eBay) PL:Y (ex eBay) TF:Y NYTM:N LF:N
TANSITA MARIA MARI	"MTA Regional Transit Map"  Dating: "© 1996" on subway map; and "4/96" in bottom left corner of subway & regional maps.  Recto: subway map; verso: regional map.  Design: design direction David Jenkins, graphic design Michael Hertz Associates; "Design: Michael Hertz Associates."  Size: approximately 231/4 x 323/4 in. (TF).	2004.19.455 PL:Y (ex eBay) PL:Y (ex eBay) TF:Y NYTM:N LF:N
THAN SIT MAP	"MTA Regional Transit Map"  Dating: "© 1996" on subway map; and "4/96" in bottom left corner of subway & regional maps.  Recto: subway map; verso: regional map.  Design: design direction David Jenkins, graphic design Michael Hertz Associates; "Design: Michael Hertz Associates."  Size: approximately 231/4 x 323/4 in. (TF).  Note: This is the first pilot edition of new format (later renamed "The	2004.19.455 PL:Y (ex eBay) PL:Y (ex eBay) TF:Y NYTM:N LF:N
TANSITA MARIA MARI	"MTA Regional Transit Map"  Dating: "© 1996" on subway map; and "4/96" in bottom left corner of subway & regional maps.  Recto: subway map; verso: regional map.  Design: design direction David Jenkins, graphic design Michael Hertz Associates; "Design: Michael Hertz Associates."  Size: approximately 23¼ x 32¾ in. (TF).  Note: This is the first pilot edition of new format (later renamed "The Map"). This is Hertz's redesign of the classic map that was produced	2004.19.455 PL:Y (ex eBay) PL:Y (ex eBay) TF:Y NYTM:N LF:N
TISNAST AND THE STATE OF THE ST	"MTA Regional Transit Map"  Dating: "© 1996" on subway map; and "4/96" in bottom left corner of subway & regional maps.  Recto: subway map; verso: regional map.  Design: design direction David Jenkins, graphic design Michael Hertz Associates; "Design: Michael Hertz Associates."  Size: approximately 23½ x 32¾ in. (TF).  Note: This is the first pilot edition of new format (later renamed "The Map"). This is Hertz's redesign of the classic map that was produced by the Tauranac committee in 1979. All the details are redrawn, but	2004.19.455 PL:Y (ex eBay) PL:Y (ex eBay) TF:Y NYTM:N LF:N
TANSITA MARIA MARI	"MTA Regional Transit Map"  Dating: "© 1996" on subway map; and "4/96" in bottom left corner of subway & regional maps.  Recto: subway map; verso: regional map.  Design: design direction David Jenkins, graphic design Michael Hertz Associates; "Design: Michael Hertz Associates."  Size: approximately 23¼ x 32¾ in. (TF).  Note: This is the first pilot edition of new format (later renamed "The Map"). This is Hertz's redesign of the classic map that was produced by the Tauranac committee in 1979. All the details are redrawn, but the main changes are: the map sheet is physically much larger; the	2004.19.455 PL:Y (ex eBay) PL:Y (ex eBay) TF:Y NYTM:N LF:N
TISNAST AND THE STATE OF THE ST	"MTA Regional Transit Map"  Dating: "© 1996" on subway map; and "4/96" in bottom left corner of subway & regional maps.  Recto: subway map; verso: regional map.  Design: design direction David Jenkins, graphic design Michael Hertz Associates; "Design: Michael Hertz Associates."  Size: approximately 23¼ x 32¾ in. (TF).  Note: This is the first pilot edition of new format (later renamed "The Map"). This is Hertz's redesign of the classic map that was produced by the Tauranac committee in 1979. All the details are redrawn, but the main changes are: the map sheet is physically much larger; the map is dotted with bubbles showing bus connections; subway	2004.19.455 PL:Y (ex eBay) PL:Y (ex eBay) TF:Y NYTM:N LF:N
TISNAST AND THE STATE OF THE ST	"MTA Regional Transit Map"  Dating: "© 1996" on subway map; and "4/96" in bottom left corner of subway & regional maps.  Recto: subway map; verso: regional map.  Design: design direction David Jenkins, graphic design Michael Hertz Associates; "Design: Michael Hertz Associates."  Size: approximately 23¼ x 32¾ in. (TF).  Note: This is the first pilot edition of new format (later renamed "The Map"). This is Hertz's redesign of the classic map that was produced by the Tauranac committee in 1979. All the details are redrawn, but the main changes are: the map sheet is physically much larger; the map is dotted with bubbles showing bus connections; subway transfers are show with black lines rather than London-style white	2004.19.455 PL:Y (ex eBay) PL:Y (ex eBay) TF:Y NYTM:N LF:N
MAN THE STATE OF T	"MTA Regional Transit Map"  Dating: "© 1996" on subway map; and "4/96" in bottom left corner of subway & regional maps.  Recto: subway map; verso: regional map.  Design: design direction David Jenkins, graphic design Michael Hertz Associates; "Design: Michael Hertz Associates."  Size: approximately 23¼ x 32¾ in. (TF).  Note: This is the first pilot edition of new format (later renamed "The Map"). This is Hertz's redesign of the classic map that was produced by the Tauranac committee in 1979. All the details are redrawn, but the main changes are: the map sheet is physically much larger; the map is dotted with bubbles showing bus connections; subway transfers are show with black lines rather than London-style white bridges; and route markers are less frequent. A second pilot was	2004.19.455 PL:Y (ex eBay) PL:Y (ex eBay) TF:Y NYTM:N LF:N
TISNAST AND THE STATE OF THE ST	"MTA Regional Transit Map"  Dating: "© 1996" on subway map; and "4/96" in bottom left corner of subway & regional maps.  Recto: subway map; verso: regional map.  Design: design direction David Jenkins, graphic design Michael Hertz Associates; "Design: Michael Hertz Associates."  Size: approximately 23¼ x 32¾ in. (TF).  Note: This is the first pilot edition of new format (later renamed "The Map"). This is Hertz's redesign of the classic map that was produced by the Tauranac committee in 1979. All the details are redrawn, but the main changes are: the map sheet is physically much larger; the map is dotted with bubbles showing bus connections; subway transfers are show with black lines rather than London-style white	2004.19.455 PL:Y (ex eBay) PL:Y (ex eBay) TF:Y NYTM:N LF:N
TISNAST AND THE STATE OF THE ST	"MTA Regional Transit Map"  Dating: "© 1996" on subway map; and "4/96" in bottom left corner of subway & regional maps.  Recto: subway map; verso: regional map.  Design: design direction David Jenkins, graphic design Michael Hertz Associates; "Design: Michael Hertz Associates."  Size: approximately 23¼ x 32¾ in. (TF).  Note: This is the first pilot edition of new format (later renamed "The Map"). This is Hertz's redesign of the classic map that was produced by the Tauranac committee in 1979. All the details are redrawn, but the main changes are: the map sheet is physically much larger; the map is dotted with bubbles showing bus connections; subway transfers are show with black lines rather than London-style white bridges; and route markers are less frequent. A second pilot was issued in June 1996; the new map become operational on Z-Card®	2004.19.455 PL:Y (ex eBay) PL:Y (ex eBay) TF:Y NYTM:N LF:N
Tim Fredricksen	"MTA Regional Transit Map"  Dating: "© 1996" on subway map; and "4/96" in bottom left corner of subway & regional maps.  Recto: subway map; verso: regional map.  Design: design direction David Jenkins, graphic design Michael Hertz Associates; "Design: Michael Hertz Associates."  Size: approximately 23½ x 32¾ in. (TF).  Note: This is the first pilot edition of new format (later renamed "The Map"). This is Hertz's redesign of the classic map that was produced by the Tauranac committee in 1979. All the details are redrawn, but the main changes are: the map sheet is physically much larger; the map is dotted with bubbles showing bus connections; subway transfers are show with black lines rather than London-style white bridges; and route markers are less frequent. A second pilot was issued in June 1996; the new map become operational on Z-Card® maps in May 1997, and on pocket maps in January 1998.	2004.19.455 PL:Y (ex eBay) PL:Y (ex eBay) TF:Y NYTM:N LF:N PL:N
TISNAST AND THE STATE OF THE ST	"MTA Regional Transit Map"  Dating: "© 1996" on subway map; and "4/96" in bottom left corner of subway & regional maps.  Recto: subway map; verso: regional map.  Design: design direction David Jenkins, graphic design Michael Hertz Associates; "Design: Michael Hertz Associates."  Size: approximately 23½ x 32¾ in. (TF).  Note: This is the first pilot edition of new format (later renamed "The Map"). This is Hertz's redesign of the classic map that was produced by the Tauranac committee in 1979. All the details are redrawn, but the main changes are: the map sheet is physically much larger; the map is dotted with bubbles showing bus connections; subway transfers are show with black lines rather than London-style white bridges; and route markers are less frequent. A second pilot was issued in June 1996; the new map become operational on Z-Card® maps in May 1997, and on pocket maps in January 1998.  "Subway Map" (regular)	2004.19.455 PL:Y (ex eBay) PL:Y (ex eBay) TF:Y NYTM:N LF:N PL:N
Tim Fredricksen	"MTA Regional Transit Map"  Dating: "© 1996" on subway map; and "4/96" in bottom left corner of subway & regional maps.  Recto: subway map; verso: regional map.  Design: design direction David Jenkins, graphic design Michael Hertz Associates; "Design: Michael Hertz Associates."  Size: approximately 23¼ x 32¾ in. (TF).  Note: This is the first pilot edition of new format (later renamed "The Map"). This is Hertz's redesign of the classic map that was produced by the Tauranac committee in 1979. All the details are redrawn, but the main changes are: the map sheet is physically much larger; the map is dotted with bubbles showing bus connections; subway transfers are show with black lines rather than London-style white bridges; and route markers are less frequent. A second pilot was issued in June 1996; the new map become operational on Z-Card® maps in May 1997, and on pocket maps in January 1998.  "Subway Map" (regular)  Dating: "May 1996" on cover, "© 1996" on subway map.	2004.19.455 PL:Y (ex eBay) PL:Y (ex eBay) TF:Y NYTM:N LF:N PL:N
Tim Fredricksen	"MTA Regional Transit Map"  Dating: "© 1996" on subway map; and "4/96" in bottom left corner of subway & regional maps.  Recto: subway map; verso: regional map.  Design: design direction David Jenkins, graphic design Michael Hertz Associates; "Design: Michael Hertz Associates."  Size: approximately 23¼ x 32¾ in. (TF).  Note: This is the first pilot edition of new format (later renamed "The Map"). This is Hertz's redesign of the classic map that was produced by the Tauranac committee in 1979. All the details are redrawn, but the main changes are: the map sheet is physically much larger; the map is dotted with bubbles showing bus connections; subway transfers are show with black lines rather than London-style white bridges; and route markers are less frequent. A second pilot was issued in June 1996; the new map become operational on Z-Card® maps in May 1997, and on pocket maps in January 1998.  "Subway Map" (regular)  Dating: "May 1996" on cover, "© 1996" on subway map.  Design: MTA Subway Map Committee, chaired by John Tauranac,	2004.19.455 PL:Y (ex eBay) PL:Y (ex eBay) TF:Y NYTM:N LF:N PL:N
Tim Fredricksen	"MTA Regional Transit Map"  Dating: "© 1996" on subway map; and "4/96" in bottom left corner of subway & regional maps.  Recto: subway map; verso: regional map.  Design: design direction David Jenkins, graphic design Michael Hertz Associates; "Design: Michael Hertz Associates."  Size: approximately 23¼ x 32¾ in. (TF).  Note: This is the first pilot edition of new format (later renamed "The Map"). This is Hertz's redesign of the classic map that was produced by the Tauranac committee in 1979. All the details are redrawn, but the main changes are: the map sheet is physically much larger; the map is dotted with bubbles showing bus connections; subway transfers are show with black lines rather than London-style white bridges; and route markers are less frequent. A second pilot was issued in June 1996; the new map become operational on Z-Card® maps in May 1997, and on pocket maps in January 1998.  "Subway Map" (regular)  Dating: "May 1996" on cover, "© 1996" on subway map.  Design: MTA Subway Map Committee, chaired by John Tauranac, graphic design by Michael Hertz Associates.	2004.19.455 PL:Y (ex eBay) PL:Y (ex eBay) TF:Y NYTM:N LF:N PL:N
Tim Fredricksen	"MTA Regional Transit Map"  Dating: "© 1996" on subway map; and "4/96" in bottom left corner of subway & regional maps.  Recto: subway map; verso: regional map.  Design: design direction David Jenkins, graphic design Michael Hertz Associates; "Design: Michael Hertz Associates."  Size: approximately 23¼ x 32¾ in. (TF).  Note: This is the first pilot edition of new format (later renamed "The Map"). This is Hertz's redesign of the classic map that was produced by the Tauranac committee in 1979. All the details are redrawn, but the main changes are: the map sheet is physically much larger; the map is dotted with bubbles showing bus connections; subway transfers are show with black lines rather than London-style white bridges; and route markers are less frequent. A second pilot was issued in June 1996; the new map become operational on Z-Card® maps in May 1997, and on pocket maps in January 1998.  "Subway Map" (regular)  Dating: "May 1996" on cover, "© 1996" on subway map.  Design: MTA Subway Map Committee, chaired by John Tauranac,	2004.19.455 PL:Y (ex eBay) PL:Y (ex eBay) TF:Y NYTM:N LF:N PL:N

Г		T
	<b>Printing:</b> run "54321."	NYTM:Y
	Advertisement: "Spring Downtown"	2004.19.457
	<b>Printing:</b> run "5432."	NYTM:Y
	Advertisement: "Steel, Stone and Backbone".	2010.20.30.46 (ex BHS)
	<b>Printing:</b> run "54."	NYTM:Y
	Advertisement: "Steel, Stone and Backbone".	2004.19.462
		2004.19.463
1996/05	"Subway Map" (multilingual)	NYTM:? (see * above)
CHRIHAV	Dating: cover "May 1996," map "© 1996"	LF:Y
SUBMUI	Design: MTA Subway Map Committee, chaired by John Tauranac,	
FOR ENGINE	graphic design by Michael Hertz Associates.	
THE REAL PROPERTY.	Edition: multilingual (English, Chinese, French, German, Italian,	
of the Control of the	Japanese, Korean, Spanish).	
	<b>Size:</b> 18½ x 22¼ in.	
Election DE	Printing: edition code: 22-30-1216	
South Ferry	Printing: run "543"	PL:Y (ex eBay)
> metacolisticae	Printing: run "54"	SP:Y
	Timang. run or	PL:N
1996/06	"MTA Regional Transit Map"	NYTM:Y
	Dating: "© 1996" on subway map; and "6/96" in bottom left corner of	2004.19.447
N N N N N N N N N N N N N N N N N N N		2004.19.447
5	subway & regional maps.	
DNAL TRANSIT MAP	Subway map on recto and regional map on verso.	2004.19.449
E /	Design: design direction David Jenkins, graphic design Michael	2004.19.450
B/J	Hertz Associates; "Design: Michael Hertz Associates."	LF:Y
	<b>Size:</b> 23 x 32½ in.	PL:Y (ex eBay)
9	<b>Notes</b> : This is the second pilot version of the new style of map.	
* WEA Appliance after recinization     #Appliance after recinization     * Londerstone after recinization     * Londerstone after recinization     * Londerstone after recinization     * Londerstone after recinization	Smaller size than the first, as seen below (April left, June right):	
1007/02	All BITA subways and railroads and their intercementals.  All Chamcious between MITA rail and bus services replant transit services replant transit services.  Photo: Tim Fredricksen  "Subways Man" (roomular)	IE·V
1997/03	"Subway Map" (regular)	LF:Y
CHBIIIAA	Dating: cover+map "March 1997," "© 1997."	
A O D W H I	Design: MTA Subway Map Committee, chaired by John Tauranac,	
THE DESCRIPTION OF THE PARTY OF	graphic design by Michael Hertz Associates.	
The state of the s	Edition: regular.	
min and a branch	<b>Size:</b> 18½ x 22¼ in.	
mary many many many many many many many	Printing: edition code "22-30-1209."	
Bruse Street	(a) Ads: "Jekyll+Hyde"   "Linda Eder"	NYTM:Y
South Ferry Shintened &	<b>Printing:</b> run "5432."	2004.19.493
→ the trail St. Accord		PL:Y (ex eBay)
1997/03	"Subway Map" (multilingual)	LF:Y
	Date: cover "March 1997," map "© 1997."	
	<b>Design:</b> MTA Subway Map Committee, chaired by John Tauranac,	
	graphic design by Michael Hertz Associates.	
	Edition: multilingual (English, Chinese, French, German, Italian,	
	Japanese, Korean, Spanish).	
	<b>Size:</b> 18½ x 22¼ in. <b>Printing:</b> edition code "22-30-1217."	
	rumma: eamon coae //-3U-1/1/.	1

		T
CHRILIAN	<b>Printing:</b> run "54321."	NYTM:Y
O U B W II I	Advertisements: "Modell's" x 2	2010.20.30.46 (ex BHS)
PROCEEDINGS OF THE PROCESS OF THE PR	<b>Note:</b> Yellow highlight on 350 stations that accept Metrocards.	2004.19.486
		PL:Y (ex eBay)
1 1 1 1 1 1 1 1 1 1 1 1 1 1 1 1 1 1 1	<b>Printing:</b> run "5432."	NYTM:Y
the fact of the second Street	Advertisements: "Jekyll+Hyde"   "Linda Eder."	2004.19.487
Breath Form	Note: notice for Metrocard Gold.	2004.19.488
19		
1997/07	"Subway Map" (regular)	LF:Y
CHRIHAV	Dating: cover+map "July 1997," "© 1997."	
SUDMAI	Design: MTA Subway Map Committee, chaired by John Tauranac,	
The state of the s	graphic design by Michael Hertz Associates.	
Service State Service	Edition: regular.	
Mary 23/ Common	<b>Size:</b> 18½ x 22¼ in.	
mar in an in	Printing: edition code "22-30-1209."	
Bankey CE	(a) Ads: "Jekyll+Hyde"   "Linda Eder."	NYTM:Y
South Farry Manufact II	<b>Printing:</b> run "54321."	2004.19.491
3 maria inches	7 mangram 0 10211	2004.19.492
		PL:Y (ex eBay)
1997/07	"Subway Map" (multilingual)	LF:Y
007/07	Dating: cover+map "July 1997," "© 1997."	
20AMHJ	Design: MTA Subway Map Committee, chaired by John Tauranac,	
A COMMENT DESCRIPTION	graphic design by Michael Hertz Associates.	
PERSONAL CONTROL OFFICE AND ADDRESS OF THE PERSONAL PROPERTY OF THE PER	Edition: multilingual (English, Chinese, French, German, Italian,	
	Japanese, Korean, Spanish).	
The same of the sa	Size: 18½ x 22¼ in.	
map to Broad Street	Size: 18½ x 22¼ in.   Printing: edition code "22-30-1217."	
South Ferry		NISZIPM • SZ
3 to 10 10 10 10 10 10 10 10 10 10 10 10 10	Printing: run "54321."	NYTM:Y 2004.19.489
	Advertisements: "Jekyll+Hyde"   "Linda Eder"	2004.19.489
4007/07	(Marylandar by Orderson and Dura Vialiania Mary)	PL:Y (ex eBay)
1997/07	"Manhattan by Subway and Bus: Visitor's Map"	NYTM:Y
MONHOTTON	Dating: cover+map "July 1997," "© 1997."	2004.19.496
SUS CONTRACTOR YES	On recto: subway map in the standard style but limited to Manhattan,	2004.19.497
015110825 X07	plus bus map for the same area.	2004.19.498
ace the of Na	<b>Size:</b> 21 x 25 in.	LF:Y
201	Printing: edition code "22-30-1220."	
9		
<b>发达</b> 工程	(a) Ads: "Lincoln Center"   "Mostly Mozart"	PL:Y (ex eBay)
	<b>Printing:</b> run "54321."	
1997/09	"Subway Map" (regular)	<del>-</del>
COLOR COLOR	Subway Map (regular)	LF:Y
CHDHIOU		LF:Y
SUBWAY	Dating: cover+map "September 1997," map "© 1997"	LF:Y
SUBWAY	Dating: cover+map "September 1997," map "© 1997" Design: MTA Subway Map Committee, chaired by John Tauranac,	LF:Y
SUBWAY	Dating: cover+map "September 1997," map "© 1997" Design: MTA Subway Map Committee, chaired by John Tauranac, graphic design by Michael Hertz Associates.	LF:Y
SUBWAY	Dating: cover+map "September 1997," map "© 1997" Design: MTA Subway Map Committee, chaired by John Tauranac, graphic design by Michael Hertz Associates. Edition: regular.	LF:Y
SUBWAY	Dating: cover+map "September 1997," map "© 1997" Design: MTA Subway Map Committee, chaired by John Tauranac, graphic design by Michael Hertz Associates. Edition: regular. Size: 18½ x 22¼ in.	LF:Y
SUBWAY	Dating: cover+map "September 1997," map "© 1997" Design: MTA Subway Map Committee, chaired by John Tauranac, graphic design by Michael Hertz Associates. Edition: regular. Size: 18½ x 22¼ in. Printing: edition code "22-30-1205."	
SUBWAY  Discontinuous de la continuous d	Dating: cover+map "September 1997," map "© 1997"  Design: MTA Subway Map Committee, chaired by John Tauranac, graphic design by Michael Hertz Associates.  Edition: regular.  Size: 18½ x 22¼ in.  Printing: edition code "22-30-1205."  Printing: run "5432."	NYTM:Y
SUBWAY	Dating: cover+map "September 1997," map "© 1997" Design: MTA Subway Map Committee, chaired by John Tauranac, graphic design by Michael Hertz Associates. Edition: regular. Size: 18½ x 22¼ in. Printing: edition code "22-30-1205."	NYTM:Y 2004.19.484
SUBWAY	Dating: cover+map "September 1997," map "© 1997"  Design: MTA Subway Map Committee, chaired by John Tauranac, graphic design by Michael Hertz Associates.  Edition: regular.  Size: 18½ x 22¼ in.  Printing: edition code "22-30-1205."  Printing: run "5432."	NYTM:Y 2004.19.484 2004.19.485
1997/09	Dating: cover+map "September 1997," map "© 1997" Design: MTA Subway Map Committee, chaired by John Tauranac, graphic design by Michael Hertz Associates. Edition: regular. Size: 18½ x 22¼ in. Printing: edition code "22-30-1205."    Printing: run "5432."   Advertisements: "Jackie"   "Sandals"	NYTM:Y 2004.19.484 2004.19.485 PL:Y (ex eBay)
1997/09	Dating: cover+map "September 1997," map "© 1997" Design: MTA Subway Map Committee, chaired by John Tauranac, graphic design by Michael Hertz Associates. Edition: regular. Size: 18½ x 22¼ in. Printing: edition code "22-30-1205."  Printing: run "5432." Advertisements: "Jackie"   "Sandals"  "Subway Map" (multilingual)	NYTM:Y 2004.19.484 2004.19.485 PL:Y (ex eBay) LF:Y
1997/09 SUBURY	Dating: cover+map "September 1997," map "© 1997" Design: MTA Subway Map Committee, chaired by John Tauranac, graphic design by Michael Hertz Associates.  Edition: regular. Size: 18½ x 22¼ in. Printing: edition code "22-30-1205."  Printing: run "5432." Advertisements: "Jackie"   "Sandals"  "Subway Map" (multilingual) Dating: cover+map "September 1997," map "© 1997."	NYTM:Y 2004.19.484 2004.19.485 PL:Y (ex eBay)
Control of	Dating: cover+map "September 1997," map "© 1997" Design: MTA Subway Map Committee, chaired by John Tauranac, graphic design by Michael Hertz Associates.  Edition: regular. Size: 18½ x 22¼ in. Printing: edition code "22-30-1205."  Printing: run "5432." Advertisements: "Jackie"   "Sandals"  "Subway Map" (multilingual) Dating: cover+map "September 1997," map "© 1997." Design: MTA Subway Map Committee, chaired by John Tauranac,	NYTM:Y 2004.19.484 2004.19.485 PL:Y (ex eBay) LF:Y
Committee of the Commit	Dating: cover+map "September 1997," map "© 1997" Design: MTA Subway Map Committee, chaired by John Tauranac, graphic design by Michael Hertz Associates.  Edition: regular. Size: 18½ x 22¼ in. Printing: edition code "22-30-1205."  Printing: run "5432." Advertisements: "Jackie"   "Sandals"  "Subway Map" (multilingual) Dating: cover+map "September 1997," map "© 1997." Design: MTA Subway Map Committee, chaired by John Tauranac, graphic design by Michael Hertz Associates.	NYTM:Y 2004.19.484 2004.19.485 PL:Y (ex eBay) LF:Y
Committee of the Commit	Dating: cover+map "September 1997," map "© 1997" Design: MTA Subway Map Committee, chaired by John Tauranac, graphic design by Michael Hertz Associates.  Edition: regular. Size: 18½ x 22¼ in. Printing: edition code "22-30-1205."  Printing: run "5432." Advertisements: "Jackie"   "Sandals"  "Subway Map" (multilingual) Dating: cover+map "September 1997," map "© 1997." Design: MTA Subway Map Committee, chaired by John Tauranac, graphic design by Michael Hertz Associates. Edition: multilingual (7 languages: English, French, Spanish,	NYTM:Y 2004.19.484 2004.19.485 PL:Y (ex eBay) LF:Y
Committee of the Commit	Dating: cover+map "September 1997," map "© 1997" Design: MTA Subway Map Committee, chaired by John Tauranac, graphic design by Michael Hertz Associates.  Edition: regular. Size: 18½ x 22¼ in. Printing: edition code "22-30-1205."  Printing: run "5432." Advertisements: "Jackie"   "Sandals"  "Subway Map" (multilingual) Dating: cover+map "September 1997," map "© 1997." Design: MTA Subway Map Committee, chaired by John Tauranac, graphic design by Michael Hertz Associates. Edition: multilingual (7 languages: English, French, Spanish, German, Italian Chinese, Japanese).	NYTM:Y 2004.19.484 2004.19.485 PL:Y (ex eBay) LF:Y
Committee of the Commit	Dating: cover+map "September 1997," map "© 1997" Design: MTA Subway Map Committee, chaired by John Tauranac, graphic design by Michael Hertz Associates.  Edition: regular. Size: 18½ x 22¼ in. Printing: edition code "22-30-1205."  Printing: run "5432." Advertisements: "Jackie"   "Sandals"  "Subway Map" (multilingual) Dating: cover+map "September 1997," map "© 1997." Design: MTA Subway Map Committee, chaired by John Tauranac, graphic design by Michael Hertz Associates. Edition: multilingual (7 languages: English, French, Spanish, German, Italian Chinese, Japanese). Printing code: "22-30-1218."	NYTM:Y 2004.19.484 2004.19.485 PL:Y (ex eBay) LF:Y PL:Y (ex TF)
Committee of the Commit	Dating: cover+map "September 1997," map "© 1997" Design: MTA Subway Map Committee, chaired by John Tauranac, graphic design by Michael Hertz Associates.  Edition: regular. Size: 18½ x 22¼ in. Printing: edition code "22-30-1205."  Printing: run "5432." Advertisements: "Jackie"   "Sandals"  "Subway Map" (multilingual) Dating: cover+map "September 1997," map "© 1997." Design: MTA Subway Map Committee, chaired by John Tauranac, graphic design by Michael Hertz Associates. Edition: multilingual (7 languages: English, French, Spanish, German, Italian Chinese, Japanese).	NYTM:Y 2004.19.484 2004.19.485 PL:Y (ex eBay) LF:Y PL:Y (ex TF)
Control of	Dating: cover+map "September 1997," map "© 1997" Design: MTA Subway Map Committee, chaired by John Tauranac, graphic design by Michael Hertz Associates.  Edition: regular. Size: 18½ x 22¼ in. Printing: edition code "22-30-1205."  Printing: run "5432." Advertisements: "Jackie"   "Sandals"  "Subway Map" (multilingual) Dating: cover+map "September 1997," map "© 1997." Design: MTA Subway Map Committee, chaired by John Tauranac, graphic design by Michael Hertz Associates. Edition: multilingual (7 languages: English, French, Spanish, German, Italian Chinese, Japanese). Printing code: "22-30-1218."	NYTM:Y 2004.19.484 2004.19.485 PL:Y (ex eBay) LF:Y PL:Y (ex TF)

1997/11	"Subway Map" (multilingual)  Dating: cover+map "November 1997," "© 1997."  Design: MTA Subway Map Committee, chaired by John Tauranac, graphic design by Michael Hertz Associates  Edition: multilingual (8 languages: English, Chinese, French, German, Italian, Japanese, Korean, Spanish).  Size: 18½ x 22¼ in.  Printing code: "22-30-1218"  Printing: run "5432."  Advertisements: Rockettes x 2.	NYTM:Y 2004.19.480 2004.19.481 PL:Y (ex eBay)
1997/12	Tim Fredricksen reports hearing a rumour of an edition in December	
	1997, but this has not been substantiated [ref.31].	
Series: Gordani 1998/01 the man  - Manhara of July Series of Serie	"The Map" (regular)  Design: design direction by Chuck Gordanier; graphic design by Michael Hertz Associates; "Design: Michael Hertz Associates."  Dating: subway map "© 1998," regional map "1/98."  Size: 23 x 32½ in.  Printing: edition code "22-30-1222."  Notes:  This was a major redesign now under the direction of Chuck Gordanier, graphic design by Michael Hertz Associates, which had been piloted in 1996.  The launch of the new map coincided with the start of disruption due to the reconstruction of the IND 63rd Street tunnel, which seems to have required a lot of versions in this year. In this first edition, the closure is scheduled for January 4.  The tunnel from 6th Avenue under Central Park to 63rd Street and out to Queens is shown from January 1998 to January 1999. This tunnel appeared only once before (1995); next appears in 2016.  From this edition onward, print run numbers are omitted.	NYTM:Y 2013.49.21 2013.49.22 LF:Y PL:Y (ex eBay)

# 1998/02 the

# "The Map" (regular)

**Dating:** map "1/98," "© 1998" but mapside announcement refers to a change in February 1988.

**Design:** design direction by Chuck Gordanier; graphic design by Michael Hertz Associates; "Design: Michael Hertz Associates."

Size: 23 x 321/2 in.

Printing: edition code "22-30-1224."

**Note:** The closure of the IND 63<sup>rd</sup> Street tunnel has been delayed to February 22, and it actually stayed closed till May 22, 1999. A note is also added, on disruption caused by reconstruction of the Lenox Line.



#### NYTM:N

LF:N

PL:Y (ex eBay)





### "The Map" (regular)

Dating: map "March 1998," "© 1998."

**Design:** design direction by Chuck Gordanier; graphic design by Michael Hertz Associates; "Design: Michael Hertz Associates."

Size: 23 x 321/2 in.

Printing: edition code "22-30-1226."

**Note:** Advisory on the Lenox Line Reconstruction is expanded. A third advisory is added, on changes to the B and C services.



#### NYTM:N

LF:Y

PL:Y (ex eBay)

# 1998/03



#### "The Official New York City Tennis Subway Map"

Dating: map "March 1998," "© 1998

Special edition: Verso has subway map annotated with tennis

venues.

**Design:** design direction by Chuck Gordanier; graphic design by Michael Hertz Associates; "Design: Michael Hertz Associates."

Size: 23 x 321/2 in.

Printing: edition code "22-30-1226"

NYTM:Y

2004.19.505 2004.19.506 2004.19.507

11767 LF:Y

PL:Y (ex eBay)

## 1998/05 "The Map" (regular) NYTM:? (see \* above) Dating: cover+map "May 1998," "© 1998." LF:Y **Design:** design direction by Chuck Gordanier; graphic design by PL:Y (ex eBay) Michael Hertz Associates; "Design: Michael Hertz Associates." Size: 23 x 321/2 in. Printing: edition code "22-30-1226." Note: A fourth advisory is added, on the disruption caused by reconstruction of the Franklin Avenue Shuttle. The advisories in this corner now start encroaching on Staten Island. 1998/07 "The Map" (regular) NYTM:Y 2004.19.499 (ex JT) Dating: cover+map "July 1998," "© 1998." Design: design direction by Chuck Gordanier; graphic design by 2004.19.500 Michael Hertz Associates; "Design: Michael Hertz Associates." 2013.49.16 LF:Y Mapside announcements: • "Franklin Avenue Shuttle | July 24, 1998 - December 1999" PL:Y (ex eBay) • "Reconstruction E and F changes | July 29, 1998 - Sept 8, 1998" • "Lenox Line Reconstruction | March 1 - October 1998" Size: 23 x 321/2 in. Printing: edition code "22-30-1226" [unchanged from March]. 1998/10 "The Map" (regular) NYTM:Y Dating: cover+map "October 1998," "© 1998." 2004.19.501 2004.19.502 Size: 23 x 321/2 in. LF:Y Design: design direction by Chuck Gordanier; graphic design by Michael Hertz Associates; "Design: Michael Hertz Associates." PL:Y (ex eBay) Printing: edition code "22-30-1228" Note: Lenox Avenue reconstruction is completed, and the number of advisories is reduced to two 1999/01 "The Map" (regular) NYTM:Y Dating: cover "January 1999", map "© 1999 ... January 1999." 2004.19.508 2004.19.509 Design: design direction by Chuck Gordanier; graphic design by Michael Hertz Associates; "Design: Michael Hertz Associates." LF:Y Size: probably 23 x 321/2 in. PL:Y (ex TF)

Printing: edition code "22-30-1228."

1999/05 the map  1 if having not significant or sig	"The Map" (regular)  Dating: cover+map "May 1999," "© 1999."  Design: design direction by Chuck Gordanier; graphic design by Michael Hertz Associates; "Design: Michael Hertz Associates."  Size: 23 x 32½ in.  Printing: edition code "22-30-1230."  Note: Reconstruction of the IND 63rd St tunnel finishes on May 22.	NYTM:Y
	(a) NO Sponsor	2010.20.30.46 (BHS) PL:Y (ex eBay)
	(b) Cover: "Compliments of Bell Atlantic Yellow Pages"	PL:Y (ex eBay)
1999/05	"The Official New York City Tennis Subway Map" (tennis)  Dating: cover+map "May 1999," "© 1999."  Edition: tennis special (verso has subway map annotated with tennis venues).  Design: design direction by Chuck Gordanier; graphic design by Michael Hertz Associates; "Design: Michael Hertz Associates."  Size: 23 x 32½ in.  Printing: edition code "22-30-1230."	NYTM:Y 2010.20.30.46 (ex BHS) LF:Y (says "March") PL:Y (ex eBay)
1999/07 the map of the state of	"The Map" (regular)  Dating: cover+map "July 1999," "© 1999."  Design: design direction by Chuck Gordanier; graphic design by Michael Hertz Associates; "Design: Michael Hertz Associates."  Size: 23 x 32½ in.  Printing: edition code "22-30-1230."	NYTM:Y 2013.49.23 2010.20.30.46 (BHS) LF:Y PL:Y (ex eBay)
1999/09	"The Map" (regular)  Dating: cover+map "September 1999," "© 1999."  Design: design direction by Chuck Gordanier; graphic design by Michael Hertz Associates; "Design: Michael Hertz Associates."  Size: 23 x 32½ in.  Printing: edition code "22-30-1232."	NYTM:Y 2010.20.30.46 (BHS) LF:Y PL:N
1999/12  the map p  - Will salvary red colored and the colored	"The Map" (regular)  Dating: cover+map "December 1999," "© 1999."  Design: design direction by Chuck Gordanier; graphic design by Michael Hertz Associates; "Design: Michael Hertz Associates."  Size: 23 x 32½ in.  Printing: edition code "22-30-1232."	NYTM:Y 2013.49.24 LF:Y PL:Y (ex TF)
2000/02	"The Map" (regular)  Dating: cover+map "February 2000," map "© 2000."  Design: design direction by Chuck Gordanier; graphic design by Michael Hertz Associates; "Design: Michael Hertz Associates."  Edition: regular.  Size: 23 x 32½ in.  Printing: edition code "22-30-1232."	NYTM:Y 2013.49.27 LF:Y PL:N SP:Y

_		
the man better the second of t	"The Map" (multilingual)  Dating: cover+map "March 2000," map "© 2000."  Design: design direction by Chuck Gordanier; graphic design by Michael Hertz Associates; "Design: Michael Hertz Associates."  Edition: multilingual (English, Chinese, French, German, Italian, Japanese, Korean, Spanish).  Size: 23 x 32½ in.  Printing: edition code "22-30-1235."	NYTM:Y 2004.19.549 2010.20.30.46 LF:Y PL:Y (ex eBay)
the map   "Will always and a spiriture from the spi	"The Map" (regular)  Dating: cover+map "May 2000," map "© 2000."  Design: design direction by Chuck Gordanier; graphic design by Michael Hertz Associates; "Design: Michael Hertz Associates."  Edition: regular.  Size: 23 x 32½ in.  Printing: edition code "22-30-1232."	NYTM:? (see * above) LF:Y PL:Y (ex eBay)
2000/05	"The Map" (multilingual)  Dating: cover+map "May 2000," map "© 2000."  Design: design direction by Chuck Gordanier; graphic design by Michael Hertz Associates; "Design: Michael Hertz Associates."  Edition: multilingual (English, Chinese, French, German, Italian, Japanese, Korean, Spanish).  Size: probably 23 x 32½ in.	NYTM:? (see * above) LF:Y PL:N
the map of the state of the sta	"The Map" (regular)  Dating: cover "October 2000", map "© 2000 October 2000."  Design: design direction by Chuck Gordanier; graphic design by Michael Hertz Associates; "Design: Michael Hertz Associates."  Edition: regular.  Size: 23 x 32½ in.  Printing: edition code "22-30-1232."	NYTM:Y 2013.49.25 2013.49.26 2004.19.552 LF:Y PL:Y (ex eBay)
2000/10	"The Map" (multilingual)  Dating: cover+map "October 2000," map "© 2000."  Design: design direction by Chuck Gordanier; graphic design by Michael Hertz Associates; "Design: Michael Hertz Associates."  Edition: multilingual (English, Chinese, French, German, Italian, Japanese, Korean, Spanish).  Size: probably 23 x 32½ in.	NYTM:? (see * above) LF:Y PL:N
2001/01 the map or a second part of the map or a second part of the map of th	"The Map" (regular)  Dating: cover+map "January 2001," map "© 2001."  Design: design direction by Chuck Gordanier; graphic design by Michael Hertz Associates; "Design: Michael Hertz Associates."  Edition: regular.  Size: 23 x 32½ in.  Printing: edition code "22-30-1233"  Advertisement: "All Aboard!"	NYTM:Y (see * above) 2004.19.515 2004.19.516 LF:Y PL:Y (ex eBay)
2001/01  the days per   and polymers  and po	"The Map" (multilingual)  Dating: cover+map "January 2001," map "© 2001."  Design: design direction by Chuck Gordanier; graphic design by Michael Hertz Associates; "Design: Michael Hertz Associates."  Edition: multilingual (English, Chinese, French, German, Italian, Japanese, Korean, Spanish).  Size: 23 x 32½ in.  Printing: edition code "22-30-1236."	NYTM:Y 2013.49.12 LF:Y PL:Y (ex eBay)

the map of the state of the sta	"The Map" (regular)  Dating: cover+map "March 2001," map "© 2001."  Design: design direction by Chuck Gordanier; graphic design by Michael Hertz Associates; "Design: Michael Hertz Associates."  Edition: regular.  Size: 23 x 32½ in.  Printing: edition code "22-30-1233."	NYTM:Y 2004.19.517 LF:Y PL:Y (ex eBay)
2001/03 temnis subway	"The Official New York City Tennis Subway Map"  Dating: map "March 2001," map "© 2001."  Design: design direction by Chuck Gordanier; graphic design by Michael Hertz Associates.  Edition: tennis special. Recto regular subway map, verso annotated map showing tennis courts (latter: "Map Editor – Tamara Ketler   Graphic Design - Michael Hertz Associates   Field Research – Subutay Musluoglu").  Size: 23 x 32½ in.  Printing: edition code "22-30-1233."	NYTM:N LF:Y PL:Y (ex eBay)
Revisited  The Revisi	"The Map" (multilingual)  Dating: cover+map "March 2001," map "© 2001."  Design: design direction by Chuck Gordanier; graphic design by Michael Hertz Associates; "Design: Michael Hertz Associates."  Edition: multilingual (English, Chinese, French, German, Italian, Japanese, Korean, Spanish).  Size: 23 x 32½ in.  Printing: edition code "22-30-1236."	NYTM:Y 2013.49.13 LF:Y PL:Y (ex eBay)
2001/07 the map of the control of th	"The Map" (regular)  Dating: cover+map "July 2001," map "© 2001."  Design: design direction by Chuck Gordanier; graphic design by Michael Hertz Associates; "Design: Michael Hertz Associates."  Edition: regular.  Size: 23 x 32½ in.  Printing: edition code "22-30-1234."	NYTM:Y 2004.19.518 LF:Y PL:Y (ex eBay)
2001/07  The map of th	"The Map" (multilingual)  Dating: cover+map "July 2001," map "© 2001"  Design: design direction by Chuck Gordanier; graphic design by Michael Hertz Associates; "Design: Michael Hertz Associates."  Edition: multilingual (English, Chinese, French, German, Italian, Japanese, Korean, Spanish).  Size: 23 x 32½ in.  Printing: edition code "22-30-1237."	NYTM:? (see * above) LF:Y PL:Y (ex eBay)
beneath them. Al emergency maps genuine digital pr	l, 2001, a terrorist attack destroyed both towers of the World Trade Cer though Michael Hertz Associates was at this time the graphic design co were designed and executed by TA graphic designer David Jenkins. T ints and not photocopies of the color editions.	nsultant for the subway map, the
2001/09/17	"MTA New York City Subway" (disruption)  Dating: headline "Subway Service as of 9/17/01."  Design: design direction by Chuck Gordanier; graphic design by Michael Hertz Associates; modified by David Jenkins for the 9/11 service disruption.  Verso: blank.  Size: 10¾ X 17 in., unfolded.  Notes: #1 train terminates at 14 <sup>th</sup> Street (instead of WTC); #2 and #3 trains run local to Brooklyn.	
	a Black & white print: Franklin & Chambers Streets omitted	NYTM:Y 2013.49.128 2004.19.519 2004.19.520 PL: Y (ex BM ex HD)

	b	color print; Franklin Street station shown re-opened.	PL:Y (ex eBay)
	С	black & white photocopy of color print.	PL:Y (ex eBay)
2001/09/19	"MT	A New York City Subway"	
	word <b>Des</b>	ing: subheading states Wednesday, September 19. (Precise ding changes: see below.) ign: design direction by Chuck Gordanier; graphic design by hael Hertz Associates; modified by David Jenkins for the 9/11	
	servi Vers Size	ice disruption. so: blank. : black and white 10% X 17 in., color 11 x 17 in., unfolded.	
	а	<ul> <li>Black and white print.</li> <li>Subheading: "Subway Service as of 9/19/01."</li> <li>The WTC area is shown in an inset placed beneath Brooklyn, to the East of Staten Island.</li> </ul>	NYTM:Y 2013.49.128
	b	<ul> <li>Black and white print.</li> <li>Subheading: "Subway Service as of Wed 9/19."</li> <li>The WTC area is shown in an inset on top of Staten Island (from this edition onwards).</li> <li>Franklin Street shown as closed again.</li> </ul>	NYTM:Y 2013.49.128 2004.19.523 2013.49.128 PL:Y (ex eBay)?
	С	<ul> <li>Black and white print.</li> <li>Subheading: "Subway Service as of Wed 9/19."</li> <li>Closed stations are indicated in bubbles, presumably because grayed-out text was not clear.</li> </ul>	2004.19.521 2004.19.522 PL:Y (ex BM ex HD)
	d	<ul> <li>Color print.</li> <li>Subheading: "Subway Service as of Wed 9/19."</li> <li>Franklin Street printed in red (= closed)</li> <li>"Uncut sheet of four maps This version pulled during printing due to error (never circulated)."</li> </ul>	Probably never cut and distributed  NYTM:Y 2004.19.528 2004.19.529
	е	<ul> <li>Color print.</li> <li>Subheading: "Subway Service as of Wed 9/19."</li> <li>Franklin Street printed in red (= closed) but overprinted in black (= open).</li> </ul>	NYTM:Y 2013.49.128 2004.19.524 2004.19.525 2004.19.526 2004.19.527 PL:Y (ex eBay)
2001/09/19 Avrillo Barryax (1715) 1715)	<b>Dati</b> 2001	e Map" (regular) ing: cover "Revised service effective 9/19/01," map "September 1," "© 2001." ign: design direction by Chuck Gordanier; graphic design by	NYTM:Y 2004.19.530 2004.19.531 2004.19.532
Silf Market and sender Protection     Silf Market and Sil	Mich mod Vers Edit	nael Hertz Associates; "Design: Michael Hertz Associates." ified by Chuck Gordanier for the 9/11 service disruption. so: regional rail map ifion: 9/11 special.	2004.47.11.1 LF:Y PL:Y (ex eBay)
2001/10/01	Note	eting: edition code "22-30-1231" [sic]. E: Wall Street station (on IRT Lexington Avenue line) reopened. EA New York City Subway"	NYTM:Y
200 17 10/101	Dati 2001 Desi Mich serv	ing: headline "Subway Service as of Mon 10/1," map "October 1   © 2001." "Updated 10/1 12pm." (TM) ign: design direction by Chuck Gordanier; graphic design by hael Hertz Associates; modified by David Jenkins for the 9/11 ice disruption. so: blank.	2004.47.14 2013.49.128 2004.19.533 2004.19.534 PL:Y (ex eBay)
	Size	e: 10¾ X 17 in., unfolded. e: Chambers Street station (on the IRT 7 <sup>th</sup> Avenue line) reopened.	

2001/10/05	"MTA New York City Subway"  Dating: headline "Subway Service as of Fri 10/5," map "October	PBL: Y (ex BM ex HD)
	2001  © 2001."	
	Design: design direction by Chuck Gordanier; graphic design by	
	Michael Hertz Associates; modified by David Jenkins for the 9/11	
	service disruption.	
	Verso: blank.	
	Size: 10 <sup>3</sup> 4 X 17 in., unfolded.	
	Note: Cambers St (A,C) now showing as open.  Note: There is uncertainty whether this edition was circulated to	
	riders. PBL's specimen was included in stash of pristine 9/11 maps	
	from the estate of Hugh Dunne, which was not circulated.	
2001/10/28	"MTA New York City Subway"	NYTM:Y
	<b>Dating:</b> headline "Subway Service as of Sun 10/28," map "October	2013.49.128
	2001 © 2001."	2004.47.13 (5 copies)
	Design: design direction by Chuck Gordanier; graphic design by	2004.19.535
	Michael Hertz Associates; modified by David Jenkins for the 9/11	2004.19.536
	service disruption.	2004.19.537
	Verso: blank.	2004.19.538
	Size: 10 <sup>3</sup> / <sub>4</sub> X 17 in., unfolded.	2004.19.539 2004.19.540
	Note: Chambers Street station (on the IND 8th Avenue line) and Park	2004.19.540
	Place (on the IRT 7 <sup>th</sup> Avenue line) reopened.	PL:Y (ex eBay)
	Large photocopy of the same edition, size 23 5/16 x 36 1/8 in.	NYTM:Y
	The usage of this map is unknown.	2004.19.542
		2004.19.543
		2004.19.544
2001/09 to 11	"September 11 Recovery Service"	NYTM:Y
	The TM catalog describes this set as: "44 maps, black and colored	2013.49.128
	ink on paper" "A series of maps continually edited and published	
	by the MTA between September 19, 2001- November 19, 2001,	
	displaying the changing status of service as affected by the aftermath	
	of the September 11 attack on the World Trade Center."	
	This folder comprises two groups of maps: (i) subway maps, which are miniature versions of the regular system map, edited to show	
	service changes. (ii) Street maps of lower Manhattan. The editions of	
	the subway map in this folder are as follows:	
	9/17 – version (a), black and white version (11 x 17 in.)	
	9/19 – version (a), black and white (11 x 17 in.)	
	9/19 – version (b), black and white (11 x 17 in.)	
	• 9/19 – version (e), color (10¾ x 17 in.)	
	• 10/01 – color (10¾ x 17 in.)	
	The black-and-white specimens in this folder are printed on paper	
	with a blue-tinted back.	
2001/12	"The Map" (multilingual)	NYTM:N
brander 2011	Dating: cover+map "December 2001," map "© 2001"	LF:Y
LIIC	<b>Design:</b> design direction by Chuck Gordanier; graphic design by	PL:Y (ex eBay)
	Michael Hertz Associates; "Design: Michael Hertz Associates."	
- 470 billions and functions from the Constitution of Printed States 6 (1-20-9-40-5) (2)	Edition: multilingual (English, Chinese, French, German, Italian,	
- min the track of a second or a second	Japanese, Korean, Spanish).  Size: 23 x 32½ in.	
Table 1970 and	Size: 23 x 32½ in.  Printing: edition code "22-30-1238."	
Total Control of the	Filmung. edition tode 22-30-1230.	
20004/400		2777774.77
2001/12	"The Map" (regular)	NYTM:Y
the	Dating: cover+map "December 2001," map "© 2001"	2004.19.545
man	<b>Design:</b> design direction by Chuck Gordanier; graphic design by Michael Hertz Associates; "Design: Michael Hertz Associates."	LF:Y PL:Y (ex eBay)
IIIah	Edition: regular.	In. I (ev epah)
Major consequence     Major consequence	<b>Size:</b> 23 x 32½ in.	
Species MM Sphrays, not found, house, not tithey regiment bound	<b>Printing:</b> edition code "22-30-1239."	
MIA Selegou and Tanjustr containing.		
		Í

0000/0/	(CPP1 - B.B 11 / 1/11 1)	T
2002/01	"The Map" (multilingual)  Dating: cover+map "January 2002," map "© 2002."	NYTM:Y 2004.47.19.1
the	<b>Design:</b> design direction by Chuck Gordanier; graphic design by	2004.47.19.2
map	Michael Hertz Associates; "Design: Michael Hertz Associates."	LF:Y
THE MANUS OF MINIOR. THE REPORT OF THE PROPERTY OF THE PROPERT	Edition: multilingual (English, Chinese, French, German, Italian,	PL:Y (ex eBay)
Option Co. Area of Co.	Japanese, Korean, Spanish). <b>Size:</b> 23 x 32½ in.	
Transaction of the Control of the Co	<b>Printing:</b> edition code "22-30-1238."	
**************************************		
2002/01	"The Map" (regular)	NYTM:N
January 2002	Dating: cover+map "January 2002," map "© 2002"	LF:Y
tne	<b>Design:</b> design direction by Chuck Gordanier; graphic design by	PL:Y (ex eBay)
map	Michael Hertz Associates.	
Hills conveye not sourced a sourcedor referends.      Magne connegions.	Edition: regular. Size: 23 x 32½ in.	
Spinner MS spinner, ral line, bean, and time reliant trent	<b>Printing:</b> edition code "22-30-1239."	
* MIX Solipse and Tennett creatings	Note: from this date on, the regular map drops the legend "Design:	
	Michael Hertz Associates," although the multilingual map retains it up	
2002/03	to and including 2009. "The Map" (multilingual)	NYTM:Y
COMP   100   100   100	Dating: cover+map "March 2002," map "© 2002"	2004.47.21.1
the	Design: design direction by Chuck Gordanier; graphic design by	2004.47.21.2
map	Michael Hertz Associates; "Design: Michael Hertz Associates."	LF:Y
ATE Extrement Assemble the text common of the Common of th	Edition: multilingual (English, Chinese, French, German, Italian,	PL:Y (ex eBay)
- PANS STA, VANS DE STANDS - STANDARD STANDARD STANDARD - VANDARD STANDARD	Japanese, Korean, Spanish). <b>Size:</b> 23 x 32½ in.	
manufacture of the same of the	<b>Printing:</b> edition code "22-30-1238."	
An annual train lines		
2002/03	"The Map" (regular)	NYTM:Y
the	<b>Dating:</b> cover+map "March 2002," map "© 2002"	2004.47.22.1
map	<b>Design:</b> design direction by Chuck Gordanier; graphic design by Michael Hertz Associates.	2004.47.22.2 LF:Y
e life animaya ani animaya minani	Edition: regular.	PL:Y (ex eBay)
Militar concentrate     Militarian MES AUDITOR     Militarian Lind     Militarian Content     Militarian Content	<b>Size:</b> 23 x 32½ in.	_
With Minisper and Tennet Contained	Printing: edition code "22-30-1239."	
2002/06	"The Map" (multilingual)	NYTM:N
COMM 1 - 1 - 4 EXEC	<b>Dating:</b> cover+map "June 2002," map "© 2002"	LF:Y
the	Design: design direction by Chuck Gordanier; graphic design by	PL:Y (ex eBay)
map	Michael Hertz Associates; "Design: Michael Hertz Associates."	
*#1 Species on February Par San Associates on Company (Sec. On Co. Associates)	Edition: multilingual (English, Chinese, French, German, Italian, Japanese, Korean, Spanish).	
Office of Parketonian  - Parket of Parketonian  - Parket of Parketonian  - Parket Office of Parketonian  -	Size: 23 x 32½ in.	
Inheritan.	Printing: edition code "22-30-1238."	
The second secon		
2002/06	"The Map" (regular)	NYTM:N
the same	<b>Dating:</b> cover+map "June 2002," "© 2002"	LF:Y
man	<b>Design:</b> design direction by Chuck Gordanier; graphic design by	PL:Y (ex eBay)
4 MS solvery and solvery and solvery and solvery solvery and solvery solvery and solvery solve	Michael Hertz Associates.  Edition: regular.	
Major transplant     Anterior NTA address,     or read, Mann, and     the registed lovel	<b>Size:</b> 23 x 32½ in.	
Mill hings and beauti unating	Printing: edition code "22-30-1239."	
**************************************		

2002/09  The Control of the Control	"The Map" (multilingual)  Dating: cover+map "September 2002," map "© 2002"  Design: design direction by Chuck Gordanier; graphic design by Michael Hertz Associates; "Design: Michael Hertz Associates."  Edition: multilingual (English, Chinese, French, German, Italian, Japanese, Korean, Spanish).  Size: 23 x 32½ in.  Printing: edition code "22-30-1240."  Note: This edition launched several design changes: new cover; richer colours (blue water bodies, beige land masses, green parks); gray heading-bar in bus bubbles; sanserif font in borough names,  "The Map" (regular)  Dating: cover+map "September 2002," map "© 2002"  Design: design direction by Chuck Gordanier; graphic design by Michael Hertz Associates.  Edition: regular.  Size: 23 x 32½ in.  Printing: edition code "22-30-1245."	NYTM:N LF:Y PL:Y (ex eBay) NYTM:Y 2007.3.8 (ex KCB) 2004.47.20.1 LF:Y PL:Y (ex eBay)
the map of the second of the s	"The Map" (multilingual)  Dating: cover+map "January 2003," map "© 2003."  Design: design direction by Chuck Gordanier; graphic design by Michael Hertz Associates; "Design: Michael Hertz Associates."  Edition: multilingual (English, Chinese, French, German, Italian, Japanese, Korean, Spanish).  Size: 23 x 32½ in.  Printing: edition code "22-30-1240"	NYTM:Y 2004.19.556 2004.19.557 2004.19.558 LF:Y PL:Y (eBay)
2003/01 the map	"The Map" (regular)  Dating: cover+map "January 2003," map "© 2003"  Design: design direction by Chuck Gordanier; graphic design by Michael Hertz Associates.  Edition: regular.  Size: 23 x 32½ in.  Printing: edition code "22-30-1245"	NYTM:Y 2004.19.553 2004.19.554 2004.19.555 2004.19.559 2004.19.560 2004.19.561 LF:Y PL:Y (eBay)
2003/03	"The Map" (multilingual)  Dating: cover+map "March 2003," map "© 2003"  Design: design direction by Chuck Gordanier; graphic design by Michael Hertz Associates; "Design: Michael Hertz Associates."  Edition: multilingual (English, Chinese, French, German, Italian, Japanese, Korean, Spanish).	NYTM:? (see ** above) LF:Y PL:N
2003/03  the map  **Among 1995  **Among 1995	"The Map" (regular)  Dating: cover+map "March 2003," map "© 2003."  Design: design direction by Chuck Gordanier; graphic design by Michael Hertz Associates.  Edition: regular.  Size: 23 x 32½ in.  Printing: edition code "22-30-1245"	NYTM:? (see * above) LF:Y PL:Y (ex eBay)
2003/05 the Major State of Sta	"The Map" (multilingual)  Dating: cover+map "May 2003," map "© 2003."  Design: design direction by Chuck Gordanier; graphic design by Michael Hertz Associates; "Design: Michael Hertz Associates."  Edition: multilingual (English, Chinese, French, German, Italian, Japanese, Korean, Spanish).  Size: 23 x 32½ in.  Printing: edition code "22-30-1241."	NYTM:? (see ** above) LF:Y PL:Y (ex eBay)

2003/05 the map  - Silver and or silver and	"The Map" (regular)  Dating: cover+map "May 2003," map "© 2003."  Design: design direction by Chuck Gordanier; graphic design by Michael Hertz Associates.  Edition: regular.  Size: 23 x 32½ in.  Printing: edition code "22-30-1246."	NYTM:? (see * above) LF:Y PL:Y (ex eBay)
the formation of the control of the	"The Map" (multilingual)  Dating: cover+map "September 2003," map "© 2003."  Design: design direction by Chuck Gordanier; graphic design by Michael Hertz Associates; "Design: Michael Hertz Associates."  Edition: multilingual (English, Chinese, French, German, Italian, Japanese, Korean, Spanish).  Size: 23 x 32½ in.  Printing: edition code "22-30-1241."  Note: map redrawn & recolored.	NYTM:? (see ** above) LF:Y PL:Y (ex eBay)
2003/09 the map  - small	"The Map" (regular)  Dating: cover+map "September 2003," map "© 2003."  Design: design direction by Chuck Gordanier; graphic design by Michael Hertz Associates.  Edition: regular.  Size: 23 x 32½ in.  Printing: edition code "22-30-1246."	NYTM:? (see * above) LF:Y PL:Y (ex eBay)
2003/12  The Good Tool Tool Tool Tool Tool Tool Tool T	"The Map" (multilingual)  Dating: cover+map "December 2003," map "© 2003."  Design: design direction by Chuck Gordanier; graphic design by Michael Hertz Associates; "Design: Michael Hertz Associates."  Edition: multilingual (English, Chinese, French, German, Italian, Japanese, Korean, Spanish).  Size: 23 x 32½ in.  Printing: edition code "22-30-1241."	NYTM:Y 2013.49.8 2013.49.9 LF:Y PL:Y (ex eBay)
2003/12 the map	"The Map" (regular)  Dating: cover+map "December 2003," "© 2003."  Design: design direction by Chuck Gordanier; graphic design by Michael Hertz Associates.  Edition: regular.  Size: 23 x 32½ in.  Printing: edition code "22-30-1246."	NYTM:? (see * above) LF:Y PL:Y (ex eBay)
	Special centennial edition but not known whether May or August editions.	NYTM:Y ** unknown month: 2013.49.117 (PDF from QuarkXPress)
2004/02 the 2004 map - "Marker Marker " " " " " " " " " " " " " " " " " " "	"The Map" (regular)  Dating: cover+map "February 2004," map "© 2004."  Design: design direction by Chuck Gordanier; graphic design by Michael Hertz Associates.  Edition: regular.  Size: 23 x 32½ in.  Printing: edition code "22-30-1247."	NYTM:Y 2010.20.30.46 (ex BHS) LF:Y PL:Y (ex eBay)

0004/05	(TL - Many / January Company)	ATTICIDADA
2004/05	"The Map" (multilingual)  Dating: cover+map "May 2004," map "© 2004."  Design: design direction by Chuck Gordanier; graphic design by Michael Hertz Associates; "Design: Michael Hertz Associates."  Edition: multilingual (English, Chinese, French, German, Italian, Japanese, Korean, Spanish).	NYTM:N LF:Y PL:N
2004/05	"The Map" (regular)  Dating: cover+map "May 2004," map "© 2004."  Design: design direction by Chuck Gordanier; graphic design by Michael Hertz Associates.  Edition: regular.	NYTM:? (see * above) LF:Y PL:N
2004/05 the map	"The Map" (centennial)  Dating: cover+map "May 2004," map "© 2004."  Design: map design direction by Chuck Gordanier; graphic design by Michael Hertz Associates; cover and verso design by Emily Steadman [ref.40].  Edition: centennial special.  Verso: Instead of the usual map of regional railroads, there is a text about the history of the subway, and images of historical maps.  Size: 23 x 32½ in.  Printing: edition code "22-30-1251."  Note: The verso includes a 1924 map of the IRT. This was not a pocket map, as the others, but a wall map held by the NYPL.	NYTM:Y 2004.19.564.1 2004.19.564.2 LF:Y PL:Y (ex eBay)
2004/08	"The Map" (multilingual)  Dating: cover+map "August 2004," map "© 2004."  Design: design direction by Chuck Gordanier; graphic design by Michael Hertz Associates; "Design: Michael Hertz Associates."  Edition: multilingual (English, Chinese, French, German, Italian, Japanese, Korean, Spanish).  Printing code: "22-30-1242."	NYTM:Y 2004.19.562.1 2004.19.562.2 2004.19.562.3 2004.19.562.4 2004.19.562.5 LF:Y SP:Y PL:N
2004/08 the 2004 The Map O	"The Map" (regular)  Dating: cover+map "August 2004," map "© 2004."  Design: design direction by Chuck Gordanier; graphic design by Michael Hertz Associates.  Edition: regular.  Printing code: "22-30-1249."	NYTM:N LF:Y PL:Y (ex TF)
2004/08 the map	"The Map" (centennial)  Dating: cover+map "August 2004," map "© 2004."  Design: map design direction by Chuck Gordanier; graphic design by Michael Hertz Associates; cover and verso design by Emily Steadman [ref.40].  Edition: centennial special.  Verso: Instead of the usual map of regional railroads, there is a text about the history of the subway, and images of historical maps.  Size: 23 x 32½ in.  Printing: edition code "22-30-1251."	NYTM:Y 2007.18.3 2007.18.9 LF:Y PL:Y (ex eBay)
2004/09  the subway  for Customers  with Baddities  - larger for  - larg	"The Subway Map for Customers with Disabilities"  Dating: cover "2004", map "September 2004," map "© 2004."  Design: design direction by Chuck Gordanier; graphic design by Michael Hertz Associates.  Edition: disabilities.  Printing: edition code "22-30-1253."	NYTM:Y 2007.18.1 2007.18.2 LF:Y PL:Y (ex TF)

2004/11  The 2004  The 2004  The State of th	"The Map" (multilingual)  Dating: cover+map "November 2004," map "© 2004."  Design: design direction by Chuck Gordanier; graphic design by Michael Hertz Associates; "Design: Michael Hertz Associates."  Edition: multilingual (English, Chinese, French, German, Italian, Japanese, Korean, Spanish).  Size: 23 x 32½ in.  Printing: edition code "22-30-1242."	NYTM:N LF:Y PL:Y (ex eBay)
2004/11 the map  - and	"The Map" (regular)  Dating: cover+map "November 2004," map "© 2004."  Design: design direction by Chuck Gordanier; graphic design by Michael Hertz Associates.  Edition: regular.  Size: 23 x 32½ in.  Printing: edition code "22-30-1249."	NYTM:Y 2004.19.563.1 2004.19.563.2 2004.19.563.3 2004.19.563.4 2004.19.563.5 LF:Y PL:Y (ex eBay)
the map olympic bid	"The Map" (Olympics)  Dating: cover+map "February 2005," map "© 2005."  Design: design direction by Chuck Gordanier; graphic design by Michael Hertz Associates.  Edition: Olympics special.  Size: 23 x 32½ in.  Printing: edition code "22-30-1280."	NYTM:Y 2004.19.567.1 2004.19.567.2 2004.19.567.3 2010.20.30.46 (ex BHS) LF:Y PL:Y (ex eBay)
2005/02 the 2005  - Income of the control of the co	"The Map" (regular)  Dating: cover+map "February 2005," map "© 2005."  Design: design direction by Chuck Gordanier; graphic design by Michael Hertz Associates.  Edition: regular.  Size: 23 x 32½ in.  Printing: edition code "22-30-1282."  Ad. "Fashion Underground"	NYTM:Y 2004.19.566.1 2004.19.566.2 2004.19.566.3 2004.19.566.4 2004.19.566.5 LF:Y PL:Y (ex eBay)
2005/05  the map  A summer of the sum of the	"The Map" (multilingual)  Dating: cover+map "May 2005," map "© 2005."  Design: design direction by Chuck Gordanier; graphic design by Michael Hertz Associates; "Design: Michael Hertz Associates."  Edition: multilingual (English, Chinese, French, German, Italian, Japanese, Korean, Spanish).  Size: 23 x 32½ in.  Printing: edition code "22-30-1286."	NYTM:Y 2004.19.565.1 2004.19.565.2 2004.19.565.3 LF:Y PL:Y (ex eBay)
2005/05 the 2005 the 2005 indicate the control of t	"The Map" (regular)  Dating: cover+map "May 2005," map "© 2005."  Design: design direction by Chuck Gordanier; graphic design by Michael Hertz Associates.  Edition: regular.  Size: 23 x 32½ in.  Printing: edition code "22-30-1288."  Advertisement: "NYTM   On Location."	NYTM:Y 2004.19.565.1 2004.19.565.2 2004.19.565.3 2013.49.28 LF:Y PL:Y (ex eBay)

the map	"The Map" (multilingual)  Dating: cover+map "September 2005," map "© 2005."  Design: design direction by Chuck Gordanier; graphic design by Michael Hertz Associates; "Design: Michael Hertz Associates."  Edition: multilingual (English, Chinese, French, German, Italian, Japanese, Korean, Spanish).  Size: 23 x 32½ in.  Printing: edition code "22-30-1286."	NYTM:N LF:Y PL:Y (ex eBay)
2005/09 the map	"The Map" (regular)  Dating: cover+map "September 2005," map "© 2005."  Design: design direction by Chuck Gordanier; graphic design by Michael Hertz Associates.  Edition: regular.  Size: 23 x 32½ in.  Printing: edition code "22-30-1288."  Advertisement: "NYTM: Subway People"  Annotated with December changes in red pen.	NYTM:Y 2010.20.30.46 (ex BHS) LF:Y PL:Y (ex eBay)  NYTM:Y
2005/12  The major of the second of the seco	"The Map" (multilingual)  Dating: cover+map "December 2005," map "© 2005."  Design: design direction by Chuck Gordanier; graphic design by Michael Hertz Associates; "Design: Michael Hertz Associates."  Edition: multilingual (English, Chinese, French, German, Italian, Japanese, Korean, Spanish).  Printing: edition code "22-30-1286."	2013.49.29  NYTM:N  LF:Y  PL:Y (ex TF)
the map  - name	"The Map" (regular)  Dating: cover+map "December 2005," "© 2005."  Design: design direction by Chuck Gordanier; graphic design by Michael Hertz Associates.  Edition: regular.  Size: 23 x 32½ in.  Printing: edition code "22-30-1288."  Advertisement: "NYTM   Holiday Train Show."	NYTM:Y 2004.19.568.1 2004.19.568.2 2004.19.568.3 LF:Y PL:Y (ex eBay)
2006/03	"The Map" (multilingual)  Dating: cover "March 2006," map "© 2006."  Design: design direction by Chuck Gordanier; graphic design by Michael Hertz Associates; "Design: Michael Hertz Associates."  Edition: multilingual (English, Chinese, French, German, Italian, Japanese, Korean, Spanish).  Printing: edition code "22-30-1286."  "The Map" (regular)	NYTM:N LF:Y PL:N SP:Y
the map	Dating: cover+map "March 2006," "© 2006."  Design: design direction by Chuck Gordanier; graphic design by Michael Hertz Associates.  Edition: regular.  Size: 23 x 32½ in.  Printing: edition code "22-30-1288."	NYTM:N LF:Y PL:Y (ex eBay)
the sabovay  Malo for Customers With Disabilities arger forsuper for	"The Subway Map for Customers with Disabilities"  Dating: "© 2004."  Design: design direction by Chuck Gordanier; graphic design by Michael Hertz Associates.  Edition: disabilities.  Printing: edition code "22-40-1254."	NYTM:Y 2013.49.4 LF:Y PL:Y (ex TF)

·	T	
2006/07	"The Map" (multilingual)	NYTM:Y
the	Dating: cover+map "July 2006," "© 2006."	2013.49.6
	<b>Design:</b> design direction by Chuck Gordanier; graphic design by	2013.49.7
map	Michael Hertz Associates; "Design: Michael Hertz Associates."	LF:Y
Wil Salvage on Territor File An Immerior with published Link SELECTION CO.	Edition: multilingual (English, Chinese, French, German, Italian,	PL:Y (ex eBay)
Annual Control of the	Japanese, Korean, Spanish).	_
San Will Annie volety San San San San San San San San San San	<b>Size:</b> 23 x 32½ in.	
OFFICE TO ALL	<b>Printing:</b> edition code "22-30-1286."	
On Manhatana Control of the Control	Frinang. eation code 22-50-1200.	
State		
2006/07	"The Map" (regular)	NYTM:N
Fratt 1000	Dating: cover+map "July 2006," "© 2006."	LF:Y
the	<b>Design:</b> design direction by Chuck Gordanier; graphic design by	PL:Y (ex TF)
man	Michael Hertz Associates.	,
· Whater or	Edition: regular.	
Waler connections     Desirement With explorate,     mail from there,     char regional forms	<b>Size:</b> 23 x 32½ in.	
A .	Printing: edition code "22-30-1288."	
- AND		
3C		
2006/10	"The Map" (multilingual)	NYTM:Y
	Dating: cover+map "October 2006," map "© 2006"	2007.4.1 (ex JT)
the G	<b>Design:</b> design direction by Chuck Gordanier; graphic design by	2007.4.2 (ex JT)
map	Michael Hertz Associates; "Design: Michael Hertz Associates."	2007.4.3 (ex JT)
The same of the sa	Edition: multilingual (English, Chinese, French, German, Italian,	LF:Y
DESCRIPTION OF THE PARTY OF THE		PL:Y (ex eBay)
on the same flamentary.  I have diff have been a with  consumer to integrated  on colors.	Japanese, Korean, Spanish).	FILT (EX EDAY)
TOTAL CONTRACTOR OF THE PARTY O	<b>Size:</b> 23 x 32½ in.	
A STATE OF THE PARTY OF T	Printing: edition code "22-30-1286."	
D State organization of the state of the sta		
2006/10	"The Map" (regular)	LF:Y
2000, 10	Dating: cover+map "October 2006," map "© 2006."	PL:N
	<b>Design:</b> design direction by Chuck Gordanier; graphic design by	
	Michael Hertz Associates.	
	Edition: regular.	
		NYTM:Y
	a Handwritten annotations correcting map to January 2007	2013.49.30
2227/21		
2007/01	"The Map" (multilingual)	NYTM:Y
the	Dating: cover+map "January 2007,"map "© 2007."	2007.5.1 (ex CS)
	<b>Design:</b> design direction by Chuck Gordanier; graphic design by	2007.5.2 (ex CS)
map	Michael Hertz Associates; "Design: Michael Hertz Associates."	2007.5.3 (ex CS)
TO DESCRIPTION OF THE PROPERTY	Edition: multilingual (English, Chinese, French, German, Italian,	LF:Y
The same to the same of	Japanese, Korean, Spanish).	PL:Y (ex TF)
Class Bill American could, principles the infrastructure of the could be compared to the could be compared to the country of the could be compared to the could be compared to the could be compared to the country of the could be compared to the country of the co	<b>Size:</b> 23 x 32½ in.	
ment	Printing: edition code "22-30-1286."	
	•	
Statement of Comparison Surfacely		
2007/01	"The Map" (regular)	NYTM:Y
100	Dating: cover+map "January 2007," map "© 2007."	2013.49.31
the	<b>Design:</b> design direction by Chuck Gordanier; graphic design by	LF:Y
map	Michael Hertz Associates.	PL:Y (ex eBay)
This colonies and committee or colonies     This connection	Edition: regular.	_
Delivers MER Andreay, and Dook, Seeing, and other Andreas, and other Andreas and Andreas a	<b>Size:</b> 23 x 32½ in.	
	<b>Printing:</b> edition code "22-30-1288."	
	7 many, callon code 22-00-1200.	
A L		
D ************************************		
2007	"The Subway Map for Customers with Disabilities"	NYTM:N
	Dating: "© 2007."	LF:Y
	<b>Design:</b> design direction by Chuck Gordanier; graphic design by	PL:N
	Michael Hertz Associates.	
	Edition: disabilities.	
I	Latton, disabilities.	

2007/04	"The Map" (multilingual)	NYTM:N
2007/04	Dating: cover+map "April 2007," map "© 2007."	LF:Y
tne	<b>Design:</b> design direction by Chuck Gordanier; graphic design by	PL:Y (ex TF)
map	Michael Hertz Associates; "Design: Michael Hertz Associates."	
To be interested on the second of the second	Edition: multilingual (English, Chinese, French, German, Italian,	
Tomorrow Commission of the Com	Japanese, Korean, Spanish).	
2000	Printing: edition code "22-30-1286."	
- Completion (A) All and (A) A		
2007/04	"The Map" (regular)	NYTM:N
2007/04	Dating: cover+map "April 2007," map "© 2007."	LF:Y
the	<b>Design:</b> design direction by Chuck Gordanier; graphic design by	PL:Y (ex TF)
map	Michael Hertz Associates.	
Will address and a second and a second with address.	Edition: regular.	
- SEA STREET AND A SEASON AND A SEASON AS	<b>Size:</b> 23 x 32½ in. <b>Printing:</b> addition code "22 30 1288"	
A L	Printing: edition code "22-30-1288."	
Ant		
2007/08	"The Map" (multilingual)	NYTM:N
2007/00	Dating: cover+map "August 2007," map "© 2007."	LF:Y
	Design: design direction by Chuck Gordanier; graphic design by	PL:Y (ex TF)
	Michael Hertz Associates; "Design: Michael Hertz Associates."	
	Edition: multilingual (9 languages: English, Chinese, French,	
	German, Italian, Japanese, Korean, Portuguese, Spanish). <b>Size:</b> 23 x 32½ in.	
	<b>Printing:</b> edition code "22-30-1286."	
2007/08	"The Map" (regular)	NYTM:N
	Dating: cover+map "August 2007," map "© 2007."	LF:Y
	<b>Design:</b> design direction by Chuck Gordanier; graphic design by Michael Hertz Associates.	SP:Y PL:N
	Edition: regular.	F 11-14
	<b>Printing:</b> edition code "22-30-1288."	
2007/11	"The Map" (multilingual)	NYTM:N
the	<b>Dating:</b> cover+map "November 2007," map "© 2007." <b>Design:</b> design direction by Chuck Gordanier; graphic design by	LF:Y PL:Y (ex eBay)
map	Michael Hertz Associates; "Design: Michael Hertz Associates."	PL:I (ex ebay)
- TO Service on Terrors, The last Speciality And Production (1) (1) (1) (1) (1) (1) (1) (1) (1) (1)	Edition: multilingual (9 languages: English, Chinese, French,	
- BELVER Long of the transmission of the same - Colors and Employments (Fig. 1997) to the same formation of the Color of the same to the color of the color of the color of the color of the color of the color of the color of the color of	German, Italian, Japanese, Korean, Portuguese, Spanish).	
	<b>Size:</b> 23 x 32½ in.	
The State of the S	Printing: edition code "22-30-1286."	
The second of the second states desired to		
2007/11	"The Map" (regular)	NYTM:Y
	<b>Dating:</b> cover+map "November 2007," map "© 2007." <b>Design:</b> design direction by Chuck Gordanier; graphic design by	2012.27.1.13 (ex SR) LF:Y
	Michael Hertz Associates.	PL:N
	Edition: regular.	
	<b>Size:</b> 23 x 32½ in.	
	Printing: edition code "22-30-1288."	
2008	"The Subway Map for Customers with Disabilities"  Dating: "© 2008."	NYTM:N LF:Y
the subway	Dating: ⊚ 2006. Design: design direction by Chuck Gordanier; graphic design by	PL:Y (ex eBay)
map	Michael Hertz Associates; "Design: Michael Hertz Associates."	( =
for Customers with Disabilities	Edition: disabilities.	
*Large box	<b>Size:</b> 23 x 32½ in.	
* Simplified Formal  * Normalities Stations Registerate * Selected But	Printing: edition code "22-30-1255."	
Contactors		
- Seat State of State		

2008/03 The may be a second of the control of the c	"The Map" (multilingual)  Dating: cover+map "March 2008," map "© 2008."  Design: design direction by Chuck Gordanier; graphic design by Michael Hertz Associates; "Design: Michael Hertz Associates."  Edition: multilingual (9 languages: English, Chinese, French, German, Italian, Japanese, Korean, Portuguese, Spanish).  Size: 23 x 32½ in.  Printing: edition code "22-30-1287."	NYTM:N LF:Y PL:Y (ex eBay)
the map	"The Map" (regular)  Dating: cover+map "March 2008," map "© 2008."  Design: design direction by Chuck Gordanier; graphic design by Michael Hertz Associates.  Edition: regular.  Size: 23 x 32½ in.  Printing: edition code "22-30-1289."	NYTM:N LF:Y PL:Y (ex eBay)
2008/06	"The Map" (regular)  Dating: cover+map "June 2008," map "© 2008."  Design: design direction by Chuck Gordanier; graphic design by Michael Hertz Associates.  Edition: regular.  Printing: edition code "22-30-1289."	NYTM:N LF:N PL:Y
2008/08 the map  - name of the state of the	"The Map" (regular)  Dating: cover+map "August 2008," map "© 2008."  Design: design direction by Chuck Gordanier; graphic design by Michael Hertz Associates.  Edition: regular.  Size: 23 x 32½ in.  Printing: edition code "22-30-1290."	NYTM:Y 2011.13.17 2012.27.1.14 LF:Y PL:Y (ex eBay)
2008/08  the man of th	"The Map" (multilingual)  Dating: cover+map "August 2008," map "© 2008."  Design: design direction by Chuck Gordanier; graphic design by Michael Hertz Associates; "Design: Michael Hertz Associates."  Edition: multilingual (9 languages: English, Chinese, French, German, Italian, Japanese, Korean, Portuguese, Spanish).  Size: 23 x 32½ in.  Printing: edition code "22-30-1292."	NYTM:Y 2012.27.1.15 2011.13.17 LF:Y PL:Y (ex eBay)
2008/12 the map  - If the map	"The Map" (regular)  Dating: cover+map "December 2008," map "© 2008."  Design: design direction by Chuck Gordanier; graphic design by Michael Hertz Associates.  Edition: regular.  Size: 23 x 32½ in.  Printing: edition code "22-30-1295."	NYTM:N LF:Y PL:Y (ex eBay)
2008/12	"The Map" (multilingual)  Dating: cover+map "December 2008," "© 2008."  Design: design direction by Chuck Gordanier; graphic design by Michael Hertz Associates; "Design: Michael Hertz Associates."  Edition: multilingual (9 languages: English, Chinese, French, German, Italian, Japanese, Korean, Portuguese, Spanish).  Printing: edition code "22-30-1293."	NYTM:N LF:Y SP:Y PL:N

2000/02	"The Man" (multilingual)	NIVIOM • NI
2009/03	"The Map" (multilingual)  Dating: cover+map "March 2009," map "© 2009."	NYTM:N LF:Y
	<b>Design:</b> design direction by Chuck Gordanier; graphic design by	SP:Y
	Michael Hertz Associates; "Design: Michael Hertz Associates."	PL:N
	Edition: multilingual (English, Chinese, French, German, Italian,	
	Japanese, Korean, Spanish).	
	Printing: edition code "22-30-1293."	
2009/03	"The Map" (regular)	NYTM:N
the =	Dating: cover+map "March 2009," map "© 2009."	LF:Y
	<b>Design:</b> design direction by Chuck Gordanier; graphic design by	PL:Y (ex eBay)
map	Michael Hertz Associates.	
Waye consection     Annual Will inchess of loss ham, and     for appear sould	Edition: regular. Size: 23 x 32½ in.	
* Will below and	Printing: edition code "12-30-1295."	
	Finding. edition code 12-30-1293.	
A A		
2009/07	"The Map" (multilingual)	NYTM:N
	Dating: cover+map "July 2009," map "© 2009."	LF:Y
	<b>Design:</b> design direction by Chuck Gordanier; graphic design by	PL:N
	Michael Hertz Associates; "Design: Michael Hertz Associates."	
	Edition: multilingual (9 languages: English, Chinese, French,	
	German, Italian, Japanese, Korean, Portuguese, Spanish).	
2009/07	"The Map" (regular)	NYTM:N
the F	Dating: cover+map "July 2009," map "© 2009."	LF:Y
	<b>Design:</b> design direction by Chuck Gordanier; graphic design by Michael Hertz Associates.	PL:Y (ex eBay)
map	Edition: regular.	
Major connections	<b>Size:</b> 23 x 32½ in.	
With Engine and Tanata Parameter Parameter Personnel	<b>Printing:</b> edition code "22-30-1296."	
MATERIAL TRANSPORTED ANTI-OTY		
2009/11	"The Map" (multilingual)	NYTM:Y
the 🛑	Dating: cover+map "November 2009," map "© 2009."	2013.22.4.4 (ex RS)
HAA 40 HA	<b>Design:</b> design direction by Chuck Gordanier; graphic design by	LF:N
map	Michael Hertz Associates; "Design: Michael Hertz Associates."	PL:Y (ex eBay)
The factors in American American American Inc.	Edition: multilingual (9 languages: English, Chinese, French,	
- Address of Section - Address	German, Italian, Japanese, Korean, Portuguese, Spanish).  Size: 23 x 32½ in.	
CONTRACTOR OF THE PARTY OF THE	<b>Printing:</b> edition code "22-30-1294."	
- EVEL - V	7	
2		
2009/11	"The Map" (regular)	NYTM:Y
FALL	Dating: cover+map "November 2009," map "© 2009."	2013.22.4.1 (ex RS)
the	<b>Design:</b> design direction by Chuck Gordanier; graphic design by	2013.22.4.2 (ex RS)
map	Michael Hertz Associates.	2013.22.4.3 (ex RS)
MA national set     sense of values	Edition: regular.	LF:Y
Major riprocessors     Indicates MSA authority     full Bank Sance, and other registed Sancel	<b>Size:</b> 23 x 32½ in.	PL:Y (ex eBay)
- May product the control of the con	Printing: edition code "22-30-1296."	
A		
AND		
Webspective Transportation Authority section		
2010/03	"The Map" (regular)	NYTM:Y
	Dating: cover+map "March 2010," map "© 2010."	2013.22.4.5 (ex RS)
	Design: design direction by Chuck Gordanier; graphic design by	2013.22.4.6 (ex RS)
	Michael Hertz Associates.	LF:Y
	Edition: regular.	PL:N
	<b>Size:</b> 23 x 32½ in.	
	Printing: edition code "22-30-1296."	

0040/00	((T) - BB2) (	27727724 - 37
2010/06 The Map	"The Map" (regular)  Dating: cover+map "June 2010," map "© 2010."  Design: design direction by Chuck Gordanier; graphic design by Michael Hertz Associates.  Edition: regular.  Size: 23 x 32½ in.  Printing: edition code "22-30-1297."  Note: map redrawn and recolored (vibrant dark green + light green); new design is used in all three formats (regular, multilingual, and disabilities); Manhattan made wider; bright new cover.	NYTM:Y 2010.27.1 2010.27.2 2010.27.3 2012.27.1.16 (ex SR) LF:Y PL:Y (ex eBay)
2010/06 The Map	"The Map" (multilingual)  Dating: cover+map "September 2010," map "© 2010."  Design: design direction by Chuck Gordanier; graphic design by Michael Hertz Associates.  Edition: multilingual (English, Chinese, French, German, Italian, Japanese, Korean, Spanish).  Size: 23 x 32½ in.  Printing: edition code "22-30-1530."	NYTM:N LF:Y PL:Y (ex eBay)
2010/09 The Map	"The Map" (regular)  Dating: cover+map "September 2010," map "© 2010."  Design: design direction by Chuck Gordanier; graphic design by Michael Hertz Associates.  Edition: regular.  Size: 23 x 32½ in.  Printing: edition code "22-30-1297."	NYTM:Y 2013.22.4.7 (ex RS) 2013.22.4.8 (ex RS) 2013.22.4.9 (ex RS) LF:Y PL:Y (ex eBay)
2010/09 The Map	"The Map" (multilingual)  Dating: cover+map "June 2010," map "© 2010,"  Design: design direction by Chuck Gordanier; graphic design by Michael Hertz Associates.  Edition: multilingual (9 languages: English, Chinese, French, German, Italian, Japanese, Korean, Portuguese, Spanish).  Printing: edition code "22-30-1530."	NYTM:N LF:Y PL:Y (ex TF)
2011	The TM holds this specimen for 2011 but it is not known which of the following regular editions it is.	NYTM:Y 2013.22.4.15 (ex RS)
2011/01 The Map	"The Map" (regular)  Dating: cover+map "January 2011," map "© 2011."  Design: design direction by Chuck Gordanier; graphic design by Michael Hertz Associates.  Edition: regular.  Size: 23 x 32½ in.  Printing: edition code "22-30-1297."	NYTM:N LF:Y PL:Y (ex eBay)
2011  Subway Map with Bus Connections  for customers with disabilities gist	"Subway Map with Bus Connections for Customers with Disabilities"  Dating: cover "2011," map "© 2011"  Design: design direction by Chuck Gordanier; graphic design by Michael Hertz Associates.  Edition: special for customers with disabilities.  Size: 23 x 32½ in.  Printing: edition code "22-30-1256."	NYTM:Y 2013.22.4.16 LF:Y PL:Y (ex eBay)

		T
2011/03 The Map	"The Map" (regular)  Dating: cover+map "March 2011," map "© 2011."  Design: design direction by Chuck Gordanier; graphic design by Michael Hertz Associates.  Edition: regular.  Size: 23 x 32½ in.  Printing: edition code "22-30-1298."  Note: label on mylar sleeve omits 2013.22.4.11.	NYTM:Y 2011.13.16 2013.22.4.10 (ex RS) 2013.22.4.11 (ex RS) 2013.22.4.12 (ex RS) LF:Y PL:Y (ex eBay)
2011/03 The Map	"The Map" (multilingual)  Dating: cover+map "March 2011," map "© 2011."  Design: design direction by Chuck Gordanier; graphic design by Michael Hertz Associates.  Edition: multilingual (English, Chinese, French, German, Italian, Japanese, Korean, Spanish).  Size: 23 x 32½ in.  Printing: edition code "22-30-1532."	NYTM:N LF:Y PL:Y (ex eBay)
2011/09 The Map	"The Map" (regular)  Dating: cover+map "September 2011," map "© 2011"  Design: design direction by Chuck Gordanier; graphic design by Michael Hertz Associates.  Edition: regular.  Size: 23 x 32½ in.  Printing: edition code "22-30-1298."  Note: Colour scheme is changed from the vibrant dark green + light green (in use since June 2010) to a more muted green + beige (used from now on). But edition code is not incremented.	NYTM:Y 2012.27.1.17 (ex SR) LF:Y PL:Y (ex eBay)
2011/09  The Map	"The Map" (multilingual)  Dating: cover + map "September 2011."  Design: design direction by Chuck Gordanier; graphic design by Michael Hertz Associates.  Edition: multilingual (English, Chinese, French, German, Italian, Japanese, Korean, Spanish).  Size: 23 x 32½ in.  Printing: edition code "22-30-1532."	NYTM:Y 2013.22.4.13 (ex RS) 2013.22.4.14 (ex RS) LF:Y PL:Y (ex eBay)
2012/01 The Map	"The Map" (regular)  Dating: cover+map "January 2012," map "© 2012."  Design: design direction by Chuck Gordanier; graphic design by Michael Hertz Associates.  Edition: regular.  Size: 23 x 32½ in.  Printing: edition code "22-30-1298."	NYTM:Y 2012.27.1.18 (ex SR) LF:Y PL:Y (ex eBay)
2012/01 The Map	"The Map" (multilingual)  Dating: cover+map "January 2012," map "© 2012."  Design: design direction by Chuck Gordanier; graphic design by Michael Hertz Associates.  Edition: multilingual (English, Chinese, French, German, Italian, Japanese, Korean, Spanish).  Size: 23 x 32½ in.  Printing: edition code "22-30-1532."	NYTM:N LF:Y PL:Y (ex eBay)

Dating: cover-map "January 2012," map "© 2012"; also MTA Press Release [ref. 15].  Design: design direction by Chuck Gordanier; graphic design by Michael Hertz Associates; modified to show night services by Chuck Gordanier.  Edition: night. Size: 23 x 32½ in.  Printing: no edition code.  Note: This was the first edition of the night map, with a print run of only 25,000. "Chuck Gordanier came up with the idea for the map and managed its development He started the project in summer 2011. The original idea called for simply putting the map on the web for downloading." [ref.20]. Verso: a photograph of "City of Glass," a faceted glass piece by Romare Bearden installed in the Westchester Square station in the Bronx in 1993.  "The Map" (regular)  Dating: cover+map "June 2012," map "© 2012."  Design: design direction by Chuck Gordanier; graphic design by Michael Hertz Associates.  Edition: regular.  Size: probably 23 x 32½ in.  Printing: edition code.  "The Map" (regular)  Dating: cover+map "August 2012," map "© 2012."  Design: design direction by Chuck Gordanier; graphic design by Michael Hertz Associates.  Edition: regidar.  Size: 23 x 32½ in.  Printing: no edition code.  "The Map" (regular)  Dating: cover+map "August 2012," map "© 2012."  Design: design direction by Chuck Gordanier; graphic design by Michael Hertz Associates.  Edition: regular.  Size: 23 x 32½ in.  Printing: edition code "22-30-1299."  "The Map" (multillingual)  Dating: cover+map "August 2012," map "© 2012."  Design: design direction by Chuck Gordanier; graphic design by Michael Hertz Associates.  Edition: regular.  Size: 23 x 32½ in.  Printing: design direction by Chuck Gordanier; graphic design by Michael Hertz Associates.  Edition: multillingual (English, Chinese, French, German, Italian, Japanese, Korean, Spanish).  Size: probably 23 x 32½ in.	0040/04/00	(TI - N' 14 O I N - 3 / - 1 A	
Release [ref. 15].  Design: design direction by Chuck Gordanier; graphic design by Michael Hertz Associates; modified to show night services by Chuck Gordanier.  Edition: night.  Size: 23 x 32½ in.  Printing: no edition code.  Note: This was the first edition of the night map, with a print run of only 25,000. "Chuck Gordanier came up with the idea for the map and managed its development He started the project in summer 2011. The original idea called for simply putting the map on the web for downloading." [ref. 20]. Verso: a photograph of "City of Glass," a faceted glass piece by Romare Baardein installed in the Westchester Square station in the Bronx in 1993.  "The Map" (regular)  Design: design direction by Chuck Gordanier; graphic design by Michael Hertz Associates.  Edition: regular.  Z012/08  "The Night Subway Map" (night)  Design: design direction by Chuck Gordanier; graphic design by Michael Hertz Associates; modified to show night services by Chuck Gordanier.  Edition: night.  Size: 23 x 32½ in.  Printing: no edition code.  "The Map" (regular)  Design: design direction by Chuck Gordanier; graphic design by Michael Hertz Associates.  Edition: ne edition code.  "The Map" (regular)  Design: design direction by Chuck Gordanier; graphic design by Michael Hertz Associates.  Edition: regular.  Size: 23 x 32½ in.  Printing: edition code.  "The Map" (regular)  Design: design direction by Chuck Gordanier; graphic design by Michael Hertz Associates.  Edition: regular.  Size: 23 x 32½ in.  Printing: edition code "22-30-1299."  "The Map" (multillingual)  Dating: cover+map "August 2012," map "© 2012."  Design: design direction by Chuck Gordanier; graphic design by Michael Hertz Associates.  Edition: multillingual (English, Chinese, French, German, Italian, Japanese, Korean, Spanish).  Size: probably 23 x 32½ in.	2012/01/30	"The Night Subway Map" (night)	NYTM:Y
Design: design direction by Chuck Gordanier; graphic design by Michael Hertz Associates; modified to show night services by Chuck Gordanier.  Edition: night.  Size: 23 x 32½ in.  Printing: no edition code.  Note: This was the first edition of the night map, with a print run of only 25,000. "Chuck Gordanier came up with the idea for the map and managed its development He started the project in summer 2011. The original idea called for simply putting the map on the web for downloading." [ref.20]. Verso: a photograph of "City of Glass," a taceted glass piece by Romare Bearden installed in the Westchester Square station in the Bronx in 1993.  2012/06  "The Map" (regular)  Dating: cover+map "June 2012," map "© 2012."  Design: design direction by Chuck Gordanier; graphic design by Michael Hertz Associates.  Edition: regular.  Size: probably 23 x 32½ in.  Printing: edition code "22-30-1298."  "The Night Subway Map" (night)  Dating: cover+map "August 2012," map "© 2012."  Design: design direction by Chuck Gordanier; graphic design by Michael Hertz Associates; modified to show night services by Chuck Gordanier.  Edition: night.  Size: 3 x 32½ in.  Printing: no edition code.  "The Map" (regular)  Dating: cover+map "August 2012," map "© 2012."  Design: design direction by Chuck Gordanier; graphic design by Michael Hertz Associates.  Edition: regular.  Size: 23 x 32½ in.  Printing: edition code "22-30-1299."  The Map" (multilingual)  Dating: cover+map "August 2012," map "© 2012."  Design: design direction by Chuck Gordanier, graphic design by Michael Hertz Associates.  Edition: multilingual (English, Chinese, French, German, Italian, Japanese, Korean, Spanish).  Size: probably 23 x 32½ in.  Printing: design direction by Chuck Gordanier, graphic design by Michael Hertz Associates.  Edition: multilingual (English, Chinese, French, German, Italian, Japanese, Korean, Spanish).	The Minte Subman Man		
Michael Hertz Associates; modified to show night services by Chuck Gordanier.  Edition: night.  \$\frac{\text{Size}: 23 \ \times \frac{\text{22}{\text{in.}}{2\text{printing}:}}{2\text{printing}: no edition code.}  Note: This was the first edition of the night map, with a print run of only 25,000, "Chuck Gordanier came up with the idea for the map and managed its development He started the project in summer 2011. The original idea called for simply putting the map on the web for downloading." [ref.20]. \text{Verso:} a photograph of "City of Glass," a faceted glass piece by Romare Bearden installed in the Westchester Square station in the Broxx in 1993.  2012/06  "The Map" (regular)  Dating: cover+map "June 2012," map "@ 2012."  Design: design direction by Chuck Gordanier; graphic design by Michael Hertz Associates.  Edition: regular.  \$\frac{\text{312}{\text{23}}\text{ sin.}}{\text{Printing:}}\text{edition code} \text{22-30-1298."}  The Night Subway Map" (night)  Dating: cover+map "August 2012," map "@ 2012."  Design: design direction by Chuck Gordanier; graphic design by Michael Hertz Associates; modified to show night services by Chuck  Gordanier.  Edition: night.  \$\frac{\text{37}{\text{ sin.}}}{\text{23}}\text{ sin.}}  Printing: edition code.  "The Map" (regular)  Dasting: cover+map "August 2012," map "@ 2012."  Design: design direction by Chuck Gordanier; graphic design by Michael Hertz Associates.  Edition: regular.  \$\frac{\text{32}{\text{ sin.}}}{\text{27}{\text{ sessign direction by Chuck Gordanier; graphic design by Michael Hertz Associates.}  Edition: regular.  \$\frac{\text{32}{\text{ sin.}}}{\text{ posign: design direction by Chuck Gordanier; graphic design by Michael Hertz Associates.}  Edition: multilingual)  Dating: cover+map "August 2012," map "@ 2012."  Design: design direction by Chuck Gordanier; graphic design by Michael Hertz Associates.  Edition: multilingual (English, Chinese, French, German, Italian, Japanese, Korean, Spanish).  \$\frac{\text{32}{\text{ sin.}}}{\text{ sin.}}}	The Night Sudway stap		
Gordanier.  Edition: night.  Size: 23 x 32½ in.  Printing: no edition code.  Note: This was the first edition of the night map, with a print run of only 25,000. "Chuck Gordanier came up with the idea for the map and managed its development He started the project in summer 2011. The original idea called for simply putting the map on the web for downloading." [rel. 20]. Verso: a photograph of "City of Glass," a faceted glass piece by Romare Bearden installed in the Westchester Square station in the Broxx in 1993.  2012/06  "The Map" (regular)  Dating: cover+map "June 2012," map "© 2012."  Design: design direction by Chuck Gordanier; graphic design by Michael Hertz Associates.  Edition: regular.  Size: probably 23 x 32½ in.  Printing: edition code "22-30-1298."  "The Night Subway Map" (right)  Dating: cover+map "August 2012," map "© 2012".  Design: design direction by Chuck Gordanier; graphic design by Michael Hertz Associates; modified to show night services by Chuck Gordanier.  Edition: night.  Size: 3x 32½ in.  Printing: no edition code.  "The Map" (regular)  Dating: cover+map "August 2012," map "© 2012."  Design: design direction by Chuck Gordanier; graphic design by Michael Hertz Associates.  Edition: regular:  Size: 23 x 32½ in.  Printing: edition code "22-30-1299."  "The Map" (multilingual)  Dating: cover+map "August 2012," map "© 2012."  Design: design direction by Chuck Gordanier; graphic design by Michael Hertz Associates.  Edition: multilingual (English, Chinese, French, German, Italian, Japanese, Korean, Spanish).  Size: probably 23 x 32½ in.			2012.14.3
Edition: night.   Size: 23 x 32½ in.   Printing: edition code.   Note: This was the first edition of the night map, with a print run of only 25,000. "Chuck Gordanier came up with the idea for the map and managed its development He started the project in summer 2011. The original idea called for simply putting the map on the web for downloading." [ref.20].   Verso: a photograph of "City of Glass," a faceted glass piece by Romare Bearden installed in the Westchester Square station in the Bronx in 1993.   TF: Y   NTTM: N   LF: N   Design: design direction by Chuck Gordanier; graphic design by Michael Hertz Associates.   Edition: regular.   Size: probably 23 x 32½ in.   Printing: edition code "22-30-1298."   The Night Subway Map" (night)   Dating: cover+map "August 2012," map "© 2012."   Design: design direction by Chuck Gordanier; graphic design by Michael Hertz Associates; modified to show night services by Chuck Gordanier.   Edition: night.   Size: 23 x 32½ in.   Printing: no edition code.   IF: N   PL: Y (ex eBay)   Design: design direction by Chuck Gordanier; graphic design by Michael Hertz Associates.   Edition: regular.   Size: 23 x 32½ in.   Printing: edition code "22-30-1299."   IF: N   PL: Y (ex eBay)   Design: design direction by Chuck Gordanier; graphic design by Michael Hertz Associates.   Edition: regular.   Size: 23 x 32½ in.   Printing: edition code "22-30-1299."   IF: Y   PL: Y (ex eBay)   IF: Y   Puston   IF: Y   Puston   IF: Y		Michael Hertz Associates; modified to show night services by Chuck	
Edition: night.   Size: 23 x 32½ in.   Printing: edition code.   Note: This was the first edition of the night map, with a print run of only 25,000. "Chuck Gordanier came up with the idea for the map and managed its development He started the project in summer 2011. The original idea called for simply putting the map on the web for downloading." [ref.20].   Verso: a photograph of "City of Glass," a faceted glass piece by Romare Bearden installed in the Westchester Square station in the Bronx in 1993.   TF: Y   NTTM: N   LF: N   Design: design direction by Chuck Gordanier; graphic design by Michael Hertz Associates.   Edition: regular.   Size: probably 23 x 32½ in.   Printing: edition code "22-30-1298."   The Night Subway Map" (night)   Dating: cover+map "August 2012," map "© 2012."   Design: design direction by Chuck Gordanier; graphic design by Michael Hertz Associates; modified to show night services by Chuck Gordanier.   Edition: night.   Size: 23 x 32½ in.   Printing: no edition code.   IF: N   PL: Y (ex eBay)   Design: design direction by Chuck Gordanier; graphic design by Michael Hertz Associates.   Edition: regular.   Size: 23 x 32½ in.   Printing: edition code "22-30-1299."   IF: N   PL: Y (ex eBay)   Design: design direction by Chuck Gordanier; graphic design by Michael Hertz Associates.   Edition: regular.   Size: 23 x 32½ in.   Printing: edition code "22-30-1299."   IF: Y   PL: Y (ex eBay)   IF: Y   Puston   IF: Y   Puston   IF: Y	12 T		PL:Y (ex eBay)
Size: 23 x 32½ in.  Printing: no edition code.  Note: This was the first edition of the night map, with a print run of only 25,000. 'Chuck Gordanier' came up with the idea for the map and managed its development He started the project in summer 2011. The original idea called for simply putting the map on the web for downloading." Ife? 201. Verso: a photograph of "City of Glass," a faceted glass piece by Romare Bearden installed in the Westchester Square station in the Bronx in 1993.  2012/06  "The Map" (regular)  Dating: cover+map "June 2012," map "© 2012."  Design: design direction by Chuck Gordanier; graphic design by Michael Hertz Associates.  Edition: regular.  Size: probably 23 x 32½ in.  Printing: cover+map "August 2012," map "© 2012."  Design: design direction by Chuck Gordanier; graphic design by Michael Hertz Associates; modified to show night services by Chuck Gordanier.  Edition: night.  Size: 23 x 32½ in.  Printing: design direction by Chuck Gordanier; graphic design by Michael Hertz Associates.  Edition: regular.  Size: 23 x 32½ in.  Printing: design direction by Chuck Gordanier; graphic design by Michael Hertz Associates.  Edition: regular.  Size: 23 x 32½ in.  Printing: edition code "22-30-1299."  "The Map" (multillingual)  Dating: cover+map "August 2012," map "© 2012."  Design: design direction by Chuck Gordanier; graphic design by Michael Hertz Associates.  Edition: regular.  Size: 23 x 32½ in.  Printing: edition code "22-30-1299."  "The Map" (multillingual)  Dating: cover+map "August 2012," map "© 2012."  Design: design direction by Chuck Gordanier; graphic design by Michael Hertz Associates.  Edition: regular.  Size: probably 24 x 32½ in.  Printing: design direction by Chuck Gordanier, graphic design by Michael Hertz Associates.  Edition: probably 24 x 32½ in.  Printing: design direction by Chuck Gordanier, graphic design by Michael Hertz Associates.  Edition: probably 24 x 32½ in.  Printing: design direction by Chuck Gordanier, graphic design by Michael Hertz Associates.  Edition: pr			
Printing: no edition code.  Note: This was the first edition of the night map, with a print run of only 25,000. "Chuck Gordanier came up with the idea for the map and managed its development He started the project in summer 2011. The original idea called for simply putting the map on the web for downloading." [ref.20]. Verso: a photograph of "City of Glass." a faceted glass pice by Romare Bearden installed in the Westchester Square station in the Bronx in 1993.  2012/06 "The Map" (regular)  Dating: cover+map "June 2012," map "© 2012."  Design: design direction by Chuck Gordanier; graphic design by Michael Hertz Associates.  Edition: regular.  Size: probably 23 x 32½ in.  Printing: design direction by Chuck Gordanier; graphic design by Michael Hertz Associates; modified to show night services by Chuck Gordanier.  Edition: night.  Size: 23 x 32½ in.  Printing: design direction by Chuck Gordanier; graphic design by Michael Hertz Associates.  Edition: regular.  Dating: cover+map "August 2012," map "© 2012."  Design: design direction by Chuck Gordanier; graphic design by Michael Hertz Associates.  Edition: regular.  Size: 23 x 32½ in.  Printing: edition code "22-30-1299."  The Map" (regular)  Dating: cover+map "August 2012," map "© 2012."  Design: design direction by Chuck Gordanier; graphic design by Michael Hertz Associates.  Edition: multillingual)  Dating: cover+map "August 2012," map "© 2012."  Design: design direction by Chuck Gordanier; graphic design by Michael Hertz Associates.  Edition: multillingual (English, Chinese, French, German, Italian, Japanese, Korean, Spanish).  Size: probably 23 x 32½ in.  Pixting: August 2012, map "© 2012."  Design: design direction by Chuck Gordanier; graphic design by Michael Hertz Associates.  Edition: multillingual (English, Chinese, French, German, Italian, Japanese, Korean, Spanish).  Size: probably 24 x 32½ in.	1000		
Note: This was the first edition of the night map, with a print run of only 25,000. "Chuck Gordanier came up with the idea for the map and managed its development He started the project in summer 2011. The original idea called for simply putting the map on the web for downloading." [ref. 20]. Verso: a photograph of "City of Glass," a faceted glass piece by Romare Bearden installed in the Westchester Square station in the Bronx in 1993.  2012/06 "The Map" (regular)  Dating: cover+map "June 2012," map "© 2012."  Design: design direction by Chuck Gordanier; graphic design by Michael Hertz Associates.  Edition: regular.  Size: probably 23 x 32½ in.  Printing: design direction by Chuck Gordanier; graphic design by Michael Hertz Associates; modified to show night services by Chuck Gordanier.  Edition: night.  Size: 23 x 32½ in.  Printing: no edition code.  2012/08 "The Map" (regular)  Dating: cover+map "August 2012," map "© 2012."  Design: design direction by Chuck Gordanier; graphic design by Michael Hertz Associates.  Edition: regular.  Size: 23 x 32½ in.  Printing: design direction by Chuck Gordanier; graphic design by Michael Hertz Associates.  Edition: gedlar.  Size: 23 x 32½ in.  Printing: edition code "22-30-1299."  The Map" (multillingual)  Dating: cover+map "August 2012," map "© 2012."  Design: design direction by Chuck Gordanier; graphic design by Michael Hertz Associates.  Edition: multillingual)  Dating: cover+map "August 2012," map "© 2012."  Design: design direction by Chuck Gordanier; graphic design by Michael Hertz Associates.  Edition: multillingual)  Dating: cover+map "August 2012," map "© 2012."  Design: design direction by Chuck Gordanier; graphic design by Michael Hertz Associates.  Edition: multillingual)  Dating: cover+map "August 2012," map "© 2012."  Design: design direction by Chuck Gordanier, graphic design by Michael Hertz Associates.  Edition: publication of the map of th	10 January Franch		
only 25,000. "Chuck Gordanier came up with the idea for the map and managed its development He started the project in summer 2011. The original idea called for simply putting the map on the web for downloading." [ref. 20]. Verso: a photograph of "City of Glass," a faceted glass piece by Romare Bearden installed in the Westchester Square station in the Bronx in 1993.  "The Map" (regular)  Dating: cover+map "June 2012," map "© 2012."  Design: design direction by Chuck Gordanier; graphic design by Michael Hertz Associates.  Edition: regular.  Size: probably 23 x 32½ in.  Printing: cover+map "August 2012," map "© 2012."  Design: design direction by Chuck Gordanier; graphic design by Michael Hertz Associates, modified to show night services by Chuck Gordanier.  Edition: night.  Size: 23 x 32½ in.  Printing: no edition code.  "The Map" (regular)  Dating: cover+map "August 2012," map "© 2012."  Design: design direction by Chuck Gordanier; graphic design by Michael Hertz Associates.  Edition: regular.  Size: 23 x 32½ in.  Printing: no edition code.  "The Map" (regular)  Dating: cover+map "August 2012," map "© 2012."  Design: design direction by Chuck Gordanier; graphic design by Michael Hertz Associates.  Edition: regular.  Size: 23 x 32½ in.  Printing: edition code "22-30-1299."  "The Map" (multilingual)  Dating: cover+map "August 2012," map "© 2012."  Design: design direction by Chuck Gordanier; graphic design by Michael Hertz Associates.  Edition: multilingual (English, Chinese, French, German, Italian, Japanese, Korean, Spanish).  Size: probably 23 x 32½ in.			
and managed its development He started the project in summer 2011. The original idea called for simply putting the map on the web for downloading." [ref.20]. Verso: a photograph of "City of Glass," a faceted glass piece by Romare Bearden installed in the Westchester Square station in the Bronx in 1993.  2012/06 "The Map" (regular)  Dating: cover+map "June 2012," map "© 2012."  Design: design direction by Chuck Gordanier; graphic design by Michael Hertz Associates.  Edition: regular.  Size: probably 23 x 32½ in.  Printing: edition code "22-30-1298."  2012/08 "The Might Subway Map" (night)  Dating: cover+map "August 2012," map "© 2012".  Design: design direction by Chuck Gordanier; graphic design by Michael Hertz Associates; modified to show night services by Chuck Gordanier.  Edition: night.  Size: 23 x 32½ in.  Printing: no edition code.  2012/08 "The Map" (regular)  Dating: cover+map "August 2012," map "© 2012."  Design: design direction by Chuck Gordanier; graphic design by Michael Hertz Associates.  Edition: regular.  Size: 23 x 32½ in.  Printing: edition code "22-30-1299."  2012/08 "The Map" (multilingual)  Dating: cover+map "August 2012," map "© 2012."  Design: design direction by Chuck Gordanier; graphic design by Michael Hertz Associates.  Edition: regular.  Size: 23 x 32½ in.  Printing: edition code "22-30-1299."  2012/08 "The Map" (multilingual)  Dating: cover+map "August 2012," map "© 2012."  Design: design direction by Chuck Gordanier; graphic design by Michael Hertz Associates.  Edition: multilingual (English, Chinese, French, German, Italian, Japanese, Korean, Spanish).  Size: probably 23 x 32½ in.			
2011. The original idea called for simply putting the map on the web for downloading." [ref.20]. Verso: a photograph of "City of Glass," a faceted glass piece by Romare Bearden installed in the Westchester Square station in the Bronx in 1993.  2012/06  "The Map" (regular) Dating: cover+map "June 2012," map "© 2012." Design: design direction by Chuck Gordanier; graphic design by Michael Hertz Associates. Edition: regular. Size: probably 23 x 32½ in. Printing: edition code "22-30-1298."  "The Night Subway Map" (night) Dating: cover+map "August 2012," map "© 2012". Design: design direction by Chuck Gordanier; graphic design by Michael Hertz Associates; modified to show night services by Chuck Gordanier. Edition: night. Size: 23 x 32½ in. Printing: no edition code.  "The Map" (regular) Dating: cover+map "August 2012," map "© 2012." Design: design direction by Chuck Gordanier; graphic design by Michael Hertz Associates. Edition: regular. Size: 23 x 32½ in. Printing: edition code "22-30-1299."  "The Map" (multilingual) Dating: cover+map "August 2012," map "© 2012." Design: design direction by Chuck Gordanier; graphic design by Michael Hertz Associates. Edition: regular. Size: 23 x 32½ in. Printing: edition code "22-30-1299."  "The Map" (multilingual) Dating: cover+map "August 2012," map "© 2012." Design: design direction by Chuck Gordanier; graphic design by Michael Hertz Associates. Edition: multilingual (English, Chinese, French, German, Italian, Japanese, Korean, Spanish). Size: probably 23 x 32½ in.  Size: probably 23 x 32½ in.	1.4		
for downloading." [ref.20]. Verso: a photograph of "City of Glass," a faceted glass piece by Romare Bearden installed in the Westchester Square station in the Bronx in 1993.  "The Map" (regular) Dating: cover+map "June 2012," map "© 2012." Design: design direction by Chuck Gordanier; graphic design by Michael Hertz Associates. Edition: regular. Size: probably 23 x 32½ in. Printing: edition code "22-30-1298."  "The Night Subway Map" (right) Design: design direction by Chuck Gordanier; graphic design by Michael Hertz Associates; modified to show night services by Chuck Gordanier. Edition: night. Size: 23 x 32½ in. Printing: no edition code.  "The Map" (regular) Design: design direction by Chuck Gordanier; graphic design by Michael Hertz Associates. Edition: regular. Size: 23 x 32½ in. Printing: design direction by Chuck Gordanier; graphic design by Michael Hertz Associates. Edition: egular. Size: 23 x 32½ in. Printing: design direction by Chuck Gordanier; graphic design by Michael Hertz Associates. Edition: egular. Size: 23 x 32½ in. Printing: edition code "22-30-1299."  "The Map" (multilingual) Dating: cover+map "August 2012," map "© 2012." Design: design direction by Chuck Gordanier; graphic design by Michael Hertz Associates. Edition: multilingual (English, Chinese, French, German, Italian, Japanese, Korean, Spanish). Size: probably 23 x 32½ in.			
faceted glass piece by Romare Bearden installed in the Westchester Square station in the Bronx in 1993.  2012/06  "The Map" (regular)  Dating: cover+map "June 2012," map "© 2012."  Design: design direction by Chuck Gordanier; graphic design by Michael Hertz Associates.  Edition: regular.  Size: probably 23 x 32½ in.  Printing: edition code "22-30-1298."  "The Night Subway Map" (night)  Dating: cover+map "August 2012," map "© 2012."  Design: design direction by Chuck Gordanier; graphic design by Michael Hertz Associates; modified to show night services by Chuck Gordanier.  Edition: night.  Size: 23 x 32½ in.  Printing: no edition code.  "The Map" (regular)  Dating: cover+map "August 2012," map "© 2012."  Design: design direction by Chuck Gordanier; graphic design by Michael Hertz Associates.  Edition: regular.  Size: 23 x 32½ in.  Printing: edition code "22-30-1299."  "The Map" (multilingual)  Dating: cover+map "August 2012," map "© 2012."  Design: design direction by Chuck Gordanier; graphic design by Michael Hertz Associates.  Edition: multilingual (English, Chinese, French, German, Italian, Japanese, Korean, Spanish).  Size: probably 23 x 32½ in.  PI: Y  NTTM: N  LF: N  PL: Y  NTTM: N  LF: N  PL: Y  NTTM: N  LF: N  PL: N		2011. The original idea called for simply putting the map on the web	
faceted glass piece by Romare Bearden installed in the Westchester Square station in the Bronx in 1993.  2012/06  "The Map" (regular)  Dating: cover+map "June 2012," map "© 2012."  Design: design direction by Chuck Gordanier; graphic design by Michael Hertz Associates.  Edition: regular.  Size: probably 23 x 32½ in.  Printing: edition code "22-30-1298."  "The Night Subway Map" (night)  Dating: cover+map "August 2012," map "© 2012."  Design: design direction by Chuck Gordanier; graphic design by Michael Hertz Associates; modified to show night services by Chuck Gordanier.  Edition: night.  Size: 23 x 32½ in.  Printing: no edition code.  "The Map" (regular)  Dating: cover+map "August 2012," map "© 2012."  Design: design direction by Chuck Gordanier; graphic design by Michael Hertz Associates.  Edition: regular.  Size: 23 x 32½ in.  Printing: edition code "22-30-1299."  "The Map" (multilingual)  Dating: cover+map "August 2012," map "© 2012."  Design: design direction by Chuck Gordanier; graphic design by Michael Hertz Associates.  Edition: multilingual (English, Chinese, French, German, Italian, Japanese, Korean, Spanish).  Size: probably 23 x 32½ in.  PI: Y  NTTM: N  LF: N  PL: Y  NTTM: N  LF: N  PL: Y  NTTM: N  LF: N  PL: N		for downloading." [ref.20]. Verso: a photograph of "City of Glass," a	
Square station in the Bronx in 1993.  "The Map" (regular) Dating: cover+map "June 2012," map "© 2012." Design: design direction by Chuck Gordanier; graphic design by Michael Hertz Associates. Edition: regular. Size: probably 23 x 32½ in. Printing: edition code "22-30-1298."  "The Night Subway Map" (night) Dating: cover+map "August 2012," map "© 2012". Design: design direction by Chuck Gordanier; graphic design by Michael Hertz Associates; modified to show night services by Chuck Gordanier. Edition: night. Size: 23 x 32½ in. Printing: no edition code.  "The Map" (regular) Design: design direction by Chuck Gordanier; graphic design by Michael Hertz Associates. Edition: regular. Size: 23 x 32½ in. Printing: edition code "22-30-1299."  "The Map" (multilingual) Dating: cover+map "August 2012," map "© 2012." Design: design direction by Chuck Gordanier; graphic design by Michael Hertz Associates. Edition: might: Size: 23 x 32½ in. Printing: edition code "22-30-1299."  "The Map" (multilingual) Dating: cover+map "August 2012," map "© 2012." Design: design direction by Chuck Gordanier; graphic design by Michael Hertz Associates. Edition: multilingual (English, Chinese, French, German, Italian, Japanese, Korean, Spanish). Size: probably 23 x 32½ in.			
### The Map" (regular)  ### Dating: cover+map "June 2012," map "© 2012."  ### Design: design direction by Chuck Gordanier; graphic design by Michael Hertz Associates.  #### Edition: regular.  ### Size: probably 23 x 32½ in.  ### Printing: edition code "22-30-1298."  ### Size: probably 23 x 32½ in.  ### Printing: edition code "22-30-1298."  ### The Night Subway Map" (night)  ### Dating: cover+map "August 2012," map "© 2012".  ### Design: design direction by Chuck Gordanier; graphic design by Michael Hertz Associates; modified to show night services by Chuck Gordanier.  #### Edition: night.  ### Size: 23 x 32½ in.  ### Printing: no edition code.  ### Map" (regular)  ### Dating: cover+map "August 2012," map "© 2012."  ### Design: design direction by Chuck Gordanier; graphic design by Michael Hertz Associates.  ### Edition: regular.  ### Size: 23 x 32½ in.  ### Printing: edition code "22-30-1299."  ### ### ### August 2012."  ### Design: design direction by Chuck Gordanier; graphic design by Michael Hertz Associates.  #### ### Edition: multilingual  ### ### Dating: cover+map "August 2012."  ### Design: design direction by Chuck Gordanier; graphic design by Michael Hertz Associates.  #### ### ### ### ### ### ### ### ###			
Dating: cover+map "June 2012," map "© 2012." Design: design direction by Chuck Gordanier; graphic design by Michael Hertz Associates. Edition: regular. Size: probably 23 x 32½ in. Printing: edition code "22-30-1298."  "The Night Subway Map" (night) Design: design direction by Chuck Gordanier; graphic design by Michael Hertz Associates; modified to show night services by Chuck Gordanier. Edition: night. Size: 23 x 32½ in. Printing: no edition code.  "The Map" (regular) Dating: cover+map "August 2012," map "© 2012." Design: design direction by Chuck Gordanier; graphic design by Michael Hertz Associates. Edition: regular. Size: 23 x 32½ in. Printing: edition code "22-30-1299."  "The Map" (multilingual) Dating: cover+map "August 2012," map "© 2012." Design: design direction by Chuck Gordanier; graphic design by Michael Hertz Associates. Edition: multilingual (English, Chinese, French, German, Italian, Japanese, Korean, Spanish). Size: probably 23 x 32½ in.	2012/06		TF:V
Design: design direction by Chuck Gordanier; graphic design by Michael Hertz Associates.  Edition: regular.  Size: probably 23 x 32½ in.  Printing: edition code "22-30-1298."  "The Night Subway Map" (night) Dating: cover+map "August 2012," map "© 2012".  Design: design direction by Chuck Gordanier; graphic design by Michael Hertz Associates; modified to show night services by Chuck Gordanier.  Edition: night.  Size: 23 x 32½ in.  Printing: no edition code.  "The Map" (regular) Design: design direction by Chuck Gordanier; graphic design by Michael Hertz Associates.  Edition: regular. Design: design direction by Chuck Gordanier; graphic design by Michael Hertz Associates.  Edition: regular. Size: 23 x 32½ in.  Printing: edition code "22-30-1299."  "The Map" (multilingual) Dating: cover+map "August 2012," map "© 2012." Design: design direction by Chuck Gordanier; graphic design by Michael Hertz Associates.  Edition: regular. Size: graphic design direction by Chuck Gordanier; graphic design by Michael Hertz Associates.  Edition: multilingual (English, Chinese, French, German, Italian, Japanese, Korean, Spanish).  Size: probably 23 x 32½ in.	2012/00		
Michael Hertz Associates.  Edition: regular.  Size: probably 23 x 32½ in.  Printing: edition code "22-30-1298."  "The Night Subway Map" (night)  Dating: cover+map "August 2012," map "© 2012".  Design: design direction by Chuck Gordanier; graphic design by Michael Hertz Associates; modified to show night services by Chuck Gordanier.  Edition: night.  Size: 23 x 32½ in.  Printing: no edition code.  "The Map" (regular)  Design: design direction by Chuck Gordanier; graphic design by Michael Hertz Associates.  Edition: regular.  Size: 23 x 32½ in.  Printing: edition code "22-30-1299."  "The Map" (multilingual)  Dating: cover+map "August 2012," map "© 2012."  Design: design direction by Chuck Gordanier; graphic design by Michael Hertz Associates.  Edition: regular.  Size: 23 x 32½ in.  Printing: edition code "22-30-1299."  "The Map" (multilingual)  Dating: cover+map "August 2012," map "© 2012."  Design: design direction by Chuck Gordanier; graphic design by Michael Hertz Associates.  Edition: multilingual (English, Chinese, French, German, Italian, Japanese, Korean, Spanish).  Size: probably 23 x 32½ in.			
Edition: regular.  Size: probably 23 x 32½ in. Printing: edition code "22-30-1298."  "The Night Subway Map" (night) Dating: cover+map "August 2012," map "© 2012"'. Design: design direction by Chuck Gordanier; graphic design by Michael Hertz Associates; modified to show night services by Chuck Gordanier. Edition: night. Size: 23 x 32½ in. Printing: no edition code.  "The Map" (regular) Design: design direction by Chuck Gordanier; graphic design by Michael Hertz Associates. Edition: regular. Size: 23 x 32½ in. Printing: edition code "22-30-1299."  "The Map" (multilingual) Dating: cover+map "August 2012," map "© 2012." Design: design direction by Chuck Gordanier; graphic design by Michael Hertz Associates. Edition: regular. Size: 23 x 32½ in. Printing: edition code "22-30-1299."  "The Map" (multilingual) Dating: cover+map "August 2012," map "© 2012." Design: design direction by Chuck Gordanier; graphic design by Michael Hertz Associates. Edition: multilingual (English, Chinese, French, German, Italian, Japanese, Korean, Spanish). Size: probably 23 x 32½ in.			
Size: probably 23 x 32½ in.  Printing: edition code "22-30-1298."  "The Night Subway Map" (night)  Dating: cover+map "August 2012," map "© 2012".  Design: design direction by Chuck Gordanier; graphic design by Michael Hertz Associates; modified to show night services by Chuck Gordanier.  Edition: night.  Size: 23 x 32½ in.  Printing: no edition code.  "The Map" (regular)  Dating: cover+map "August 2012," map "© 2012."  Design: design direction by Chuck Gordanier; graphic design by Michael Hertz Associates.  Edition: regular.  Size: 23 x 32½ in.  Printing: edition code "22-30-1299."  "The Map" (multilingual)  Dating: cover+map "August 2012," map "© 2012."  Design: design direction by Chuck Gordanier; graphic design by Michael Hertz Associates.  Edition: multilingual (English, Chinese, French, German, Italian, Japanese, Korean, Spanish).  Size: probably 23 x 32½ in.			
Printing: edition code "22-30-1298."  "The Night Subway Map" (night) Dating: cover+map "August 2012," map "© 2012." Design: design direction by Chuck Gordanier; graphic design by Michael Hertz Associates; modified to show night services by Chuck Gordanier. Edition: night. Size: 23 x 32½ in. Printing: no edition code.  "The Map" (regular) Dating: cover+map "August 2012," map "© 2012." Design: design direction by Chuck Gordanier; graphic design by Michael Hertz Associates. Edition: regular. Size: 23 x 32½ in. Printing: edition code "22-30-1299."  "The Map" (multilingual) Dating: cover+map "August 2012," map "© 2012." Design: design direction by Chuck Gordanier; graphic design by Michael Hertz Associates. Edition: regular. Size: 23 x 32½ in. Printing: edition code "22-30-1299."  TF: Y Design: design direction by Chuck Gordanier; graphic design by Michael Hertz Associates. Edition: multilingual (English, Chinese, French, German, Italian, Japanese, Korean, Spanish). Size: probably 23 x 32½ in.			PL:N
### Pating: cover+map "August 2012," map "© 2012".  ### Design: design direction by Chuck Gordanier; graphic design by Michael Hertz Associates; modified to show night services by Chuck Gordanier.  #### Edition: night.  ### Size: 23 x 32½ in.  ### PL:Y (ex eBay)			
Dating: cover+map "August 2012," map "© 2012"'.  Design: design direction by Chuck Gordanier; graphic design by Michael Hertz Associates; modified to show night services by Chuck Gordanier.  Edition: night. Size: 23 x 32½ in. Printing: no edition code.  "The Map" (regular) Dating: cover+map "August 2012," map "© 2012." Design: design direction by Chuck Gordanier; graphic design by Michael Hertz Associates. Edition: regular. Size: 23 x 32½ in. Printing: edition code "22-30-1299."  "The Map" (multilingual) Dating: cover+map "August 2012," map "© 2012." Design: design direction by Chuck Gordanier; graphic design by Michael Hertz Associates. Edition: regular. Size: 23 x 32½ in. Printing: edition code "22-30-1299."  TF: Y Design: design direction by Chuck Gordanier; graphic design by Michael Hertz Associates. Edition: multilingual (English, Chinese, French, German, Italian, Japanese, Korean, Spanish). Size: probably 23 x 32½ in.			
Design: design direction by Chuck Gordanier; graphic design by Michael Hertz Associates; modified to show night services by Chuck Gordanier.  Edition: night. Size: 23 x 32½ in. Printing: no edition code.  "The Map" (regular) Design: design direction by Chuck Gordanier; graphic design by Michael Hertz Associates. Edition: regular. Size: 23 x 32½ in. Printing: edition code "22-30-1299."  "The Map" (multilingual) Dating: cover+map "August 2012," map "© 2012." Design: design direction by Chuck Gordanier; graphic design by Michael Hertz Associates. Edition: multilingual) Dating: cover+map "August 2012," map "© 2012." Design: design direction by Chuck Gordanier; graphic design by Michael Hertz Associates. Edition: multilingual (English, Chinese, French, German, Italian, Japanese, Korean, Spanish). Size: probably 23 x 32½ in.	2012/08		LF:N
Michael Hertz Associates; modified to show night services by Chuck Gordanier.  Edition: night. Size: 23 x 32½ in. Printing: no edition code.  "The Map" (regular) Dating: cover+map "August 2012," map "© 2012." Design: design direction by Chuck Gordanier; graphic design by Michael Hertz Associates. Edition: regular. Size: 23 x 32½ in. Printing: edition code "22-30-1299."  "The Map" (multilingual) Dating: cover+map "August 2012," map "© 2012." Design: design direction by Chuck Gordanier; graphic design by Michael Hertz Associates. Edition: multilingual (English, Chinese, French, German, Italian, Japanese, Korean, Spanish). Size: probably 23 x 32½ in.	<b>D</b>	<b>Dating:</b> cover+map "August 2012," map "© 2012"".	NYTM:N
Michael Hertz Associates; modified to show night services by Chuck Gordanier.  Edition: night. Size: 23 x 32½ in. Printing: no edition code.  "The Map" (regular) Dating: cover+map "August 2012," map "© 2012." Design: design direction by Chuck Gordanier; graphic design by Michael Hertz Associates. Edition: regular. Size: 23 x 32½ in. Printing: edition code "22-30-1299."  "The Map" (multilingual) Dating: cover+map "August 2012," map "© 2012." Design: design direction by Chuck Gordanier; graphic design by Michael Hertz Associates. Edition: multilingual (English, Chinese, French, German, Italian, Japanese, Korean, Spanish). Size: probably 23 x 32½ in.	The Night Subway Map	<b>Design:</b> design direction by Chuck Gordanier; graphic design by	PL:Y (ex eBay)
Gordanier.  Edition: night. Size: 23 x 32½ in. Printing: no edition code.  "The Map" (regular) Dating: cover+map "August 2012," map "© 2012." Design: design direction by Chuck Gordanier; graphic design by Michael Hertz Associates. Edition: regular. Size: 23 x 32½ in. Printing: edition code "22-30-1299."  "The Map" (multilingual) Dating: cover+map "August 2012," map "© 2012." Design: design direction by Chuck Gordanier; graphic design by Michael Hertz Associates. Edition: multilingual (English, Chinese, French, German, Italian, Japanese, Korean, Spanish). Size: probably 23 x 32½ in.			
Edition: night. Size: 23 x 32½ in. Printing: no edition code.  "The Map" (regular) Dating: cover+map "August 2012," map "© 2012." Design: design direction by Chuck Gordanier; graphic design by Michael Hertz Associates. Edition: regular. Size: 23 x 32½ in. Printing: edition code "22-30-1299."  "The Map" (multilingual) Dating: cover+map "August 2012," map "© 2012." Design: design direction by Chuck Gordanier; graphic design by Michael Hertz Associates. Edition: multilingual (English, Chinese, French, German, Italian, Japanese, Korean, Spanish). Size: probably 23 x 32½ in.			
Size: 23 x 32½ in.  Printing: no edition code.  "The Map" (regular)  Dating: cover+map "August 2012," map "© 2012."  Design: design direction by Chuck Gordanier; graphic design by Michael Hertz Associates.  Edition: regular.  Size: 23 x 32½ in.  Printing: edition code "22-30-1299."  "The Map" (multilingual)  Dating: cover+map "August 2012," map "© 2012."  Design: design direction by Chuck Gordanier; graphic design by Michael Hertz Associates.  Edition: multilingual (English, Chinese, French, German, Italian, Japanese, Korean, Spanish).  Size: probably 23 x 32½ in.	W		
Printing: no edition code.  "The Map" (regular) Dating: cover+map "August 2012," map "© 2012." Design: design direction by Chuck Gordanier; graphic design by Michael Hertz Associates. Edition: regular. Size: 23 x 32½ in. Printing: edition code "22-30-1299."  "The Map" (multilingual) Dating: cover+map "August 2012," map "© 2012." Design: design direction by Chuck Gordanier; graphic design by Michael Hertz Associates. Edition: multilingual (English, Chinese, French, German, Italian, Japanese, Korean, Spanish). Size: probably 23 x 32½ in.			
"The Map" (regular) Dating: cover+map "August 2012," map "© 2012." Design: design direction by Chuck Gordanier; graphic design by Michael Hertz Associates. Edition: regular. Size: 23 x 32½ in. Printing: edition code "22-30-1299."  "The Map" (multilingual) Dating: cover+map "August 2012," map "© 2012." Design: design direction by Chuck Gordanier; graphic design by Michael Hertz Associates. Edition: multilingual (English, Chinese, French, German, Italian, Japanese, Korean, Spanish). Size: probably 23 x 32½ in.			
Dating: cover+map "August 2012," map "© 2012."  Design: design direction by Chuck Gordanier; graphic design by Michael Hertz Associates.  Edition: regular.  Size: 23 x 32½ in.  Printing: edition code "22-30-1299."  "The Map" (multilingual)  Dating: cover+map "August 2012," map "© 2012."  Design: design direction by Chuck Gordanier; graphic design by Michael Hertz Associates.  Edition: multilingual (English, Chinese, French, German, Italian, Japanese, Korean, Spanish).  Size: probably 23 x 32½ in.		Finding. No edition code.	
Dating: cover+map "August 2012," map "© 2012."  Design: design direction by Chuck Gordanier; graphic design by Michael Hertz Associates.  Edition: regular.  Size: 23 x 32½ in.  Printing: edition code "22-30-1299."  "The Map" (multilingual)  Dating: cover+map "August 2012," map "© 2012."  Design: design direction by Chuck Gordanier; graphic design by Michael Hertz Associates.  Edition: multilingual (English, Chinese, French, German, Italian, Japanese, Korean, Spanish).  Size: probably 23 x 32½ in.	32.30		
Design: design direction by Chuck Gordanier; graphic design by Michael Hertz Associates.  Edition: regular. Size: 23 x 32½ in. Printing: edition code "22-30-1299."  "The Map" (multilingual) Dating: cover+map "August 2012," map "© 2012." Design: design direction by Chuck Gordanier; graphic design by Michael Hertz Associates. Edition: multilingual (English, Chinese, French, German, Italian, Japanese, Korean, Spanish). Size: probably 23 x 32½ in.	2012/08	"The Map" (regular)	NYTM:N
Design: design direction by Chuck Gordanier; graphic design by Michael Hertz Associates.  Edition: regular. Size: 23 x 32½ in. Printing: edition code "22-30-1299."  "The Map" (multilingual) Dating: cover+map "August 2012," map "© 2012." Design: design direction by Chuck Gordanier; graphic design by Michael Hertz Associates. Edition: multilingual (English, Chinese, French, German, Italian, Japanese, Korean, Spanish). Size: probably 23 x 32½ in.		Dating: cover+map "August 2012," map "© 2012."	LF:N
Michael Hertz Associates.  Edition: regular.  Size: 23 x 32½ in.  Printing: edition code "22-30-1299."  "The Map" (multilingual)  Dating: cover+map "August 2012," map "© 2012."  Design: design direction by Chuck Gordanier; graphic design by Michael Hertz Associates.  Edition: multilingual (English, Chinese, French, German, Italian, Japanese, Korean, Spanish).  Size: probably 23 x 32½ in.	The Map		PL:Y (ex eBay)
Edition: regular. Size: 23 x 32½ in. Printing: edition code "22-30-1299."  "The Map" (multilingual) Dating: cover+map "August 2012," map "© 2012." Design: design direction by Chuck Gordanier; graphic design by Michael Hertz Associates. Edition: multilingual (English, Chinese, French, German, Italian, Japanese, Korean, Spanish). Size: probably 23 x 32½ in.			_
Size: 23 x 32½ in.  Printing: edition code "22-30-1299."  "The Map" (multilingual)  Dating: cover+map "August 2012," map "© 2012."  Design: design direction by Chuck Gordanier; graphic design by Michael Hertz Associates.  Edition: multilingual (English, Chinese, French, German, Italian, Japanese, Korean, Spanish).  Size: probably 23 x 32½ in.			
### Printing: edition code "22-30-1299."  #### The Map" (multilingual)  **Dating: cover+map "August 2012," map "© 2012."  **Design: design direction by Chuck Gordanier; graphic design by Michael Hertz Associates.  **Edition: multilingual (English, Chinese, French, German, Italian, Japanese, Korean, Spanish).  **Size: probably 23 x 32½ in.**  **TF:Y  NYTM:N  LF:N  PL:N			
"The Map" (multilingual)  Dating: cover+map "August 2012," map "© 2012."  Design: design direction by Chuck Gordanier; graphic design by Michael Hertz Associates.  Edition: multilingual (English, Chinese, French, German, Italian, Japanese, Korean, Spanish).  Size: probably 23 x 32½ in.			
Dating: cover+map "August 2012," map "© 2012."  Design: design direction by Chuck Gordanier; graphic design by Michael Hertz Associates.  Edition: multilingual (English, Chinese, French, German, Italian, Japanese, Korean, Spanish).  Size: probably 23 x 32½ in.		i imang. Guidon Gode 22-00-1233.	
Dating: cover+map "August 2012," map "© 2012."  Design: design direction by Chuck Gordanier; graphic design by Michael Hertz Associates.  Edition: multilingual (English, Chinese, French, German, Italian, Japanese, Korean, Spanish).  Size: probably 23 x 32½ in.			
Dating: cover+map "August 2012," map "© 2012."  Design: design direction by Chuck Gordanier; graphic design by Michael Hertz Associates.  Edition: multilingual (English, Chinese, French, German, Italian, Japanese, Korean, Spanish).  Size: probably 23 x 32½ in.			
Dating: cover+map "August 2012," map "© 2012."  Design: design direction by Chuck Gordanier; graphic design by Michael Hertz Associates.  Edition: multilingual (English, Chinese, French, German, Italian, Japanese, Korean, Spanish).  Size: probably 23 x 32½ in.	August 8913		
Design: design direction by Chuck Gordanier; graphic design by Michael Hertz Associates.  Edition: multilingual (English, Chinese, French, German, Italian, Japanese, Korean, Spanish).  Size: probably 23 x 32½ in.	2012/08		TF:Y
Michael Hertz Associates.  Edition: multilingual (English, Chinese, French, German, Italian, Japanese, Korean, Spanish).  Size: probably 23 x 32½ in.			NYTM:N
Michael Hertz Associates.  Edition: multilingual (English, Chinese, French, German, Italian, Japanese, Korean, Spanish).  Size: probably 23 x 32½ in.		Design: design direction by Chuck Gordanier; graphic design by	LF:N
Edition: multilingual (English, Chinese, French, German, Italian, Japanese, Korean, Spanish).  Size: probably 23 x 32½ in.			PL:N
Japanese, Korean, Spanish).  Size: probably 23 x 32½ in.			
Size: probably 23 x 321/2 in.			
On the evening of October 29, 2012, Hurricane Sandy made landfall in New Jersey and proceeded to cause substantial	On the evening of		proceeded to cause substantial

On the evening of October 29, 2012, Hurricane Sandy made landfall in New Jersey and proceeded to cause substantial damage to the infrastructure of the New York City subway system. To limit the damage, the subway system as a whole was shut down from 7 pm on October 28, and was partly reopened on November 1 [ref.25]. Chuck Gordanier created a series of modified MTA subway maps from October 31 to December 21, showing the loss of service and its gradual restoration.

2012/11	"Hurrisons Condy Dosevery Comics"	MVTM · V
2012/11	"Hurricane Sandy Recovery Service" TM catalog description: "45 maps, black and colored ink on paper.	NYTM:Y 2013.49.32
	17" x 11." 26 pieces of correspondence and other related media.	2013.49.32
	Black and colored ink on paper." "A series of maps continually	
	edited and published by the MTA between November 1 and	
	November 11, 2012, displaying the changing status of service as	
	affected by the aftermath of Hurricane Sandy. The services described	
	and included in the maps are the New York City Subway, Staten	
	Island Railway, and Long Island Railroad. The maps display working	
	lines in full color and out of service lines as opaqued or faded. A	
	progression can be seen in the restoration of service as the days	
	went on. Also included is a series of correspondence between	
	Marketing & Corporate Communications regarding pending changes	
	to the maps and restoration of service, preparation of press releases	
0040/40/04	regarding service, and line changes."	27777726-77
2012/10/31	"New York City Subway Hurricane Sandy Recovery Service"	NYTM: Y
	<b>Dating:</b> "As of October 31" <b>Size:</b> 20.10 x 24.11 in. (TM).	2013.49.107
	Format: PDF ex Adobe Illustrator CS5.1	
2012/11/01	"New York City Subway Hurricane Sandy Recovery Service"	NYTM:Y
<u> </u>	Dating: "As of November 1"	1111111
	<b>Size:</b> 20.10 x 24.11 in. (TM).	
	Format: PDF ex Adobe Illustrator CS5.1	
	(a)	2013.49.81
	(b)	2013.49.105
2012/11/02	"New York City Subway Hurricane Sandy Recovery Service"	NYTM:Y
	Dating: "As of November 2"	2013.49.82
	<b>Size:</b> 20.10 x 24.11 in. (TM).	
	Format: PDF ex Adobe Illustrator CS5.1	
2012/11/03	"New York City Subway Hurricane Sandy Recovery Service"	NYTM:Y
	Dating: "As of November 3"	
	<b>Size:</b> 20.10 x 24.11 in. (TM).	
	Format: PDF ex Adobe Illustrator CS5.1	0012 40 02
	(a)	2013.49.83
	(b)	2013.49.84
	(C)	2013.49.85 2013.49.86
	(d) (e)	2013.49.80
2012/11/04	"New York City Subway Hurricane Sandy Recovery Service"	NYTM:Y
2012/11/04	<b>Dating:</b> "As of November 4"	TVI III I
	<b>Size:</b> 20.10 x 24.11 in. (TM).	
	Format: PDF ex Adobe Illustrator CS5.1	
	(a)	2013.49.88
	(b)	2013.49.89
	(c)	2013.49.90
	(d)	2013.49.91
	(e)	2013.49.92
2012/11/05	"New York City Subway Hurricane Sandy Recovery Service"	NYTM:Y
	Dating: "As of November 5"	
	<b>Size:</b> 20.10 x 24.11 in. (TM).	
	Format: PDF ex Adobe Illustrator CS5.1	
	(a)	2013.49.93
	(b)	2013.49.94
0040/44/65	(C)	2013.49.95
2012/11/06	"New York City Subway Hurricane Sandy Recovery Service"	NYTM:Y
	Dating: "As of November 6"	2013.49.96
	Size: 20.10 x 24.11 in. (TM). Format: PDF ex Adobe Illustrator CS5.1	
2012/11/07	"New York City Subway Hurricane Sandy Recovery Service"	NYTM:Y
2012/11/01	Dating: "As of November 7"	141 111. 1
	<b>Size:</b> 20.10 x 24.11 in. (TM).	
	Format: PDF ex Adobe Illustrator CS5.1	
	(a)	2013.49.97
	(b)	2013.49.98
	(c)	2013.49.99
	(d)	2013.49.100

2012/11/08	"New York City Subway Hurricane Sandy Recovery Service"	NYTM:Y
	Dating: "As of November 8"	2013.49.101
	<b>Size:</b> 20.10 x 24.11 in. (TM).	
	Format: PDF ex Adobe Illustrator CS5.1	
2012/11/09	"New York City Subway Hurricane Sandy Recovery Service"	NYTM:Y
	Dating: "As of November 9"	2013.49.102
	<b>Size:</b> 20.10 x 24.11 in. (TM).	
	Format: PDF ex Adobe Illustrator CS5.1	
2012/11/10	"New York City Subway Hurricane Sandy Recovery Service"	NYTM:Y
	Dating: "As of November 10"	2013.49.103
	<b>Size:</b> 20.10 x 24.11 in. (TM).	
	Format: PDF ex Adobe Illustrator CS5.1	
2012/11/12	"New York City Subway Hurricane Sandy Recovery Service"	NYTM:Y
	Dating: "As of November 10"	2013.49.104
	<b>Size:</b> 20.10 x 24.11 in. (TM).	
	Format: PDF ex Adobe Illustrator CS5.1	
2012/11/20	"New York City Subway Hurricane Sandy Recovery Service"	NYTM:Y
	Dating: "As of November 20" "H shuttle train along the Rockaways	2013.49.80
	began operation on this day"	
	<b>Size:</b> 20.10 x 24.11 in. (TM).	
	Format: PDF ex Adobe Illustrator CS5.1	
2012/11	"New York City Subway Hurricane Sandy Recovery Service"	NYTM:Y
	Dating: "As of November 2x" "The exact date is unclear, as the	
	map may be unfinished (as implied by "November 2x" being part of	
	the title), but it must be after December 4, due to the listed operations	
	of the J and Z lines."	
	<b>Size:</b> 20.16 x 24.20 in. (TM).	
	Format: PDF ex Adobe Illustrator CS5.1	
	Three different versions:	
	(a)	2013.49.77
	(b)	2013.49.78
	(c)	2013.49.79
2012/12/04	"New York City Subway Hurricane Sandy Recovery Service"	NYTM:Y
	Dating: "As of December 4"	2013.49.75
	<b>Size:</b> 20.16 x 24.20 in. (TM).	
	Format: PDF ex Adobe Illustrator CS5.1	
2012/12/21	"New York City Subway Hurricane Sandy Recovery Service"	NYTM:Y
	Dating: "As of December 21"	2013.49.76
	20.10 x 24.11 in. (TM).	
	Format: PDF ex Adobe Illustrator CS5.1	
2012/12	"The Map" (regular)	TF:Y
	Dating: cover+map "December 2012," map "© 2012."	NYTM:N
	<b>Design:</b> design direction by Chuck Gordanier; graphic design by	LF:N
	Michael Hertz Associates.	PL:N
	Edition: regular.	
	Size: probably 23 x 32½ in.	
2013/01	"The Map" (regular)	TF:Y
	Dating: cover+map "January 2013," map "© 2013."	NYTM:Y
The Map	<b>Design:</b> design direction by Chuck Gordanier; graphic design by	2013.22.4.16
	Michael Hertz Associates.	LF:N
	Edition: regular.	PL:Y (TF)
	Printing: edition code "22-30-1299."	
2013/03	"The Map" (regular)	NYTM:N
	Dating: cover+map "March 2013," map "© 2013."	LF:N
The Map	<b>Design:</b> design direction by Chuck Gordanier; graphic design by	PL:Y (ex eBay)
	Michael Hertz Associates.	
	Edition: regular.	
	<b>Size:</b> 23 x 32½ in.	
•	<b>Printing:</b> edition code "22-30-1600."	
	• • • • • • • • • • • • • • • • • • • •	
0 0		
Manual Strip	1	

2013/04	"The Map" (regular)	NYTM:N
The Map	<b>Dating:</b> cover+map "April 2013," map "© 2013."	LF:N
The Map	<b>Design:</b> design direction by Chuck Gordanier; graphic design by	PL:Y (ex eBay)
•	Michael Hertz Associates.	
	Edition: regular.	
• • •	<b>Size:</b> 23 x 32½ in.	
• • • • •	Printing: edition code "22-30-1602."	
• • •		
And White		
2013/06	"The Map" (regular)	NYTM:N
20.0700	<b>Dating:</b> cover+map "June 2013," "© 2013."	LF:N
	<b>Design:</b> design direction by Chuck Gordanier; graphic design by	PL:Y (TF)
	Michael Hertz Associates.	, ,
	Edition: regular.	
	Printing: edition code "22-30-1602."	
2013	"Subway Map with Bus Connections   Large Print Edition"	NYTM:Y
	Dating: map "© 2013."	2013.49.1
Subway Map with bus connections	Design: design direction by Chuck Gordanier; graphic design by	2013.49.2
	Michael Hertz Associates.	2013.49.3
	Edition: special for customers with disabilities	LF:N
	Size: 23 x 32½ in.	PL:Y (ex eBay)
	<b>Printing:</b> edition code: "22-30-1257."	, ,
	(a) PDF	NYTM:Y
large print edition		2013.49.33
2013/08	"The Map" (regular)	NYTM:Y
	Dating: cover+map "August 2013," map "© 2013."	2013.49.5
The Map	<b>Design:</b> design direction by Chuck Gordanier; graphic design by	LF:N
	Michael Hertz Associates.	PL:Y (ex eBay)
	Edition: regular.	_
	<b>Size:</b> 23 x 32½ in.	
•	Printing: edition code "22-30-1603."	
	<b>3</b>	
	(a) PDF	NYTM:Y
		2013.49.126
2013/08	"The Map" (multilingual)	NYTM:N
SECOND 1 - 1 1 + 1 KHZ	Dating: cover+map "August 2013," map "© 2013."	LF:N
The Map	<b>Design:</b> design direction by Chuck Gordanier; graphic design by	PL:Y (ex eBay)
	Michael Hertz Associates.	
	Edition: multilingual (9 languages: English, Chinese, French,	
	German, Italian, Japanese, Korean, Portuguese, Spanish).	
	<b>Size:</b> 23 x 32½ in.	
	<b>Printing:</b> edition code "22-30-1534."	
	(a) PDF	NYTM:Y
		2013.49.126
2013/08	"The Night Subway Map"	NYTM:?
10.0.00	Dating: cover+map "August 2013," map "© 2013."	LF:N
The Night Subway Map	<b>Design:</b> design direction by Chuck Gordanier; graphic design by	PL:Y (ex eBay)
	Michael Hertz Associates.	,,
10000	<b>Size:</b> 23 x 32½ in.	
	Edition: night.	
0	Printing: no code.	
	(a) PDF	NYTM:Y
A Company		2013.49.70
2013/12	"The Map" (multilingual)	NYTM:?
The Map	Dating: cover+map "December 2013," map "© 2013."	LF:N
	Design: design direction by Chuck Gordanier; graphic design by	PL:Y (ex eBay)
	Michael Hertz Associates.	Union Tpike:Y
	Edition: multilingual (9 languages: English, Chinese, French,	
	German, Italian, Japanese, Korean, Portuguese, Spanish).	
	<b>Size:</b> 23 x 32½ in.	
	Printing: edition code "22-30-1534."	
		II II

2013/12 The Map	"The Map" (regular)  Dating: cover+map "December 2013," "© 2013."  Design: design direction by Chuck Gordanier; graphic design by Michael Hertz Associates.  Edition: regular.  Size: 23 x 32½ in.  Printing: edition code "22-30-1603."	NYTM:? LF:N PL:Y (ex eBay)
2014/04	"The Map" (multilingual)  Dating: cover+map "April 2014," map "© 2014."  Design: design direction by Chuck Gordanier; graphic design by Michael Hertz Associates.  Edition: multilingual (9 languages: English, Chinese, French, German, Italian, Japanese, Korean, Portuguese, Spanish).  Printing: edition code "22-30-1534."	NYTM:N LF:N PL:N Union Tpike:Y
2014/04 The Map	"The Map" (regular)  Dating: cover+map "April 2014," map "© 2014."  Design: design direction by Chuck Gordanier; graphic design by Michael Hertz Associates.  Edition: regular.  Size: 23 x 32½ in.  Printing: edition code "22-30-1603."	NYTM:N LF:N PL:Y (ex eBay)
2014/09 The Map	"The Map" (regular)  Dating: cover+map "September 2014," map "© 2014"  Design: design direction by Chuck Gordanier; graphic design by Michael Hertz Associates.  Edition: regular.  Size: 23 x 32½ in.  Printing: edition code "22-30-1201".  Note: This edition code is surprising as the adjacent codes (1200, 1203, 1294, 1205, 1206, 1207, 1209,) were used ten years previously.	NYTM:N LF:N PL:Y (ex eBay)
2014/09	"The Map" (multilingual)  Dating: cover+map "September 2014," "© 2014."  Design: design direction by Chuck Gordanier; graphic design by Michael Hertz Associates.  Edition: multilingual (9 languages: English, Chinese, French, German, Italian, Japanese, Korean, Portuguese, Spanish).  Size: 23 x 32½ in.  Printing: edition code "22-30-1219."	NYTM:N LF:N PL:Y (ex TF) TF:Y
2014/09 The Night Subway Map	"The Night Subway Map" (night)  Dating: back cover+map "September 2014," map "© 2014."  Design: design direction by Chuck Gordanier; graphic design by Michael Hertz Associates.  Edition: night.  Size: 23 x 32½ in.  Printing: edition code "22-30-1180."	NYTM:N LF:N PL:Y (ex eBay)
2015/03 The Map	"The Map" (regular)  Dating: cover+map "March 2015," map "© 2015."  Design: design direction by Chuck Gordanier; graphic design by Michael Hertz Associates.  Edition: regular.  Size: 23 x 32½ in.  Printing: edition code "22-30-1182."	NYTM:N LF:N PL:Y (ex station)

2015/03	"The Map" (multilingual)	NYTM:N
The Map	Dating: cover+map "March 2015," map "© 2015" Design: design direction by Chuck Gordanier; graphic design by	LF:Y PL:Y (ex station)
	Michael Hertz Associates.	PL:1 (ex Station)
	Edition: multilingual (9 languages: English, Chinese, French,	
	German, Italian, Japanese, Korean, Portuguese, Spanish).	
	Size: 23 x 32½ in.	
	<b>Printing:</b> edition code "22-30-1221."	
	77771119. Galdon 6000 22 00 1221.	
March STCS		
2015/09	"Subway Map" (line 7 extension)	NYTM: N
Subw	Dating: cover+map "September 2015," map "© 2015", September 7	LF:N
ay N	(according to SP).	PL:Y (ex station)
8	<b>Design:</b> design direction by Chuck Gordanier; graphic design by Michael Hertz Associates.	
	Edition: regular with Hudson Yards special cover.	
	Printing: edition code "22-30-1223C."	
	<b>Size:</b> 23 x 32½ in.	
	<b>Notes</b> : Cover colored only for purple 7 train – special cover for	
	opening of Hudson Yards on 7 train, which took place on September	
<u> </u>	13. "An additional 250,000 commemorative maps featuring a special	
	cover for the new station are also available along the 7 Subway Line"	
	[Ref.33].	
2015/09	"Subway Map" (regular)	NYTM:N
Map	Dating: cover+map "September 2015," map "© 2015"	LF:N
, pway	Design: design direction by Chuck Gordanier; graphic design by	PL:Y (ex station)
∞	Michael Hertz Associates.	
	Edition: regular. Size: 23 x 32½ in.	
	<b>Printing:</b> edition code "22-30-1223E".	
	Note: This was the standard map issued in parallel with the	
	commemorative map." Approximately 1.25 million pocket maps have	
	been printed, all with a new cover design" [Ref.33],	
2015/09	"The Map" (multilingual)	TF:Y
	Dating: cover+map "September 2015," map "© 2015"	NYTM:N
	Design: design direction by Chuck Gordanier; graphic design by	LF:N
	Michael Hertz Associates.	SP:Y
	Edition: multilingual (9 languages: English, Chinese, French,	PL:N
	German, Italian, Japanese, Korean, Portuguese, Spanish).	
	Size: probably 23 x 32½ in.	
0045/46	Printing: edition code "22-30-1223M".	
2015/12	"The Night Subway Map"	NYTM: N
The Night Subway Map	Dating: back cover+map "December 2015," map "© 2015"	LF:N
	<b>Design:</b> design direction by Chuck Gordanier; graphic design by Michael Hertz Associates.	PL:Y (ex station)
	Edition: night.	
	<b>Size:</b> 23 x 32½ in.	
	<b>Printing:</b> edition code "22-30-1181."	
2015/12	"Subway Map with Bus Connections   Large Print Edition"	NYTM:N
d §	Dating: cover "December 2015," map "© 2015"	LF:N
DW By Bac Com	Design: design direction by Chuck Gordanier; graphic design by	PL:Y (ex station)
S. S	Michael Hertz Associates.	
all	Edition: disabilities.	
	<b>Size:</b> 23 x 32½ in.	
	Printing: edition code "22-30-1184."	

2016/02	"Subway Map" (regular)	NYTM:N
2010/02	Dating: cover+map "February 2016," map "© 2016."	LF:N
M key	<b>Design:</b> design direction by Chuck Gordanier.	PL:Y (ex station)
Subw	Edition: regular.	11 1 (dir bedeleil)
	<b>Size:</b> 23 x 32½ in.	
	Printing: edition code "22-30-12zzz" [sic].	
	7 mang. callon code 22 00 12222 [510].	
2016/02	"Subway Map" (multilingual)	NYTM:N
	Dating: cover+map "February 2016," map "© 2016"	LF:N
	Design: design direction by Chuck Gordanier.	SP:Y
	Edition: multilingual (9 languages: English, Chinese, French,	PL:Y (ex station)
	German, Italian, Japanese, Korean, Portuguese, Spanish).	
	Size: probably 23 x 32½ in.	
	Printing: edition code "22-30-1223M."	
2016/09	"Subway Map" (regular)	NYTM:Y
	Dating: cover+map "September 2016," map "© 2016"	LF:N
	Design: design direction by Chuck Gordanier.	SP:Y
	<b>Size:</b> 23 x 32½ in.	PL:Y (ex CG)
	Printing: edition code "22-30-1215E."	
	Advertisement: NYTM, "Bringing Back the City"	
2016/11	"Subway Map" (regular)	PL:Y (ex station)
	Dating: cover+map "November 2016," map "© 2016"	
	Design: design direction by Chuck Gordanier.	
	<b>Size:</b> 23 x 32½ in.	
	Printing: edition code "22-30-1185PE."	
	Advertisement: NYTM, "Bringing Back the City"   "New Yorkers	
	Keep New York Safe."	
	Note: W train added.	

## 3. Car subway maps

#### Series: IRT (1918-1939)

In the IRT cars (such as the 'Low-Voltage' Trailer, in use from 1917 to 1964), system maps on sheets of size approximately 28% x 17 inches were fitted into a frame 29 x 17 inches that allowed a display space of 27½ x 16 inches. Thus the IRT maps were landscape-format and showed Manhattan with north pointing to the right rather than to the top. They were printed somewhat larger than the pocket maps (18 x 12 in.) and were single-sided and unfolded. After unification in 1940, the same design was used by the IRT Division and fitted the old frames. From 1948 they were replaced by the larger Hagstrom maps (28 x 28 in.).

1924/03/17	"Routes of the Interborough Rapid Transit Company."	LOC: Y
	<b>Dating:</b> "3/17/24."	G3804.N4P33 1924.I5
	Design: "H.L.S." and "J.W.G." near bottom right corner	PL:N
	Size: 28¾ x 17 in. (LOC). (Appears to be a car map.)	
1928/04/02	"Routes of the Interborough Rapid Transit Co."	NYSL:Y
	<b>Dating:</b> map "4/2/28."	(7471) 1928 204-2584
	Publisher: Ohman Map Co.	PL:N
	Size: 281/4 x 161/4 in. (NYSL). (Appears to be a car map.)	
1942?	"New York City Transit System – IRT Division"	NYTM:Y
	<b>Size:</b> 31½ x 18½ in. (TM). (Appears to be a car map.)	XX.2011.29
		PL:N

### Series: BMT (1924-1943)

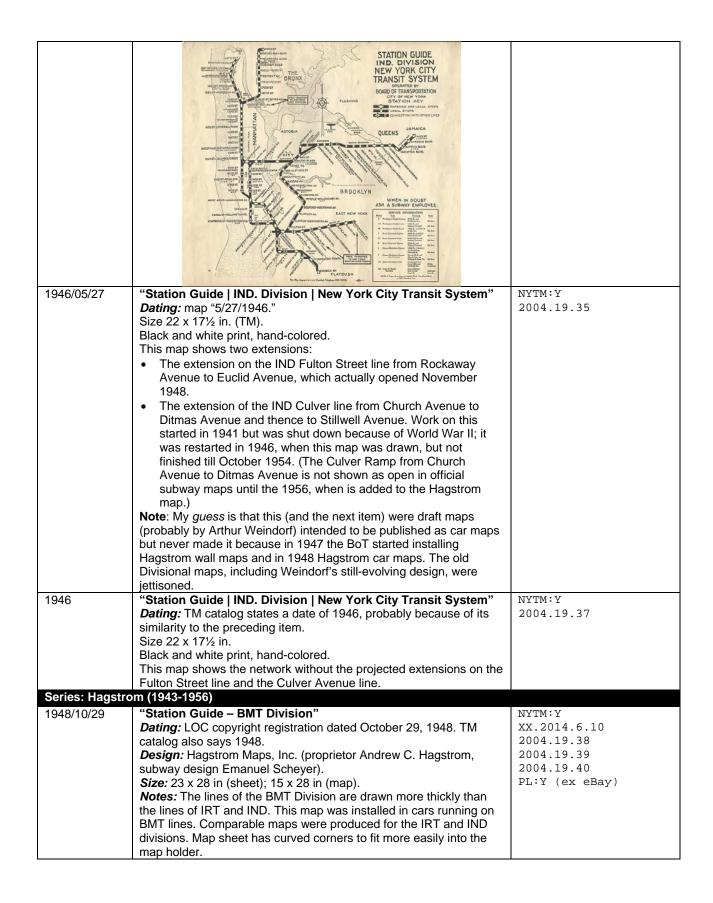
1941

In the BMT cars (such as the D-Type car, in use from 1925 to 1965), system maps on sheets of size approximately 15½ x 18 inches were fitted into a frame 15½ x 19 inches that allowed a display space of 15 x 18.5 inches. Thus the BMT maps were portrait format and showed Manhattan with north at the top. They were printed somewhat larger than the pocket maps (12 x 151/2 in.) and were single-sided and unfolded. After unification in 1940, the same design was used by the BMT Division and fitted the old frames. From 1948 they were replaced by the larger Hagstrom maps (23 x 28 in.). NYTM:Y

"BMT Division | New York Transit System"

1041	<b>Dating:</b> Must be after July 1940 as the reference to BMT Division	2004.19.30
	shows it is after unification. It must be before mid-1942 as it still	PL:N
	shows Madison Square Bowl which closed in 1942	
	<b>Design:</b> based on original design by George V. Plachy.	
	Color.	
	Size: 15½ x 19 in. on stiff board.	
1943/01	"BMT Division   New York Transit System"	NYTM:Y
	Dating: map "Jan. '43."	2004.19.31 (ex CHB)
	<b>Design:</b> based on original design by George V. Plachy.	PL:Y (ex eBay)
	Black and white.	
	<b>Size:</b> 16 x 18¾ in. (19 in.)	
	Note: printed in bottom right: "BTSP-74-9050-JAN. '43 (PR)"	
	CONTRACT NAME AND STREET OF STREET O	
	Lithographic printers' union label: "LIP & BA" (Lithographers'	
	International Protective and Benevolent Association).	

		2777774 - 77
	This specimen appears to be the same edition, but the margin has been trimmed to 14½ x 18, removing the printed date.	NYTM:Y 2007.6.1 (ex CMK)
Series: IND (193		,
In the IND cars, exhibited (the R- system map has	the mounting of maps is not yet clear. The Transit Museum has only one of 'City Car', in use from 1931 to 1970), and this seems to have no frame simply been taped to a window. The car maps (22 x 17½ in.) are much 1 x 12 in.) and, of course, single sided and unfolded.	e for holding a map. An IND
1940?	"Station Guide   IND. Division   New York City Transit System " Dating: TM catalog states a date of 1940 but does not say why. From the thumbnail image, there is no obvious difference from the other IND car map, 2004.19.325, see below. The map shows the 6 <sup>th</sup> Avenue line, which opened on December 15, 1940, so the TM's dating of 1940 is questioned. Size 22 x 17½ in. (TM).	NYTM:Y 2004.19.29
1941?	Black and white.  "Station Guide   IND. Division   New York City Transit System"  Dating: 1941 to 1942, probably 1941. The map shows the 6 <sup>th</sup> Avenue line, which opened on December 15, 1940. On the other hand, it still mentions Madison Square Garden Bowl, which ceased operating in 1942 and was demolished in August 1942 [ref.9], the land being converted into an Army Postal Concentration Center in May 1944 [ref.10]; and the Fulton Street lines terminates at Rockaway Avenue, as it did until it was extended to Broadway Junction on December 30, 1946.  Designer: "A.W." (Arthur Weindorf).  Size: unknown, but probably 22 x 17½ in.  Black and white.	NYHS:Y (ex MD) Box 1, Folder 12
	© 1941 MTA original map; © 2016 photo by Joe Catalano.  Collection of the New-York Historical Society.	
1942?	"Station Guide   IND. Division   New York City Transit System"  Dating: 1941 to 1942, probably 1942. The map is substantially the same as the preceding one, but redrawn in a different style. It has hard to tell which of these two is the earlier and which the later. One clue is that a spurious station symbol between Steinway St and 46 <sup>th</sup> St has been removed; another is that Madison Sq Garden Bowl is shown in the supposedly earlier map in the same manner as in the 1938 colour glass map. If we suppose that they would not produce more than one edition a year, we must assign one to 1941 and the other to 1942.  Designer: "A.W." (Arthur Weindorf) Size 22 x 17½ in., card stock. Black and white.	NYTM:Y 2004.19.323 2004.19.324 2004.19.325 PL:Y (ex eBay)



-		
	Station Guide  Statio	
1948/10/29	"Station Guide – IND Division"	NYTM:Y
	<ul> <li>Dating: LOC copyright registration dated October 29, 1948. TM catalog also says 1948.</li> <li>Design: Hagstrom Maps, Inc. (proprietor Andrew C. Hagstrom, subway design Emanuel Scheyer).</li> <li>Size: 23 x 28 in (sheet); 15 x 28 in (map).</li> <li>Notes: The lines of the IND Division are drawn more thickly than the lines of IRT and BMT. This map was installed in cars running on IND lines. Comparable maps were produced for the IRT and BMT divisions. Map sheet has curved corners to fit more easily into the map holder.</li> </ul>	XX.2014.6.11 2004.19.41 2004.19.42 2004.19.43 2004.19.44 PL:Y (ex eBay)
1948/10/29	"Station Guide – IRT Division"	NYTM:Y
	<ul> <li>Dating: LOC copyright registration dated October 29, 1948. TM catalog also says 1948.</li> <li>Design: Hagstrom Maps, Inc. (proprietor Andrew C. Hagstrom, subway design Emanuel Scheyer).</li> <li>Size: 23 x 28 in (sheet); 15 x 28 in (map).</li> <li>Notes: The lines of the IRT Division are drawn more thickly than the lines of BMT and IND. This map was installed in cars running on IRT lines. Comparable maps were produced for the BMT and IND divisions. Map sheet has curved corners to fit more easily into the map holder.</li> </ul>	XX.2014.6.9 2004.19.45 2004.19.46 2004.19.335 PL:N
1955?	"Station Guide for the New York City Transit System"	NYTM:Y
Sarias: Salama	Dating: "Date is determined by the content of the map. The map says 'operated by the New York City Transit Authority' that took over operation in 1953 and the map shows the Rockaway Line under construction which opened in 1956" (TM).  Design: Hagstrom Maps, Inc. (proprietor Andrew C. Hagstrom, subway design Emanuel Scheyer).  Usage: "Map probably hung in subway cars" (TM).  Size: not known.	XX.2011.33 1998.23.13 (ex WJJ)
Series: Salomo		
1958	"Map and Station Guide"  Dating: map "© 1958," map first issued to the public on October 8, 1958 [Ref.27].  Designer: George Salomon.  Recto: blank. Sheet unfolded.  Note: the map seems to be identical to that of the early version of the 1958 pocket map, except that below the title is a red printed paragraph: "For up-to-date train service information, consult free pocket map and guide, available at token booths."  There seem to be two size variants, as follows:  Medium (16¼ x 19½ in.) probably used in old BMT cars (B Division)	NYTM:Y 2004.19.1
	Division)	2004.19.1

	Note: NYTM specimen 2004.19.67 has John Tauranac's	2004.19.64
	exhibition legend affixed to verso.	2004.19.65
	Note: NYTM specimens XX.2014.6.19 and	2004.19.66
	XX.2014.6.19 not seen in catalog	2004.19.67 XX.2014.6.19
		XX.2014.6.19 XX.2014.6.20
	<b>Large</b> (23 x 27 7/8 in.)	
	Note: The second paragraph of Note A is long form. In other	
	editions it is "Transfer from BMT to IND is unrestricted," but in	
	this specimen it is: "Transfer from BMT to IND is by ticket which should be obtained at time fare is paid at Myrtle Avenue 'L'	
	Stations from Sumner Avenue to Bridge-Jay Street only." There	
	seem to be two mountings of this edition of the map.	
	Free-standing used in R-11/R-34 cars (B Division).	NYTM:Y
	Mounted on large board (34 x 28 in.) used in Lo-V cars	2004.19.69 rapidtransitart: eBay
	(Division A)	272876056789
	<b>Note</b> : the map holder in the Lo-V was landscape orientation:	
	the IRT system maps were printed on sheets of size	
	approximately 28¾ x 17 inches and fitted into a frame 29 x	
	17 inches that allowed a display space of 27½ x 16 inches. The portrait-oriented Salomon map could not fit in this space	
	without printing it even smaller, making it hard to read. So it	
	appears to have been mounted on a large board that fitted	
	into a different part of the Lo-V car.	
1961	"Map and Station Guide"	NYTM: Y
	Dating: map "© 1961."	XX.2011.8
	<b>Design:</b> George Salomon (1958), updated anonymously in-house by NYCTA.	
	Size: 28 x 23 in, on thick board, with frayed margins and scuff	
	marks, evidently not used in a subway car	
	Note: has 1964 World's Fair sticker.	
series salom	on / sub-series D'Adamo (1967-1969)	
1067/04	"Panid Transit Guido"	NVTM · V
1967/Q4	"Rapid Transit Guide"  Dating: map "© 1967."	NYTM:Y 2004.19.79
1967/Q4	"Rapid Transit Guide"  Dating: map "© 1967."  Design: Based approximately on the design of George Salomon	
1967/Q4	<b>Dating:</b> map "© 1967." <b>Design:</b> Based approximately on the design of George Salomon (1958), this map uses color-coding by route. This design feature is	2004.19.79
1967/Q4	Dating: map "© 1967."  Design: Based approximately on the design of George Salomon (1958), this map uses color-coding by route. This design feature is based on the successive work of Raleigh D'Adamo, Dr Stanley	2004.19.79
1967/Q4	Dating: map "© 1967."  Design: Based approximately on the design of George Salomon (1958), this map uses color-coding by route. This design feature is based on the successive work of Raleigh D'Adamo, Dr Stanley Goldstein (Hofstra University), Jerome Adler (NYCTA), and Dante	2004.19.79
1967/Q4	Dating: map "© 1967." Design: Based approximately on the design of George Salomon (1958), this map uses color-coding by route. This design feature is based on the successive work of Raleigh D'Adamo, Dr Stanley Goldstein (Hofstra University), Jerome Adler (NYCTA), and Dante Calise (Diamond Packaging): there was no overall designer.	2004.19.79
1967/Q4	Dating: map "© 1967." Design: Based approximately on the design of George Salomon (1958), this map uses color-coding by route. This design feature is based on the successive work of Raleigh D'Adamo, Dr Stanley Goldstein (Hofstra University), Jerome Adler (NYCTA), and Dante Calise (Diamond Packaging): there was no overall designer.  Size: 27¾ x 23 in.  "Rapid Transit Guide"	2004.19.79
	Dating: map "© 1967." Design: Based approximately on the design of George Salomon (1958), this map uses color-coding by route. This design feature is based on the successive work of Raleigh D'Adamo, Dr Stanley Goldstein (Hofstra University), Jerome Adler (NYCTA), and Dante Calise (Diamond Packaging): there was no overall designer. Size: 27¾ x 23 in.  "Rapid Transit Guide" Dating: map "© 1968."	2004.19.79 PL:Y (ex eBay) NYTM:Y 2004.19.84
	Dating: map "© 1967."  Design: Based approximately on the design of George Salomon (1958), this map uses color-coding by route. This design feature is based on the successive work of Raleigh D'Adamo, Dr Stanley Goldstein (Hofstra University), Jerome Adler (NYCTA), and Dante Calise (Diamond Packaging): there was no overall designer.  Size: 27¾ x 23 in.  "Rapid Transit Guide"  Dating: map "© 1968."  Design: Based approximately on the design of George Salomon	2004.19.79 PL:Y (ex eBay) NYTM:Y 2004.19.84 2004.19.85
	Dating: map "© 1967."  Design: Based approximately on the design of George Salomon (1958), this map uses color-coding by route. This design feature is based on the successive work of Raleigh D'Adamo, Dr Stanley Goldstein (Hofstra University), Jerome Adler (NYCTA), and Dante Calise (Diamond Packaging): there was no overall designer.  Size: 27¾ x 23 in.  "Rapid Transit Guide"  Dating: map "© 1968."  Design: Based approximately on the design of George Salomon (1958), this map uses color-coding by route. This design feature is	2004.19.79 PL:Y (ex eBay) NYTM:Y 2004.19.84
	Dating: map "© 1967."  Design: Based approximately on the design of George Salomon (1958), this map uses color-coding by route. This design feature is based on the successive work of Raleigh D'Adamo, Dr Stanley Goldstein (Hofstra University), Jerome Adler (NYCTA), and Dante Calise (Diamond Packaging): there was no overall designer.  Size: 27¾ x 23 in.  "Rapid Transit Guide"  Dating: map "© 1968."  Design: Based approximately on the design of George Salomon (1958), this map uses color-coding by route. This design feature is based on the successive work of Raleigh D'Adamo, Dr Stanley	2004.19.79 PL:Y (ex eBay) NYTM:Y 2004.19.84 2004.19.85
	Dating: map "© 1967."  Design: Based approximately on the design of George Salomon (1958), this map uses color-coding by route. This design feature is based on the successive work of Raleigh D'Adamo, Dr Stanley Goldstein (Hofstra University), Jerome Adler (NYCTA), and Dante Calise (Diamond Packaging): there was no overall designer.  Size: 27¾ x 23 in.  "Rapid Transit Guide"  Dating: map "© 1968."  Design: Based approximately on the design of George Salomon (1958), this map uses color-coding by route. This design feature is	2004.19.79 PL:Y (ex eBay) NYTM:Y 2004.19.84 2004.19.85
	Dating: map "© 1967."  Design: Based approximately on the design of George Salomon (1958), this map uses color-coding by route. This design feature is based on the successive work of Raleigh D'Adamo, Dr Stanley Goldstein (Hofstra University), Jerome Adler (NYCTA), and Dante Calise (Diamond Packaging): there was no overall designer.  Size: 27¾ x 23 in.  "Rapid Transit Guide"  Dating: map "© 1968."  Design: Based approximately on the design of George Salomon (1958), this map uses color-coding by route. This design feature is based on the successive work of Raleigh D'Adamo, Dr Stanley Goldstein (Hofstra University), Jerome Adler (NYCTA), and Dante Calise (Diamond Packaging): there was no overall designer.  Size: 27¾ x 23 in.	2004.19.79 PL:Y (ex eBay) NYTM:Y 2004.19.84 2004.19.85
	Dating: map "© 1967." Design: Based approximately on the design of George Salomon (1958), this map uses color-coding by route. This design feature is based on the successive work of Raleigh D'Adamo, Dr Stanley Goldstein (Hofstra University), Jerome Adler (NYCTA), and Dante Calise (Diamond Packaging): there was no overall designer. Size: 27¾ x 23 in.  "Rapid Transit Guide" Dating: map "© 1968." Design: Based approximately on the design of George Salomon (1958), this map uses color-coding by route. This design feature is based on the successive work of Raleigh D'Adamo, Dr Stanley Goldstein (Hofstra University), Jerome Adler (NYCTA), and Dante Calise (Diamond Packaging): there was no overall designer. Size: 27¾ x 23 in.  Note: incorporates a redesign of the transfer stations as specified by	2004.19.79 PL:Y (ex eBay) NYTM:Y 2004.19.84 2004.19.85
	Dating: map "© 1967."  Design: Based approximately on the design of George Salomon (1958), this map uses color-coding by route. This design feature is based on the successive work of Raleigh D'Adamo, Dr Stanley Goldstein (Hofstra University), Jerome Adler (NYCTA), and Dante Calise (Diamond Packaging): there was no overall designer.  Size: 27¾ x 23 in.  "Rapid Transit Guide"  Dating: map "© 1968."  Design: Based approximately on the design of George Salomon (1958), this map uses color-coding by route. This design feature is based on the successive work of Raleigh D'Adamo, Dr Stanley Goldstein (Hofstra University), Jerome Adler (NYCTA), and Dante Calise (Diamond Packaging): there was no overall designer.  Size: 27¾ x 23 in.  Note: incorporates a redesign of the transfer stations as specified by Raleigh D'Adamo.	2004.19.79 PL:Y (ex eBay) NYTM:Y 2004.19.84 2004.19.85
	Dating: map "© 1967."  Design: Based approximately on the design of George Salomon (1958), this map uses color-coding by route. This design feature is based on the successive work of Raleigh D'Adamo, Dr Stanley Goldstein (Hofstra University), Jerome Adler (NYCTA), and Dante Calise (Diamond Packaging): there was no overall designer.  Size: 27¾ x 23 in.  "Rapid Transit Guide"  Dating: map "© 1968."  Design: Based approximately on the design of George Salomon (1958), this map uses color-coding by route. This design feature is based on the successive work of Raleigh D'Adamo, Dr Stanley Goldstein (Hofstra University), Jerome Adler (NYCTA), and Dante Calise (Diamond Packaging): there was no overall designer.  Size: 27¾ x 23 in.  Note: incorporates a redesign of the transfer stations as specified by Raleigh D'Adamo.  Note: The TM catalog entries incorrectly says "This is the first map"	2004.19.79 PL:Y (ex eBay) NYTM:Y 2004.19.84 2004.19.85
	Dating: map "© 1967."  Design: Based approximately on the design of George Salomon (1958), this map uses color-coding by route. This design feature is based on the successive work of Raleigh D'Adamo, Dr Stanley Goldstein (Hofstra University), Jerome Adler (NYCTA), and Dante Calise (Diamond Packaging): there was no overall designer.  Size: 27¾ x 23 in.  "Rapid Transit Guide"  Dating: map "© 1968."  Design: Based approximately on the design of George Salomon (1958), this map uses color-coding by route. This design feature is based on the successive work of Raleigh D'Adamo, Dr Stanley Goldstein (Hofstra University), Jerome Adler (NYCTA), and Dante Calise (Diamond Packaging): there was no overall designer.  Size: 27¾ x 23 in.  Note: incorporates a redesign of the transfer stations as specified by Raleigh D'Adamo.	2004.19.79 PL:Y (ex eBay) NYTM:Y 2004.19.84 2004.19.85
	Dating: map "© 1967." Design: Based approximately on the design of George Salomon (1958), this map uses color-coding by route. This design feature is based on the successive work of Raleigh D'Adamo, Dr Stanley Goldstein (Hofstra University), Jerome Adler (NYCTA), and Dante Calise (Diamond Packaging): there was no overall designer. Size: 27¾ x 23 in.  "Rapid Transit Guide" Dating: map "© 1968." Design: Based approximately on the design of George Salomon (1958), this map uses color-coding by route. This design feature is based on the successive work of Raleigh D'Adamo, Dr Stanley Goldstein (Hofstra University), Jerome Adler (NYCTA), and Dante Calise (Diamond Packaging): there was no overall designer. Size: 27¾ x 23 in. Note: incorporates a redesign of the transfer stations as specified by Raleigh D'Adamo. Note: The TM catalog entries incorrectly says "This is the first map to incorporate colored circle route indicators," but that would be the 1967 map, while this has copyright 1968.  "Rapid Transit Guide"	2004.19.79 PL:Y (ex eBay)  NYTM:Y 2004.19.84 2004.19.85 PL:Y (ex eBay)
1968	Dating: map "© 1967." Design: Based approximately on the design of George Salomon (1958), this map uses color-coding by route. This design feature is based on the successive work of Raleigh D'Adamo, Dr Stanley Goldstein (Hofstra University), Jerome Adler (NYCTA), and Dante Calise (Diamond Packaging): there was no overall designer. Size: 27¾ x 23 in.  "Rapid Transit Guide" Dating: map "© 1968." Design: Based approximately on the design of George Salomon (1958), this map uses color-coding by route. This design feature is based on the successive work of Raleigh D'Adamo, Dr Stanley Goldstein (Hofstra University), Jerome Adler (NYCTA), and Dante Calise (Diamond Packaging): there was no overall designer. Size: 27¾ x 23 in.  Note: incorporates a redesign of the transfer stations as specified by Raleigh D'Adamo. Note: The TM catalog entries incorrectly says "This is the first map to incorporate colored circle route indicators," but that would be the 1967 map, while this has copyright 1968.  "Rapid Transit Guide" Dating: map "© 1968   1969 Revision."	2004.19.79 PL:Y (ex eBay)  NYTM:Y 2004.19.84 2004.19.85 PL:Y (ex eBay)
1968	Dating: map "© 1967." Design: Based approximately on the design of George Salomon (1958), this map uses color-coding by route. This design feature is based on the successive work of Raleigh D'Adamo, Dr Stanley Goldstein (Hofstra University), Jerome Adler (NYCTA), and Dante Calise (Diamond Packaging): there was no overall designer. Size: 27¾ x 23 in.  "Rapid Transit Guide" Dating: map "© 1968." Design: Based approximately on the design of George Salomon (1958), this map uses color-coding by route. This design feature is based on the successive work of Raleigh D'Adamo, Dr Stanley Goldstein (Hofstra University), Jerome Adler (NYCTA), and Dante Calise (Diamond Packaging): there was no overall designer. Size: 27¾ x 23 in.  Note: incorporates a redesign of the transfer stations as specified by Raleigh D'Adamo. Note: The TM catalog entries incorrectly says "This is the first map to incorporate colored circle route indicators," but that would be the 1967 map, while this has copyright 1968.  "Rapid Transit Guide" Dating: map "© 1968   1969 Revision." Design: Based approximately on the design of George Salomon	2004.19.79 PL:Y (ex eBay)  NYTM:Y 2004.19.84 2004.19.85 PL:Y (ex eBay)
1968	Dating: map "© 1967."  Design: Based approximately on the design of George Salomon (1958), this map uses color-coding by route. This design feature is based on the successive work of Raleigh D'Adamo, Dr Stanley Goldstein (Hofstra University), Jerome Adler (NYCTA), and Dante Calise (Diamond Packaging): there was no overall designer.  Size: 27¾ x 23 in.  "Rapid Transit Guide"  Dating: map "© 1968."  Design: Based approximately on the design of George Salomon (1958), this map uses color-coding by route. This design feature is based on the successive work of Raleigh D'Adamo, Dr Stanley Goldstein (Hofstra University), Jerome Adler (NYCTA), and Dante Calise (Diamond Packaging): there was no overall designer.  Size: 27¾ x 23 in.  Note: incorporates a redesign of the transfer stations as specified by Raleigh D'Adamo.  Note: The TM catalog entries incorrectly says "This is the first map to incorporate colored circle route indicators," but that would be the 1967 map, while this has copyright 1968.  "Rapid Transit Guide"  Dating: map "© 1968   1969 Revision."  Design: Based approximately on the design of George Salomon (1958), this map uses color-coding by route. This design feature is	2004.19.79 PL:Y (ex eBay)  NYTM:Y 2004.19.84 2004.19.85 PL:Y (ex eBay)
1968	Dating: map "© 1967." Design: Based approximately on the design of George Salomon (1958), this map uses color-coding by route. This design feature is based on the successive work of Raleigh D'Adamo, Dr Stanley Goldstein (Hofstra University), Jerome Adler (NYCTA), and Dante Calise (Diamond Packaging): there was no overall designer. Size: 27¾ x 23 in.  "Rapid Transit Guide" Dating: map "© 1968." Design: Based approximately on the design of George Salomon (1958), this map uses color-coding by route. This design feature is based on the successive work of Raleigh D'Adamo, Dr Stanley Goldstein (Hofstra University), Jerome Adler (NYCTA), and Dante Calise (Diamond Packaging): there was no overall designer. Size: 27¾ x 23 in.  Note: incorporates a redesign of the transfer stations as specified by Raleigh D'Adamo. Note: The TM catalog entries incorrectly says "This is the first map to incorporate colored circle route indicators," but that would be the 1967 map, while this has copyright 1968.  "Rapid Transit Guide" Dating: map "© 1968   1969 Revision." Design: Based approximately on the design of George Salomon	2004.19.79 PL:Y (ex eBay)  NYTM:Y 2004.19.84 2004.19.85 PL:Y (ex eBay)
1968	Dating: map "© 1967."  Design: Based approximately on the design of George Salomon (1958), this map uses color-coding by route. This design feature is based on the successive work of Raleigh D'Adamo, Dr Stanley Goldstein (Hofstra University), Jerome Adler (NYCTA), and Dante Calise (Diamond Packaging): there was no overall designer.  Size: 27¾ x 23 in.  "Rapid Transit Guide"  Dating: map "© 1968."  Design: Based approximately on the design of George Salomon (1958), this map uses color-coding by route. This design feature is based on the successive work of Raleigh D'Adamo, Dr Stanley Goldstein (Hofstra University), Jerome Adler (NYCTA), and Dante Calise (Diamond Packaging): there was no overall designer.  Size: 27¾ x 23 in.  Note: incorporates a redesign of the transfer stations as specified by Raleigh D'Adamo.  Note: The TM catalog entries incorrectly says "This is the first map to incorporate colored circle route indicators," but that would be the 1967 map, while this has copyright 1968.  "Rapid Transit Guide"  Dating: map "© 1968   1969 Revision."  Design: Based approximately on the design of George Salomon (1958), this map uses color-coding by route. This design feature is based on the successive work of Raleigh D'Adamo, Dr Stanley Goldstein (Hofstra University), Jerome Adler (NYCTA), and Dante Calise (Diamond Packaging): there was no overall designer.	2004.19.79 PL:Y (ex eBay)  NYTM:Y 2004.19.84 2004.19.85 PL:Y (ex eBay)
1968	Dating: map "© 1967."  Design: Based approximately on the design of George Salomon (1958), this map uses color-coding by route. This design feature is based on the successive work of Raleigh D'Adamo, Dr Stanley Goldstein (Hofstra University), Jerome Adler (NYCTA), and Dante Calise (Diamond Packaging): there was no overall designer.  Size: 27¾ x 23 in.  "Rapid Transit Guide"  Dating: map "© 1968."  Design: Based approximately on the design of George Salomon (1958), this map uses color-coding by route. This design feature is based on the successive work of Raleigh D'Adamo, Dr Stanley Goldstein (Hofstra University), Jerome Adler (NYCTA), and Dante Calise (Diamond Packaging): there was no overall designer.  Size: 27¾ x 23 in.  Note: incorporates a redesign of the transfer stations as specified by Raleigh D'Adamo.  Note: The TM catalog entries incorrectly says "This is the first map to incorporate colored circle route indicators," but that would be the 1967 map, while this has copyright 1968.  "Rapid Transit Guide"  Dating: map "© 1968   1969 Revision."  Design: Based approximately on the design of George Salomon (1958), this map uses color-coding by route. This design feature is based on the successive work of Raleigh D'Adamo, Dr Stanley Goldstein (Hofstra University), Jerome Adler (NYCTA), and Dante Calise (Diamond Packaging): there was no overall designer.  Size: 27¾ x 23 in.	2004.19.79 PL:Y (ex eBay)  NYTM:Y 2004.19.84 2004.19.85 PL:Y (ex eBay)
1968  1969  Series: Vignelli	Dating: map "© 1967."  Design: Based approximately on the design of George Salomon (1958), this map uses color-coding by route. This design feature is based on the successive work of Raleigh D'Adamo, Dr Stanley Goldstein (Hofstra University), Jerome Adler (NYCTA), and Dante Calise (Diamond Packaging): there was no overall designer.  Size: 27¾ x 23 in.  "Rapid Transit Guide"  Dating: map "© 1968."  Design: Based approximately on the design of George Salomon (1958), this map uses color-coding by route. This design feature is based on the successive work of Raleigh D'Adamo, Dr Stanley Goldstein (Hofstra University), Jerome Adler (NYCTA), and Dante Calise (Diamond Packaging): there was no overall designer.  Size: 27¾ x 23 in.  Note: incorporates a redesign of the transfer stations as specified by Raleigh D'Adamo.  Note: The TM catalog entries incorrectly says "This is the first map to incorporate colored circle route indicators," but that would be the 1967 map, while this has copyright 1968.  "Rapid Transit Guide"  Dating: map "© 1968   1969 Revision."  Design: Based approximately on the design of George Salomon (1958), this map uses color-coding by route. This design feature is based on the successive work of Raleigh D'Adamo, Dr Stanley Goldstein (Hofstra University), Jerome Adler (NYCTA), and Dante Calise (Diamond Packaging): there was no overall designer.  Size: 27¾ x 23 in.	2004.19.79 PL:Y (ex eBay)  NYTM:Y 2004.19.84 2004.19.85 PL:Y (ex eBay)
1968	Dating: map "© 1967." Design: Based approximately on the design of George Salomon (1958), this map uses color-coding by route. This design feature is based on the successive work of Raleigh D'Adamo, Dr Stanley Goldstein (Hofstra University), Jerome Adler (NYCTA), and Dante Calise (Diamond Packaging): there was no overall designer.  Size: 27¾ x 23 in.  "Rapid Transit Guide" Dating: map "© 1968." Design: Based approximately on the design of George Salomon (1958), this map uses color-coding by route. This design feature is based on the successive work of Raleigh D'Adamo, Dr Stanley Goldstein (Hofstra University), Jerome Adler (NYCTA), and Dante Calise (Diamond Packaging): there was no overall designer.  Size: 27¾ x 23 in.  Note: incorporates a redesign of the transfer stations as specified by Raleigh D'Adamo.  Note: The TM catalog entries incorrectly says "This is the first map to incorporate colored circle route indicators," but that would be the 1967 map, while this has copyright 1968.  "Rapid Transit Guide" Dating: map "© 1968   1969 Revision." Design: Based approximately on the design of George Salomon (1958), this map uses color-coding by route. This design feature is based on the successive work of Raleigh D'Adamo, Dr Stanley Goldstein (Hofstra University), Jerome Adler (NYCTA), and Dante Calise (Diamond Packaging): there was no overall designer.  Size: 27¾ x 23 in.	2004.19.79 PL:Y (ex eBay)  NYTM:Y 2004.19.84 2004.19.85 PL:Y (ex eBay)  NYTM:N PL:Y (ex eBay)
1968  1969  Series: Vignelli	Dating: map "© 1967."  Design: Based approximately on the design of George Salomon (1958), this map uses color-coding by route. This design feature is based on the successive work of Raleigh D'Adamo, Dr Stanley Goldstein (Hofstra University), Jerome Adler (NYCTA), and Dante Calise (Diamond Packaging): there was no overall designer.  Size: 27¾ x 23 in.  "Rapid Transit Guide"  Dating: map "© 1968."  Design: Based approximately on the design of George Salomon (1958), this map uses color-coding by route. This design feature is based on the successive work of Raleigh D'Adamo, Dr Stanley Goldstein (Hofstra University), Jerome Adler (NYCTA), and Dante Calise (Diamond Packaging): there was no overall designer.  Size: 27¾ x 23 in.  Note: incorporates a redesign of the transfer stations as specified by Raleigh D'Adamo.  Note: The TM catalog entries incorrectly says "This is the first map to incorporate colored circle route indicators," but that would be the 1967 map, while this has copyright 1968.  "Rapid Transit Guide"  Dating: map "© 1968   1969 Revision."  Design: Based approximately on the design of George Salomon (1958), this map uses color-coding by route. This design feature is based on the successive work of Raleigh D'Adamo, Dr Stanley Goldstein (Hofstra University), Jerome Adler (NYCTA), and Dante Calise (Diamond Packaging): there was no overall designer.  Size: 27¾ x 23 in.	2004.19.79 PL:Y (ex eBay)  NYTM:Y 2004.19.84 2004.19.85 PL:Y (ex eBay)

	Map design: Unimark International: design direction by Massimo	
	Vignelli, execution by Joan Charysyn.	
	<b>Size:</b> 23 x 28 in. (TM).	
1973	"The Metropolitan Transportation Authority Revised Map of	NYTM:N
	Rapid Transit Facilities of New York City Transit Authority"	PL:Y (ex eBay)
	<b>Dating:</b> map "© 1972 (2)."	
	Map design: Unimark International: design direction by Massimo	
	Vignelli, execution by Joan Charysyn.	
1071	<b>Size:</b> 23 x 28 in.	
1974	"The Metropolitan Transportation Authority Revised Map of	NYTM:N
	Rapid Transit Facilities of New York City Transit Authority"	PL:Y (ex eBay)
	<b>Dating:</b> map "© 1974."	
	Map design: Unimark International: design direction by Massimo	
	Vignelli, execution by Joan Charysyn.	
	<b>Size:</b> 23 x 28 in.	
1976	"The Metropolitan Transportation Authority Revised Map of	NYTM:Y
	Rapid Transit Facilities of New York City Transit Authority"	2004.19.93
	<b>Dating:</b> map "© 1976."	PL:Y (ex eBay)
	Map design: Unimark International: design direction by Massimo	
	Vignelli, execution by Joan Charysyn, updated anonymously in-	
	house by NYCTA.	
	<b>Size:</b> 23 x 28 in.	
Series: Taura	anac (1972-1997)	
1979	(untitled)	2004.19.104
פופו	(untitled)  Dating: map "© 1979."	2004.19.104
		2004.19.105
	<b>Design:</b> MTA Subway Map Committee, chaired by John Tauranac,	2004.19.106
	graphic design by Michael Hertz Associates.	
	<b>Size:</b> 23 1/8 x 28 in.	PL:N
1985/Q2	(untitled)	NYTM:N
	Dating: map "© 1979   Revised Summer 1985"	
	Design: MTA Subway Map Committee, chaired by John Tauranac,	
	graphic design by Michael Hertz Associates.	
	<b>Size:</b> 23 x 28 in.	
	<b>Printing:</b> run "5678."	PL:Y
1987	"New York City Subway Map"	NYTM:Y
	<b>Dating:</b> map "© 1987"	2004.19.351
	Design: MTA Subway Map Committee, chaired by John Tauranac,	2004.19.352
	graphic design by Michael Hertz Associates.	2004.19.353
	<b>Size:</b> 23 x 28 in.	XX.2014.6.21
	<b>Printing:</b> edition code "22-30-1065."	
	<b>Printing:</b> run "12345678."	PL:Y (ex eBay)
4000		
1988	"New York City Subway Map"	NYTM:N
	Dating: map "© 1988"	
	<b>Design:</b> MTA Subway Map Committee, chaired by John Tauranac,	
	graphic design by Michael Hertz Associates.	
	<b>Size:</b> 23 x 28 in.	
	Printing: edition code "22-30-1075."	
	<b>Printing:</b> run "12345678."	PL:Y (ex eBay)
1992	"New York City Subway Map"?	NYTM:Y
	<b>Dating:</b> TM 1992.	2004.19.411
	Design: MTA Subway Map Committee, chaired by John Tauranac,	2004.19.412
	graphic design by Michael Hertz Associates.	2004.19.413
	<b>Size:</b> 23 x 28 in. (TM).	XX.2014.6.22
	` '	PL:N
1994	"New York City Subway Map"?	NYTM:Y
	<b>Dating:</b> TM 1994.	2004.19.433
	Design: MTA Subway Map Committee, chaired by John Tauranac,	PL:N
	graphic design by Michael Hertz Associates.	
	<b>Size:</b> 23 x 28 in. (TM).	
1995	(Untitled)	†
1000	<b>Dating:</b> map "© 1995", describes engineering works commencing	
	April 30, 1995.	
	<b>Design:</b> MTA Subway Map Committee, chaired by John Tauranac,	
	graphic design by Michael Hertz Associates. <b>Note:</b> In summer 1995 there were two distinct map versions	
	I NOTE: IN SUMMER 1995 THERE WERE TWO DISTINCT MAD VERSIONS	i .
	(Manhattan Bridge being open or closed). To enable both maps to	

	be displayed in the car, one version (bridge open) was printed in the normal size to be displayed in the map holder; the other (bridge closed) was printed on small card stock to be displayed in the advertisement holder.	
	a Subtitle: "Manhattan Bridge Closed   Weekday Midday & Weekend Service" Printed on one side only of card stock.  Size: sheet 21 x 22 in., map 17¾ x 21 7/16 in. (TM says size 17¾ x 21½ in but that is the size of the map itself, not the sheet.)	NYTM:Y 2004.19.458 2004.19.459 (was 2004.19.442) PL:N
	<ul> <li>Printing: no edition code; run "54321."</li> <li>69 stations accept Metrocards.</li> <li>N trains not running to Stillwell. ("N trains will resume to/from Stillwell Avenue-Coney Island in mid 1995"</li> <li>No mention of Grand Street shuttle.</li> <li>Metrocard stations are not highlighted in yellow.</li> <li>Note: The smaller format led to changes in the layout of the map: e.g. Top right corner has table of service information plus the 'How to use this map', which is different from pocket map</li> </ul>	
	and normal car map.  Subtitle: "Manhattan Bridge Open: Rush Hour, Weekday Evening and Late Night Service."  Size: 22 7/8 x 28 in.  (TM says size 22½ x 26¾ in but that is the size of the map itself, not the sheet.)  Printing: edition code "22-30-1126," run "54321."	NYTM:Y 2004.19.472 2004.19.473 (was 2004.19.443) PL:N
1997/03	No title Dating: map "March 1997." Design: MTA Subway Map Committee, chaired by John Tauranac, graphic design by Michael Hertz Associates. Size: 23 x 28 in.	NYTM:Y 2004.19.494 2004.19.495 PL:N
0 1 1 1	<b>Printing:</b> edition code "22-30-1129", run "54321."	
Series: Hertz (1		2777774 - 37
1998	"MTA New York City Subway Map"  Dating: map "© 1998."  Design: design direction by Chuck Gordanier; execution by Michael Hertz Associates; this edition "Design: Michael Hertz Associates."  Size: 23 x 32 in. (TM).  Note: it appears the height of the map increased by four inches.  This is not understood, as the map frames presumably remained the same size.	NYTM:Y 2004.19.503 2004.19.504
1999/09	"MTA New York City Subway Map"  Dating: map "© 1998." Design: design direction by Chuck Gordanier; execution by Michael Hertz Associates; this edition "Design: Michael Hertz Associates."  Printing: edition code "22-30-1139."  Size: 23 x 28 in.	NYTM:Y 2004.19.510
2000/06	"MTA New York City Subway Map"  Dating: map "© 2000 June 2000."  Design: design direction by Chuck Gordanier; execution by Michael Hertz Associates; this edition "Design: Michael Hertz Associates."  Printing: edition code "22-30-1140."  Size: 23 x 28 in.	NYTM:Y 2004.19.550 2004.19.551
2001/07	"MTA New York City Subway Map"  Dating: map "© 2001 July 2001."  Design: design direction by Chuck Gordanier; execution by Michael Hertz Associates; this edition "Design: Michael Hertz Associates."  Printing: edition code "22-30-1142."  Size: 23 x 28 in.	NYTM:Y 2004.47.23.1 2004.47.23.2
2001/12	"MTA New York City Subway"  Dating: map "© 2001 December 2001."  Design: design direction by Chuck Gordanier; execution by Michael Hertz Associates; this edition "Design: Michael Hertz Associates."  Printing: edition code "22-30-1143."	NYTM: Y 2004.47.10

2002/09	"MTA New York City Subway"	NYTM:Y
	Dating: map "September 2002."	2004.47.9
	<b>Design:</b> design direction by Chuck Gordanier; execution by Michael	
	Hertz Associates; this edition "Design: Michael Hertz Associates."	
	Printing: edition code "22-30-1144."	
	<b>Size:</b> 23 x 28 in.	
2004/02	"MTA New York City Subway"	NYTM:Y
	Dating: map "February 2004."	2004.47.12
	<b>Design:</b> design direction by Chuck Gordanier; execution by Michael	
	Hertz Associates; this edition "Design: Michael Hertz Associates."	
	Printing: edition code "22-30-1148."	
	<b>Size:</b> 23 x 28 in.	
	lanier (2010-)	
2010/06	"MTA New York City Subway Map"	NYTM:N
	<b>Dating:</b> map "June 2010   © 2010."	PL:Y (ex CG)
	Design: Chuck Gordanier.	
	<b>Size:</b> 23 x 28 in.	
	Printing: edition code "22-30-1159."	
	<b>Note</b> : map redrawn and recolored (vibrant dark green + light green);	
	new design is used in all three formats (regular, multilingual, and	
	disabilities); Manhattan made wider; bright new cover.	
2011/03	"MTA New York City Subway Map"	NYTM:N
	<b>Dating:</b> map "March 2011   © 2011."	PL:Y (ex CG)
	Design: Chuck Gordanier.	
	<b>Size:</b> 23 x 28 in.	
	Printing: edition code "22-30-1164."	
2016/11	"MTA New York City Subway Map"	NYTM:Y (via PL,ex CG)
	<b>Dating:</b> map "© 2011."	PL:Y (ex CG)
	Design: Chuck Gordanier.	
	<b>Size:</b> 23 x 28 in.	

## 4. Station subway maps

There are fundamental problems in determining which maps were deployed in stations, which stations had maps, and the whereabouts of the map holders in the stations. So far, I have found:

- No institutional records describing the display of subway maps in stations before 1941.
- No photographs of subway maps displayed in stations before 1967.
- On a tour of the City Hall IRT station, which has been mothballed since December 31, 1945, and is now
  restored and maintained by the Transit Museum, I could see no places for maps to be displayed; nor did
  the tour guide know of any, nor do contemporary photographs of City Hall station's ticket booth and
  entrance lobby show any.

The only evidence that station maps existed before the 1940s comes from secondary sources:

- October 11, 1907: Letter to the New York Times from Otto Kaufman, complaining that there are no maps display in the IRT stations.
- December 12, 1908: Letter to the New York Times from Henry D. Plimsoll, likewise complaining that there are no maps display in the IRT stations.
- August 26, 1918: Letter to the New York Times from W.J. Kirkcaldie, a visitor from Mexico, who wrote: "It is true that maps are fixed in the subway stations, but travelers are likely to overlook these," and he suggests installing maps in the subway cars.
- An anecdote of circa 1918, which I can no longer locate, of an out-of-town schoolteacher who brought
  her students to New York City, and subsequently wrote to the IRT to request a copy of the map
  displayed in the stations.

On this evidential basis, we can look for early subway maps that would have been of sufficient size to function as station maps. We find three series of IRT maps that fit this description (of different sizes: one about 89 inches long, another about 72 inches, and a third about 42 inches), but no BMT or IND maps. After unification in 1940, we have a clearer sequence of station maps, starting with the Hagstrom 1947 map.

Before 1904 and 1918, several maps of the IRT subway network are known, but all of them are pre-existing detailed black-and-white street maps, onto which the subway and elevated lines have been printed into color. We cannot be sure, but these do not appear to have been commissioned by the IRT or used in IRT stations. These maps have been noted in three sizes:

- 89 in. map: no images available. Scale 5½ in to 1 mile.
- 72 in. map: a thumbnail image of one map, clearly a detailed street map at a scale of 3½ in to 1 mile.
- 42 in. map: I have full scans of two of them schematised like the pocket maps. No scale.

The IRT's series of semi-schematized maps begins in 1918, apparently under the initiative of Ivy Ledbetter Lee. These were produced on 42-inche sheets for use on station walls and, from 1925 the same design was used in pocket maps. These maps were made by Ohman until the mid-1930s; after August Ohman died in 1934, it seems George Nostrand took over the design. (The pocket maps follow the same sequence of publisher.) I have listed below the details of all known potential station maps, but I have grayed out those that I do not believe were actual station maps.

Approx. Size							Year					
	1906	1909	1911	1917	1918	1919	Pre- 1921?	1924	Mid 1930s	1933?	1935?	1938
89"		Rand McNally NYPL	Rand McNally NYPL									
72"				Ohman NYPL			Ohman TM	Ohman NYPL	Ohman TM		Ohman UCL	Ohman/ Nostrand PUL
42"	Ohman NYPL				No name NYPL	No name PL				Nostrand UCL		

Further relevant material can be found in the Ivy Lee collection [ref.12].

O . ' IDT //O	VO 1000)	
Series: IRT (19		
1906	"Map of Manhattan and part of the Bronx showing the	NYPL:Y
	Interborough Rapid Transit System"	Map Div. 14-1301
	Dating: "Copyright 1906, August R. Ohman, map publisher,	
	draughtsman & engraver, 97-101 Warren St., New York."	
	Size 48 x 13 in.	
	Detailed street map.	
1907	"Interborough rapid transit railway and New York City	NYPL:Y
	railway lines in greater New York."	Map Div. 14-1304
	Dating: "Copyright, 1907, by August R. Ohman & Co."	
	Design: "by August R. Ohman & Co., 97-101 Warren St., New	
	York." With radial distance from City Hall.	
	<b>Size:</b> 58 x 17 in. (NYPL).	
4000	Detailed street map	
1909	"Routes of the Interborough Rapid Transit Company"	NYPL:Y
	Dating: "Copyright, 1909, by Rand McNally & Co."	Map Div. 14-1307
	Size: 89 x 281/4 in. (NYPL & Haskell). Scale 51/2 in. to 1 mile.	Haskell:Y
4044	Detailed street map.	
1911	"Routes of the Interborough Rapid Transit Company"	NYPL:Y
	Dating: "Copyright, 1911, by Rand McNally & Co."	Map Div. 15-483
	Size: 89 x 28¼ in. (NYPL & Haskell). Scale 5½ in. to 1 mile.	Haskell:N
4047	Detailed street map.	
1917	"Routes of the Interborough Rapid Transit Company"	NYPL:Y
	Dating: "Copyright 1917 by the A.R. Ohman Map Co. 258	Map Div. 15-496
	Broadway N.Y."	Haskell:Y
	Size 72 x 33½ in. Scale 3½ in. to 1 mile.	NYSLUCL
	Design: uncertain, possibly H.B. Petersen, as Haskell writes	OCE
	"Engraved and printed by the Ohman Map Co. H.B. Petersen"	
	and has a separate entry entitled "Petersen's Map" which has an	
	almost identical description.  Detailed street map.	
1918/06	(No title, but legend begins "Interborough Subway Lines	NYPL:Y
1910/00	Manhattan Elevated Lines.")	NYTM:N (photo print)
	<b>Dating:</b> map "June 1918." Map shows as under construction:	2004.19.10
	Pelham Bay Park Line (opened December 20, 1920) and	PL:S (scan ex NYPL)
	Webster Avenue Extension on 3 <sup>rd</sup> Avenue El to Gun Hill station	ZZ S (Seam em milz)
	(opened October 4, 1920)	
	Haskell's catalogue entry: "Interborough Rapid Transit Company.	
	Map showing rapid transit lines in New York. Scale: not given.	
	Size 40 7/8 x 17½."	
	TM Catalog says 29 x 12½ in but that is the photographic print	
	not the original map.	
1919/01	(No title, but legend begins "Interborough Subway Lines	
	Manhattan Elevated Lines.")	
	Dating: The Pelham Bay Park Line is still shown as under	
	construction, but is shaded red as far as Hunter's Point Avenue,	
	although none of the stations are marked in yet. This suggests	
	that the map was produced at about the same as this first	
	segment of the Pelham Bay Park Line opened (January 17,	
	1919).	
	<b>Design:</b> This is essentially the same design as the 1918 map but	
	all the text has been redrawn, apparently in a different hand.	
	<b>Size:</b> 42 x 19 in.	

	(a) Folded paper sheet, included in published folder in "Maps Accompanying the Report on the Traction Situation in New York City   Legislative Document No. 40   1920." This specimen was therefore not intended for use in a station but it is a reasonable assumption that is of the same print run as the maps that were so used.	PL:Y (ex BM)
	The state of the s	
Pre-1921?	"Routes of the Interborough Rapid Transit Co."	NYTM:Y
	Dating: TM catalog says "This map is most likely pre-1921	XX.2014.25.17
	because Roosevelt Island is labelled Blackwell's Island. In addition, the map does not indicate Glenn H. Curtiss Airport (the	
	precursor to LaGuardia) but does have 'North Beach'	
	delineated, which was one of the names of the Gala Amusement	
	Park that occupied the site until 1921."	
	Size: 71 x 36 in.	
1924/05/20	From the thumbnail image in the TM catalog, this is a street map.  "Routes of the Interborough Rapid Transit Co."	NYPL:Y (Haskell)
.02-1/00/20	Library of Congress copyright entry by Ohman Map Co., dated	(Indonest)
	May 20, 1924, for a map entitled "Routes of the Interborough	
	Rapid Transit Co." sized 72 in. by 32 in.	
	Haskell's catalog entry: "Routes of the Interborough Rapid Transit	
	Company Ohman Map Co. 258 Broadway New York. Copyright 1924, by the A.R. Ohman Map Co. Inc. B'way, N.Y	
	Scale 3½ in. = 1 mile. Size 71½ x 32½. Colored. Copies: NYPL."	
Mid-1930s?	"Routes of the Interborough Rapid Transit Co."	NYTM:Y
	Dating: TM catalog says "ca. mid-1930s"	2012.30.1
	Design: Ohman Map Co. Size: 73 x 341/4 in. folded into 28 panels.	
	Mounted on soft linen backing, bound in soft covers.	
1930s	"Routes of the Interborough Rapid Transit Co."	PBL:Y
	Dating: estimated between 1928 and 1938	
	Design: Ohman Map Co.	
40222	Size: 73 x 34¼ in.	IIGI • V
1933?	"Routes of the Interborough Rapid Transit Co."  Dating: UCL says "1933?"	UCL:Y
	Design: "George J. Nostrand"	
	<b>Size:</b> 43 x 20¾ in.	
1935?	"Routes of the Interborough Rapid Transit Co."	UCL:Y
	Dating: UCL says "1935?" Design: "Ohman Map Co."	
	<b>Size:</b> 711/4 x 323/4 in. (UCL).	
1938?	"Routes of the Interborough Rapid Transit Co."	PUL:Y
	Dating: PUL says "1938?"	Comp C, South 7 + 8
	Design: "Author: George J. Nostrand   Publisher Ohman Map	
	Co."	
Series: Hagstro	Size: 71¾ x 32¼ in. (PUL).	
1947	"New York Subway"	NYTM:Y
1371	Design: Hagstrom	XX.2011.33 (ex HW)
	Size 25.25 x 41 in.	PL:Y (ex eBay)
	Format: melamine laminate	RD:Y
Series: Salomo	n (1958-1967)	

	was no overall designer.  Size: 46% x 58% in.	
1967/11	"New York City Rapid Transit Map and Station Guide"  Dating: map "© 1967," effective from November 26, 1967.  Design: Based approximately on the design of George Salomon (1958), this map introduces the use of color-coding by route. This design feature is based on the successive work of Raleigh D'Adamo, Dr Stanley Goldstein (Hofstra University), Jerome Adler (NYCTA), and Dante Calise (Diamond Packaging): there	NYTM:Y (ex GHA) PL:N
Series Sa	<b>Size:</b> 32.5 x 40 in. lomon / sub-series D'Adamo (1967-1969)	
1007	<ul> <li>Dating: map "© 1964."</li> <li>Design: George Salomon (1958), updated anonymously in-house by NYCTA.</li> </ul>	III (CA CBay)
1964	b Framed and mounted on wood behind glass - <i>Size:</i> 44¼ x 36 6/8 in.  "Map and Station Guide"	XX.2011.1 PL:Y (ex eBay)
	by NYCTA.  a Unframed - <i>Size:</i> 33 x 40.5 in. (map 32 3/8 x 39 ¾ in.) Laminated.	XX.2011.32
1963	"Map and Station Guide"  Dating: map "© 1963."  Design: George Salomon (1958), updated anonymously in-house	NYTM:Y
	<ul> <li>Design: George Salomon (1958), updated anonymously in-house by NYCTA.</li> <li>Size: 33¼ x 40 3/8 in. mounted on wood, unlamimnated.</li> <li>Note: NYTM says 44 x 36.5 in. framed</li> </ul>	
1961	"Map and Station Guide" Dating: map "© 1961."	NYTM:Y XX.2011.2
	That the 1958 wall map existed is attested to by contemporary reports, but I do not know of any extant specimens. A newspaper letter of December 1958 states that pocket maps were already available, and car and station maps were planned [ref.29]. Frank Salomon is in possession of a roll of original proof prints of the pocket, car, and station maps passed on by his father, George Salomon.	

1070	(O	T
1972	"System Map"	MoMA: Y
	Dating: map "© 1972."	VA:Y
	Map design: Unimark International: design direction by Massimo	
	Vignelli, execution by Joan Charysyn.	
	<b>Size:</b> 47 x 59 in [ref.15].	
	System Map	
	Now to the Thinking Kry MT 60 BUT THE CONTROL OF TH	
	B DODG STATE OF THE PROPERTY O	
	STREET, STREET	
	The Boox Attacks	
	Monaton	
	Queens	
	Broodyn .	
	North Control of the	
	Photo: Gold_12TH, on SubChat [ref.30]	
1973	"System Map"	No known specimens
	<b>Dating:</b> map "© 1972(2)."	
	Map design: Unimark International: design direction by Massimo	
	Vignelli, execution by Joan Charysyn, updated anonymously in-	
	house by NYCTA.	
1071	<b>Size:</b> 47 x 59 in [ref.15].	37 1
1974	"System Map"  Dating: map "© 1974."	No known specimens
	Map design: Unimark International: design direction by Massimo	
	Vignelli, execution by Joan Charysyn, updated anonymously in-	
	house by NYCTA.	
	<b>Size:</b> 47 x 59 in [ref.15].	
1976	"System Map"	PL:Y (ex eBay)
	<b>Dating:</b> map "© 1976."	_
	Map design: Unimark International: design direction by Massimo	
	Vignelli, execution by Joan Charysyn, updated anonymously in-	
	house by NYCTA.	
	<b>Size:</b> 47 x 59 in [ref.15].	
1977	"System Map"	No known specimens
	Dating: map "© 1977."	
	Map design: Unimark International: design direction by Massimo	
	Vignelli, execution by Joan Charysyn, updated anonymously inhouse by NYCTA.	
	Nouse by NYCTA.  Size: 47 x 59 in [ref.15].	
1978	"System Map"	No known specimens
1370	Dating: map "© 1978."	1.0 MIIOWII DECCIMENTS
	Map design: Unimark International: design direction by Massimo	
	Vignelli, execution by Joan Charysyn, updated anonymously in-	
	house by NYCTA.	
	<b>Size:</b> 47 x 59 in [ref.15].	
Series: Taura	nac (1979-1997)	
1978/01	"New York City Transit Authority subway map"	NYTM:Y
	Prototype subway map displayed at Cityana Gallery, from	XX.2011.7
	February 1, 1978. A print run of about 200 copies was made, for	PL:Y (ex eBay)
	distribution to interested institutions and groups. All subway lines	
	in red.	
	Size 23 x 23 in.	0011 5
	(a) Mounted on board	XX.2011.7

1979/03	Mock-up of trunk-colored map using flexitape. This was probably	NYTM:Y
	for showing to MTA management, but was later publicly exhibited.	XX.2011.10
	Size 26 7/8" X 21 5/8"	AA.2011.10
1983	"Subway Map"	NYTM: Y
1903	Dating: map "© 1979   Revised summer 1983."	XX.2011.9
		XX.2011.9
	Design: MTA Subway Map Committee, chaired by John	
	Tauranac, graphic design by Michael Hertz Associates.  Size: 45½ x 58½ in (TM). Mounted on foamboard.	
1000	"Subway Map"	NTS/ITIM • SZ
1988		NYTM:Y XX.2014.6.50
	Dating: map "© 1988."	XX.2014.0.50
	Design: MTA Subway Map Committee, chaired by John	
	Tauranac, graphic design by Michael Hertz Associates.  Size: 46 x 59 in.	
	<b>Printing:</b> edition code: "22-30-1080."	DI •11 / D )
4000	(a) <i>Printing:</i> run "2345678"	PL:Y (ex eBay)
1993	"Subway Map"	
	Dating: map "© 1993."	
	<b>Design:</b> MTA Subway Map Committee, chaired by John	
	Tauranac, graphic design by Michael Hertz Associates.	
	Size: 46 x 58 in. (eBay).	
	Printing: edition code "22-30-115."	- 1 - 004
	(a) <b>Printing:</b> run "123456789."	eBay:elvis924
Series: Gorda		
1999/05	"Subway Map"	NYTM:N
	<b>Dating:</b> map "© 1999   May 1999."	PL:Y (ex eBay)
	<b>Design:</b> design direction by Chuck Gordanier; graphic design by	
	Michael Hertz Associates; "Designed by Michael Hertz	
	Associates."	
	<b>Size:</b> 46 x 59 in.	
	Printing: edition code "22-30-1230."	
1999/09	"Subway Map"	NYTM:N
	<b>Dating:</b> map "© 1999   September 1999."	PL:Y (ex eBay)
	<b>Design:</b> design direction by Chuck Gordanier; graphic design by	
	Michael Hertz Associates; "Designed by Michael Hertz	
	Associates."	
	<b>Size:</b> 46 x 59 in.	
0004/07	Printing: edition code "22-30-1232."	
2001/07	"Subway Map"	NYTM: N
		DI - II / D )
	Dating: map "© 2001   July 2001."	PL:Y (ex eBay)
	Design: design direction by Chuck Gordanier; graphic design by	PL:Y (ex eBay)
	<b>Design:</b> design direction by Chuck Gordanier; graphic design by Michael Hertz Associates; "Designed by Michael Hertz	PL:Y (ex eBay)
	<b>Design:</b> design direction by Chuck Gordanier; graphic design by Michael Hertz Associates; "Designed by Michael Hertz Associates."	PL:Y (ex eBay)
	<b>Design:</b> design direction by Chuck Gordanier; graphic design by Michael Hertz Associates; "Designed by Michael Hertz Associates." <b>Size:</b> 46 x 59 in.	PL:Y (ex eBay)
2002/04	Design: design direction by Chuck Gordanier; graphic design by Michael Hertz Associates; "Designed by Michael Hertz Associates."  Size: 46 x 59 in.  Printing: edition code "22-30-1234."	
2003/01	Design: design direction by Chuck Gordanier; graphic design by Michael Hertz Associates; "Designed by Michael Hertz Associates."  Size: 46 x 59 in.  Printing: edition code "22-30-1234."  "Subway Map"	NYTM:N
2003/01	Design: design direction by Chuck Gordanier; graphic design by Michael Hertz Associates; "Designed by Michael Hertz Associates."  Size: 46 x 59 in.  Printing: edition code "22-30-1234."  "Subway Map"  Dating: map "© 2003   January 2003."	
2003/01	Design: design direction by Chuck Gordanier; graphic design by Michael Hertz Associates; "Designed by Michael Hertz Associates."  Size: 46 x 59 in.  Printing: edition code "22-30-1234."  "Subway Map"  Dating: map "© 2003   January 2003."  Design: design direction by Chuck Gordanier; graphic design by	NYTM:N
2003/01	Design: design direction by Chuck Gordanier; graphic design by Michael Hertz Associates; "Designed by Michael Hertz Associates."  Size: 46 x 59 in.  Printing: edition code "22-30-1234."  "Subway Map"  Dating: map "© 2003   January 2003."  Design: design direction by Chuck Gordanier; graphic design by Michael Hertz Associates; "Designed by Michael Hertz	NYTM:N
2003/01	Design: design direction by Chuck Gordanier; graphic design by Michael Hertz Associates; "Designed by Michael Hertz Associates."  Size: 46 x 59 in.  Printing: edition code "22-30-1234."  "Subway Map"  Dating: map "© 2003   January 2003."  Design: design direction by Chuck Gordanier; graphic design by Michael Hertz Associates; "Designed by Michael Hertz Associates."	NYTM:N
2003/01	Design: design direction by Chuck Gordanier; graphic design by Michael Hertz Associates; "Designed by Michael Hertz Associates."  Size: 46 x 59 in.  Printing: edition code "22-30-1234."  "Subway Map"  Dating: map "© 2003   January 2003."  Design: design direction by Chuck Gordanier; graphic design by Michael Hertz Associates; "Designed by Michael Hertz Associates."  Size: 46 x 59 in.	NYTM:N
	Design: design direction by Chuck Gordanier; graphic design by Michael Hertz Associates; "Designed by Michael Hertz Associates."  Size: 46 x 59 in.  Printing: edition code "22-30-1234."  "Subway Map"  Dating: map "© 2003   January 2003."  Design: design direction by Chuck Gordanier; graphic design by Michael Hertz Associates; "Designed by Michael Hertz Associates."  Size: 46 x 59 in.  Printing: edition code "22-30-1149."	NYTM:N PL:Y (ex eBay)
	Design: design direction by Chuck Gordanier; graphic design by Michael Hertz Associates; "Designed by Michael Hertz Associates."  Size: 46 x 59 in.  Printing: edition code "22-30-1234."  "Subway Map"  Dating: map "© 2003   January 2003."  Design: design direction by Chuck Gordanier; graphic design by Michael Hertz Associates; "Designed by Michael Hertz Associates."  Size: 46 x 59 in.  Printing: edition code "22-30-1149."  "Subway Map"	NYTM:N PL:Y (ex eBay) NYTM:N
2003/01	Design: design direction by Chuck Gordanier; graphic design by Michael Hertz Associates; "Designed by Michael Hertz Associates."  Size: 46 x 59 in.  Printing: edition code "22-30-1234."  "Subway Map"  Dating: map "© 2003   January 2003."  Design: design direction by Chuck Gordanier; graphic design by Michael Hertz Associates; "Designed by Michael Hertz Associates."  Size: 46 x 59 in.  Printing: edition code "22-30-1149."  "Subway Map"  Dating: map "© 2004   May 2004."	NYTM:N PL:Y (ex eBay)
	Design: design direction by Chuck Gordanier; graphic design by Michael Hertz Associates; "Designed by Michael Hertz Associates."  Size: 46 x 59 in.  Printing: edition code "22-30-1234."  "Subway Map"  Dating: map "© 2003   January 2003."  Design: design direction by Chuck Gordanier; graphic design by Michael Hertz Associates; "Designed by Michael Hertz Associates."  Size: 46 x 59 in.  Printing: edition code "22-30-1149."  "Subway Map"  Dating: map "© 2004   May 2004."  Design: design direction by Chuck Gordanier; graphic design by	NYTM:N PL:Y (ex eBay) NYTM:N
	Design: design direction by Chuck Gordanier; graphic design by Michael Hertz Associates; "Designed by Michael Hertz Associates."  Size: 46 x 59 in.  Printing: edition code "22-30-1234."  "Subway Map"  Dating: map "© 2003   January 2003."  Design: design direction by Chuck Gordanier; graphic design by Michael Hertz Associates; "Designed by Michael Hertz Associates."  Size: 46 x 59 in.  Printing: edition code "22-30-1149."  "Subway Map"  Dating: map "© 2004   May 2004."  Design: design direction by Chuck Gordanier; graphic design by Michael Hertz Associates; "Designed by Michael Hertz	NYTM:N PL:Y (ex eBay) NYTM:N
	Design: design direction by Chuck Gordanier; graphic design by Michael Hertz Associates; "Designed by Michael Hertz Associates."  Size: 46 x 59 in.  Printing: edition code "22-30-1234."  "Subway Map"  Dating: map "© 2003   January 2003."  Design: design direction by Chuck Gordanier; graphic design by Michael Hertz Associates; "Designed by Michael Hertz Associates."  Size: 46 x 59 in.  Printing: edition code "22-30-1149."  "Subway Map"  Dating: map "© 2004   May 2004."  Design: design direction by Chuck Gordanier; graphic design by Michael Hertz Associates; "Designed by Michael Hertz Associates."	NYTM:N PL:Y (ex eBay) NYTM:N
	Design: design direction by Chuck Gordanier; graphic design by Michael Hertz Associates; "Designed by Michael Hertz Associates."  Size: 46 x 59 in.  Printing: edition code "22-30-1234."  "Subway Map"  Dating: map "© 2003   January 2003."  Design: design direction by Chuck Gordanier; graphic design by Michael Hertz Associates; "Designed by Michael Hertz Associates."  Size: 46 x 59 in.  Printing: edition code "22-30-1149."  "Subway Map"  Dating: map "© 2004   May 2004."  Design: design direction by Chuck Gordanier; graphic design by Michael Hertz Associates; "Designed by Michael Hertz Associates."  Size: 46 x 59 in.	NYTM:N PL:Y (ex eBay) NYTM:N
	Design: design direction by Chuck Gordanier; graphic design by Michael Hertz Associates; "Designed by Michael Hertz Associates."  Size: 46 x 59 in.  Printing: edition code "22-30-1234."  "Subway Map"  Dating: map "© 2003   January 2003."  Design: design direction by Chuck Gordanier; graphic design by Michael Hertz Associates; "Designed by Michael Hertz Associates."  Size: 46 x 59 in.  Printing: edition code "22-30-1149."  "Subway Map"  Dating: map "© 2004   May 2004."  Design: design direction by Chuck Gordanier; graphic design by Michael Hertz Associates; "Designed by Michael Hertz Associates."  Size: 46 x 59 in.  Printing: edition code "22-30-1249."	NYTM:N PL:Y (ex eBay) NYTM:N

# 5. Subway maps of other forms

Series: Vignelli	redux (2008-)		
From 2011, versions of this design have been used by the MTA on its Weekender web site. These paper			
editions of the map, however, were published as private ventures independent of the MTA.			
2008	"New York City Subway Diagram"  Dating: map "2008."	PL:Y (ex eBay)	
	Design: Vignelli Associates (joint designers Massimo Vignelli,		
	Yoshiki Waterhouse, and Beatriz Cifuentes).  Size: 36 x 45 in.		
	Note: Produced as a one-off special edition for Men's Vogue		
	magazine, which published it as a limited print run of 500 that		
0040	was sold for charity. This was not an official MTA map.	DI 177 ( D )	
2012	"New York City Subway Diagram"	PL:Y (ex eBay)	
	Dating: map "2012."		
	Design: Vignelli Associates (joint designers Massimo Vignelli,		
	Yoshiki Waterhouse, and Beatriz Cifuentes).  Size: 36 x 45 in.		
	<b>Note</b> : The MTA commissioned Vignelli Associates to create this		
	map design for its Weekender web site, which was launched on		
	September 16, 2011. The corresponding app was launched for Apple on June 11, 2012; and for Android on November 29, 2012.		
	The paper version of the 2012 digital map was first published by SuperWarmRed Designs in January 2015. (SuperWarmRed		
	Designs and Waterhouse Cifuentes Design were set up by		
	former Vignelli Associates Yoshiki Waterhouse and Beatriz		
	Cifuentes after the death of Massimo Vignelli on May 27, 2014.)		
	The design is an official MTA map, but the printed format is not.		
2017	"New York City Subway Diagram"		
2017	Dating: map "2012."		
	<b>Design:</b> Vignelli Associates (joint designers Massimo Vignelli,		
	Yoshiki Waterhouse, and Beatriz Cifuentes).		
	Tooliiki Waterriouse, and Beating Officerios).		
Series: Service	change leaflets		
1923/04/08	Series: Service change leaflets  1923/04/08		
1020/01/00	and Corona via Transfer at Queensboro Plaza Station"	II ( CII CDa <sub>I</sub> )	
Brondway (B. R.Y.) Subway	<b>Dating:</b> cover "Effective April 8, 1924."		
SERVICE EXTENDED TO ASTORIA and CORONA VIA TRANSFER AT	Black and white map, geographic style.		
QUEENSBORD PLAZA STATION	Black and Willo map, goograpmo otylo.		
10-0-1			
SPECTOR AND AND ADDRESS OF THE ADDRE			
Direct Recent to the Resistant Materials and Floridae Districts of Machadian			
SMORE FUND.			
	L		

# 6. Subway maps of unknown usage

Series: Hagstro	om (1943-1956)	
Series: Hagstro 1948/11	"Information Guide to Subways and Elevated Lines"  Design: Hagstrom Maps, Inc. (proprietor Andrew C. Hagstrom, subway design Emanuel Scheyer) Recto: Hagstrom subway map + BoT cartouche  Verso: blank Size: 8.5 x 14 in. No fold. Black-and-white print, glossy surface or stiff card. Distribution: ?  Dating: no printed date, but pencilled inscription on the verso, "Latest Subway Map, November 1948"  Note: The origin and use of this map are not known. The cartouche says "New York City Subways and Elevated Lines   Owned by the City of New York   Operated by the Board of Transportation," which usually indicates it was issued by the BoT. But it is clearly not a pocket map as it is a glossy map on stiff card; and it is the wrong shape and size to be a subway car map; and it seems too tall to have been included in a book or report. (Note: the same cartouche wording appears in another 1949 map at the NYTM, [A 2014.33.1.28 Map])	NYTM:N LF:N PL:Y (ex eBay)
1952	"Station guide New York City transit system"  Design: Hagstrom Maps, Inc. (proprietor Andrew C. Hagstrom, subway design Emanuel Scheyer).  Size: 16 1/4" x 15." Essential the same design as the 1948 car maps, but this size and shape are wrong for a car map.  "Official New York Subway Map and Guide"	NYTM:Y 2004.19.114
.000	Dating: map "(c) 1958," map first issued to the public on October 8, 1958 [Ref.27].  Verso: blank.  Designer: George Salomon.  Content same size as regular car maps, but sheet is a smaller size (13 x16 in.) This specimen has a single staple in the top left corner of the sheet, and it has been folded, but not in the way of a pocket map (horizontal folds at 7.25 and 14.5 in from top; vertical fold 2 in. from left).	2004.19.68

# 7. Regional transit maps

**Historical note:** Before 1974, the different rail roads had their own maps. Between 1968 and 1974, the railroads came under the MTA, and the year 1974 saw the MTA's first integrated map of regional rail network. It was design as a freelance project by Joan Charysyn, a former junior design consultant at Unimark and Vignelli Associates. Subsequent editions were designed by Michael Hertz Associates. From 1998 onwards, Hertz designed a large fold-up sheet ("The Map") that had the subway map on one side and the regional rail map on the reverse. This removed the need for a separate commuter rail map.

Commuter Rail Guide  Long Island Rail Road  Staten Island Rapid Transit  Hudson Line  Harrem Line  New Haven Line  Erie-Lackawanna Railway  1981  Commuter  Dating	muter Rail Guide g: map "© 1974" ner: Joan Charysyn  muter Rail Guide g: cover "1981," map "© 1981"	NYTM:Y 2004.19.586 Map 2007.56.9 Map 2007.56.10 Map 2007.56.11 Map 2007.56.12 Map 2012.27.1.3 Map 2012.27.1.4 Map PL:Y (ex eBay)
Commuter Datin		NYTM:Y
Text away former.	ner: Michael Hertz Associates	A 2004.19.583 Map A 2004.19.584 Map A 2007.56.5 Map A 2007.56.6 Map A 2007.56.7 Map PL:Y (ex eBay)
Metagolitan Transportation Authority Total	ounted on foam board, 27½ x 22¾ in.	A XX.2011.6 Map
Commuter Datin	nuter Rail Guide g: cover "1984," map "© 1984" ner: Michael Hertz Associates	NYTM:Y A 2004.19.581 Map A 2004.19.582 Map A 2007.24.84 Map A 2007.24.85 Map A 2007.56.8 Map PL:Y (ex eBay)
	o North Commuter Railroad"	PL:N
Long Island Rail Road Map  The second	g: cover "1990." g Island Rail Road Map" g: map "© 1991," back cover "1/91"	SP:Y NYTM:Y A 2012.22.8.6 Map A 2005.2.12 Map PL:Y (ex eBay)
	g Island Rail Road Map" g: map "© 1992," back cover "3/92"	PL:N SP:Y

## 8. End Notes

## 8.1 Design attribution

#### Before the Tauranac era

Before the watershed map of June 1979, there was generally a single clear auteur of each map design: HLS + John Grolz; George Plachy; Arthur Weindorf; Emanuel Scheyer; Stephen Voorhies; George Salomon; Massimo Vignelli. The 1967-69 map was the result of four successive individuals (Raleigh D'Adamo, Stanley Goldstein, Jerome Adler, Dante Calise). After that, the map became a multi-person project,

#### • The Tauranac era

The 1979 map was designed by a twelve-strong committee led by John Tauranac with the graphic design by the team at Michael Hertz Associates. Since then the MTA's policy seems to have been mostly to describe it as "the MTA subway map" without naming a designer. After the committee delivered the new geographic map in 1979, Tauranac remained at the MTA as Manager of Passenger Information with overall control of the NYTCA maps (subway and bus maps) and the regional map for the MTA railroads. From June 1979 to the end of 1997, the subway map had no design ascription and remained essentially the same as the 1979 edition. During this time, Michael Hertz Associates maintained the graphic design of the map and carried out the transition from mechanical to digital form. Tauranac left the MTA in 1987.

#### • The Jenkins era

Meanwhile, in 1981 graphic designer David Jenkins moved to New York and was hired by the NYCTA to maintain the subway and bus maps. In 1997, Map Design & Production in the NYCTA was a four-man team, led by Jenkins, responsible for those maps, and was advertising for a new member [ref.23]. Around this time, the subway map was undergoing its first major revision since the committee finished its work in 1979. It's not known who initiated the redesign. The new design was released to the public first as a pilot edition of the pocket map in 1996; and was used as the production form of the new Z-Card® maps from May 1997; and became the new standard pocket map in January 1998. The new design bore the legend "Design: Michael Hertz Associates" even though the bulk of the map had been carried over from the Tauranac committee. This ascription remained on the regular subway maps until December 2001; on the Disabilities map until 2008, and on the multilingual map until March 2010.

#### Gordanier era

According to the New York Times, at some point during the period from 1997 to 2001, "Mr. Jenkins began to oversee the more exciting, more protean bus map, leaving the subway to counterparts at the Metropolitan Transportation Authority." The first public mention of Charles Gordanier in connection with the MTA map that I can find is in 2006, when he attended a talk by Raleigh D'Adamo. In June 2010, a new design of the subway map was released, which is believed to have been done by Chuck Gordanier. According to a report in the New York Times [ref.24], it was MTA Chairman Jay Walder who took the decision to redesign the map, and who "who encouraged his marketing staff to make changes" (no names mentioned, but that would have been Alicia Martinez and Chuck Gordanier), and ascribes the map design to Michael Hertz Associates. Gordanier was part of the team that introduced the Vignelli Associates' schematic map as The Weekender (September 2011), and he is officially credited with the design direction of the Night Subway map (January 2012) and both the Super Bowl map (February 2014) and the Penn Station map (December 2015) with graphic design by Yoshiki Waterhouse.

## 8.2 Rumor of the 1939 joint edition

There is an online rumour that all three networks (IRT, BMT, and IND) issued brightly colored additional editions in 1939. This seems to have originated with the respected web site <a href="www.nycsubway.org">www.nycsubway.org</a>, where the page "Historical Maps" (<a href="www.nycsubway.org/wiki/Historical\_Maps">www.nycsubway.org/wiki/Historical\_Maps</a>) lists the following three maps (uploaded by Richard Ordnovic) alongside regular pocket maps.

IRT 1939	"Routes of the Interborough Rapid Transit Co."
	http://www.nycsubway.org/perl/caption.pl?/img/maps/irt_1939.jpg
BMT 1939	"BMT Lines   Rapid Transit Division"
	http://www.nycsubway.org/perl/caption.pl?/img/maps/bmt_1939.jpg
IND 1939	No title
	http://www.nycsubway.org/perl/caption.pl?/img/maps/ind_1939.jpg"

There is circumstantial evidence that makes it implausible that these were official issues.

- The three maps were printed on a single sheet, using a common color scheme, even though the three railroads were bitter rivals.
- The three railroads had existing graphic designs that they had been using consistently for many years. It seems unlikely that all three companies would suddenly choose to switch to a new color scheme for one year only, just before the Board of Transportation obliterated the companies and acquired their assets.
- The biggest public event in New York in 1939 was the World's Fair, which drew millions of visitors, many arriving by subway. Every subway map that is known to have been designed in 1939 marked the venue at Willets Point Boulevard. But these three maps do not.
- A close comparison of this supposed '1939' BMT map with the known BMT maps of 1937 and 1939 shows that it is identical in all details with the 1937 map and omits all the changes introduced in the official 1939 BMT map. Likewise the supposed '1939' IRT map precisely matches the 1937 IRT map.

According to Richard Ordnovic these three maps were printed on a single, low-grade sheet of paper torn from a publication such as a telephone directory.

#### 8.3 Photographs of maps in situ

Issue date (yyyy/mm/dd)	Description	Holdings
c. 1990	Photograph of station entrance, by Michael Spano. Annotation: "Jaguar 21967" on label, and "2761." pencilled on print.	Brown folder, "Photographs of Michael Spano." 2 <sup>nd</sup> pocket.
1974	Contact sheet	

### 9. References

- 1. James Poulos (2010), Mapping the BMT Lines, 1924-1939, privately published.
- 2. Peter B. Lloyd (2012), Vignelli: Transit Maps, RIT Press, Rochester, NY.
- 3. New York Times, August 5, 1972: "New Subway Maps Introduced"
- 4. Memorandum from R. Raleigh D'Adamo to William Ronan, August 25, 1972. Collection: RD
- 5. New York Times, November 25, 1972: "Subway Changes Set for Jan. 2 Praised."
- 6. Larry Fendrick, interview, October 17, 2009.
- 7. Memorandum from R. Raleigh D'Adamo to William Allison, cc Claire McCarthy, September 23, 1974. Collection: RD.
- 8. MTA Press Release #86, for release June 24, 1979: "New Subway Map Will Appear Late June."
- 9. Ludington Daily News (from Ludington, Michigan), August 3, 1942, page 6: "Demolish Madison Square Garden's Bowl, Graveyard of Sport Champions," by Sid Feder.
- 10. New York Times, May 21, 1944, "New Army Mail Building to Rise in Queens."
- 11. Daniel C. Haskell (Assistant Bibliographer, NYPL), "Manhattan Maps: A Co-Operative List," 1931. online at <a href="https://archive.org/stream/manhattanmapscoo00hask/">https://archive.org/stream/manhattanmapscoo00hask/</a>
- 12. <a href="http://dlib.nyu.edu/findingaids/html/nyhs/weindorf/dscref116.html">http://dlib.nyu.edu/findingaids/html/nyhs/weindorf/dscref116.html</a>
- 13. Ivy Ledbetter Lee papers, <a href="http://findingaids.princeton.edu/collections/MC085/#summary">http://findingaids.princeton.edu/collections/MC085/#summary</a>, see especially poster illustrated by maps of 1904, 1908, 1928: <a href="http://findingaids.princeton.edu/collections/MC085/c1591">http://findingaids.princeton.edu/collections/MC085/c1591</a>
- 14. Ivy Ledbetter Lee, poster advertising free pocket maps of the IRT, http://findingaids.princeton.edu/collections/MC085/c1453
- 15. MTA Press Release, January 30, 2012: "MTA Releases First-Ever Late Night Map," <a href="http://www.mta.info/press-release/mta-headquarters/mta-releases-first-ever-late-night-map">http://www.mta.info/press-release/mta-headquarters/mta-releases-first-ever-late-night-map</a>
- 16. MTA Press Release, April 19, 2011: "'If you see something, say something' campaign revived for New Year," <a href="http://www.mta.info/press-release/mta-headquarters/if-you-see-something-say-something-campaign-revived-new-year">http://www.mta.info/press-release/mta-headquarters/if-you-see-something-say-something-campaign-revived-new-year</a>
- 17. Pittsburgh Post Gazette, May 11, 2010, page 4: "Ad agency catch phrase factored into foiling NYC plot," <a href="https://www.newspapers.com/image/96453604/">https://www.newspapers.com/image/96453604/</a>
- 18. MTA Press Release, December 3, 2015: "MTA, NJ TRANSIT and Amtrak Launch Public Safety Awareness Campaign at Penn Station for Holiday Shopping Season," <a href="http://www.mta.info/press-release/mta-headquarters/mta-nj-transit-and-amtrak-launch-public-safety-awareness-campaign">http://www.mta.info/press-release/mta-headquarters/mta-nj-transit-and-amtrak-launch-public-safety-awareness-campaign</a>
- 19. Personal communication from Chuck Gordanier, December 23, 2015, affixed to draft internal memo, December 21, 2015.

- 20. MTA Press Release, January 30, 2012: "Limited Quantities Available of our First Late Night Map," <a href="http://www.mta.info/news/2012/01/30/limited-quantities-available-our-first-late-night-map">http://www.mta.info/news/2012/01/30/limited-quantities-available-our-first-late-night-map</a>.
- 21. WNYC, November 8, 2012: "How NY's MTA Restored Service...to the Subway Map" (interview with Chuck Gordanier), <a href="http://www.wnyc.org/story/286508-work-in-progress-how-nys-mta-restored-service-to-the-subway-map/">http://www.wnyc.org/story/286508-work-in-progress-how-nys-mta-restored-service-to-the-subway-map/</a>.
- 22. New York Times, October 9, 2001: "Tunnel Vision; Mapping the Movements Of a Changing Subway" (interview with David Jenkins), <a href="http://www.nytimes.com/2001/10/09/nyregion/tunnel-vision-mapping-the-movements-of-a-changing-subway.html">http://www.nytimes.com/2001/10/09/nyregion/tunnel-vision-mapping-the-movements-of-a-changing-subway.html</a>.
- 23. Job advertisement for NYC Transit Map Publishing position, January 23, 1997: http://www.verycomputer.com/70 238f44e0ae17701e 1.htm
- 24. New York Times, May 27, 2010: Michael M. Grynbaum, "More Manhattan in New Subway Map," <a href="http://www.nytimes.com/2010/05/28/nyregion/28map.html">http://www.nytimes.com/2010/05/28/nyregion/28map.html</a>
- 25. Sarah Kaufman, Carson Qing, Nolan Levenson and Melinda Hanson, at the Rudin Center for Transportation NYU Wagner Graduate School of Public Service (November 2012): "Transportation During and After Hurricane Sandy,"

https://wagner.nyu.edu/files/rudincenter/sandytransportation.pdf.

- 26. Sidney H. Bingham, memo to Wm. Jerome Daly (March 25, 1954): "Union Dime Savings Bank", New York Transit Map Archives.
- 27. Ralph Katz, New York Times (October 8, 1958): "Board Undecided on City Fare Rise".
- 28. Larry, RedbirdR33, October 7, 2014, post on subchat: Re: 30 years ago 1972 Vignelli NYC subway map release, <a href="http://www.subchat.com/read.asp?ld=1317347">http://www.subchat.com/read.asp?ld=1317347</a>.
- 29. Editorial, New York Times (December 2, 1958): "Light Dawns in the Subway".
- 30. Gold\_12th, post in SubChat (August 9, 2012): "[40] years ago 1972 Vignelli NYC subway map release", <a href="http://www.subchat.com/readflat.asp?Id=1171444">http://www.subchat.com/readflat.asp?Id=1171444</a>.
- 31. Tim Fredricksen, email, July 31, 2016.
- 32. Charlie Sokol, email, July 27, 2007.
- 33. MTA news story September 13, 2015: "MTA's 469th Station is First Addition to Subway System in 26 Years" <a href="http://www.mta.info/news-hudson-yards-7-subway/2015/09/13/mta%E2%80%99s-469th-station-first-addition-subway-system-26-years">http://www.mta.info/news-hudson-yards-7-subway/2015/09/13/mta%E2%80%99s-469th-station-first-addition-subway-system-26-years</a>
- 33. Traffic Alert, New York Times (April 30, 1995).
- 34. Richard Penez-Pena, New York Times (May 2, 1995): "Repair on Bridge Is Creating Alphabet Soup in the Subway." *Note:* this report says Manhattan Bridge disruptions began
- 35. Shaul Picker has a copy of the 1968 map with a handwritten date of July 1. Also, the NYCTA issued a leaflet that, although it was undated itself, describes service changes that came into effect on July 1, and other service changes that came into effect on August 18. The 1968 map incorporates those changes, and therefore the map would have been effective from July 1, and would probably have been distributed on or immediately before that date.

- 36. "Brooklyn Bridge 'El' Goes Out of Service on Sunday", New York Times, March 2, 1944. Also "Last 'El' Train Over Brooklyn Bridge Carries few to Mourn over Time's Changes", New York Time, March 6, 1944.
- 37. "El Trains Quit Sunday on Brooklyn Bridge", The Brooklyn Daily Eagle, March 2, 1944. Also, "200 Ride Last 'L' Train Across Brooklyn Bridge", The Brooklyn Daily Eagle, March 6, 1944.
- 38. Paul Matus suggested that the new terminal changed its name from Bridge St to Bridge Jay Street, but in fact contemporary news reports referred to it as Bridge Jay Street even before the closure [Ref.37] and the Times shows a photograph of a sign with that name [Ref.36].
- 39. "Old City Hall Station of IRT to Close Monday", New York Times, December 27, 1945.
- 40. Conversation with Chuck Gordanier, October 6, 2016.

Docu	nent Modificat	ion History
V1.0	2016/06/09	First draft: pocket maps only, no illustrations
V2.0	2016/07/11	Expanded to include Z-Card® maps, car maps, and station maps; cover images and some sample map images added.
V2.1	2016/07/12	Cover image for 1937 BMT map corrected. Added June 2010 & March 2011 MTA car maps. Corrected some typos.
v2.2	2016/07/21	Corrected sizes of Salomon maps. Added: Jan 2003 regular, Jan 2003 multilingual, Dec 2013 multilingual, Mar 2013 regular, Aug 2012 night.
v2.3	2016/08/01	Added December 1997 and September 2000 (rumoured maps mentioned by Tim Fredricksen).
v2.4	2016/08/01	Added information on the 1946 sketches for the IND network.
v2.5	2016/08/03	Added IRT map December 1, 1930 and differentiated the 1931 edition from it. Added three variants for May 1995. (Both additions from Tim Fredricksen.)
v2.6	2016/08/06	Added June 2012 regular, August 2012 multilingual, December 2012 regular, January 2013 regular, September 2015 multilingual, February 2016 multilingual (all from Tim Fredricksen). Corrected tyoos in June 2008. Added scans of mapside advisories from January 1998 to May 1999.
v2.7	2016/08/24	May 24, 1987: added variants from Charlie Sokol's old emails. October 1992: added print runs, and note on reversing of print run numbers. February 2000: added edition code from SP.
v2.8	2016/10/14	Made extensive updates about the holdings of the NYTM, including: added 1958 Salomon car maps; updated information on NYPL's holdings of pre-1925 IRT maps; clarified the 1995 car maps
v2.9	2017/10/15	Added (and acquired on eBay) Lo-V mounting of the 1958 Salomon car map; acquisition of Nov 28, 1948 and May 15, 1951 BoT/Hagstrom maps. Acquired & added 2001/09/17 version a; also version 2001/10/05, and 2001/09/19.
v2.10	2017/12/29	Notes added from PMG: two 2004 editions of the micro map
v2.11	2018/02/02	Acquired, and added, a 1930s 72-inch IRT wall map. Added Hagstrom one-sided NYCTA map, R-TT (June 1955).
v2.12	2018/02/21	Added variant of the August 1952 Hagstrom map, with coloured transfer symbols.