children's illustrated encyclopedia

Atlas of the World



Orpheus

CONTENTS

First published in 2009 by Orpheus Books Ltd., 6 Church Green, Witney, Oxfordshire OX28 4AW England www.orpheusbooks.com

Copyright © 2009 Orpheus Books Ltd

Created and produced by Orpheus Books Ltd

Text Claire Aston

Illustrators Gary Hincks, Steve Noon

Map on pages 4-5: Olive Pearson

All rights reserved. No part of this book may be reproduced, stored in a retrieval system, or transmitted in any form or by any means, electronic, mechanical, photocopying, recording or otherwise, without the prior written permission of the copyright owner.

ISBN 978 1 905473 44 1

A CIP record for this book is available from the British Library.

Printed and bound in Singapore

CONTENTS

NORTH AMERICA

- 4 UNITED STATES OF AMERICA
- 6 CANADA
- 7 MEXICO AND CENTRAL AMERICA

SOUTH AMERICA

8 SOUTH AMERICA

EUROPE

- 10 British Isles
- 11 France
- 12 NORTHERN EUROPE
- 13 GERMANY AND THE LOW COUNTRIES
- **14** SPAIN AND PORTUGAL
- 15 ITALY
- 16 CENTRAL AND EASTERN EUROPE
- 17 SOUTHEAST EUROPE
- 18 Russia

ASIA

- 20 MIDDLE EAST
- 21 SOUTHERN ASIA
- 22 CHINA
- **24** Southeast Asia
- 25 JAPAN

OCEANIA

26 AUSTRALIA

 $\mathsf{A}\;\mathsf{F}\;\mathsf{R}\;\mathsf{I}\;\mathsf{C}\;\mathsf{A}$

- 28 Northern Africa
- 30 SOUTHERN AFRICA
- 32 INDEX



NORTH AMERICA

UNITED STATES OF AMERICA

THE UNITED STATES of America stretches from the Atlantic Ocean in the east to the Pacific Ocean in the west. Numbered among its 50 states are Alaska, which lies to the northwest of Canada, and the Pacific islands of Hawaii.

Running down the northeastern side of the USA are the densely-forested Appalachian Mountains. To their northwest lie the Great Lakes, vast inland seas that were gouged out by glaciers during the Ice Ages and filled by their meltwaters. To the east lie the coastal lowlands, where great



The famous symbol of San Francisco, the Golden Gate bridge spans the entrance to San Francisco bay. It carries cars and pedestrians for 2.7 km across the water.

cities such as New York, Boston and Washington have grown up.

Covering the central belt of the USA is a vast, flat area of farmland. In the northern part, crops such as wheat and maize are grown, while cotton, tobacco and nuts are cultivated further south. The vast Mississippi river cuts through several of the midwestern states, dividing the USA in two.

West of the high Rocky Mountains, the climate is drier, and the landscape more rugged. Wide areas of hot desert stretch across the southwestern states of Nevada and Arizona. Near the west coast, the climate becomes milder. Rich farmland nestles among the mountain ranges of California and the northwestern states.



5



CANADA

ALTHOUGH larger in size than the USA, Canada has a much smaller population than its neighbour. Most of the country is covered with vast coniferous forests, mountains and lakes, where bears, wolves, cougars and moose are abundant. In the far north, and on the Arctic islands, the ground is permanently frozen. On this barren land, known as the tundra, plants grow only in the short summer.

Some native peoples, including the Inuit, live in the icy northern territories, but most Canadians live in the south, near the border with the USA. The largest cities are located in the east. Further west, in the provinces of Alberta, Saskatchewan and Manitoba, lies a wide expanse of fertile, low-lying land known as the Great Plains, or prairies, where most of Canada's wheat crop is grown. The western part of Canada is dominated by mountain ranges, including the Rocky Mountains, which stretch on south across the USA.

Grain from the fertile prairies is stored in

TORONTO L. Ontario

Grain from the fertile prairies is stored in grain elevators before being distributed around Canada and abroad.

In the 16th century, the first European settlers arrived in Canada from both France and Great Britain. French and English are still the official languages spoken today. Most French-speaking Canadians live in the province of Québec, and many wish to see it declared a separate country.



MEXICO AND CENTRAL AMERICA

MEXICO and the countries that make up Central America form a link between North and South America. Mexico is a mountainous country, with desert in the north, tropical forest in the south and a central plateau of fertile land. Its cities suffer from overcrowding and pollution.

Central America is a mainly agricultural area. Bananas and coffee are grown, and cattle are raised. There is a constant threat of volcanoes, earthquakes and hurricanes.

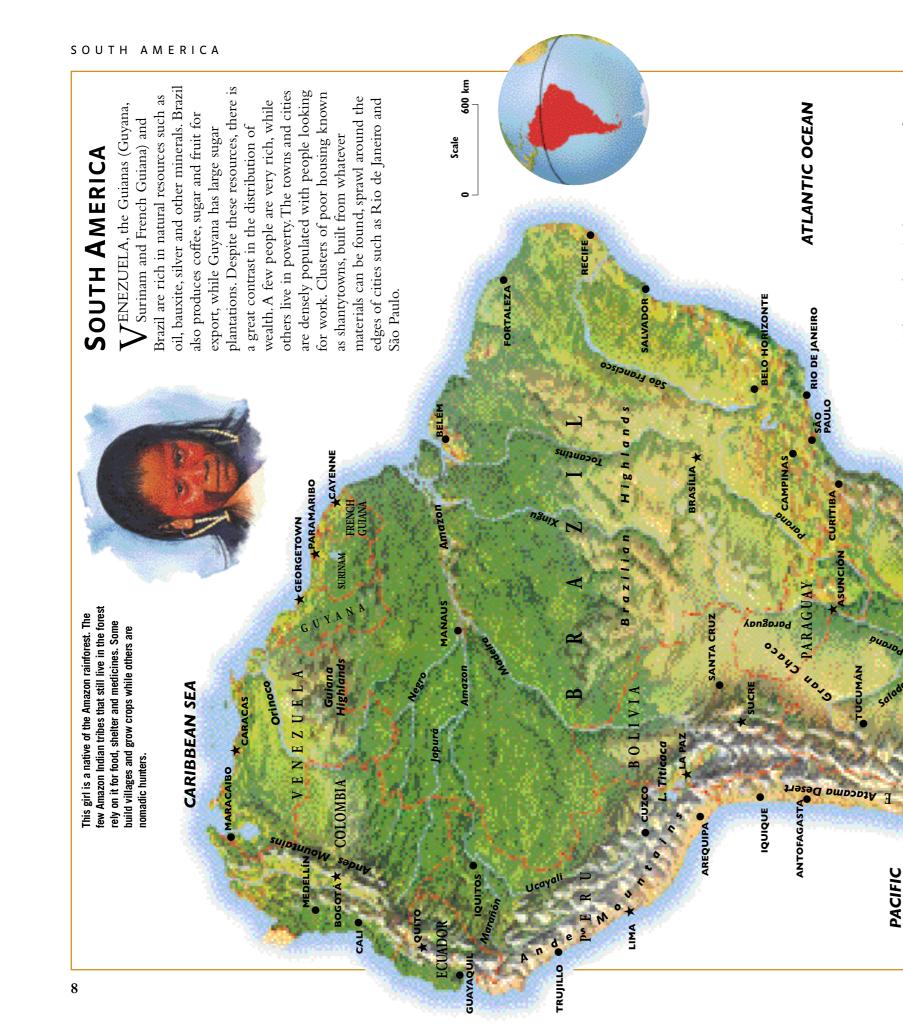
The first European settlers of this region were Spanish. They controlled the land for hundreds of years. Most Mexicans and Central Americans speak Spanish today.



CARIBBEAN ISLANDS

The beautiful islands of the Caribbean are popular tourist resorts. They also export crops such as sugar, bananas and coffee. Volcanic eruptions and frequent hurricanes are a constant threat to the islanders. Many Caribbean people are descended from black African slaves. Their cultures are a mixture of African and European traditions.

7



The northern Andean countries of Colombia, Ecuador, Peru and Bolivia are also rich in minerals. Fertile farming land is scarce, so farmers have cut terraces into the hillsides to form level fields. Cotton, sugarcane, coffee and bananas are grown in the warm lowlands, while cereals and potatoes grow in higher, cooler regions. Economic problems and political unrest have caused poverty in these countries.

Rio de la Plata

ARGENTINA

CONCEPCIÓN

suip 1 u n o W

0 5

s a p u A

URUGUAY

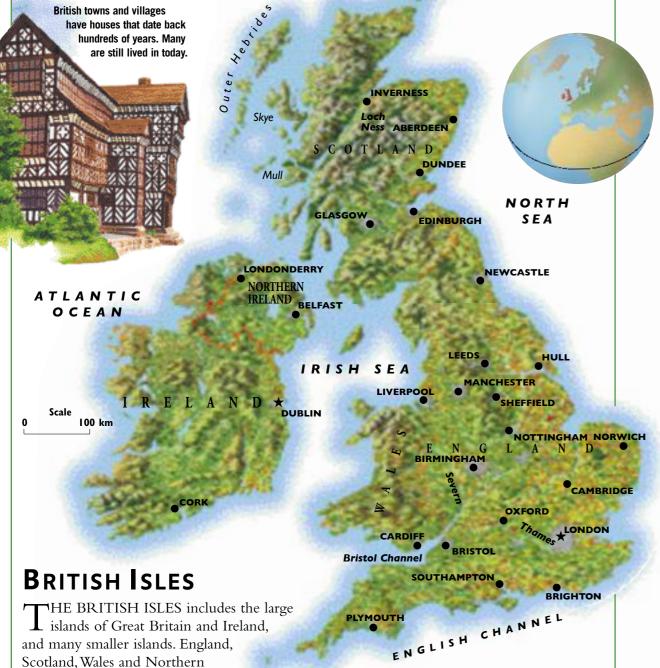
OCEAN

Further south is the long, narrow country of Chile. Mining, especially copper, is very important in the Andes Mountains, while the valleys are fertile, producing cereals, fruits and vines. East of the Andes are the open grasslands, known as pampas, of Argentina and Uruguay. Here, millions of cattle and sheep graze on vast ranches. They are exported for their meat and wool. Chile, Uruguay and Argentina all have modern cities and a high standard of living.

The Gran Chaco, a dry, scrubland plain, covers much of northwest Paraguay. Cattle are farmed and cotton grown in the more fertile south and east. Paraguay has the world's largest hydro-electric project, the Itaipú Dam on the Paraná river.

The "Train of the Clouds" crosses the viaduct of Polvorilla in northern Argentina. South American railways are among the highest in the world.

Cape Horn



and many smaller islands. England, Scotland, Wales and Northern Ireland make up the United Kingdom. The rest of Ireland became independent in 1922. For many years conflict has divided the Catholic and Protestant people of Northern Ireland.

Mountains dominate the sparsely populated north of Scotland. Northern England and Wales also have large areas of uplands. Central and southern England are a dense mix of farmland, towns and cities. Because of its mild, wet climate, Ireland is famous for its lush green landscape.

The United Kingdom was once dominated by heavy industries such as coalmining and shipbuilding. Today, light industry such as plastics manufacture and electronics, as well as communications and financial services, have become important.

Once the hub of a worldwide empire, Britain still plays a leading role in international affairs. Its language, English, is spoken as a second language all over the world, and is dominant on the Internet and other areas of international communication.

FRANCE

RANCE shares borders with several Γ other countries on its eastern side, but the north and west look on to the sea. In the south, the Pyrenees mountains separate France from Spain, while the Alps form a border with Italy in the east. The Mediterranean Sea gives the south coast its warm climate and makes it a popular destination for tourists.

Much of France, especially in the north, is strongly agricultural. Many large rivers wind across fertile, undulating plains. France exports large quantities of food and wine, famous for its quality. It also has modern manufacturing and chemical industries. Nuclear power provides much of the country's electricity supplies.

Most people in France are descended from ancient peoples including the Gauls, a Central European tribe, and the Franks, after whom the country is named. More recently, people from France's former colonies in North Africa have made their homes in France.





NORTHERN EUROPE

ORWAY, Sweden and Denmark are together known as Scandinavia. Along with Finland and the volcanic island of Iceland, they form the Nordic countries. Some parts of Norway, Sweden and Finland lie within the Arctic Circle, where the sun never sets in high summer, but never rises in the depths of the long, cold winter.

Norway and Sweden are mountainous countries, while Finland and Denmark are low-lying. Finland is covered with dense coniferous forests and many lakes. In the past, glaciers have carved out the many inlets, or fjords, in Norway's coastline.

The Nordic countries are prosperous and have low populations. They are important producers of timber, and are also world leaders in manufacturing. Denmark is also a farming country, with many dairy and pig farms.

The Baltic countries of Estonia, Latvia and Lithuania used to be part of the former Soviet Union. Timber, fishing and farming are their most important industries.

GERMANY AND THE LOW COUNTRIES

ATTHE CENTRE of Europe lies
Germany, with its neighbours Austria
and Switzerland, and the "low countries" of
Belgium, the Netherlands and Luxembourg.

Germany is flat and fertile in the north and heavily forested in the hills of the central and southern areas. It is a wealthy country, and an industrial leader, producing cars, electrical goods and chemicals for export all over the world.

The Alps rise in the south of Germany.

Much of the area of Austria and

Switzerland is taken up by Alpine
peaks and valleys. These
picturesque, prosperous countries
also have modern industries.

Skinny Bridge crosses

a canal in Amsterdam.

Netherlands



The Brandenburg Gate in Berlin.

BALTIC SEA

MUNICH

The Netherlands is famous for its dairy goods and fields of flowers. Belgium is a land of two regions: the north, Dutch-speaking Flanders, is mostly level farmland, while the south, French-speaking Wallonia is hilly, wooded country.




14

SPAIN AND PORTUGAL

THE IBERIAN PENINSULA, divided between the countries of Spain and Portugal, is separated from the rest of Europe by the Pyrenees mountains. The core of the peninsula is a plateau called the Meseta, a landscape of plains crossed by several mountain ranges.

Spain has four official languages—Galician, Catalan, Basque as well as Spanish—and several dialects. The north of the country, Spain's industrial heartland, is cooler and wetter. Central Spain is much drier. Large areas are barren or given over to rough pasture for sheep and goats. Tourist resorts have grown up along the Mediterranean coast. Andalucia is famous for bull-fighting, sherry, orange trees and flamenco dancers.

Portugal has long held close ties with the sea. Famous for its explorers, Portuguese

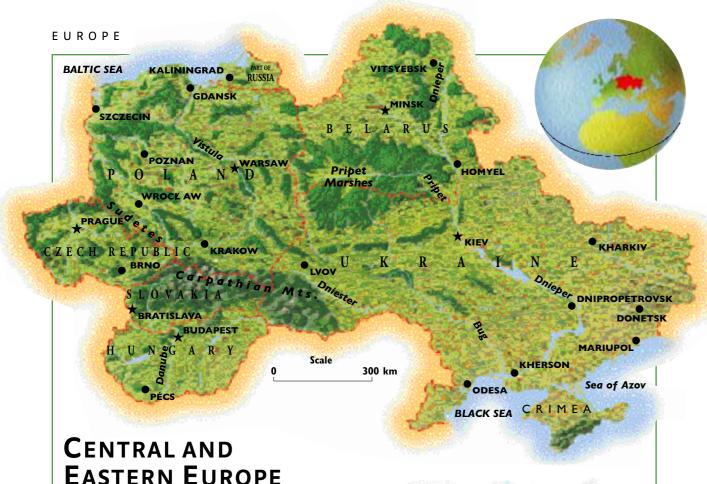


The Luiz I bridge spans the River Douro at Porto. Northern Portugal.

sailors founded colonies in Africa, Asia and America more than 500 years ago. Today, farming and fishing are among the main industries—supplying the world with anchovies, sardines, shellfish, cork and port, a sweet wine produced in the region near Porto. Along the drier south coast is the Algarve, popular with tourists.







N 1 UCH OF CENTRAL and Eastern **IV** Europe is flat, low-lying land. A large part of this is given over to farming, but native forest still remains in upland areas, where elk, wolves and bison roam. The northern part of this region has warm summers but cold winters. Crops such as potatoes and cereals are grown, and animals are farmed for their milk and meat.

Heavy industries such as mining, metalworking, car production and glass-making are important for the economy of Poland. Pollution from the burning of coal to produce electricity, and from factories and cars, threatens the environment.

In the south, the forested Sudetes and Carpathian Mountain ranges rim the Czech Republic and cover much of Slovakia. Cereals, root vegetables and livestock are farmed in the valleys. The fertile lowlands of Hungary are scattered with orchards and vineyards. All three countries have vehicle, chemical and textile industries.

The undulating lowlands of the Ukraine with their fertile "black earth" have long



Odesa is a major industrial port on the south coast of the Ukraine. The warm waters of the Black Sea have made this coast a popular destination for tourists.

been intensively cultivated. There are fields of wheat, barley, sugar beet and sunflowers. Manufacturing is concentrated in the Ukraine's southeastern cities.

The borders of Central and Eastern controlled by, or were part of the former Soviet Union. They are now independent, and starting to grow in prosperity.

SOUTHEAST EUROPE

THE BALKANS, which make up most ▲ of south-east Europe, are lands of rugged mountains and deep valleys. Winters are cold, but cotton, tobacco and grapes can be grown in the warm summers. Several of these countries were once part of Yugoslavia. The creation of new borders, as

well as clashes between ethnic groups, has led to conflict.

Greece is one of the oldest nations in Europe. As a mountainous country, farming space is limited, and its olive groves and vineyards are scattered along the hillsides. Greece has many islands, and a large part of its economy relies on a large shipping industry and tourism.



Slovenian farm buildings have a wooden frame called a kozolec to store hay.

Turkey is split between Europe and Asia by a narrow stretch of water called the Bosporus. Turkey's coasts are warm, but the dry grasslands of its interior can be bitterly cold in winter. Turkey is famous for its craft industry, especially carpets and pottery. Its Mediterranean coastline and ancient sites also make it a popular tourist destination.

The Corinth Canal cuts across a narrow stretch of the Greek mainland to create a sea route. MOLDOVA LJUBLJANA ZAGREB CHISINAU ROMAN PODGORICA ADRIATIC TIRANE SKOPJE Bosporus THESSAL ONIKI ISTANBUL Corfu G R E E C E AEGEAN

ATHENS

Crete

Rhodes

Karpathos

Kefallonia



Europe have changed many times over the years. Until recently, many countries were

RUSSIA

TRETCHING between two continents, DEurope and Asia, Russia is the largest

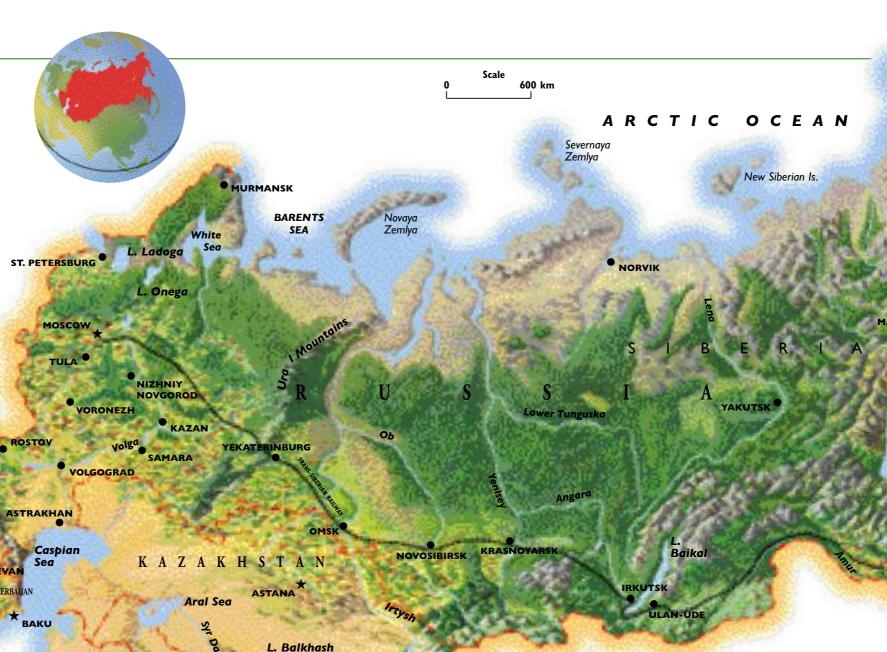
country in the world. Until 1991 it was part of the Soviet Union. Most of Russia's population live west of the Ural Mountains, in the European part, many in the big cities of Moscow and St. Petersburg. Also in this area lies a good part of Russia's farmland, producing cereals and root crops. ST. PETERSBURG East of the Ural mountains is Siberia, a vast area of sparsely populated land. The L. Onega climate is harsh, with frozen tundra in the MOSCOW north and thick coniferous forest, known as taiga, further south. The deepest lake in the world, Lake Baikal, is found in the southeast. Siberia is rich in coal, oil, gas and metal NIZHNIY NOVGOROD ores. The region has a small population, but VORONEZH a large number of different peoples. KAZAN VOLGOGRAD GEORGIA TBILISI 👃 Caspian BAKU ASHKHABAD SAMARKAND DUSHANBE Many old Russian buildings are made of wood. This church stands on an island in Lake Onega, near St. Petersburg. Scattered around the fringes of the Arctic

Ocean are a number of small communities. They herd reindeer or cattle, and use animal skins to keep warm as their ancestors did.

The Trans-Siberian Railway runs from Moscow across the southern part of Siberia. It is a vital link for people and industry

between east and west. The longest line in the world, it takes eight days to travel.

Since the collapse of the Soviet Union, Russia, for all its natural mineral wealth, long-established industries and advanced technology, is struggling to develop its economy.



Many people in Tajikistan work in small factories, making carpets and textiles.

CENTRAL ASIA

Kazakhstan, Kyrgyzstan, Tajikistan, Turkmenistan and Uzbekistan are the Central Asian republics. Much of the region is desert and dry grassland, with mountains to the south. There are reserves of coal, gas and metal ores.

Kamchatka

SEA OF

окнотѕк

KHABAROVSK

LADIVOSTOK

19

South of the Caucasus mountain range lie Georgia, Azerbaijan and Armenia. Their fertile land produces many crops, and also has reserves of oil and gas. The Caucasus contains many different ethnic groups and often experiences conflict.

MIDDLE EAST

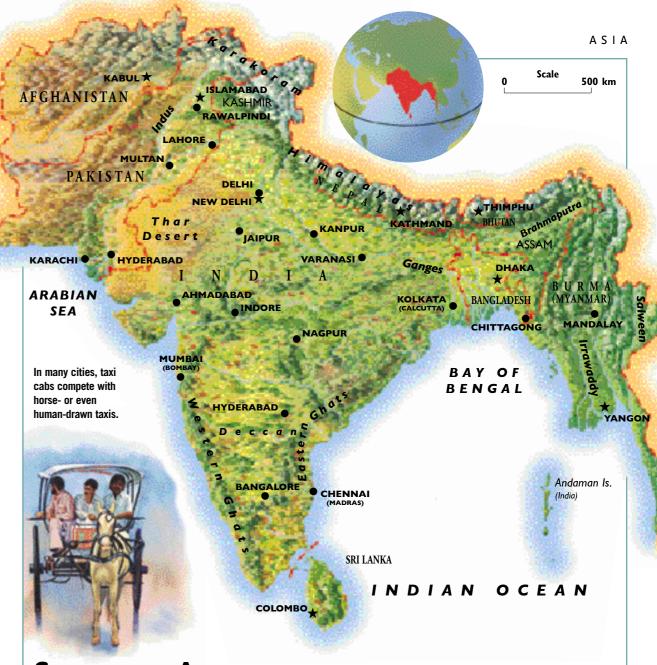
THE COUNTRIES of southwest Asia **L** are known as the Middle East. Much of this region is covered with mountains or desert, and has a hot, dry climate. The most fertile areas are along the Mediterranean coast and the river floodplains of eastern Iraq. Here, crops such as cereals and citrus fruits can be grown.

Other Middle Eastern countries, such as Saudi Arabia, Kuwait and the United Arab Emirates, have become very wealthy despite

their lack of water and mostly barren land. They have huge reserves of oil, which they export to the rest of the world.

Some Middle Eastern cities date back thousands of years. Many have a pattern of narrow, winding streets around a central market and mosque for worship. Outside Israel, a Jewish state, most people follow the religion of Islam, but there is also frequent conflict between religious and ethnic groups. Border and territorial disputes between countries have also led to wars in the Middle East.





SOUTHERN ASIA

THE INDIAN subcontinent ▲ encompasses India, Pakistan, Bangladesh, Nepal, Bhutan and Sri Lanka. Much of the northern region is mountainous, with the Himalaya and Karakoram ranges forming a border with the rest of Asia. A region of desert covers eastern Pakistan and northeast India, bordering areas of more fertile land, where farmers grow rice and cotton. The Ganges valley is one of the most intensely cultivated regions in the world. Sri Lanka has large tea plantations, and is a popular tourist resort.

Southern Asia is home to many peoples,

with thousands of different languages and several religions. But many people are also very poor. Most are farmers who rely on the monsoon rains to water their crops. They suffer badly when there are droughts or floods, especially in low-lying countries such as Bangladesh. Years of civil war have also added to the poverty in Afghanistan and Burma.


However, some Southern Asian countries are becoming more and more industrialized. India has an important manufacturing industry, producing textiles, clothing and machinery. Its large cities are overcrowded with people who have come from the countryside looking for work.

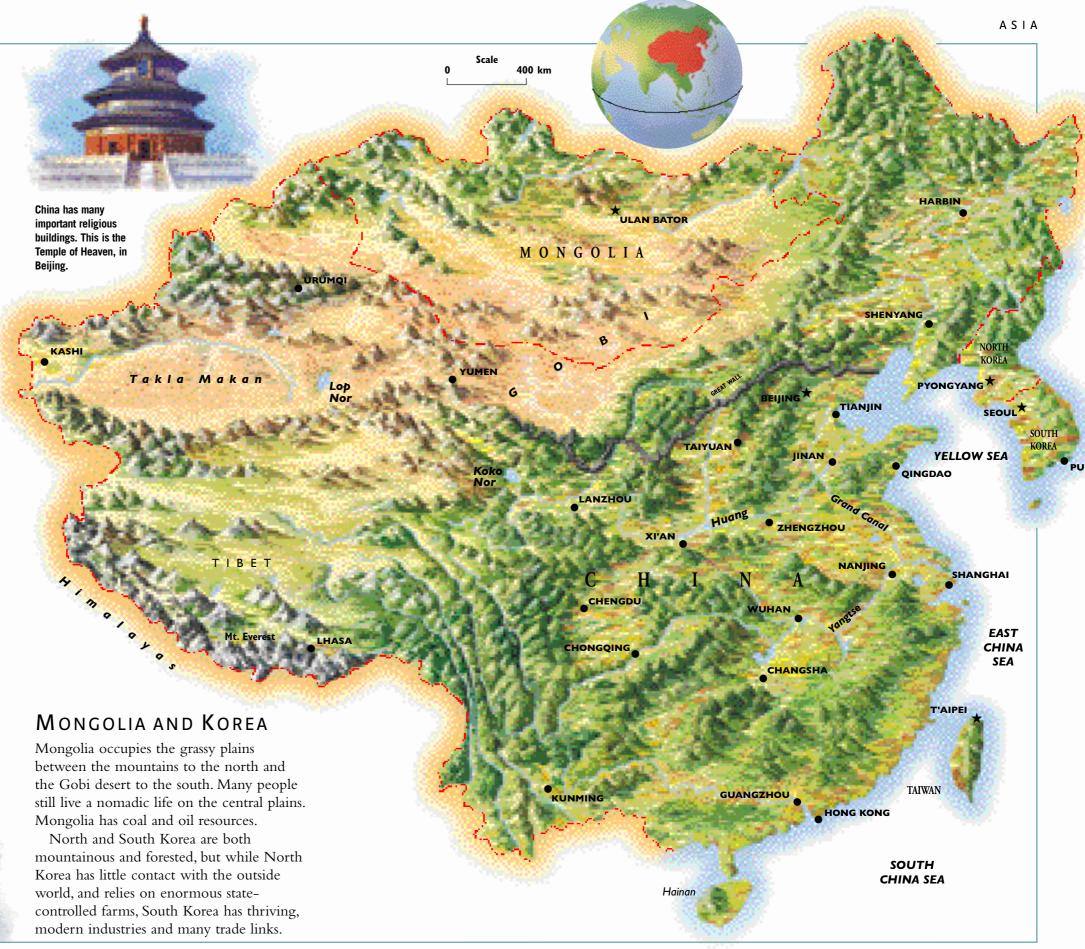
CHINA

THE THIRD largest country in the world, China also has the highest population—more than one-fifth of all the people in the world today. The west of the country is mountainous, with bleak deserts and grassland plains or steppes. The deserts are freezing cold in winter. The highest point is Mount Everest, which lies on the border between Tibet and Nepal. Tibet used to be an independent country, but has been occupied by China since the 1950s.

In contrast, the eastern part of China has a warm climate, with fertile soil and river valleys. Great rivers, including the Yangtse and the Huang He, or Yellow River, wind their way from the western mountains to the sea. The Grand Canal, the world's longest waterway, stretches for 1790 kilometres. Most of the population of China live in the east. China is a major producer of tea, wheat and sweet potatoes as well as rice, which is grown in the flat, flooded paddyfields of the south. Pigs and poultry are kept everywhere.

Many Chinese cities have populations of more than a million people. Most people live in apartment blocks. China has natural resources such as coal and oil, and also heavy industry such as steel and chemical plants. It is an important producer of textiles, clothing and electronics. Though many people in China are poor, it is a rapidly developing country.





25

SOUTHEAST ASIA

THE SOUTHEAST corner of mainland Asia, together with thousands of islands further south, make up the region of Southeast Asia. On the mainland are the mountainous, forested countries of Thailand, Laos, Vietnam and Cambodia. Great rivers flow through the region, creating fertile valleys where large quantities of crops such as rice and tropical fruits are grown. Thailand also has successful tourist and manufacturing industries. Cambodia, Vietnam and Laos have been devastated by war, although Vietnam now has a growing industrial economy.

Malaysia is made up of the mainland Malay peninsula, and most of northern Borneo. Southern Borneo, together with other islands including Sumatra and Java, is part of Indonesia. The climate is hot and wet, with areas of dense rainforest that are home to many kinds of plants and animals. Malaysia and Indonesia are rich in natural

HNOM PENH

PALEMBANG

INDIAN OCEAN

SOUTH

CHINA

BRUNEI *

HO CHI MINH CITY

MALAYSIA

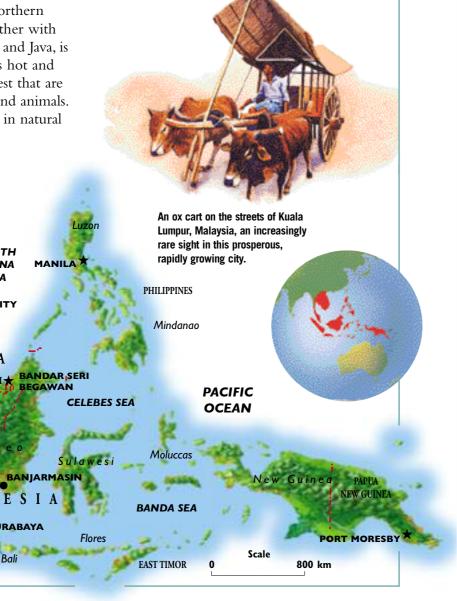
UALA LUMPUR

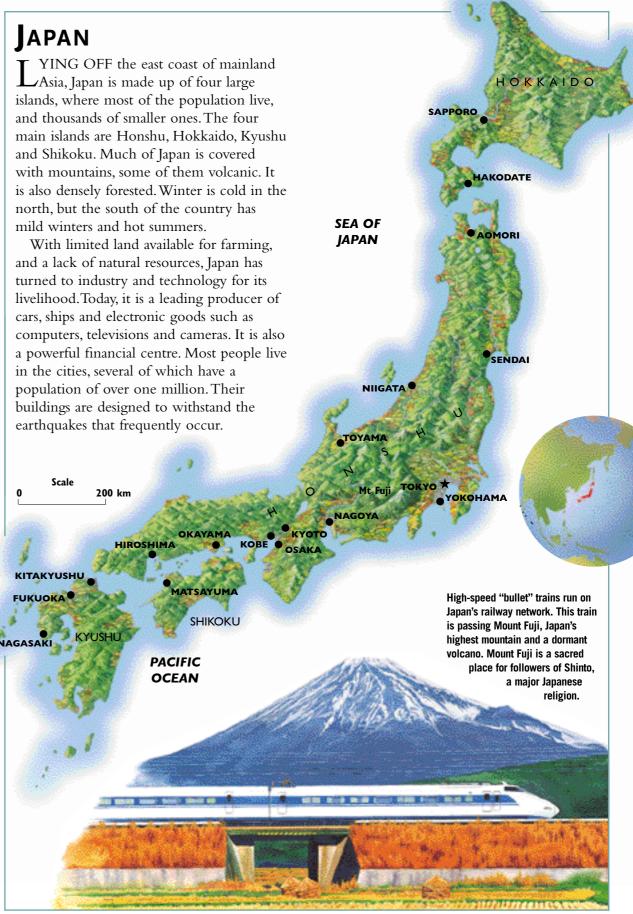
SINGAPORE

resources such as oil, gas and rubber. They also have strong manufacturing industries.

North of Borneo are the Philippines, thousands of small islands, many of which are uninhabited. Although their country is rich in mineral resources, many people are obliged to leave to find work in other countries. Both the Philippines and Indonesia are frequently threatened by tropical storms, volcanoes and earthquakes.

The small countries of Singapore and Brunei are among the world's rich countries. While Brunei has huge resources of oil and gas, Singapore is a worldwide centre of manufacturing and business.





New Zealand is home to

several kinds of birds that

have lost the ability to fly

OCEANIA

AUSTRALIA

↑ PART FROM a long range of Amountains running down its eastern side, most of Australia is flat, hot and dry. It is rich in natural resources such as coal and minerals including gold, copper and iron. The vast interior, or outback, is mostly desert, or dry scrublands. To the east, this





An Australian boy. On the most isolated cattle and sheep stations, far from towns, children must learn their lessons at home. If there is a medical emergency, doctors fly in by aeroplane.

gives way to open grassland—stock-raising country, where Australia's sheep and cattle ranches, or "stations", are situated. With its millions of sheep, Australia is the world's largest producer of wool.

Most Australians live around the coasts, where the climate is cooler and the land fertile. Crops such as wheat and tropical fruits are grown for export, and vineyards produce world-famous wines. A high proportion of people live in the largest cities, such as Sydney, Brisbane and Melbourne. The cities have modern manufacturing industries.

Gibson Desert SOUTH L. Eyre Great Victoria Desert AUSTRALIA GERALDTON KALGOORLIE BROKEN Great PERTH Australian Bight FREMANTLE DELAIDE **Sydney Harbour**

because of a lack of natural predators. One of these, the kiwi, has become the symbol of New Zealand. Others include the rare takahe (left), which lives in the mountains of South Island. NEW ZEALAND

Like its neighbour, Australia, New Zealand is a prosperous country. It farms huge numbers of cattle and sheep, producing large quantities of wool, meat and dairy products for export. Its fertile land and warm climate also make it ideal for vineyards and fruit and vegetables. The power of New Zealand's many rivers, and also the underground heat from volcanic activity on North Island, are harnessed through non-polluting electricity schemes.

The native peoples of New Zealand are the Maoris, who originally came from Polynesia. They still make up about nine per cent of the population, and have retained much of their culture and traditions.



New Zealand includes two main islands, North Island and South Island, and several smaller ones. Most people live on North Island.

population is of European descent, although there are substantial numbers of immigrants from Asia. The small number of native Australians that remain are working to reclaim some of their land and sacred sites.

Scale

CAIRNS

Cape York

Peninsula

500 km

ROCKHAMPTON

NEWCASTLE

TASMAN

SEA

SYDNEY

NBERRA

TASMANIA

OBART

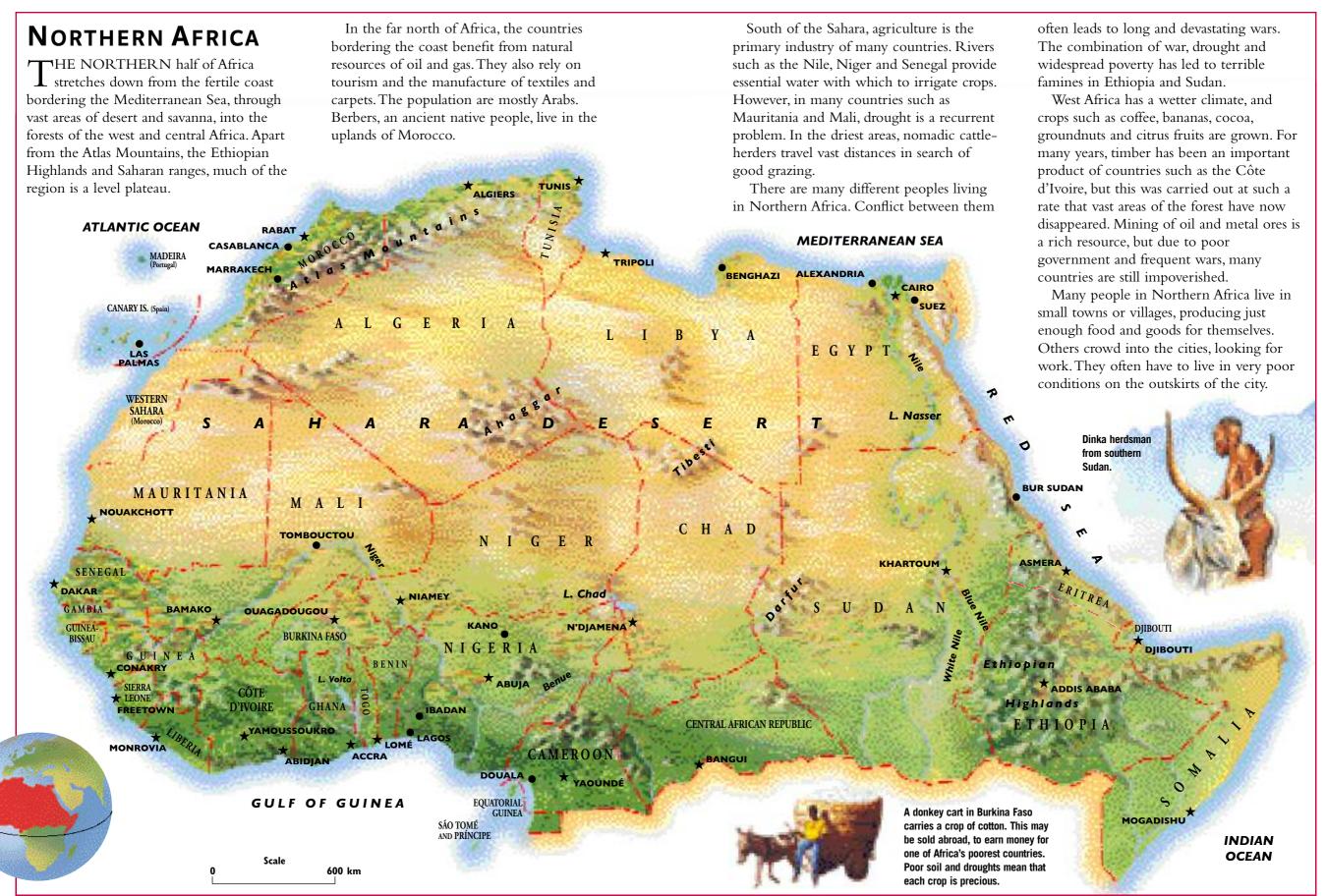
About 200 years ago, the British and

other Europeans began to arrive on the

shores of Australia. They routed many of the native Australians already living there, and

seized their land. Today, much of Australia's

BRISBANE



28


SOUTHERN AFRICA

THE CONGO basin covers much of central Africa. Here, the mighty Congo river winds through dense rainforest, where animals such as the rare mountain gorilla, and a host of bird species live.

land is flat grassland, called savanna, where animals such as giraffes, elephants and lions roam. In the southwest, the savanna gives To the south and east are high plateaux, way to areas of hot, dry desert. In the east, with a cooler, drier climate. Much of the

Earth's crust, known as the Great Rift Valley. huge lakes have formed along a split in the deep valleys, high volcanic mountains and

eastern highlands, crops of tea and coffee are grown for export. Cattle are farmed for copper and gold) and diamonds. Mining is been set up to protect the wildlife. In the Tourism is also important to the savanna Southern Africa is rich in natural resources such as oil, metals (particularly regions, where large national parks have therefore a vitally important industry. their meat and dairy products.



by Portugal until it became independent in 1975. woman wears cream made from ground bark on her skin to protect

This Mozambique

DAR ES SALAAM Zanzibar L A N Z A N I A

papibul

DIATA

INDIAN OCEAN

AMBIA

BENGUELA

Mozom Sque Channel

ZIMBABW

NAMIBIA

BOTSWANA Kalahari

ATLANTIC OCEAN

drops 128 metres into a narrow Zimbabwe border, the Zambezi River

ictoria Falls. To

Countries such as Angola and Mozambique,

with fertile land and rich resources, are

Belt (southern Congo and northern Zambia), large industrial areas are scarce.

Outside South Africa and the Copper

of civil war. Many people are farmers, and nevertheless poverty-stricken due to years

EAST LONDON

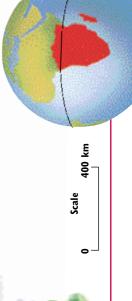
CAPE TOWN

are known as Mosi-oa-Tunya ("the smoke that

produce only enough food for themselves. There are many hundreds of different

clashes between rival groups are frequent. In tribal groups in Southern Africa, with many the worst affected regions, millions of people have fled to neighbouring countries different languages and customs. Violent

to escape the conflicts.



NDEX

Α

Abu Dhabi 20 Accra 28 Addis Ababa 29 Adelaide 51 Afghanistan 21 Africa 28-29, 30-31 Albania 17 Aleutian Islands 4 Alexandria 29 Algeria 28 Algiers 28 Alps, Mountains 11 Amazon, River 8 Amman 20 Amsterdam13 Andes Mountains 8-9

Anguilla 7 Ankara 17 Antigua and Barbuda 7 Antwerp 13 Apennines 15 Appalachian Mountains 5 Argentina 9

Andorra 14

Angola 30

Armenia 18 Asia 20-25 Asmera 29 Assam21 Astana 18 Asunción 9 Athens 17 Auckland 51 Australia 26-27

Austria 13 Azerbaijan 18

Beirut 20

Belarus 16

Belgium 13

Belgrade 17

Belize 7

Benin 28

Berlin 29

Bhutan 21

Bogotá 8

Bolivia 8

17

Brasília 8

Brazil 8

Brunei 24

Brussels 13

В Baghdad 20 Bahamas 7 Bahrain 20 Baikal, Lake 19 Bandar Seri Begawan 24 Bangalore 21 Bangladesh 21 Barbados 7 Barcelona 14 Beijing 23

Ε Ecuador 8 Edinburgh 10 Egypt 29 El Salvador 7 England 10 Equatorial Guinea 28 Eritrea 29 Estonia 12 Bosnia and Herzegovina Ethiopia 29 Europe 10-19

Bosporous, Strait 17 Botswana 31 Bratislava 16 Brazzaville 30

Finland 12 France 11 Frankfurt 13 Freetown 28 French Guiana 8

G

Gabon 30

Gambia 28

Bucharest 17

Budapest 16

Bulgaria 17

Burundi 30

Cairo 29

Cambodia 24

Cameroon 28

Canberra 27

Cape Town 31

Casablanca 28

Central African

Republic 29

Chennai (Madras) 21

Congo-Brazzaville 30

Copenhagen 12

Côte d'Ivoire 28

Cayenne 8

Chad 29

Chicago 5

China 22-23

Chisinau 17

Colombia 8

Congo 30

Corsica 11

Crete 17

Crimea 16

Croatia 17

Cyprus 17

Damascus 20

Delhi 21

Dhaka 21

Doha 20

Dubai 20

Dublin 26

Diibouti 29

Denmark 12

Dar Es Salaam 30

Dominican Republic 7

Czech Republic 16

Cuba 7

D

Costa Rica 7

Chile 9

Canada 6

Caracas 8

Buenos Aires 9

Burkina Faso 28

Burma (Myanmar) 21

Calcutta see Kolkata

Ganges, River 21 Gaza Strip 20 Geneva 13 Georgia 18 Germany 13 Ghana 28 Gibraltar 14 Good Hope, Cape of 31 Grand Canyon 4 Greece 17 Grenada 7 Guatemala 7 Guinea 28

Guinea-Bissau 28

Guyana 8

The Hague 13 Haiti 7 Hamburg 13 Hanoi 46 Harare 31 Havana 7 Helsinki 12 Himalayas, mountains 21 Ho Chi Minh City 24 Honduras 7 Hong Kong 23 Hungary 16

Hyderabad, India 21

Hyderabad, Pakistan 21

Iceland 12 India 21 Indonesia 24 Indus River 21 Iraq 20 Ireland 10 Ireland, Northern 10 Irish Sea 10 Irrawaddy, River 21 Islamabad 21 Israel 20 Istanbul 17 Italy 15

Jaipur 21 Jakarta 24 Jamaica 7 Japan 25 Ierusalem 20 Johannesburg 31 Jordan 20

Κ

Nairobi 30 Namibia 31 Nanjing 23 Kabul 21 Nepal 21 Kalahari Desert 31 Netherlands 13 Kampala 30 Netherlands Antilles 7 Karachi 21 Kashmir 21 New Guinea 24 New Zealand 27 Kathmandu 21 Kazakhstan 18 New York City 5 Nicaragua 7 Kenya 30 Niger 28 Khartoum 29

Nigeria 28 North America 4-7 Kilimanjaro, Mount 30 Kinshasa 30 North Korea 23 Kolkata (Calcutta) 21 Norway 12 Krakow 16

Kiev 16

Kurdistan 20

Kuwait 20

Kyoto 25

La Paz 8

Lagos 28

Lahore 21

Laos 24

Latvia 12

Lebanon 20

Lesotho 31

Liberia 28

Liechtenstein 13

Lilongwe 31

Lima 8

M

Lisbon 14

Lithuania 12

Ljubljana 17

Luxembourg 13

Macedonia 17

Madagascar 31

Madrid 14

Malawi 30

Malaysia 24

Mali 28

Manila 24

Marrakech 28

Martinique 7

Mauritania 28

Melbourne 27

Mexico City 7

Mogadishu 29

Moldova 17

Monaco 51

Mongolia 23

Montenegro 17

Montevideo 19

Mozambique 31

Mumbai (Bombay) 21

Myanmar see Burma

Morocco 28

Moscow 18

Munich 13

Ν

Mississippi, River 5

Mexico 7

Miami 5

Mesopotamia 20

Madras see Chennai

Libva 29

Kyrgyzstan 18

0

Oceania 26-27 Oman 20 Osaka 25 Oslo 12 Ottawa 6

P

Pakistan 21 Panama 7 Panama Canal 7 Papua New Guinea 24 Paraguay 9 Paris 11 Persian Gulf 20 Peru 8 Philadelphia 5 Philippines 24 Phnom Penh 24 Poland 16 Portugal 14 Prague 16 Puerto Rico 7 Pusan 23

Pyongyang 23

OR Qatar 20 Ouébec 6 Quito 8 Rabat 28 Reykjavik 12 Riga 12 Rio de Janeiro 9 Rivadh 20 Rocky Mountains 4, 6 Romania 17 Rome 15 Rotterdam 13 Russia 16, 18-19 Rwanda 30

Sahara Desert 28-29

S

St. Kitts and Nevis 7 St. Lucia 7 St Martin 7 St. Vincent and the Grenadines 7 San Marino 15 San Francisco 4 San Salvador 7 Santiago 9 São Paulo 9 Sarajevo 17 Sardinia 15 Saudi Arabia 20 Scotland 10 Senegal 28 Seoul 23 Serbia 17 Shanghai 23 Sierra Leone 28 Singapore 24 Slovakia 16

Slovenia 17

Somalia 29 South Africa 31 South America 8-9 South Korea 23 Spain 14 Sri Lanka 21 Stockholm 12 Strasbourg 11 Surinam 8 Swaziland 31 Sweden 12 Switzerland 13 Svdnev 27 Syria 20

Taiwan 23 Tajikistan 18-19 Tanzania 30 Tblisi 18 Tehran 20 Tel Aviv 20 Thailand 24 Tibet 22 Togo 28 Tokyo 25 Toronto 6 Trinidad and Tobago 7 Tripoli 28 Tunisia 28 Turkev 17 Turkmenistan 18 T'aipei 23

U

Uganda 30 Ukraine 16 Ulan Bator 23 United Arab Emirates 20 United Kingdom 10 United States of America

Uruguay 9 Uzbekistan 18

Vancouver 6 Vatican City 15 Venezuela 8 Vienna 13 Vietnam 24 Vilnius 12 Virgin Islands 7

W

Wales 10 Warsaw16 Washington, D. C. 5

XY

Xi'an 23 Yangtse, River 23 Yemen 20 Yucatán Peninsula 7 Yukon 6

Ζ

Zambia 31 Zimbabwe 31