Edgington Destination RV Park Alamogordo, NM

Surrounded by trees, Edgington Destination RV Park is located ½ mile from Luz, NM and 10 miles south of Tularosa.



Site Information

34 sites. Full hookup sites. Partial sites. Pull thru sites. Tent sites 20/30/50 AMP service.

Can accommodate any size RV

Amenities/Facilities

Wi-Fi, small washroom, coin operated shower/laundry, picnic pavilion, activity room, picnic tables, BBQ grill, book swap, fax/phone,

Rates

\$24-\$30

Contact Information

6 Edgington Road Alamogordo, NM 88310 575.434.2643 davisj4@wildblue.net

Special Attractions

- White Sands Space Museum
- White Sands Nat'l Park

Recreation

Puzzles, games, free onsite fishing, hiking, darts, exercise equipment

Of Interest

Almond, pistachio, and fruit picking on over 100 acres.

Directions

Two miles north of Alamogordo and .5 mi south of Luz, NM at MM 71 on Highway 54/70. Located on the west side of the highway. Watch for the large windmill and pond surrounded by pine trees.





Enchanted Trails RV Park & Trading Post Albuquerque, NM

On Historic Route 66, Enchanted Trails offers beautiful sunsets, desert vistas, and amazing views. Flanked by three extinct volcanoes, we sit on a high desert mesa overlooking the city of Albuquerque and its sparkling night lights.



Site Information

135 sites. Full hookups. Pull thru sites. 30/50 AMP service. Can accommodate various size RVs

Amenities/Facilities

Wi-Fi, restrooms, laundry, propane, RV supplies, TV lounge, guest mail acceptance, RV storage, Southwest food/jewelry/gifts, dump station, picnic tables, and nearby Camping World.

Rates

\$30

Contact Information

14305 Central Avenue NW Albuquerque, NM 87121 800.326.6317 info@enchantedtrails.com

www.enchantedtrails.com

Special Attractions

- Balloon Rides
- Sandia Peak Aerial Tramway
- Indian Pueblo Cultural Center
- Museums
- Rio Grande Zoo
- Much More!

Recreation

Game room, swimming pool, hot tub, and local area activities.

Of Interest

New Mexico is quite beautiful. You'll find it easy to lose track of time here in the desert southwest where lazy days can be spent relaxing in the poll watching the lizards and roadrunner busy themselves. Or you may prefer to go exploring the area. We're great at making suggestions and would love to help you make your stay a memorable one!

Directions
Take exit 149 off of I40.
Make a right. Turn left onto
North Frontage Rd.
Enchanted Trails is located 1
mile west.





Hidden Valley Resort Albuquerque/Tijeras, NM

Hidden Valley RV Resort and the Land of Enchantment. Regardless of your interest, the rich cultural, historical and geological past of New Mexico offers unlimited opportunity for exploration and adventure.



Site Information

104 sites. Full hookups. Pull thru sites. Tent sites. 30/50 AMP service. Can accommodate RVs up to 48'.

Amenities/Facilities

Restrooms, showers, laundry, picnic area, security, rec building, clubhouse, and playground. Restaurants and gift shop close by.

Rates

\$30

Contact Information

844 B State Highway 333 Tijeras, NM 87059 800.326.2024 hiddenvalleyrv@qwest.net

www.hvrvresort.com

Special Attractions

- Balloon Rides
- Sandia Peak Aerial Tramway
- Indian Pueblo Cultural Center
- Museums
- Zoo
- Much More!

Recreation

Canoeing, kite flying, horseback riding, swimming, fishing, dining, and local area activities.

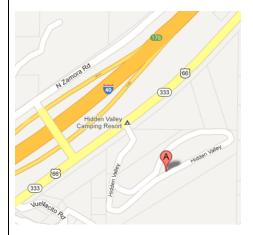
Of Interest

We are confident that you will find an attraction that will pique the most discriminating interest.

We hope your visit will be pleasant and we look forward to your return!

Directions

Take exit 178 off of I40 to South Frontage Rd. Go east and Hidden Valley Resort is at the east end of the gas station.





Leisure Mountain RV Park Albuquerque/Tijeras, NM

Albuquerque is the largest city in New Mexico and has a lot to offer RVers. From the State called "The Land of Enchantment" Albuquerque is full of it. The Southwestern Architecture, art,



jewelry, traditions of the pueblos, casinos, and natural beauty of the Sandia Mountains all enchant the visitor.

Site Information

33 sites. Full hookups. Pull thru sites. 20/30/50 AMP service

Can accommodate RVs up to 40'

Amenities/Facilities

Wi-Fi, restrooms, showers, laundry, picnic tables, clubhouse, BBQ, library, vending machines, and mail & fax service.

Rates

\$25

Contact Information

768 E NM 333 Tijeras, NM 87059 505.407.4575 info@leisuremountain.com

www.leisuremountain.com

Special Attractions

- Balloon Rides
- Sandia Peak Aerial Tramway
- Indian Pueblo Cultural Center
- Museums
- Zoo
- Much More!

Recreation

Ping pong, pool table, card tables, flat screen TV, and local area attractions.

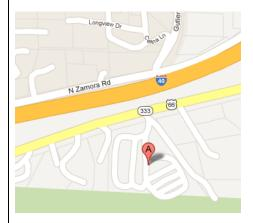
Of Interest

Some of the activities you can do in Albuquerque are skiing, biking and hot air ballooning.

In October the city hosts the International Balloon Fiesta where hundreds of balloons and enthusiasts from all over the world gather to celebrate and compete in hot air ballooning.

Directions

Take exit 178 off of I40. Go west onto Route 66 for .75 mi and Leisure Mountain will be on your left.





Eagle Creek RV Resort Alto, NM

Eagle Creek RV Resort is a perfect home for touring many of
the popular attractions and destinations throughout southern New Mexico. Private & nestled beside

Eagle Creek this resort offers 33 acres with a variety of sites that range from open to wooded & scen

Eagle Creek this resort offers 33 acres with a variety of sites that range from open to wooded & scenic overlooking Eagle Creek

overlooking Eagle Creek.

Site Information

34 spacious sites. Full hookup sites. Pull thru sites. 30/50 AMP service. Can accommodate various size RVs

Amenities/Facilities

Wi-Fi, pavilion, picnic tables, BBQ, laundry, RV storage, lodge suites, fire pits, pond, backs up to national forest, private & gated, family owned & operated

Rates

\$35-\$40

Contact Information

159 Ski Run Road Alto, NM 88312 575.336.1131 eaglecreek@bajabb.com

www.eaglecreekrvresort.com

Special Attractions

• Eagle Creek

Recreation

Hiking/walking trails, lighted chipping & putting green, basketball, horseshoes

Of Interest

We have an abundant of wildlife including deer, elk and a herd of horses who are frequent visitors - you might find that you want to extend your stay!

Directions

Hwy 48 to SR 532 (Ski Run Rd) 1/2 mile

Eagle Creek





Coronado Campground Bernalillo, NM

Coronado Campground is conveniently located on Highway 550, just west of Bernalillo along the Rio Grande. A visit to Coronado Campground offers more than a place to set up camp or enjoy a picnic. Relax and take in an unobstructed view of the beautiful Sandia mountains to the east.



Site Information

23 sites. Partial sites. Pull thru sites. Tent sites. 20/30/50 AMP service. Can accommodate any size RV.

Amenities/Facilities

Dump station, restrooms, and showers.

Rates

\$20-\$22

Contact Information

106 Monument Road Bernalillo, NM 87004 505.980.8256 www.townofbernalillo.org

Special Attractions

- Quiet Waters Paddling Adventures
- Santa Ana Star Casino
- Pueblo of Santa Ana
- Coronado State Monument

Recreation

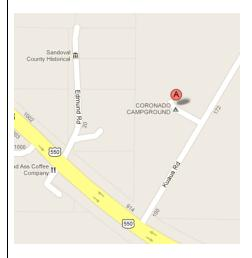
Nearby golf courses and local area activities.

Of Interest

Experience the quiet mystique of the Rio Grande as it flows gently through the valley below. Enjoy New Mexico's spectacular sunrises, and witness the Sandia's' reflecting light from the setting sun.

Tour the adjacent Coronado State Monument with its Indian artifacts and partially restored adobe patio ruins. All this and more, awaits those who stop at Coronado campground, located only 15 miles north of Albuquerque on the Rio Grande in Bernalillo.

Directions
Take exit 42 off of I25 in
Bernalillo. On 550 turn at the
Coronado State Monument
sign.





Kiva RV Park & Horse Motel Bernardo, NM



Nestled amidst many natural and historical sites, Kiva's quiet location can give you the quiet and security you need on your travels. Many guests enjoy our proximity to US Route 60 which provides a cutoff to Interstate 40, in turn avoiding the congestion of Albuquerque.

Site Information

36 sites. Full hookups. Pull thru sites. 20/30/50 AMP service. Can accommodate any size RV.

Amenities/Facilities

Wi-Fi, restrooms, showers, laundry, rec room, fax, clean quiet setting, and on-site owners.

Rates

\$26-\$28

Contact Information

21 Old Highway 60 W Bernardo, NM 87006 505.861.0693 admin@kivarvparkandhorsemotel.com

 $\underline{www.kivarvparkandhorsemotel.com}$

Special Attractions

- Abo Mission Ruins
- El Camino Real
- Balloon Fiesta
- Ladron Mountain
- Sevilletta Wildlife Preserve
- Bosque del Apache
- Observatory

Recreation

Hiking, biking, trail rides, and local area activities.

Of Interest

We enjoy meeting the different guests at our park. There is much to see and enjoy, it is a real adventure. We invite you to visit us in your travels and spend some time to see the wonder of the High Desert of New Mexico.

Directions
Take exit 175 off of I25.
Located just .3 mi from the
Interstate.





Capulin RV Park Capulin, NM

Capulin RV Park is located 27 miles east of Raton, New Mexico and 54 miles west of Clayton, New Mexico on U.S. Highway 64/87. We are approximately 4 hours driving time from Albuquerque, NM and Denver, CO, and 3 hours from Amarillo, Texas.



Site Information

25 sites. Full hookups. Partial sites. Pull thru sites. Tent sites. 20/30/50 AMP service

Can accommodate any size RV

Amenities/Facilities

Free Wi-Fi, dump station, restrooms, showers, laundry, picnic area, security, and fire rings. Country store with gifts and souvenirs is close by.

Rates

\$27

Contact Information

7 S Santa Fe Avenue Capulin, NM 88414 575.278.2921 callhalls@bacavalley.com

www.capulinrvpark.com

Special Attractions

 Capulin Volcano Nat'l Monument

Recreation

Hiking, biking, walking, and local area activities.

Of Interest

We are conveniently located just 3 miles from Capulin Volcano National Monument & Visitor's Center. The Visitor's Center is open 7 days a week, Memorial Day through Labor Day from 7:30 a.m. to 6:30 p.m., and Labor Day through Memorial Day from 8:00 a.m. to 4:00 p.m.

Directions

From 62/180, make a left on Canal Street and travel 4 miles. Carlsbad RV Park will be on your right.





Carlsbad RV Park & Campground Carlsbad, NM

The Carlsbad RV Park & Campground offers full-service accommodations that have the closest access to the national park's main attractions.



Site Information

85 sites. Full hookups. Pull thru sites. Tent sites. 30 AMP service. Can accommodate any size RV.

Amenities/Facilities

Wi-Fi, cable TV, fire pit, groceries, lounge, shade trees, restrooms, showers, cabins, BBQ, picnic tables, and fenced dog area.

Rates

\$42

Contact Information

4301 National Parks Highway Carlsbad, NM 88220 888.878.7275 camping@cavemen.net

www.carlsbadrvpark.com

Special Attractions

Carlsbad Nat'l Park

Recreation

Indoor pool, ping pong, tire swing, playground, darts, billiards, horseshoes, video games, and more.

Of Interest

Just 15 minutes from the Carlsbad entrance.

Directions

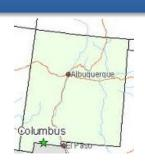
From 62/180, make a left on Canal Street and travel 4 miles. Carlsbad RV Park will be on your right.





Columbus Best RV Park Columbus, NM

Located 30 miles from Deming and 70 miles from El Paso, TX.



Site Information

55 sites. Full hookups. Pull thru sites. Partial sites. 30 AMP service.

Can accommodate any size RV.

Amenities/Facilities

Mexico access

Rates

\$14

Contact Information

800 Highway 11 Columbus, NM 88029 575.531.2125 ima@vtc.net

Special Attractions

Mexico

Recreation

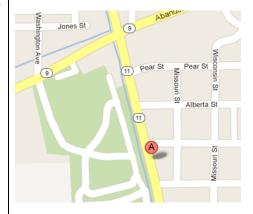
Walking, biking, and hiking.

Of Interest

Short distance from Three Sisters Mountains & Poncho Villa State Park.

Directions

Take exit 8 off of I10 and head west 10 miles to Highway 9.
Travel west on Highway 9 and travel 60 miles to Columbus.
In Columbus, travel north on Highway 11 for .75 mi and Columbus Best will be on your right.





El Rancho Lobo Deming, NM

Adult Park located 12 miles from Deming and 48 miles from Las Cruces, NM.



Site Information

34 sites. Full hookup sites. Partial sites. Pull thru sites. 30/50 AMP service.

Can accommodate RVs up to 45'

Amenities/Facilities

Wi-Fi, game room, clubhouse, dump station, restrooms, showers, laundry, guest phone, email access, RV storage, handicap accessible

Rates

\$20

Contact Information

12235 Maricopa Road NE Deming, NM 88030 575.544.4144 elrancholobo2@gmail.com

Special Attractions

- Historic Walking Tour
- Deming Luna Mimbres Museum
- Marshall Memorial Library
- Shakespeare Ghost Town
- Rockhound State Park

Recreation

Ping pong, horseshoes


Of Interest

Lots of bird watching along with an occasional coyote sighting. There is plenty of wildlife: eagles, hawks, jack rabbits, badgers and deer.

Directions

From I10 exit 102 and go left at the stop sign on Frontage Road. Make a left over the I10 bridge. Make a right at the stop sign and head west on Highway 549. At MM 9, turn right onto County Road B041. Proceed 2.5 mi on the gravel road to the El Rancho Lobo entrance.





Hidden Valley Ranch RV Resort Deming, NM

Hidden Valley Ranch RV Resort is nestled in the high New Mexican desert, surrounded by the foothills of the Cooke's Mountain Range. The resort is but a small portion on the 7,000 acres of open range framed by endless skies, a setting that makes it truly one of the hidden treasures of the southwest. Here you can find quiet solitude, desert beauty and diverse wildlife.

Site Information

160 sites. Full hookup sites. Pull thru sites. 30/50 AMP service.

Can accommodate RVs up to 65'

Amenities/Facilities

Wi-Fi, mail service, restrooms, showers, laundry, video library, propane, rec room, video library

Rates

\$26

Contact Information

12100 Hidden Valley Road NW Deming, NM 88030 575.546.3071 888.546.3071 info@hiddenvalleyranchrv.com

www.hiddenvalleyranchrv.com

Special Attractions

- Historic Walking Tour
- Deming Luna Mimbres Museum
- Marshall Memorial Library
- Shakespeare Ghost Town
- Rockhound State Park

Recreation

Miles and miles of ATV trails, hiking, walking, bird watching, rock hounding, pool table, darts, planned activities, Indian petroglyphs

Of Interest

The absolute tranquility, stark beauty and onsite facilities challenge you to stay and enjoy the ranch, while a wealth of sights and activities beckon to you from the surrounding area.

Directions

From I10 no north on Highway 180 3 mi. and make a right turn on Keeler Road. Proceed 1.4 mi and cross over the cattle guard. Continue 1.3 mi and make a right at the Hidden Valley Ranch sign. Proceed 5 ½ miles to the ranch.





Temperate Zone RV Park **Deming, NM**

Previously known as the Bar S Ranch RV Park. Now under new management and new name. Enjoy country living in a

peaceful setting with incredible views of the surrounding mountains. Our sites have more elbowroom than most parks and they are all pull thru. We also have plenty of wildlife to see in the area and this is a great place to use as your home camp to venture out and take in the wonderful and beautiful SW New Mexico.

Site Information

30 spacious sites. Full hookup sites. Spacious pull thru sites. Shaded sites. 30/50 AMP service. Can accommodate various size **RVs**

Amenities/Facilities

Restrooms, showers, laundry, horse corrals, picnic area, clubhouse, kitchen, woodstove, TV

Rates

\$20

Contact Information

14890 Perrin Road NW Deming, NM 88030 575.545.3061 motodudes@aol.com

www.temperatezonervresort.com

Special Attractions

• Eagle Creek

Recreation

Hiking/walking trails, lighted chipping & putting green, basketball, horseshoes

Of Interest

We have a very nice clubhouse that is open for all tenants to use and feel at home. Showers/restrooms and Laundry. Stay as long as you like. There are lots of places to go in

the area with wonderful sightseeing close by.

Look for this sign from the Hwy:



Directions

TEMPERATE ZONE RV PARK For a change in Lattitudes and Attitudes

> Located 15 miles north of Deming (between mile marker 150 - 149) off Hwy 180 head east 1.8miles on Perrin Rd. we are on the left.





Midway RV Park Dexter, NM

Midway RV Park of Southeastern New Mexico is the premier RV

Park of Chaves County New Mexico. Located just seconds outside of Roswell, and a few minutes outside of Artesia, New Mexico. Whether you are staying in overnight or need a long term RV Park space, Midway RV Park is just what you have been looking for.

Site Information

26 sites. Full hookups. Partial sites. Pull thru sites. Back in sites. 20/30 AMP service. Can accommodate RVs up to 45'.

Amenities/Facilities

Free Wi-Fi and laundry, dump station, handicap accessible, and RV storage.

Rates

\$25

Contact Information

18 Yakima Road Dexter, NM 88230 575.622.0531 suedennis88@hotmail.com

www.midwayrvparknm.com

Special Attractions

- Pecos Flavors Winery
- Alien Zone
- Roswell Historic District

Recreation

Horseshoes, walking, biking, and local area activities.

Of Interest

We are pet friendly!

Midway RV Park is known for its low prices. When traveling through Roswell, Dexter or Artesia New Mexico the only stop you need to make.

We offer ample space for your camper or RV with all the hook ups you need. Be sure to call or stop by Midway RV Park during your next trip.

Directions 7 miles south of Roswell.

MIDWAY RV PARK





Elida RV Elida, NM

Located 25 miles from Portales and 60 miles from Roswell, NM.



Site Information

21 sites. Full hookups. Pull thru sites. 30 AMP service

Can accommodate any size RV

Amenities/Facilities

Peaceful atmosphere.

Rates

\$30

Contact Information

39857 US 70 Elida, NM 88116 575.274.6392 indian4665@yucca.net

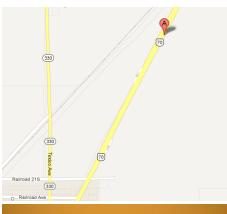
Special Attractions

• Portales Golden Library

Recreation

Lots of wildlife watching! You'll see deer, antelope, quail, and a variety of birds.

Directions Located on the southeast corner of US 70 and NM 114.





Cottonwood RV Park Espanola, NM

We are located ½ mile south of Espanola, New Mexico. We are 23 miles north of Santa Fe, New Mexico, and are approximately 85 miles from the Albuquerque International airport.



Site Information

40 sites. Full hookups. Pull thru sites. Back in sites. Tent sites. 30/50 AMP service.

Can accommodate RVs up to 40'

Amenities/Facilities

Wi-Fi, massage center, beauty salon, showers, restrooms, laundry, yoga/Zumba studio, and grill/camp fire area.

Rates

\$28

Contact Information

62 Sombrillo Rd. Espanola, NM 87532 505.753.6608 mtzmona@hotmail.com

www.cottonwoodrv.com

Special Attractions

- · San Juan Pueblo
- Chimavo
- Bandelier Nat'l Monument
- Taos Ski Valley
- Santa Fe Opera
- Much More!

Recreation

Nearby casino, golf courses, walking, biking, and local area activities.

Of Interest

Located in the beautiful Espanola Valley!

Directions

Travel north on St. Francis Dr until it changes to Highway 84. Proceed N about 24 mi. When you enter Espanola you will see the Dream Catcher Theater on the right. Cottonwood RV Park will be the next entrance after the theater.





Coachlight RV Park Las Cruces, NM

The Coachlight Inn is a professionally-operated facility.



We take great pride in the cleanliness and decor of the motel and RV Park and believe the comfort of our customers is our top priority. And, as travelers from all over the country can attest, The Coachlight Inn **is** a comfortable place to stay.

Site Information

33 sites. Full hookups. Pull thru sites. Partial sites. 30/50 AMP service. Can accommodate any size RV.

Amenities/Facilities

Wi-Fi, 24-hour security, showers, laundry, rec area, playground, BBQ, fax, pay phone, mail acceptance, and restaurant.

Rates

\$36

Contact Information

301 South Motel Blvd. Las Cruces, NM 88007 575.526.3301 coachlight@zianet.com

www.zianet.com/coachlight

Special Attractions

- NM Farm & Ranch Heritage Museum
- Dripping Springs Natural Area
- Old Mesilla Village
- White Sands Missile Range

Recreation

Swimming pool, hiking, biking, and local area activities.

Of Interest

Located 60 miles from Deming and 45 miles from El Paso, TX.

Directions

Exit 139 from Interstate 10 at Motel Blvd.





Arrowhead RV Park Logan, NM

Located 25 miles from Tucumcari and 68 miles from Dalhart, TX.



Site Information

35 sites. Full hookups. Pull thru sites. Concrete pads. 30/50 AMP service.

Can accommodate RVs up to 70'

Amenities/Facilities

Wi-Fi, dump station

Rates

\$25

Contact Information

503 N Hwy 54 Logan, NM 88426 575.487.2655 nathan11850@yahoo.com

Special Attractions

• Dinosaur Museum

Recreation

Boating and fishing on Ute Lake located 3 miles away.

Directions

At the Hwy 54/NM 39 junction, make a right onto Access Rd. Continue 300' to the Arrowhead entrance.





Western Motel & RV Park Magdalena, NM

Our popular and private RV Park is conveniently located directly behind our motel on the same property.



Site Information

14 sites. Full hookup sites. Pull through sites. 30 AMP service.

Can accommodate RVs up to 42'

Amenities/Facilities

Restroom, shower, gazebo with benches

Rates

\$48

Contact Information

404 1st Street Magdalena, NM 87825 575.854.2417 <u>westernmotel@gilanet.com</u>

www.thewesternmotel.com

Special Attractions

- Ghost Towns
- Historic Magdalena
- Box Car Museum
- Bosque del Apache Wildlife Refuge
- San Mateo Mountains
- Alamo Navajo Reservation
- Old Kelly Mine

Recreation

Sightseeing, hiking, BBQs

Of Interest

Don't forget to check out the Very Large Array which is the world's premier astronomical radio observatory, the Langmuir Lightning Lab and much more.

Directions

Head south from Albuquerque on I25 to Socorro, NM. Take Highway 60 west 26 miles.





Turner Inn & RV Park Mountainair, NM



Turner Inn and RV Park is an authentic 1950's style "auto court" motel made famous by Route 66. We are located at the geographic center of New Mexico in the Town of Mountainair at an elevation of 6495'.

Site Information

27 sites. (7) 50 AMP sites. (20) 30 AMP sites. 22 pull thru sites. Tent sites.

Can accommodate any size RV.

Amenities/Facilities

Wi-Fi, restrooms, showers, laundry, DVD rental, snacks & beverages located in the office, exercise room, BBQ and patio area.

Rates

\$24-\$26

Contact Information

303 E Hwy 60 Mountainair, NM 87036 505.847.0248 888.847.0170 turnerinnandrvpark@yahoo.com

www.turnerinnandrvpark.com

Special Attractions

- Manzano Hawk Watch
- Bosque Del Apache
- Cibola National Forest
- Int'l Balloon Festival
- Indian Gaming
- Abo Ruins
- Gran Quivira Ruins

Recreation

Hiking, horseback riding, arts & crafts, and antique shopping

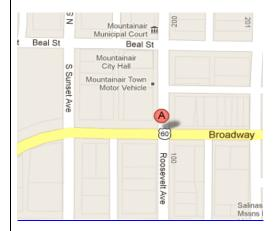
Of Interest

Turner Inn has hosted guests from all over the world, including the United States, Europe, Asia, and Australia!

Directions

Take 41 south off of I40 until you reach Highway 60. Head west on Highway 60 and Turner Inn & RV Park will 11 miles ahead on your right.

Please use the park's directions, or put the park's street address into Google Maps at https://maps.google.com





Middle Of Nowhere RV Park Orogrande, NM

Located just 35 miles from Alamogordo, and 40 miles from El Paso.



Site Information

20 sites. Full hookups. 30/50 AMP service.

Can accommodate any size RV

Amenities/Facilities

Wi-Fi, convenience store, restaurant, and gas station.

Rates

\$20

Contact Information

1805 Highway 54 Orogrande, NM 88342 575.437.3103

Special Attractions

- Orogrande Mine Tours
- Gold Prospecting

Directions

Travel US 54 north toward Alamogordo and continue about 40 miles to Orogrande.





Questa Lodge, LLC Questa, NM

This is a quiet property in a relaxing, picturesque environment. Questa is just 24 miles north of Taos, NM., 13 miles from Red River, and 20 miles from the Colorado border. Conveniently located to area attractions and the resort town of Red River.



Site Information

28 sites. Full hookups. Tent sites. 30/50 AMP service. Can accommodate various size RVs.

Amenities/Facilities

Wi-Fi, fax service, dump station, restrooms, showers, laundry, picnic tables, satellite TV (\$), playground, picnic tables, and grills.

Rates

\$32

Contact Information

8 Lower Embargo Road Questa, NM 87556 575.586.9913 reservations@questalodge.com

www.questalodge.com

Special Attractions

- Carson Nat'l Forest
- Eagle Nest
- Wild Rivers Rec Area
- Taos
- Red River
- Hot Springs

Recreation

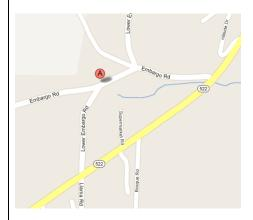
Fishing hiking, horseshoes, pond, and local area activities.

Of Interest

The beautiful Enchanted Circle, Carson National Forest and the Rio Grande River offer some great hiking and fishing. The beautiful Red River is accessible from the Questa Lodge park and great for kids' fishing.

Directions


Take NM Highway 522 North to Questa. Make a right at the Mustang Gas station. Travel .3 miles and before you get to the small bridge crossing the Red River you will see Questa Lodge on the right.





Pendaries RV Resort Rociada/Pendaries, NM

Pendaries RV Park is located 22 miles north of Las Vegas, NM. We are situated in an area of tall Ponderosa Pines bordering the national forest.



Site Information

50 sites. Full hookups. 30/50 AMP service. Can accommodate various size RVs.

Amenities/Facilities

Wi-Fi, clubhouse w/TV, bath house, country store, welcome center, Ponderosa Pines trees, lots of space, laundry, and propane.

Rates

\$30

Contact Information

PO Box 697 Rociada, NM 87742 800.820.8304 rvrociada2@yahoo.com

www.pendariesrvpark.com

Special Attractions

- Santa Fe Nat'l Forest
- Carson Nat'l Forest

Recreation

Horseshoes, shuffleboard, nearby fishing, golf course, and driving range.

Of Interest

The Rociada Valley leads up into the Sangre de Cristo Mountains of northern New Mexico. The small village of Rociada sits at the head of the valley, and offers beautiful views of the area. While cattle ranching is still very much a major activity in the area, the mountains, the Pecos Wilderness, and the beautiful Pendaries Golf Course attracts a steadily increasing number of visitors.

Directions

Take exit 347 off of I25 and go .8 mi to Mountain View Road.

Make a right onto 7th St and .9 mi to Sapello. Make a left at the gas station and follow the signs to Rociada. Pendaries RV Resort will be up ahead on the right in 10 miles.





Rusty's RV Ranch Rodeo, NM

A full service RV Park in a scenic western setting with 1/4 Acre sites full hookups, complete with High Speed (Wi-Fi) Internet. Bright clean laundry room in a relaxed country atmosphere. We are located just 6 miles from Rodeo, NM and 9 miles from Portal, AZ.



Site Information

40 sites. Full hookup sites. Pull thru sites. 30/50 AMP service.

Can accommodate various size RVs

Amenities/Facilities

Wi-Fi, lava rock fire pits, comfort station, laundry, office, store, portable horse corrals

Rates

\$24

Contact Information

22 Estrella Parkway Rodeo, NM 88056 575.557.2526 info@rustysrvranch.com

www.rustysrvranch.com

Special Attractions

- Trail Riding
- Equestrian Center
- Astronomy
- Chiricahua Mountains
- Peloncillo Mountains

Recreation

hiking, birding, horseback riding, lawn games

Of Interest

Come and experience the fantastic 360 degree mountain range views!

Directions

Take exit 5 off of I10 onto Highway 80 and proceed 23 miles. Rusty's RV Ranch is located .25 mi north of Hwy 9 and Hwy 9 will dead end at NM Hwy 80.





Along the River RV Park Ruidoso, NM

Along the River RV Park

Whether you are a first-time camper with us or have been here before, Along the River has a campsite for you. We offer more than a place to stay, we present a delightful and memorable experience.

Site Information

35 sites. Full hookups. Pull thru sites. Back in sites. River sites. 20/30/50 AMP service. Can accommodate RVs up to 60'.

Amenities/Facilities

Wi-Fi, restrooms, showers, laundry, picnic area, BBQ, fire rings, playground, large cottonwood trees, cabin/lodge rental, and paved highway frontage, on the Bonito River.

Rates

\$38

Contact Information

127 State Highway 37 Ruidoso, NM 88355 575.336.4444 alongtheriver37@yahoo.com

www.ruidosopark.com

Special Attractions

- Smokey Bear Nat'l Park
- Lake Bonito
- Three Rivers Petroglyph
- White Sands Nat'l Monument
- Much More!

Recreation

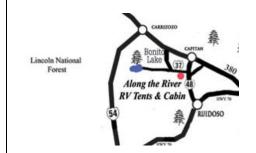
Fishing, hiking, biking, and local area activities.

Of Interest

After enjoying some of the nearby attractions of this beautiful area, you may want to just relax in the park enjoying awesome mountain views, wildlife, and star studded nights by your campfire away from the hustle and bustle of town.

Directions

Take Highway 48 north and make a left on Highway 37.
Travel .2 mi and Along the River will be located on the left.





Chama River RV Park & Cooper's El Vado Ranch Tierra Amarilla, NM

Just 15 miles from Tierra Amarilla, and 30 miles from Chama, NM.



12 sites. Full hookups. Back in sites. 20/30/50 AMP service

Can accommodate RVs up to 40'

Amenities/Facilities

Dump station, phone, picnic tables, boat launch, groceries, bait/tackle, propane, ice, and .hunting licenses

Rates

\$22

Contact Information

3150 NM Highway 112 Tierra Amarilla, NM 87575 575.588.7354

Special Attractions

• Chama River

Recreation

Fishing, hiking, and all other outdoor activities.

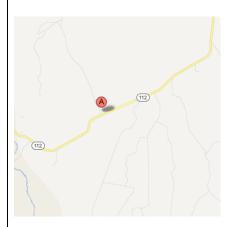
Of Interest

RV Park is within walking distance from Chama River.



Directions

Take I25 to 550. Go north through Cuba, then get on Highway 96. Take Highway 112 to El Vado Dam and cross over following 112 to the park.





Monticello RV Park Truth or Consequences, NM

Monticello RV Park

Your comfort is our goal. We have created a restful

retreat that you can think of as your home away from home when you're in the area. We offer services for any traveler, whether you're on business or your journey is for pleasure. When you plan your visit, consider us for your stay.

Site Information

69 sites. Full hookups. Large pull thru sites. Tent sites. 30/50 AMP service.

Can accommodate various size RVs.

Amenities/Facilities

Restrooms, showers, laundry, rec room, RV/boat storage, convenience store, and gas.

Rates

\$22

Contact Information

6 Crappie Road Truth or Consequences, NM 575.894.6468 hangonridernm@hotmail.com

www.monticellorvpark.yolasite.com

Special Attractions

• Elephant Butte Lake

Recreation

Fishing, boating, jet skiing, on Elephant Butte Lake, and ATVing.

Of Interest

Located 10 miles from Elephant Butte.

Directions

Take exit 89 off of I25. Travel east 5.5 mi to Monticello RV Park on the left.





Kiva – Aok RV Park Tucumcari, NM

Nestled under the clear blue turquoise skies of Eastern New
Mexico, make your next RV destination **TUCUMCARI TONITE!** Where Historic Route 66, Tucumcari
Mountain, the Wild West and 2 nearby Lakes all meet for one Great Escape. Whether you're into The
Grapes of Wrath and The Mother Road, Antiques, Art, Boating, Curios, Dinosaurs, Fishing, Golf, Horses,
Hot Rods, Hunting, Rodeos or otherwise... You'll be sure to find somethin' special for you or the whole
Posse, while bunk'n with us!

Site Information

29 sites. Full hookup sites. Pull through sites. Back in sites. 30/50 AMP service.

Can accommodate various size RVs

Amenities/Facilities

Wi-Fi, cable TV, restrooms, showers, laundry, BBQ, picnic tables, large shade trees, lighted fountain pond, dump station, picnic tables, security

Rates

\$38

Contact Information

1416 E Route 66 Blvd Tucumcari, NM 88401 575.461.1561 kivarvpark@gmail.com

www.kivarvpark.com

Special Attractions

- Antiques & Curios
- Air Show
- Art Galleries
- Bluegrass Music
- Dinosaur Museum
- North America Wind Research Center
- Ute Lakes
- Rodeos
- Much More!

Recreation

Sightseeing, hiking, BBQs

Of Interest

Make sure you check out our mural titled "The First RV" which was painted by a local artist.

Directions

Kiva RV Park

I40 e'bound, get off at exit 335 and make a left onto Route 66 Blvd. Continue about 2 mi and Kive-Aok RV Park will be on your left.





Cactus RV Park Tucumcari, NM

On Historic Route 66 less than 2 Miles from Exit 332 off Interstate 40.



Site Information

40 sites. Full hookups. Partial Sites. Pull thru sites. Back in sites. 30/50 AMP service

Can accommodate various size RVs.

Amenities/Facilities

Wi-Fi, security, cable TV, dump station, ice, and on site manager.

Rates

\$30

Contact Information

1316 E Tucumcari Blvd.
Tucumcari, NM 88401
575.461.2501
cactusrvpark@qwestoffice.net

www.cactusrvpark.com

Special Attractions

- Teepee Curio Shop
- Historic Railroad Depot
- Restaurants

Recreation

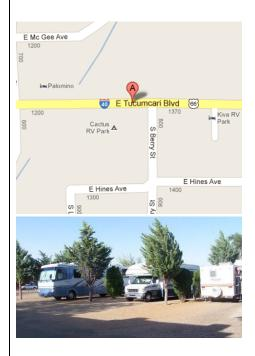
Nearby golf, movie theater, and local area activities.

Of Interest

Nearby laundry, convenience stores, and auto parts.

Directions

Exit 332 {McDonald's (1)}, Then North to Historic Route 66 - the next large Traffic Light (slightly over 1 mile), Right Turn at Historic Route 66 (2) and then 0.7 mile, stay in Right Lane. Slow to 20mph after NAPA Autoparts (3). Past Del's Restaurant (4) to Cactus RV Park. We're only 1/3/4 miles from McDonald's.



Western Sky's RV Park Vado, NM

Situated near the foothills of a picturesque mountain range with a beautiful mesa across the Mesilla Valley, this RV Park has the creature comforts, easy access, and convenient location seconds from the highway that keeps campers coming back for more!



Site Information

71 pull through sites, with 20/30/50 AMP service. Can accommodate any size RV

Amenities/Facilities

Free cable TV, Wi-Fi, Internet & courtesy phone are available in the office, laundry, 1 bathhouse with 3 showers and 3 toilets

Rates

\$38-\$40

Contact Information

16201 Las Alturas Drive Vado, NM 88072 575.233.2573 westernskys@info.com

www.westernskysrvpark.com

Special Attractions

- Red Lava Cliff Volcano
- Great views of the Oregon Mountains

Recreation

Nature trails, dog walk, basketball, horseshoes, large shade trees

Of Interest

- Unlimited camping!
- 15 miles from Las Cruces
- 20 miles from El Paso, TX

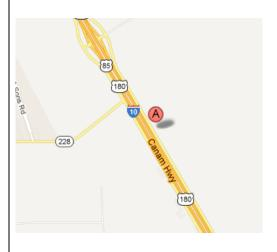
Directions

I10 E'bound: Get off on exit 155 and turn left over the Interstate and then right onto Frontage Rd. Western Sky's is located just ¼ mile on the left.

I10 W'bound: Get off on exit 155 and turn right and then take the 1st left onto Frontage Rd. Western Sky's will be on your left ¼ ahead.

Please use the park's directions, or put the park's street address into Google Maps at

https://maps.google.com



El Rancho Vaughn, NM

Located on beautiful Thunder Bay River and Lake Wynah. Fantastic Lake Huron diving area, fishing charters, many nearby golf courses, and good old town shopping. THERE IS SOMETHING FOR EVERYONE!



Site Information

12 sites. Full hookup sites. Pull thru sites. Back in sites.

Can accommodate various size RVs

Amenities/Facilities

Restrooms, showers, nearby convenience store

Rates

\$32

Contact Information

285 Pine Street Vaughn, NM 88353 575.584.2675

Special Attractions

Catfish Falls

Directions

Located at the Highway 285/60-54 junction in Vaughn across from Allsups.



