

Henri Boulet, Executive Director LA 1 Coalition

Securing Louisiana Highway 1 during Accelerated Coastal Change

Subsidence & SLR are challenging Louisiana's coastal infrastructure

Year - 2009

Year - 2100



Map: Blum, M.D., and H.H. Roberts (2009), Drowning of the Mississippi delta due to insufficient sediment supply and global sea-level rise, *Nat. Geosci.*, 2, 488-491. Using the GPS Surveying Equipment and the C4G Real Time Network, we know LA 1 lost over 1 foot of elevation in just 20 years.





LA 1 is the nation's Poster-Child for Critical, At-Risk Infrastructure.





LA 1 during Hurricane Isaac, looking South for 19 miles to Fouchon.



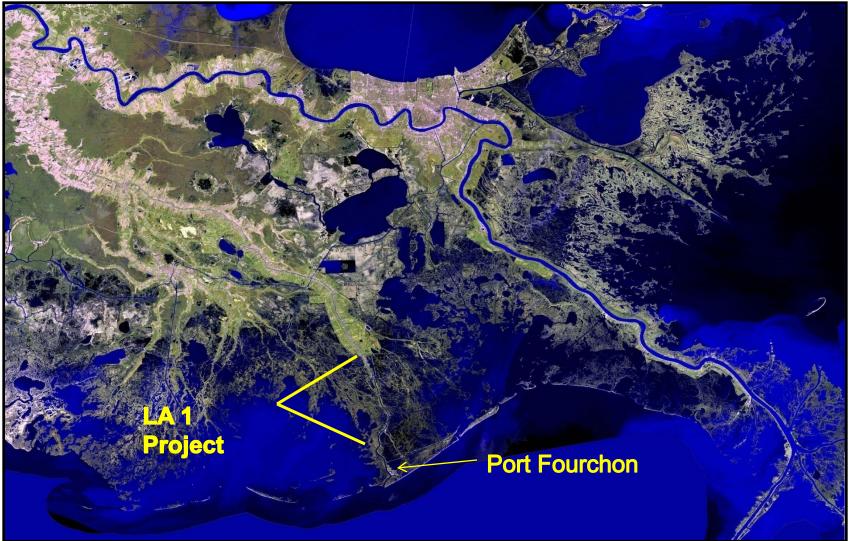
Road Closures over the last 10 years have increased

Hurricane Lilly - September 21, 2202 Hurricane Isidore - September 26, 2002 Tropical Storm Bill - June 30, 2003 Hurricane Ivan - September 15, 2004 Tropical Storm Matthew - October 10, 2004 Hurricane Cindy - July 5, 2005 Hurricane Dennis - July 13, 2005 Hurricane Katrina - August 29, 2005 (4 day closure) Hurricane Rita - September 26, 2005 (5 day closure Hurricane Gustav – August 31, 2008 (5 day closure) Hurricane Ike – September 11, 2008 (6 day closure) Tropical Storm Lee – Friday, September 16, 2011 (3 day closure) Hurricane Issac – Tuesday, August 28, 2012 (4 day closure)

Category 1 Hurricane Isaac brought unprecedented damage to LA 1.




LA 1 Project -19 mile Elevated Highway from Levee southward to Port Fourchon.



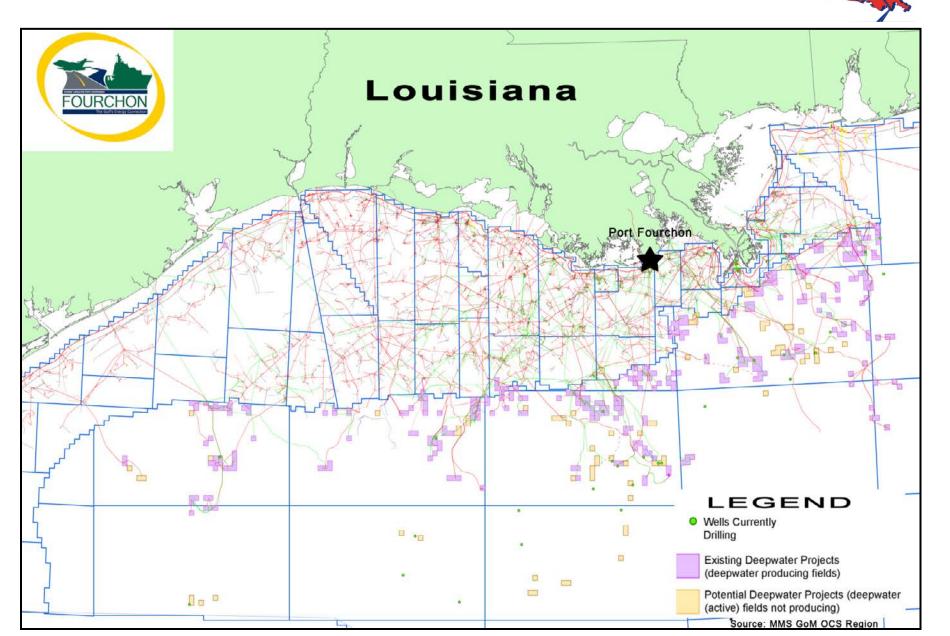
Port Fourchon relies on LA 1 as its sole highway access for supplies.



Reopening Fourchon immediately after storms calms national energy markets



Fourchon serves 90% of Deepwater



LA 1 Coalition

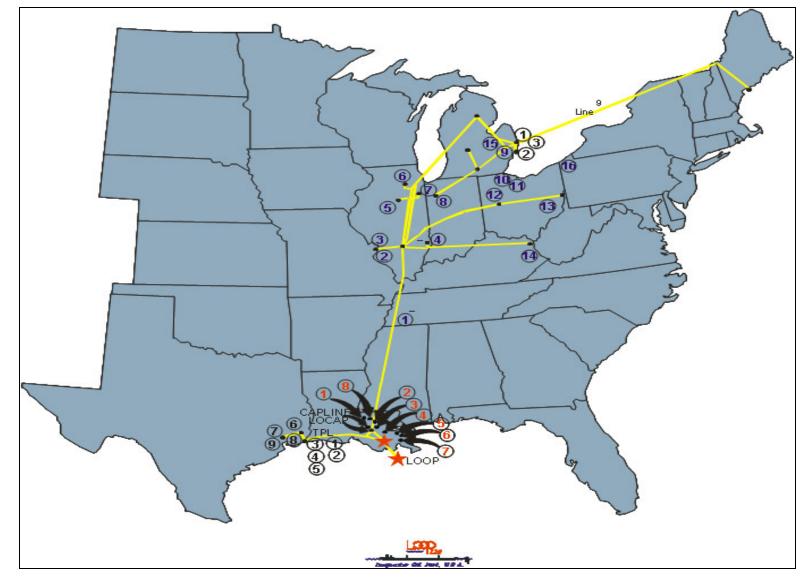
LOOP – The Nation's Only Dewater Oil Port





LOOP is Connected to 50% of the Nation's Refineries

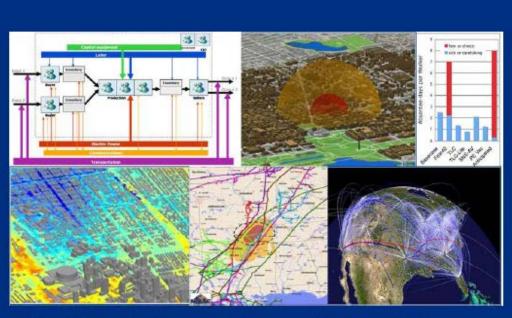




Louisiana's only inhabited barrier island, Grand Isle, also relies on LA 1.



U.S.D.H.S. performed an Assessment of Consequences of Disruptions to LA 1 in 2011. \$7.8 billion of loss GDP is at risk



LA 1 Coalition

National Infrastructure Simulation and Analysis Center Risk Development and Modeling Branch Homeland Infrastructure Threat and Risk Analysis Center Office of Infrastructure Protection

In Collaboration with

The National Incident Management Systems and Advanced Technologies Institute at The University of Louisiana at Lafayette

Louisiana Highway 1/Port Fourchon Study

July 15, 2011



LA1Coalition

USDHS Assessment Findings:

- Estimates up to \$7.8 Billion in Loss GDP with a 90 day outage of LA 1
- Estimates reduction in 160 millions of barrels of oil and 320 billions of cubic feet of natural gas over 10 yr. with an outage of LA 1 which coincides with OCS damage from a major hurricane.
- Estimates 25% capability of substitution port facilities fulfilling national need

The elevation of LA-1 will become increasingly inundated even if the present day relative sea level rise (RSLR) remains constant in the future.

Estimated Effects of RSLR on Frequency and Duration of Inundation for Leeville, LA using observations 1987-1990 and then projecting this 4-year time period forward using present rate of sea level rise

Using "5%" LA-1 elevation of 0.78m NAVD88 (1993) Occurrences of Duration of Inundation Elevation Rise Inundation (over 4-years) (over 4- years) Above 1990 MSL (hours (percent of total **RSLR** rate **4-yr Time Period** mm/yr) (# of tides) time)) (meters) 1987-1990 0 (0%) 9.24 0 2027-2030 9.24 124 960(6%) 0.3 2047-2050 9.24 1127 19163(55%) 0.6 33699(96%) 2097-2100 9.24 1.0 1334



Vulnerability Documentation by Federal Agencies helps educate policy makers

GAO United States Government Accountability Office Report to Congressional Requesters

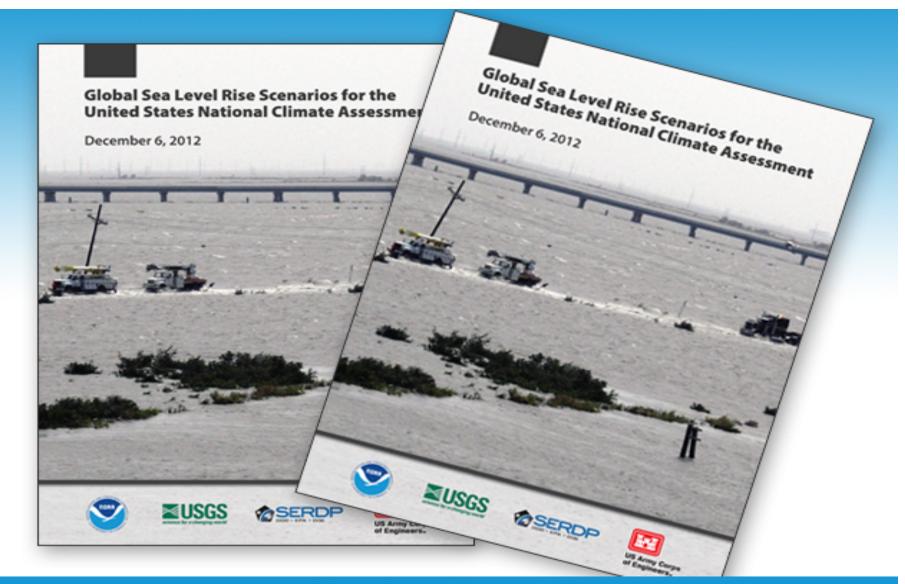
CLIMATE CHANGE

Future Federal Adaptation Efforts Could Better Support Local Infrastructure Decision Makers



April 2013

Citings in studies also support needs.



Download the report

Industry studies amplify concerns:

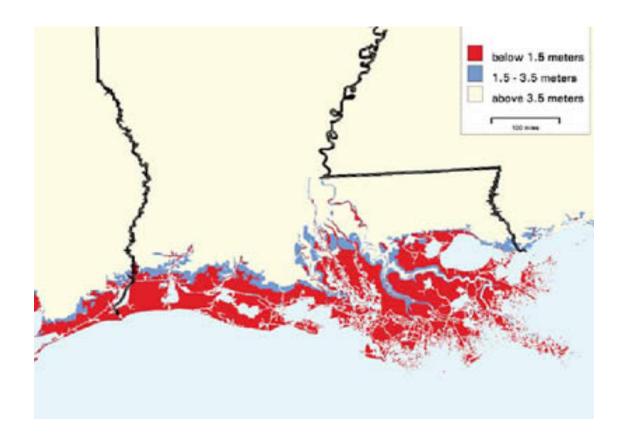


•Rise in sea level of 1.0 m by 2100;

•Rise in sea surface temperature 3°C;

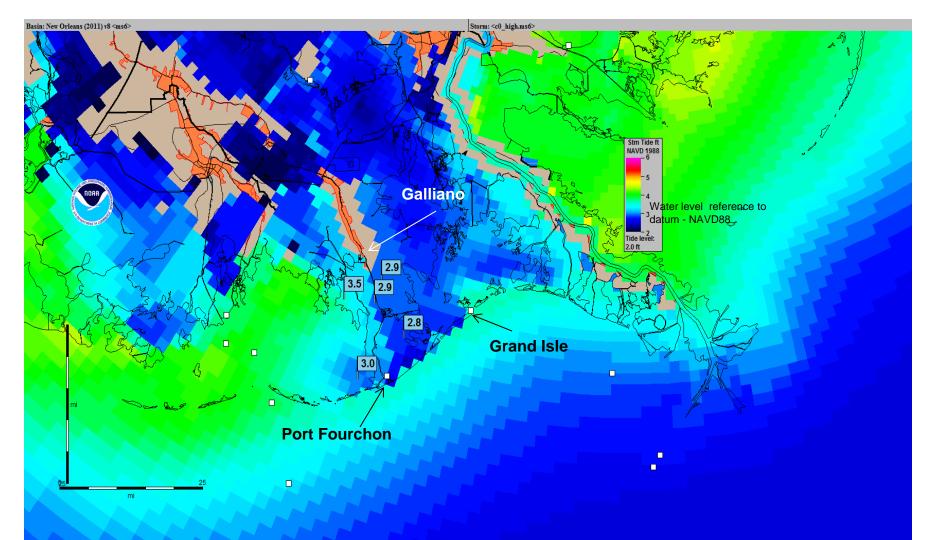
•Intensified storms and storm surge

•Subsidence 1.0 m by 2100



Source: Entergy Gulf Coast Adaptation Study, October 2010

Weak Tropical Storms at Port Fourchon will Inundate LA 1 to the point of closure.



Good News: Of 19 miles of needed bridge, 1/2 built.





\$165 million Leeville Bridge opened in 2009



www.gulfcoastairphoto.com Slidell, LA 985.788.3458 "Ready when you are."

\$153 million Port Fourchon-Leeville Elevated Highway opened in 2011.





The elevated highway (background) replaced the existing at-grade highway.






LA 1 Toll Road Source of Funds

Project Funding Summary	
SOURCE OF FUNDS	Expended as of 3/20/2011*
Bonds / TIFIA Loan	\$ 140,489,780
Federal Earmarks	\$ 59,042,453
Federal Formula Funds	\$ 62,470,440
State TTF	\$ 6,749,106
State General Fund Surplus	\$ 63,706,255
State GO Bonds	\$ 60,000
CIAP / Local/ NOAA Funds	<u>\$ 36,165,432</u>
TOTAL	\$ 368,683,466

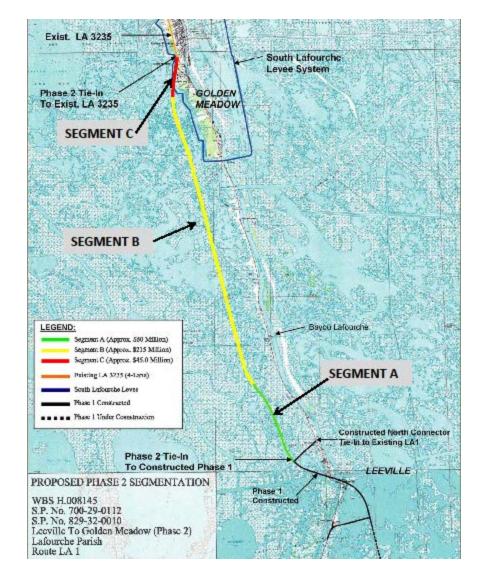
Port Fourchon contributed \$3.5 million for dredging and mitigation (not included in total)

Local community is tolling themselves for 35 years which funded initial construction.



Segmenting Phase into 3 Projects for \$60million, \$215 million, & \$46 million.

LA 1 Coalition



The project will be built with an Environmentally-Friendly method.



LA 1 Coalition

Funding Sources being pursued:

- •State Funds
- Corporate Contributions
- Restore Act funds
- •U.S.D.O.T. Grant Funds
- •OCS Royalty Sharing funds