

InfoAsset Solution – Work Management

Asset Discovery Through Manhole and GPS Surveys

Tony Andrews

15th November 2019



Innovyze Asset Management Product Portfolio and Solutions

InfoAsset 2019.2

Description



Asset Information Management



Read Only Asset Information Management



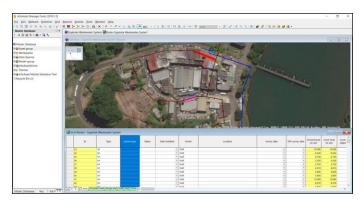
Field Mobile Asset Management



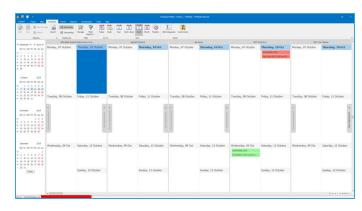
Web Enabled Asset Information Management



Risk based capital planning tool



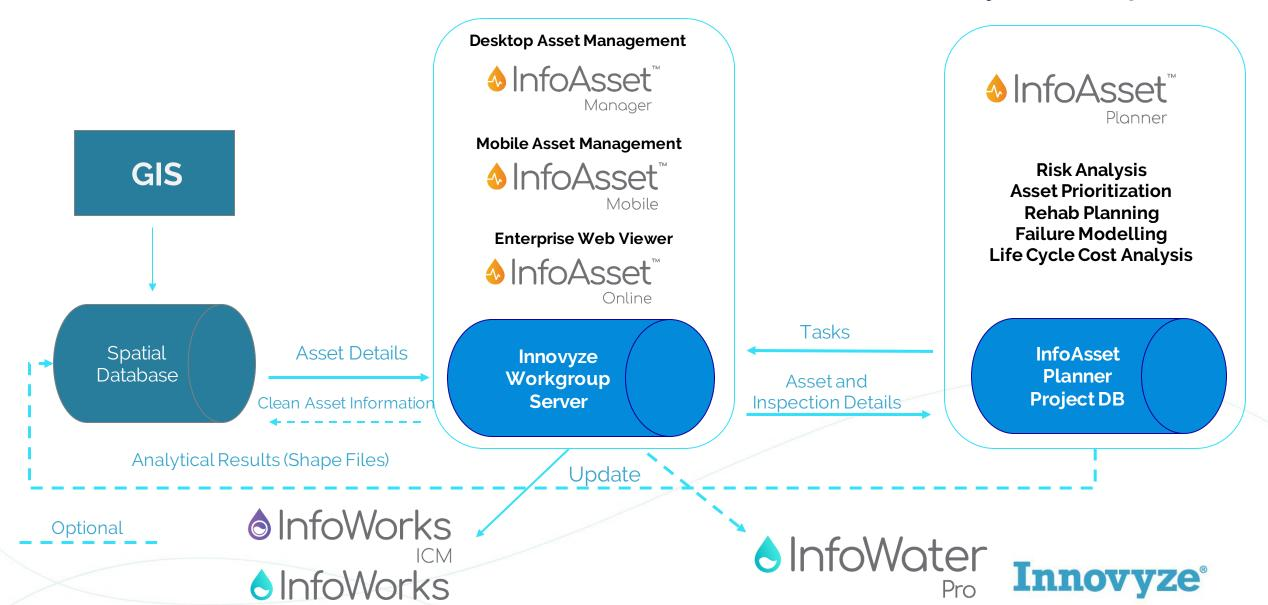




Data Management, Inspections, Condition Assessment, Incidents, Work Orders

WS Pro

Risk Based Decision Support Analytics for Cap. Maint.



Demonstration







Welcome to InfoAsset Online

Sign in using your Windows username

tony andrews		1
	2	0

LOGIN Session timed out or was cancelled

Installation

- Easy to install and configure zip file, web service on server
- No installation for the InfoAsset Online Client web browser
- On premise or off-premise Cloud deployment

Usability

- Easy to use web browser not IE11
- Any device anytime as long as on internet
- Supports mobile tablet/phone gestures
- Windows Active Directory Log-in
- Security user roles and permissions inherited from InfoAsset Manager

Licensing

- Annual Subscription License
- First come first served licensing
- Two (2) free Client Licenses per account, 1 server publishing 2 networks
- Must be floating license
- Multiple Tabs in same Browser single license
- Session time out and license surrender due to inaction

Pre-requisites

- InfoAsset Manager a Pre-requisite
- Workgroup Database requirement

Integration

- Esri ArcGIS Online Web Map require esri license
- OpenLayers supports OpenStreetMap, Bing Roads, Bing Aerial require Bing Maps Key
- Codec transcoding and variable bit rate service free of charge
- Azure, AWS, Google Drive video streaming and storage no Innovyze SaaS



- Web Server Web Service publishes data and information managed in Workgroup Data Server and maintained by InfoAsset Manager, InfoAsset Mobile
- Web Client Web browser (Chrome, Edge etc.) read only viewer of all data via Map, Property Viewer, Long Section Profile, 3D CCTV Pipe Viewer, Object Chooser, Selection Grid, video replay, document viewer.

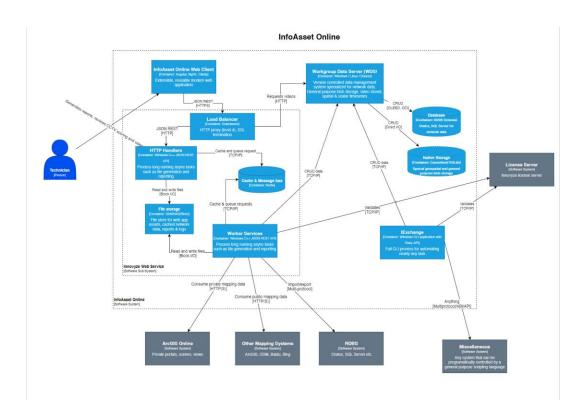


- Administrator Role Full End User Role access plus configuration of workspace to publish water/wastewater network, reports, themes and "Filters" (SQL and Selections), map control (esri – ArcGIS Online Maps and Scenes, Open Layers – OpenStreetMap, Bing Maps, XYZ tile servers).
- End User Role Read only access via Workspaces to data and information.
 Configured for access to Reports, Themes and Filters, Network Tracing (upstream, downstream, valve/network isolation tracing), documents, videos, images.



Deployment

- InfoAsset Online Web server on premise or in Cloud
- Workgroup database server on premise or in Cloud
- InfoAsset Manager on premise or in virtualized in Cloud
- InfoAsset Online Client anywhere, anytime, anyplace (with wireless or 4G)



Improve Data Sharing

- Operationally situationally aware supports high velocity and volumes of data
- Supports water, wastewater, stormwater, drainage, river network and plant assets
- Scalable one network or multiple networks, small to large
- Extendable to support non-water assets e.g. public works
- Associated events and work inspections, surveys, incidents, complaints, interventions, financial, costs, resources, materials
- Component assets, parts and equipment
- Customer data and information, incidents, complaints
- Location geo-centric, network connectivity, spatial and logical relationships
- Structured and non-structured data videos, photos, PDF, CAD, GIS Innovyze

Users - Personas

- Aimed specifically at non-technical staff either in office or field
 - Customer Services
 - Field Crews
 - Finance
 - Management
 - Project managers
- Technical/domain experts, engineers, asset management
 - Operations
 - Maintenance
 - Engineers
 - Hydraulic Modellers
 - Capital Planners

