

### Overview

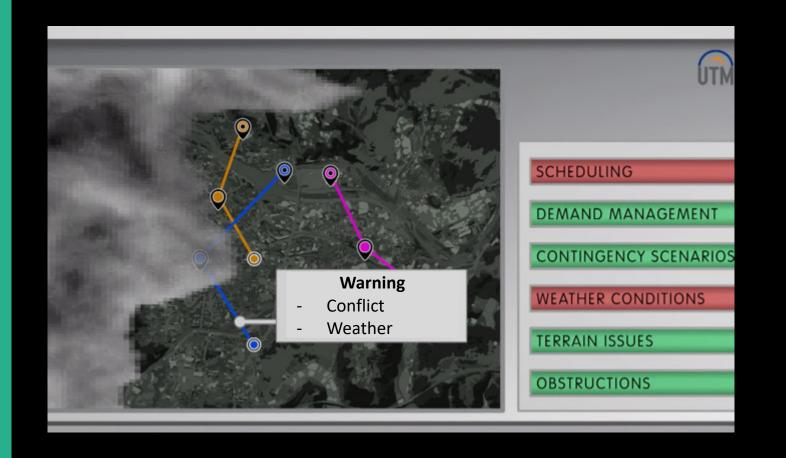
- UAS Traffic management (UTM)
  - Day in the life of a future UTM operator
  - Definition and key concepts
- UTM Research Effort
  - Technical Capability Levels
- Questions



- Mapping of field
  - Line of sight
  - Popular brand UAS
  - Mission planning platform of my choice

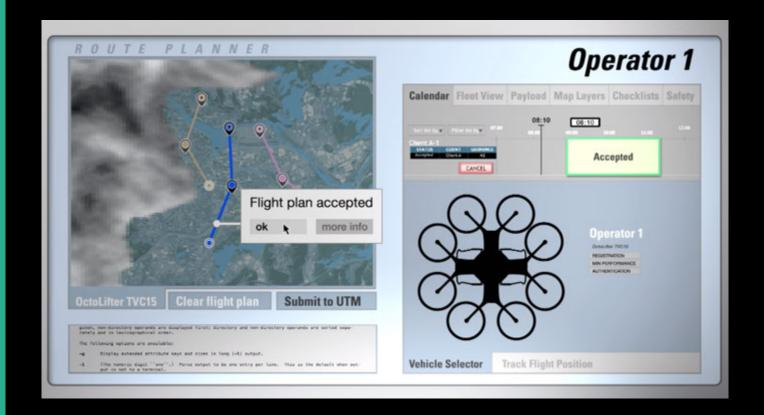


- Plan my operation
  - Warning:
    - Conflict with another operation
    - Expected weather exceeds vehicle capabilities
  - Deconflict by rescheduling



### Pre-flight

- Frequented by manned aircraft
  - NOTAM
  - Contact information of nearby tower
  - Channels to monitor
- Offers to publish my contact information



- Fly the mission
  - Monitor conformance
- Annotate incoming data
- Display of surveillance and ADS-B
  - All clear!



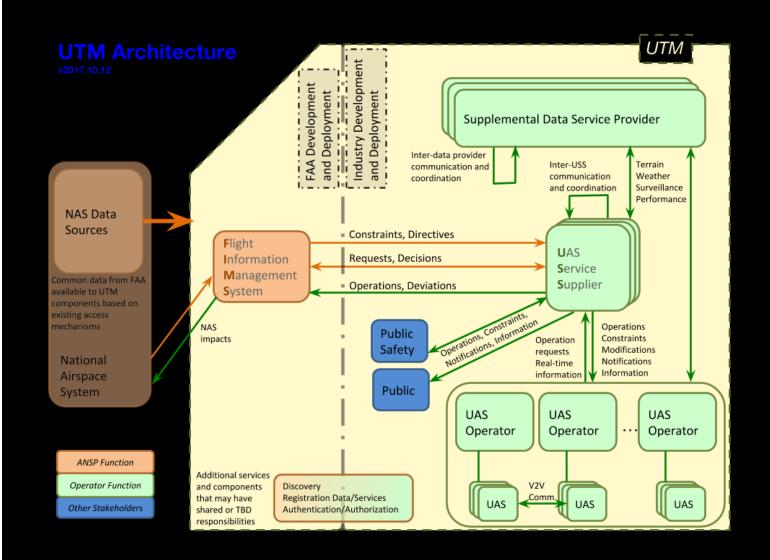
- High-priority delivery to nearby hospital
  - Notified of incoming operation
- Initiate contingency plan
  - Hoover in place as it passes through field
- All-clear resume mission



## Definition and key concepts

### **UTM Network**

- UAS Service Suppler (USS)
- USS Network
- UAS Supplemental Data Service Suppliers (SDSP)
- Flight Information Management System (FIMS)




• • • • • • • • • •

## UAS Service Supplier USS

"... support Operators' abilities to meet the regulatory and operational requirements for UAS operations" (p.8)

- Connects the operator with the UTM system
- Connects operator with other supplemental data services
- Tracks rules and conformance, among other things

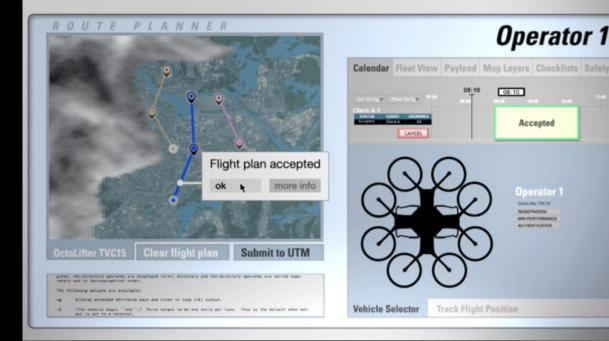


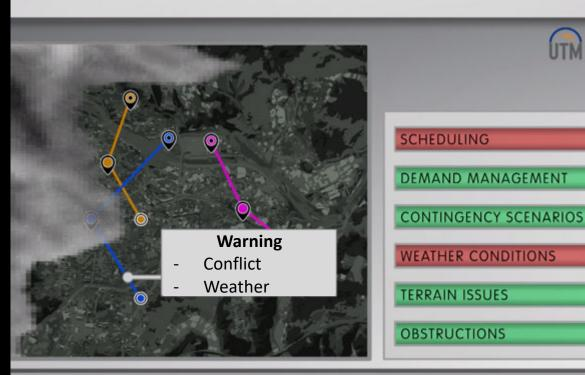


### USS Network

"...allow for a network of USSs to provide cooperative management of low altitude operations without direct FAA involvement." (p.8)

- Standardized platform for sharing <u>operation</u> information & data
  - Operator intention, contingency plans, equipage
  - Airspace constraints, manned operations, terrain, weather, & other supplemental data
  - Enables coordination between operators & other stakeholders across multiple platforms
- Goal: safe and efficient use of airspace
  - Safe separation, performance requirements, highly-automated authorization
  - Shared awareness

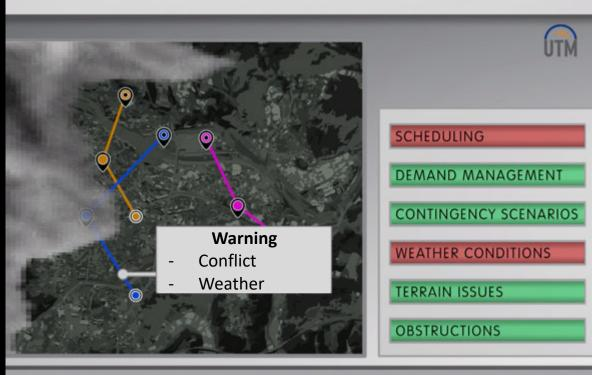




## Supplemental Data Service Providers SDSP

- At the USS level or directly to operator
- Examples:
  - Surveillance feeds
  - Manned operations
  - Terrain
  - Weather
  - Flight planning
- Can be shared in a USS network





# Flight Information Management System FIMS



### Gateway between the FAA and UTM world

- How airspace/NAS information can be input to the UTM world
- How the FAA can access UTM information


"The FAA interacts with UTM for information/data exchange purposes as required, and has access to data at any time (via FIMS) to fulfill its obligations to provide regulatory and operational oversight." (p.9)

## Under the hood

How UTM supports a day in the life

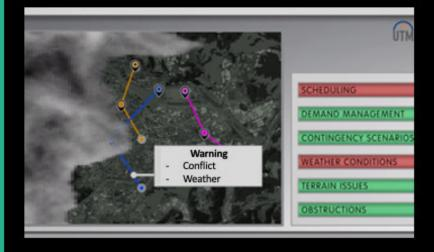
- Enables coordination between operators & other stakeholders across multiple platforms
- Standardized communication of operator intention
  - Before & during operation

- Mapping of field
  - Line of sight
  - Popular brand UAS
  - Mission planning platform of my choice



- Participation in the UTM system enables
  - Deconfliction of airspace
  - Checks airspace constraints
  - Connects operator with other supplemental data services
    - Vehicle capabilities compared to weather
    - Service recommends a good time to fly

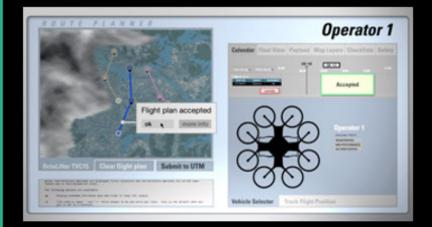
- Plan my operation
  - · Warning:
    - Conflict with another operation
    - Expected weather exceeds vehicle capabilities
  - Deconflict by rescheduling



- UTM System
  - Enables operator to connect with proper authorities or other stakeholders
- Supplemental Data Services
  - Assists in tasks involved with flying in chosen airspace


#### Pre-flight

- Frequented by manned aircraft
  - NOTAM
  - Contact information of nearby tower
  - Channels to monitor
- Offers to publish my contact information



- UTM System
  - Monitors conformance
  - Platform for sharing data
- Supplemental Data Services
  - Data sources
  - Tools for interacting with the data

- Fly the mission
  - Monitor conformance
- Annotate incoming data
- Display of surveillance and ADS-B
  - · All clear!



### Participation in the UTM system enables :

- Communication of priority
- Communication of contingency plan
- Alerts to changes in the airspace

Both operators are aware of each other, even if operating beyond visual line of sight

- High-priority delivery to nearby hospital
  - Notified of incoming operation
- Initiate contingency plan
  - Hoover in place as it passes through field
- All-clear resume mission





## UTM Research Effort

**Technical Capability Levels** 

### Technical Capability Levels (TCL)

Risk-based development and test approach along four distinct TCL



#### TCL<sub>1</sub>

Remote Population

Low Traffic Density

Rural Applications

Multiple VLOS Operations

Notification-based Operations

#### TCL 2

Sparse Population

Low-Mod Traffic Density

Rural / Industrial Applications

Multiple BVLOS Operations

Tracking and Operational Procedures

### TCL 3

Moderate Population

Moderate Traffic Density

Suburban Applications

Mixed Operations

Vehicle to Vehicle Communication

Public Safety Operations

#### TCL 4

Dense Population
High Traffic Density
Urban Applications
Dense BVLOS Operations
Large Scale Contingency
Management

## Questions?

Our goal is to use NASA technology to improve emergency response operations.

### references

- Federal Aviation Administration (2018). Unmanned Aircraft Systems (UAS) Traffic Management (UTM) Concept of Operations (v1.0). Retrieved from https://utm.arc.nasa.gov/docs/2018-UTM-ConOps-v1.0.pdf
- Kopardekar, P., Rios, J., Prevot, T., Johnson, M., Jung, J., & Robinson, J. (2016).
  Unmanned Aircraft System Traffic Management (UTM) Concept of
  Operations. 16th AIAA Aviation Technology, Integration, and Operations
  Conference, Washington, DC. Retrieved from
  https://utm.arc.nasa.gov/docs/Kopardekar\_2016-3292\_ATIO.pdf
- National Aeronautics and Space Administration (2018) NASA UTM Executive Summary: TCL 3 Media Day June 2018. NASA Ames Research Center. Retrieved from https://utm.arc.nasa.gov/docs/2018-June-UTM-Media-Day.pdf
- National Aeronautics and Space Administration (2018) UTM UAS Service Supplier Development - Sprint 2 Toward Technical Capability Level 4 (NASA/TM-2018-220050). NASA Ames Research Center. Retrieved from https://utm.arc.nasa.gov/docs/2018-UTM\_UAS\_TCL4\_Sprint2\_Report\_v2.pdf