RESIDEN GUIDE

- Hunting & Fishing Seasons
- Outdoor Recreation Trails
- DNR License Centers
- Residential Services
- Local Attractions
- · Parks & Rec. Info
- Area History
- Local Events

Lac qui Parle, Yellow Medicine, Chippewa & Lincoln Counties, MN



Scan QR Code 📑 🔠 🗱 for Digital Copy 🕒











Granite Run Golf Course

Open to the Public!

Call for Tee-Times 320-564-4755

A Scenic 9 Hole Course, Par 36 Hwy. 67 East, Granite Falls, MN



Green Fees, Memberships & Cart Rentals Available



- Award-winning Breakfasts
- · Fresh, Never Frozen, Burgers
- Garden Fresh Salads
- Homemade Soups
- New Dinner Classics
- · Sunday Breakfast Buffet
- Broasted Chicken To Go
- Lighter Appetite
- · Kids Menu

It's better at The Rivers





Where good food & good service come naturally! W. Hwy. 212 - Montevideo - Phone: 269-8662

80TH ST. AGGREGATES

Gravel • Washed Sand
(Approved For Sewer Systems)
All Sizes Drainage & Landscape Rock
Sand Fill, Coarse Fill & Clay
Dirt • Peat Dirt • Snow Removal
Loader Work • Foundation Rock Columns
You Pickup Or We Deliver

www.sandAndGravelMN.net

Jay Schoep, Owner

(Cell) 320-841-0472 1025 80th St. SE · Maynard, MN 56260









B E C N T E N

		T 1	l A		T	
7			Δ	raa	FIA	ntc
L	2-3	Loca		II Ca	LVC	$\Pi U \mathcal{I}$

- 4-5 **Residential Services**
- Lac qui Parle County History 6
- Lac qui Parle County Communities
- Yellow Medicine County History 8
- Yellow Medicine County Communities
- 10 **Chippewa County History**
- Chippewa County Communities
- **Lincoln County History** 12
- 13 **Lincoln County Communities**
- Parks & Recreation
- **Local Area Attractions** 16
- 18-19 Hunting Seasons
- **DNR License Centers** 20
- 22 Fishing Seasons
- 30 **Area Trails**









Scan the QR Codes to go to the individual county pages.

This free publication is made possible by the advertisers and other local agencies and may not be reproduced. Please support the local advertisers on this publication. Comments and/or suggestions may be directed to: info@lincolnmarketing.us

View this publication online at www.lincolnmarketing.us

LOCAL AREA EVENTS

JANUARY

Arctic Blast | Canby
Ole & Lena Days | Granite Falls
Chili Fest | Montevideo
Tri-County Fishing Derby | Montevideo
Ice Castle Classic | Montevideo
March of Dimes Benefit | Porter

FEBRUARY

Winterfest | Dawson
Taste Dawson
Great Western MN Get Together | Dawson
Ice Fishing Derby | Hendricks
Sno Rider Run | Ortonville

MARCH

Greater MN Ag Day and Safety Fair | Dawson Sports & Leisure Show | Ortonville Graceville St. Patrick's Day Parade

APRIL

Spring Shop Hop | Dawson
Salt Lake Bird Watching Weekend
Around the Town Rummage Sale | Madison
Historical Society Banquet | Montevideo
Heritage Hill Spring Swap Meet | Montevideo
Border Walleye Challenge | Ortonville
Porter Market Day Sale | Porter
Easter Eqq Hunt | Wood Lake

MAY

Larry Olsen Music Fest | Lake Benton City Wide Rummage Sales | Lake Benton Syttende Mai Festival | Hendricks & Milan Memorial Day | Lake Benton & Milan

JUNE

Boyd Good Time Days
Hat Daze | Canby
Clarkfield Heart of the Prairie Days
Dawson Riverfest
Western Fest Stampede Rodeo | Granite Falls
Saddle Horse Holiday | Lake Benton
Oak Tree Classic | Ortonville
City Wide Garage Sale | Montevideo
Block Party | Madison

JULY

Yellow Medicine County Fair | Canby Prairie Fest Celebration | Clara City Ag Appreciation Golf Outing | Dawson **Dawson Treasure Days** 4th of July Boat Parade | Hendricks Summerfest | Madison Stinker Day | Madison 4th of July Celebration | Madison Dragon Fest | Madison 5k Run & Eagle Chase | Milan Heritage Hill Threshing Show | Montevideo Big Stone County Fair | Ortonville Couples Golf Tourney | Ortonville Lincoln County Fair | Tyler Aebleskiver Days | Tyler Lac qui Parle Mission Sunday | Watson MN Harvest Fest | Watson Chippewa County Fair | Montevideo

AUGUST

Crazy Days | Canby
Kid's Night Out | Canby
State Park Fun Walk | Granite Falls
Pioneer Power Threshing Show | Hanley Falls
Polska Kielbasa Days | Ivanhoe
Te Tonka Ha Rendezvous | Lake Benton
Benton-Fremont Days | Lake Benton
Heritage Day | Madison
Cornfest | Ortonville
Patio Tourney | Ortonville
Porter Harvest Festival
Wood Lake Fair

SEPTEMBER

Market & Flea Market Day | Lake Benton Lake Benton Craft Fair Lac qui Parle County Fair | Madison Air Fair | Madison Pampered Stroll | Madison Annual Horse Power Event | Montevideo

OCTOBER

Ghoul's Night Out | Dawson
Oktoberfest | Canby & Madison
Around the Town Rummage Sale | Madison
Parade & Trunk-or-Treat | Madison
Meander Art Crawl | Dawson, Milan & Ortonville
Harvest Fest | Ortonville
Trick or Treat Street | Montevideo

NOVEMBER

Women's Fall Festival | Canby
Fall Craft Show | Clara
Gnometown Extravaganza | Dawson
Norsefest | Madison
Christmas Promotion | Madison
Milan Craft Fair
ECI Vendor Fair | Ortonville
Veterans' Supperama | Wood Lake

DECEMBER

Holiday Celebration | Canby
Holiday Shopping Preview Weekend | Dawson
Opera House Christmas Show | Lake Benton
Holiday Tree Walk | Lake Benton
Santa Claus Day | Lake Benton
Santa Day | Wood Lake
A Music Box Christmas | Montevideo
Chamberlain's Feast | Montevideo
Christmas in the Village | Montevideo
Parade of Lights & Holiday Stroll |
Montevideo
Parade | Madison

*Events are subject to change.



RESIDENTIAL SERVICES

LAC QUI PARLE COUNTY	
Assessor	(320) 598-3187
Auditor/Treasurer	598-7444
County Attorney	598-3701
County Commissioner	668-2626
Environmental Office	598-3132
Family Services	598-7594
Highway Department	598-3878
License Bureau	598-7444
Maintenance	598-3363
Recorder	598-3724
Sheriff	598-3720
University of Minnesota Extension	598-3325
Veterans Affairs	598-3445
Watershed District	598-3117
CHIPPEWA COUNTY	
Assessor	(320) 269-7696
Assessor	` '
Auditor/Treasurer	269-7447
Auditor/Treasurer	
Auditor/Treasurer	
Auditor/Treasurer County Attorney County Commissioner	
Auditor/Treasurer County Attorney County Commissioner Emergency Management	
Auditor/Treasurer	
Auditor/Treasurer County Attorney County Commissioner Emergency Management Environmental Office Family Services	
Auditor/Treasurer	
Auditor/Treasurer County Attorney County Commissioner Emergency Management Environmental Office Family Services Highway Department License Bureau	
Auditor/Treasurer County Attorney County Commissioner Emergency Management Environmental Office Family Services Highway Department License Bureau Maintenance	
Auditor/Treasurer County Attorney County Commissioner Emergency Management Environmental Office Family Services Highway Department License Bureau Maintenance Recorder	
Auditor/Treasurer County Attorney County Commissioner Emergency Management Environmental Office Family Services Highway Department License Bureau Maintenance Recorder Sheriff	
Auditor/Treasurer County Attorney County Commissioner Emergency Management Environmental Office Family Services Highway Department License Bureau Maintenance Recorder Sheriff University of Minnesota Extension	

YELLOW MEDICINE COUNTY	1
Assessor	(320) 564-3628
Auditor/Treasurer	
County Attorney	
County Commissioner	
Environmental Office	
Emergency Management	
Family Services	
Highway Department	
License Bureau	
Maintenance	
Recorder	
Sheriff	
University of Minnesota Extension	
Veterans Affairs	
Soil & Water Conservation	
LINCOLN COUNTY	
Assessor	(507) 694-1441
Auditor/Treasurer	694-1529
County Attorney	247-5515
County Commissioner	
Environmental Office	694-1344
Emergency Management	694-1463
Family Services	694-1452
Highway Department	694-1461
License Bureau	694-1529
Maintenance	694-1461
Recorder	694-1430
Sheriff	694-1664
University of Minnesota Extension	694-1470
Veterans Affairs	368-4256
Soil & Water Conservation	694-1630

LAC QUI PARLE COUNTY HISTORY

LAC QUI PARLE COUNTY COMMUNITIES



Lac qui Parle County was established in 1871 and named for the nearby Lac qui Parle Lake, french for, "the lake that speaks." Madison was selected as the county seat and by 1880 its population had reached 4,891 and railroad construction allowed for growth. Early industry was led by agriculture and by 1900 its population had reached 14,289. Today Lac gui Parle County is home to approximately 7,259 residents.

CITIES: BELLINGHAM - pop. 168 **BOYD** - pop. 175 **DAWSON** - pop. 1,540 LOUISBURG - pop. 47 MARIETTA - pop. 162 NASSAU - pop. 72

ORTONVILLE - pop. 1,916

TOWNSHIPS: AGASSIZ TOWNSHIP - pop. 104 **ARENA TOWNSHIP** - pop. 153 **AUGUSTA TOWNSHIP** - pop. 119 **BAXTER TOWNSHIP** - pop. 209 MADISON (COUNTY SEAT) - pop. 1,551 CAMP RELEASE TOWNSHIP - pop. 293 PERRY TOWNSHIP - pop. 137 **CERRO GORDO TOWNSHIP** - pop. 256 FREELAND TOWNSHIP - pop. 127 **GARFIELD TOWNSHIP** - pop. 187 **HAMLIN TOWNSHIP** - pop. 185 **HANTHO TOWNSHIP** - pop. 154

LAC QUI PARLE TOWNSHIP - pop. 183

LAKE SHORE TOWNSHIP - pop. 239 MADISON TOWNSHIP - pop. 251 MANFRED TOWNSHIP - pop. 111 MAXWELL TOWNSHIP - pop. 206 **MEHURIN TOWNSHIP** - pop. 103 **PROVIDENCE TOWNSHIP** - pop. 186 **RIVERSIDE TOWNSHIP** - pop. 301 **TEN MILE LAKE TOWNSHIP** - pop. 195 **WALTER TOWNSHIP** - pop. 186 YELLOW BANK TOWNSHIP - pop. 177 *Populations are approximate.

BELLINGHAM

Bellingham was established as the railroad arrived in 1887 and a post office was founded by Hans M. Hagestead. The community was named in honor of Charles T.S. Bellingham, a local resident and streets were platted in 1889. Bellingham was incorporated in 1890 and a newspaper office was established the following year. Today Bellingham is home to approximately 168 residents.

BOYD

Boyd was platted and named by the railway company in 1884. In 1893 Boyd was incorporated and railroad development allowed for growth. Boyd is now widely recognized for its annual Good Time Days celebration held in June which has been celebrated since 1906. Today Boyd is home to approximately 175 residents.

DAWSON

Dawson was named in honor of banker and land owner William Dawson and streets were platted in 1884. Charles J. Coghlan served as the community's first postmaster who also published the first town newspaper. The community was incorporated as a city in 1911 and Dawson has continued to thrive. Today Dawson is home to approximately 1,540 residents.

LOUISBURG

Ole Thompson and William R. Thomas platted streets in Louisburg in 1887 and Ole Thompson's son Thomas served as the first postmaster in 1888. Railroad expansion prompted growth and Louisburg was incorporated as a village in 1905. Today Louisburg is home to approximately 47 residents.

MADISON (COUNTY SEAT)

Madison was settled in 1877 and named after Claus P. Moe's hometown of Madison, Wisconsin. The post office was established in 1883 and H.A. Larson platted streets in 1884. Madison was incorporated in 1886 and its population reached over 600. In 1889 the community was selected as the county seat, beating Dawson and Lac qui Parle Village in local elections. The first courthouse was constructed in 1899 and the area continued to grow. Madison is now widely recognized as the Lutefisk Capital of the United States with a 25 foot "Lou T. Fisk" cod sculpture located in J.F. Jacobson Park. Today Madison is home to approximately 1,551 residents.

MARIETTA

In 1884 Marietta was platted and named by officers of the railroad in honor of many settlers' hometown of Marietta, Ohio. A post office was established and in 1900 the community was incorporated. Early industry was dominated by agriculture and Marietta continued to grow. More recently, in 2009 the community celebrated its 125th anniversary. Today Marietta is home to approximately 162 residents.

NASSAU

In 1888 the first post office in the Nassau area was established and the community was named after Nassau, Germany, from where many settlers originated. Streets were platted in 1893 and Nassau was incorporated in 1897. A railway station was established and the area continued to develop. Today Nassau is home to approximately 72 residents.

ORTONVILLE

Located in Lac qui Parle and Big Stone Counties, Ortonville was first settled in 1871 by Cornelius Knute Orton and the community was named in his honor. Mr. Orton platted streets in 1872 and established a post office in 1875. The proximity to Big Stone Lake attracted many residents and by 1881 Ortonville was organized as a village and selected as the county seat for Big Stone County. A courthouse was built in 1902 and by 1915 Ortonville housed a variety of businesses including a hotel, hospital, library and a movie theatre. Today Ortonville is home to approximately 1,916 residents.

WELLOW MEDICINE COUNTY HISTORY



ellow Medicine County was established in 1871 and named for the nearby Yellow Medicine River. Granite Falls was selected as the county seat and by 1880 its population had reached 5,884. Agriculture dominated early industry and by 1900 its population had reached 14,602. The area now houses the Upper Sioux Indian Reservation that was established in 1938. Today Yellow Medicine County is home to approximately 10,438 residents.

CITIES:

CANBY - pop. 1,795 CLARKFIELD - pop. 944 ECHO - pop. 278 GRANITE FALLS (COUNTY SEAT) - pop. 2,897 HANLEY FALLS - pop. 304 HAZEL RUN - pop. 63

PORTER - *pop.* 183 **ST. LEO** - *pop.* 100

WOOD LAKE - pop. 439

TOWNSHIPS:

BURTON TOWNSHIP - pop. 174 ECHO TOWNSHIP - pop. 179 FLORIDA TOWNSHIP - pop. 164 FORTIER TOWNSHIP - pop. 116 HAZEL RUN TOWNSHIP - pop. 194
LISBON TOWNSHIP - pop. 217
MINNESOTA FALLS TOWNSHIP - pop. 361
NORMAN TOWNSHIP - pop. 291
OMRO TOWNSHIP - pop. 184
OSHKOSH TOWNSHIP - pop. 249
POSEN TOWNSHIP - pop. 234
SANDNES TOWNSHIP - pop. 197
SIOUX AGENCY TOWNSHIP - pop. 237

STONY RUN TOWNSHIP - pop. 544

WERGELAND TOWNSHIP - pop. 201

WOOD LAKE TOWNSHIP - pop. 220

TYRO TOWNSHIP - pop. 208

*Populations are approximate.

SWEDE PRAIRIE TOWNSHIP - pop. 162

FRIENDSHIP TOWNSHIP - pop. 258

HAMMER TOWNSHIP - pop. 233

In 1872 John Swenson arrived to the Canby area and established a store and trading post. The community was platted in 1876 by the railway company and named in honor of General Edward Richard Sprigg Canby, who served during the Civil War. Railroad expansion prompted dramatic growth and Canby was incorporated as a village in 1879 and then as a city in 1905. Today Canby is home to approximately 1,795 residents.

ELLOW MEDICINE COUNTY COMMUNITIES

CLARKFIELD

CANBY

A post office was founded in the Clarkfield area in 1883 and streets were platted the following year. The community was named in honor of Thomas E. Clark who worked with the railroad. Clarkfield was incorporated in 1887 and businesses, churches and a school were established to meet the growing needs of its residents. Today Clarkfield is home to approximately 944 residents.

ECHO

Echo was settled in 1869 and first recognized as Empire, then Rose and in 1874 the community was given its present name. In 1879 a post office was started on Samuel Mather's farm and Echo was incorporated in 1893. The original plat of Echo included 26 blocks of land, however the railway company vacated all but nine blocks in 1889. Today Echo is home to approximately 278 residents.

GRANITE FALLS (COUNTY SEAT)

Located in Yellow Medicine, Chippewa and Renville Counties, Granite Falls was platted on land belonging to Henry Hill in 1872 and its name was derived from the granite and gneiss deposits located near the Minnesota River. Ample natural resources and access to water attracted many settlers and the community grew quickly. George Daniels served as the first postmaster and a dam, mill and reservoir were constructed to harness the power of the nearby river. Granite Falls was selected as the county seat which was moved from Yellow Medicine City and the area grew steadily. Today Granite Falls is home to approximately 2,897 residents.

HANLEY FALLS

Hanley Falls was established in 1884 as rail lines were constructed. The community was named in honor of John A. Hanley, an officer of the railroad. Streets were platted by the railway company and the plat design was based on the plat of Washington D.C. In 1894 Hanley Falls was incorporated as a village and the area is now widely recognized for its annual threshing show held every August. Today Hanley Falls is home to approximately 304 residents.

HAZEL RUN

Hazel Run was settled in 1871 and named after the nearby creek. The community was platted in 1884 as a railway village and a post office was established by Guttorm Halvorson Fostvedt. In 1902 Hazel Run was incorporated and the area has continued to prosper. Today Hazel Run is home to approximately 63 residents.

PORTER

First known as Lone Tree Station, Porter was platted in 1881 and renamed after the L.C. Porter Milling Company which established the first grain elevator in the area. In 1898 Porter was incorporated and a schoolhouse was constructed. The community is now recognized as the birthplace of the first Culligan Water softener, built by Emmett J. Culligan who lived in the area. Today Porter is home to approximately 183 residents.


ST. LEO

In 1880 the first post office in the St. Leo area was established on the farm of Valentine Lenz and early industry was led by agriculture. In 1896 a church was constructed and named in honor of Pope Leo and the village adopted the name. St. Leo was incorporated in 1940 and the community has continued to thrive. Today St. Leo is home to approximately 100 residents.

WOOD LAKE

Wood Lake was first settled in 1868 and named for the nearby lake. In 1873 the community was organized and streets were platted in 1884. Francis Robson served as the first postmaster and the lush prairie and fertile soil attracted residents. In 1891 Wood Lake was incorporated and railroad expansion prompted growth. Today Wood Lake is home to approximately 439 residents.

CHIPPEWA COUNTY HISTORY



Chippewa County was established in 1862 and named after the nearby Chippewa River. Montevideo was selected as the county seat and by 1880 its population had reached 5,408. Early industry was led by agriculture and the area continued to grow as rail lines were constructed. By 1900 the population of Chippewa County had reached 12,499. Today Chippewa County is home to approximately 12,441 residents.

CITIES:

CLARA CITY - pop. 1,360 MAYNARD - pop. 366 MILAN - pop. 369 MONTEVIDEO (COUNTY SEAT) - pop. 5,383 WATSON - pop. 205

TOWNSHIPS:

BIG BEND TOWNSHIP - pop. 257 CRATE TOWNSHIP - pop. 247 GRACE TOWNSHIP - pop. 134 GRANITE FALLS TOWNSHIP - pop. 222 HAVELOCK TOWNSHIP - pop. 189 KRAGERO TOWNSHIP - pop. 164
LEENTHROP TOWNSHIP - pop. 396
LONE TREE TOWNSHIP - pop. 256
LOURISTON TOWNSHIP - pop. 211
MANDT TOWNSHIP - pop. 175
RHEIDERLAND TOWNSHIP - pop. 328
ROSEWOOD TOWNSHIP - pop. 303
SPARTA TOWNSHIP - pop. 814
STONEHAM TOWNSHIP - pop. 260
TUNSBERG TOWNSHIP - pop. 183
WOODS TOWNSHIP - pop. 242
**Populations are approximate.

Chippewa County Communities

CLARA CITY

Clara city was settled in 1880 and named in honor of the wife of Theodore F. Koch, who was a colonizer and prominent real estate developer throughout the state of Minnesota. Railroad development allowed for growth and by 1881 the area housed a post office, railroad depot, windmill and water tank. Clara City was incorporated in 1891 and the area has continued to grow. Today Clara City is home to approximately 1,360 residents.

MAYNARD

In 1887 Maynard was platted by John M. Spicer on land belonging to J.V.H. Bailey and L.D. Ruddock. By 1889 a post office was established and businesses included grain elevators, grocery stores, banks, hardware shops and specialty shops. In 1897 Maynard was incorporated and 2012 marked the city's 125th anniversary. Today Maynard is home to approximately 366 residents.

MILAN

In 1879 the first post office in the Milan area was founded by Thorbjorn Anderson and the area was settled the following year. Streets were laid out by the railway company in 1880 and in 1883 Milan was incorporated. By 1890 businesses included general stores, lumberyards, a bank, creamery and specialty shops and by 1905 its population had reached 450. Today Milan is home to approximately 369 residents.

MONTEVIDEO (COUNTY SEAT)

Originally a trading post, Montevideo was platted in 1870 and its name means, "Mount of Vision." Fertile soil attracted residents and early industry was dominated by agriculture. The community was incorporated in 1879 and selected as the county seat. In 2004 Montevideo received the All-America City Award which is the oldest community recognition program in the country awarded to ten communities each year in honor of their individual civic accomplishments. Today Montevideo is home to approximately 5,383 residents.

WATSON

Watson was platted in 1879 and named by officers of the railway. A post office was established that same year and in 1883 Watson was incorporated. The area is widely recognized as having been home to the oldest co-op elevator in the nation, the Watson Farmers Elevator, which was established in 1886. Today Watson is home to approximately 205 residents.

LINCOLN COUNTY HISTORY





incoln County was established in 1873 from part of Lyon County and named in honor of President Abraham Lincoln. Ivanhoe was selected as the county seat and by 1880 its population had reached 2,945. Early industry was dominated by agriculture and railroad expansion prompted development. By 1900 the population of Lincoln County had reached 8,966 and the area has continued to thrive. Today Lincoln County is home to approximately 5,896 residents.

CITIES:

ARCO - pop. 75 HENDRICKS - pop. 713 IVANHOE (COUNTY SEAT) - pop. 559 LAKE BENTON - pop. 683 TYLER - pop. 1,143

TOWNSHIPS:

ALTA VISTA TOWNSHIP - pop. 212
ASH LAKE TOWNSHIP - pop. 177
DIAMOND LAKE TOWNSHIP - pop. 231
DRAMMEN TOWNSHIP - pop. 141

HANSONVILLE TOWNSHIP - pop. 122
HENDRICKS TOWNSHIP - pop. 220
HOPE TOWNSHIP - pop. 292
LAKE BENTON TOWNSHIP - pop. 244
LAKE STAY TOWNSHIP - pop. 143
LIMESTONE TOWNSHIP - pop. 159
MARSHFIELD TOWNSHIP - pop. 291
ROYAL TOWNSHIP - pop. 205
SHAOKATAN TOWNSHIP - pop. 192
VERDI TOWNSHIP - pop. 240
*Populations are approximate.

ARCO

Arco was originally recognized as Arola when streets were platted in 1900 and the first post office was established that same year. Its name was derived from the Italian city Arcola and was shortened to avoid postal confusion with an already established railway station of the same name. The community was reincorporated in 1903 and railroad development allowed for growth. Today Arco is home to approximately 75 residents.

HENDRICKS

The first post office in the Hendricks area was established in 1884 and the community was incorporated in 1900. Its location near rail lines allowed the community to become a trading center between Minnesota and South Dakota. The community is now home to the Buffalo Wind Farm, one of the largest wind farms in the nation. Today Hendricks is home to approximately 713 residents.

IVANHOE (COUNTY SEAT)

Ivanhoe was platted in 1889 and its name was derived from a character created by Sir Walter Scott. A post office was established and the community was incorporated in 1901. Ivanhoe was selected as the county seat after it was moved from Lake Benton and the area continued to develop. The community is widely recognized for it Polska Kielbasa Days celebrated every August, that pays homage to its first settlers. Today Ivanhoe is home to approximately 559 residents.

LAKE BENTON

Lake Benton was named in honor of Senator Benton who served until 1851. The community was selected as the county seat until it was moved to Ivanhoe in 1902. Lake Benton is widely recognized as the "Original Wind Power Capital of the Midwest," as over 600 wind turbines border the nearby Buffalo Ridge and the area houses the Heritage Museum and Wind Power Learning Center of Southwest Minnesota. Today Lake Benton is home to approximately 683 residents.

TYLER

Tyler was named in honor of C.B. Tyler, a prominent businessman, and the first post office was established in 1879. Railroad expansion allowed for growth and Tyler's population grew dramatically. Streets were platted and the community was incorporated in 1887. Early businesses included saloons, banks, hat shops, grocery stores, hotels, a movie house and a wide variety of specialty shops. Today Tyler is home to approximately 1,143 residents.

APPLETON AREA OHV PARK

1000 15th St. S | Benson | (320) 289-1527 Located on over 300 acres northeast of Appleton, the Appleton Area OHV Park features 6 miles of trails for ATVs, off highway motorcycles and snowmobiles, motorcycle practice track and a picnic area.

BIG STONE LAKE STATE PARK

35889 Meadowbrook S.P. Rd. | Ortonville | (866) 857-2757

Located on 986 acres, the Big Stone Lake State Park serves as a wildlife preservation area with whitetailed deer, raccoons, ground squirrels, meadowlarks, pheasants, bobolinks, wild turkeys, mourning doves, thrashers, and features wildlife viewing and fishing opportunities, hiking trails, a swimming beach, picnic areas and a campground.

BIG STONE NATIONAL WILDLIFE REFUGE

44843 Co. Rd. 19 | Odessa | (320) 273-2191 Located on 22,521 acres, the Big Stone National Wildlife Refuge serves as a wildlife preservation area with white-tailed deer, western vagrants, upland game, native prairies and features wildlife viewing and fishing opportunities, public hunting areas and interpretive hiking trails.

BUFFALO LAKE COUNTY PARK

629 N 11th St. | Montevideo | (320) 269-7447 Located north of Ortonville, Buffalo Lake County Park features a swimming beach, fishing opportunities, playground equipment, ball fields and picnic areas.

CAMDEN STATE PARK

1897 Camden Park Rd. | Lynd | (507) 865-4530 Located on 2,245 acres near the Red River, the Camden State Park serves as a wildlife preservation area with native and restored prairies, and features wildlife viewing and fishing opportunities, the Dakota Overlook, equestrian, hiking, biking and snowmobile trails, picnic areas and a campground.

HOLE IN THE MOUNTAIN COUNTY PARK

P.O. Box 369 | Lake Benton | (507) 368-9350 Located near Lake Benton, the Hole in the Mountain County Park serves as a wildlife preservation area that supports over 25 species of butterflies, snipes, savannah, vesper and clay-colored sparrows, bobolinks and dickcissels, and features biking, hiking and cross-country ski trails, and a ski lift.

LAC OUI PARLE COUNTY PARK

2299 237th Ave. | Dawson | (320) 598-7444 Located on 250 acres NE of Dawson. Lac qui Parle County Park features trails, both equine and walking, fishing opportunities, playground equipment and picnic areas.

LAC QUI PARLE STATE PARK

14047 20th St. NW | Watson | (866) 857-2757 Located on 1,057 acres, the Lac qui Parle State Park serves as a wildlife preservation area with white-tailed deer, bald eagles and features fishing opportunities, public hunting areas, cross-country ski trails and campground.

MORRIS WETLAND MANAGEMENT DISTRICT

43875 230th St. | Morris | (800) 248-5865 Located on over 51,000 acres, the Morris Wetland Management District serves as a wildlife preservation area with prairie pothole habitats, wetland dependent birds, and features hiking areas, and public hunting areas.

NORTHERN TALLGRASS PRAIRIE NATIONAL WILDLIFE REFUGE

44843 Co. Rd. 19 | Odessa | (320) 273-2191 Located on 4,392 acres, the Northern Tallgrass Prairie National Wildlife Refuge serves as a northern tallgrass prairie preservation area with waterfowl, songbirds, raptors, upland game, white-tailed deer, red fox, coyotes and ground squirrels.

NORWEGIAN CREEK COUNTY PARK

P.O. Box 369 | Lake Benton | (507) 368-9350 Located on 128 acres near Lake Benton, the Norwegian Creek County Park features a campground, picnic areas, swimming beach with bath house and fishing opportunities.

ORAAS COUNTY PARK

1320 13th St. | Granite Falls | (320) 564-3331 Located south of Clarkfield, Oraas County Park features a campground, picnic areas and playground equipment.

PICNIC POINT COUNTY PARK

P.O. Box 369 | Lake Benton | (507) 368-9350 Located on 43 acres on Lake Shaokatan, Picnic Point County Park features a campground, picnic areas, swimming beach with bath house, fishing opportunities and playground equipment.

SALT LAKE

2100 111th Ave. | Marietta | (320) 743-4451 Located on the border of Minnesota and South Dakota, Salt Lake is the only alkaline wetland in Minnesota and serves as a wildlife preservation area with over 150 species of birds, making it one of the top bird watching locations in the area.

SWEDE'S FOREST, HOMME-KOLLIN UNIT

175 Co. Rd. 26 | Windom | (507) 831-2900 Located on 207 acres in the Minnesota River Valley, Swede's Forest serves as a wildlife preservation area that supports the rare five-lined skink, painted turtles, waterfowl, great blue herons, eastern bluebirds, red-winged blackbirds, whitetail deer and features hiking and snowshoeing areas, and wildlife viewing opportunities.

THIELKE LAKE WILDLIFE MANAGEMENT AREA

243 2nd St. NW | Ortonville | (320) 734-4451 Located North of Ortonville, the Thielke Lake Wildlife Management Area serves as a wildlife preservation area with western grebes, great blue herons, black terns and ring-billed gulls, and features wildlife viewing opportunities.

TIMM COUNTY PARK

1320 13th St. | Granite Falls | (320) 564-3331 Located near Wood Lake, the Timm County Park features a campground, swimming area, fishing opportunities and picnic areas.

UPPER SIOUX AGENCY STATE PARK

5908 Hwy. 67 | Granite Falls | (320) 564-4777 Located on 1,280 acres near the junction of the Yellow Medicine and Minnesota Rivers, the Upper Sioux Agency State Park serves as a historic site with open prairie knolls, bluffs and forested areas, and features equestrian, hiking, skiing and snowmobile trails, wildlife viewing opportunities, and a campground.



PREA ATTRACTIONS

ANDREW J. VOLSTEAD HOUSE MUSEUM

163 9th Ave. | Granite Falls | (320) 564-3734

BIG STONE COUNTY HISTORICAL MUSEUM

985 Hwy. 12 | Ortonville | (320) 839-3359

CHIPPEWA COUNTY HISTORICAL SOCIETY

151 Arnie Anderson Dr. | Montevideo | (320) 269-7636

THE CROSSINGS AT MONTEVIDEO

4490 Hwy. 212 W | Montevideo | (320) 269-6828

DANEBOD LUTHERAN CHURCH COMPLEX

140 Danebod Ct. | Tyler | (507) 247-3000

FAGEN FIGHTERS WWII MUSEUM

2450 540th St | Granite Falls | (320) 564-6644

GRAND THEATRE

310 6th Ave. | Madison | (320) 598-7791

HERITAGE & WINDPOWER LEARNING CENTER

108 Center St. S | Lake Benton | (507) 368-9577

HINTERLAND VINEYARDS & WINERY

3060 120th Ave. SE | Clara City | (320) 847-3060

HISTORIC CHIPPEWA CITY

151 Arnie Anderson Dr. | Montevideo | (320) 269-7636

LAC QUI PARLE COUNTY MUSEUM

250 8th Ave. S | Madison | (320) 598-7678

LAC QUI PARLE MISSION

115 140th Ave. NW | Watson | (320) 269-7636

LAKE BENTON OPERA HOUSE

120 Benton St. | Lake Benton | (507) 368-9595

LINCOLN COUNTY COURTHOUSE

319 N Rebecca St. | Ivanhoe | (507) 694-1529

LINCOLN COUNTY PIONEER MUSEUM

610 W Elm St. | Hendricks | (507) 275-3537

LUND-HOEL HOUSE

401 St. Olaf Ave. N | Canby | (507) 223-5066

MILAN ARV HUS MUSEUM

Main St. P.O. Box 18 | Milan | (320) 734-4868

MILWAUKEE ROAD HERITAGE CENTER

301 State Rd. #1 | Montevideo | (320) 269-6940

MINNESOTA HEARTLAND PRESERVE

13015 Hwy. 23 SE #2 | Granite Falls | (320) 564-2022

MINNESOTA'S MACHINERY MUSEUM

100 1st St. | Hanley Falls | (507) 768-3522

MOJO'S BOUTIQUE

716 8th Ave. | Madison | (320) 598-3283

PRAIRIE'S EDGE CASINO

5616 Prairie's Edge Ln. | Granite Falls | (866) 293-2121

SWENSSON FARM MUSEUM

115 Co. Rd. 15 SE | Granite Falls | (320) 269-7636

VALLEY VIEW ANTIQUES

1192 Hwy. 12 | Ortonville | (320) 839-3138

WOOD LAKE BATTLEFIELD

2136 600th St. | Echo

YELLOW MEDICINE COUNTY HISTORICAL MUSEUM

98 Hwy. 67 E | Granite Falls | (320) 562-4479

*For more information on attractions throughout the area, visit: www.exploreminnesota.com.





All rooms newly remodeled, very clean and wallet friendly!

Mention this ad & receive \$5 off of a room

Single, double & triple bed rooms available. Call today to reserve your room.

320,269,8889 or 320,269,1422 611 W Hwy 212 - Montevideo, MN www.sportsmeninn.com

HUNTING SEASONS

For general information on firearm safety training call: 1 (888) 646-6367 or (651) 296-6157.

Contact the MN DNR for specific zone areas/dates:

Online: www.dnr.state.mn.us, Toll Free: 1 (888) 665-4236.

You can purchase hunting and fishing licenses by phone: 1 (888) 665-4236.

BEAR

08/12/22 **Bear baiting** start date Permit areas & no-quota area 09/1/22 - 10/16/22 **Bear** Permit areas & no-quota area

DEER

09/17/22 - 12/31/22 **Deer - Archery** Statewide 10/20/22 - 10/23/22 **Deer - Early Antlerless** Portions of southeastern Minnesota 10/20/22 - 10/23/22 **Deer - Youth** Statewide 11/5/22 - 11/20/22 **Deer - Firearm** (Season A) 100 Series permit areas 11/5/22 - 11/13/22 **Deer - Firearm** (Season A) 200 & 300 Series permit areas 11/19/22 - 11/27/22 **Deer - Firearm** (Season B) 300 Series permit areas 11/26/22 - 12/11/22 **Deer - Muzzleloader** Statewide

GAME BIRDS

Crow

03/1/21 - 03/31/21 first season - Statewide 09/1/21 - 10/31/21 second season - Statewide 12/14/21 - 01/15/22 third season - Statewide **Pheasant** 10/16/21 - 01/2/22 Ring-Necked - Statewide **Grouse** 09/18/21 - 11/30/21 Sharp-Tailed Northwest zone 09/18/21 - 01/2/22 Ruffed & Spruce Statewide 10/14/21 - 11/30/21 Sharp-Tailed (season

09/18/21 - 01/2/22 Hungarian - Statewide

closed) East-central zone

Partridge

SMALL GAME/ FURBEARERS

Badger

10/15/22 - 03/15/23 - North furbearer zone 10/22/22 - 03/15/23 - South furbearer zone

Beaver

10/23/21 - 05/15/22 North furbearer zone 10/30/21 - 05/15/22 South furbearer zone

Bobcat

12/18/21 - 01/23/22 - North of I-94 and U.S. Highway 10

Fisher

12/18/21 - 12/26/21 North of I-94 and U.S. 10 only

Fox Gray & Red

10/16/21 - 03/15/22 North furbearer zone 10/23/21 - 03/15/22 South furbearer zone

Marten

12/18/21 - 12/26/21 North of I-94 and U.S. 10 only

Mink

10/23/21 - 02/28/22 North furbearer zone 10/30/21 - 02/28/22 South furbearer zone

Muskrat

10/23/21 - 02/28/22 North furbearer zone 10/30/21 - 02/28/22 South furbearer zone

Opossum

10/16/21 - 03/15/22 North furbearer zone 10/23/21 - 03/15/22 South furbearer zone **Otter**

10/30/21 - 01/23/22 North furbearer zone 10/30/21 - 01/23/22 Otter South furbearer zone

Rabbit

09/18/21 - 02/28/22 Cottontail & Snowshoe Hare - Statewide

09/18/21 - 02/28/22 Jack - Statewide

SMALL GAME/ FURBEARERS (CONTD)

Raccoon

10/16/21 - 03/15/22 North furbearer zone 10/23/21 - 03/15/22 South furbearer zone

Squirrel

09/18/21 - 02/28/22 Gray & Fox - Statewide

WILD TURKEY

04/13/22 - 05/31/22 Spring - Achery Statewide 04/13/22 - 04/19/22 Spring - A season Statewide

WILD TURKEY (CONTD)

04/27/22 - 05/3/22 Spring - C season Statewide 05/4/22 - 05/10/22 Spring - D season Statewide 05/11/22 - 05/17/22 Spring - E season

Statewide 05/18/22 - 05/31/22 Spring - F season Statewide

10/1/22 - 10/30/22 Fall - Statewide

*At the time of publication not all 2022 season dates were available. Check the MN DNR website for updates. https://www.dnr.state.mn.us

225 Broadway Ave. | Montevideo, MN 56265 320-752-4776 or 320-314-2747





DNR LICENSE CENTERS

You can purchase hunting and fishing licenses, cross-country ski passes and snowmobile trail stickers through the Electronic License System. Online www.dnr.state.mn.us, Toll Free: 1 (888) 646-6367

Or visit one of the ELS agents available throughout the area:

BELLINGHAM

75 ONE STOP

121 1st Ave. | Bellingham | (320) 568-2217

CANBY

AG PLUS COOPERATIAVE

1204 St. Olaf Ave. N | Canby | (507) 223-7241

CANBY TRUE VALUE

204 St. Olaf Ave. N | Canby | (507) 223-5866

INDEPENDENT OIL & SPORTS LLC

106 1st St. E | Canby | (507) 223-5942

CLARA CITY

SWEEP HARDWARE

26 W Center Ave. | Clara City | (320) 847-3317

CLARKFIELD

CLARKFIELD ONE STOP LLC.

1005 13th St. | Clarkfield | (320) 669-4961

DAWSON

CASEY'S GENERAL STORE #2590

567 Oak St. | Dawson | (320) 769-2919

GRANITE FALLS

CASEY'S GENERAL STORE #3275

520 Hwy. 212 W | Granite Falls | (320) 564-4863

GRANITE FALLS CENEX

1297 Granite St. | Granite Falls | (320) 564-2525

HENDRICKS

KIRKVOLD OIL CO.

306 S Division St. | Hendricks | (507) 275-3358

<u>IVANHOE</u>

AG PLUS COOPERATIVE

103 W Railroad St. | Ivanhoe | (507) 694-1566

LAKE BENTON

EXPRESSWAY LAKE BENTON

117 E Benton St. | Lake Benton | (507) 368-4204

LAKE BENTON WATERFRONT RESORT

325 Lake Shore Dr. | Lake Benton | (507) 368-4399

MADISON

MADISON HARDWARE HANK

212 6th Ave. | Madison | (320) 598-7776

MARIETTA

BRUCE'S 66

1210 Hwy. 40 | Marietta | (320) 668-2631

MILAN

RANDALL'S MILAN BEACH RESORT

18095 Hwy. 40 NW | Milan | (320) 226-7173

MONTEVIDEO

CHIPPEWA COUNTY LICENSE BUREAU

629 N 11th St. #5 | Montevideo | (320) 369-6035

RUNNINGS #10

2202 E Hwy. 7 | Montevideo | (320) 269-6025

WALMART SUPERCENTER #1858

3001 E Hwy. 7 | Montevideo | (320) 269-5390

TYLER

TYLER HARDWARE HANK LLC

145 N Tyler St. | Tyler | (507) 247-5553

WATSON

MITLYNG BAIT & TACKLE

13045 1st St. W | Watson | (320) 269-5593

WOODLAKE

GILLEYS BAIT SHOP

199 1st St. | Woodlake | (507) 829-7262





7ISHING SEASONS

OPENERS

Stream trout opener 04/16/22 Statewide inland streams

Walleye, sauger and northern pike opener 05/14/22

Statewide inland waters

Muskellunge opener 06/04/22

Statewide inland waters

INLAND WATERS General

05/15/21 - 02/27/22 Walleye, sauger and northern pike - Statewide inland waters 05/29/21 - 02/27/22 Largemouth bass Statewide excluding northeastern Minnesota 06/16/21 - 04/14/22 Lake sturgeon and shovelnose sturgeon - Statewide inland waters

Northeast

05/15/21 - 02/27/22 Smallmouth and largemouth bass - Northeastern Minnesota

LAKE SUPERIOR

05/15/21 - 03/01/22 Walleye and northern pike - Lake Superior and tributaries 12/01/21 - 10/02/22 Lake trout - Lake Superior and tributaries

STREAM TROUT

Southeast

Stream trout catch-and-release - 09/15/21 - 04/15/22 Specific southeastern state parks and cities

*Contact the MN DNR for specific zone information/dates by calling:

1 (888) 646-6367 or go to www.dnr.state.mn.us

*At the time of publication not all 2022 season dates were available. Check the MN DNR website for updates. https://www.dnr.state.mn.us



Mike Goff, Phil Goff Brandon Goff & Corey Goff

320.808.7496

Looking for LAND TO RENT Multi-year contracts with tile options

We've come a long way since 1926.



Join us as we continue building strong communities.

We are a third generation, family-owned construction company that was founded in 1926 by three Duininck brothers. While our capabilities have expanded over the years, our values-based approach to each project has remained the same – we start with great relationships, do quality work, and honor our commitments.

We hire the best in the field and we are committed to providing our employees with opportunities to grow in their jobs. We believe in supporting the communities we serve, investing in people, and living our values every day.

JUST SOME OF THE POSITIONS WE ARE LOOKING TO FILL RIGHT NOW ARE:

ASPHALT/PAVING:

- Area Manager
- Estimator/Project Manager
- Plant Oiler
- Plant Technician
- Loader/Dozer Operator
- Utility Operator
- Laborer

AGGREGATES:

- Operations Manager
- Crusher Operator
- ·Loader/Dozer Operator
- Wash Plant Operator
- Laborer

BRIDGE:

 Carpenter/Laborer/ Welder

UNDERGROUND:

- Backfiller
- Excavator Operator
- Pipelayer
- Topman

GRADING:

- Excavator Operator
- Utility Operator
 & Side Dump Drivers

These jobs and many more await you! Check out all of our positions at <u>Duininck.com</u>



<u>DUININCK</u>

320-235-3318 • duininck.com

Operating Watercraft

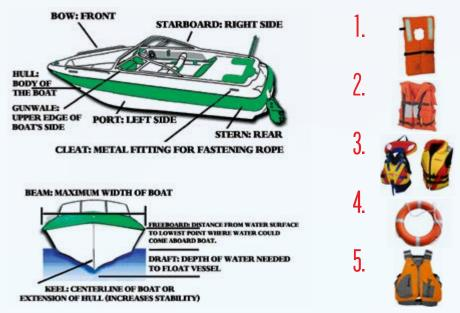
FOLLOW THESE GUIDELINES TO HELP PREVENT AND PREPARE FOR CAPSIZING, SWAMPING, OR SOMEONE FALLING OVERBOARD.

• Make sure that you and your passengers are wearing lifeJackets while the boat is moving. • Attach the ignition safety
Lanyard to your wrist, clothes, or life Jacket. • Don't allow
anyone to sit on the gun wale, bow, seat backs, motor cover,
or areas not designed for seating. Also, don't let anyone sit
on pedestal seats when craft is not in idle. • Don't overload
your boat. Balance the load of passengers and gear stored
on-board. • Keep your center of gravity low by not allowing
people to stand up or move around while craft is in motion.
• In small boats, don't allow anyone to lean beyond the gunwale. • Turn boat at slow rates of speed. • Secure the anchor
line to the bow, never to the stern. • Don't risk operating
water craft in rough conditions or bad weather.

Who May Operate a Motorboat

(OTHER THAN A PERSONAL WATERCRAFT)

- For engines 25 Horsepower or less:
- Those under age 12 may operate without restrictions.
- For engines over 25 horsepower through 75 horsepower:
- Those under age 12 must have someone 21 years of age or older on board within reach of the controls.
- For engines over 75 horsepower:
- No children under age 12 may operate, even with an adult on board.
- OTHER RESTRICTIONS APPLY TO BOAT OPERATORS 12 TO 17 YEARS OLD:
- OPERATORS FROM 12 TO 17 YEARS OF AGE MAY OPERATE ENGINES OF 25 HORSEPOWER OR LOWER WITH NO RESTRICTIONS.
- For engines over 25 horsepower:
- OPERATORS 12 TO 17 YEARS OF AGE MUST HAVE: A WATERCRAFT OPERATOR'S PERMIT, OR SOMEONE AGE 21 YEARS OR OLDER OLD ON BOARD WITHIN REACH OF THE CONTROLS.



All Watercraft Must Have...

- AT LEAST ONE COAST GUARD APPROVED TYPE I, 2, 3 OR 5 FLOTATION DE-VICE THAT IS THE PROPER SIZE FOR EACH PERSON ON BOARD OR BEING TOWED.
- ALL DEVICES MUST BE IN GOOD CONDITION AND EASILY ACCESSIBLE.
- CHILDREN UNDER AGE IO MUST WEAR A DEVICE WHEN ON BOARD A BOAT THAT IS UNDERWAY UNLESS:

IN AN ENCLOSED CABIN OR BELOW DECK OR ON AN ANCHORED BOAT THAT IS BEING USED FOR SWIMMING OR DIVING OR PASSENGER CRAFT WITH A LICENSED CAPTAIN.

- ALONG WITH THE ABOVE AT LEAST ONE APPROVED TYPE 4 MUST BE ON BOARD BOATS IG FT. OR LONGER (EXCEPT CANOES AND KAYAKS) AND IMMEDI-ATELY AVAILABLE.
- A Coast Guard approved Type 5 device may be substituted for any other Coast Guard approved device if it meets the same requirements and is noted on the label.
- Anyone riding a jet ski or other Personal Water Craft must wear an approved -non inflating flotation device, as well as anyone being towed by a water craft.



RIDGE ROCK

FINANCIAL SERVICES



Nick Schmitz Financial Advisor

115 Saint Olaf Ave Canby, MN 56220 (507) 223-5115

SECURITIES AND ADVISORY SERVICES OFFERED THROUGH LPL FINANCIAL, A REGISTERED INVESTMENT ADVISOR, MEMBER FINRA/SIPC.





INGREDIENTS

- 1 pound angel hair past
- 1 pound boneless skinless chicken breast
- 1 teaspoon dried bas
- 1 teaspoon dried oregano
- 1/2 teaspoon garlic powder
- 1/4 cup olive oil
- 2 tablespoons minced garlic
- 2 tablespoons red onion, chopped finely
- 2 tablespoons balsamic vinegar, (to your liking)
- 8 roma tomatoes dicer
- 1/2 cup grated parmesan cheese
- 2 tablespoons finely chopped fresh basil or parsley

Salt and pepper, (to your liking)
Balsamic glaze to serve (optional)

SERVES: 8 PEOPLE

Bon Appetit!

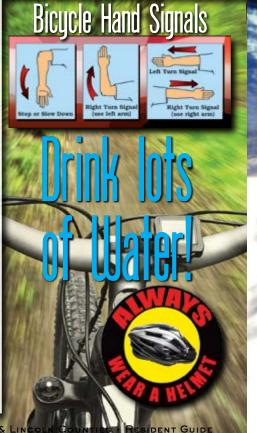
- 1 Cook pasta according to package directions; Drain and rinse in cold water. Transfer to a large bowl.
- 2 Season the chicken with the herbs, garlic powder, salt and pepper. Heat 1 teaspoon of of on in a grill pan or skillet, and sear chicken breasts over medium-high heat until browned on both sides and cooked through (about 6 minutes each side). Remove from pan.
- 3 Add the remaining olive oil to the same hot pan / skillet. When hot, sauté the garlic and red onion until garlic is fragrant (about 1 minute). Turn off heat.
- 4 Add in the tomatoes, toss them lightly in the heat to warm them through and combine all of the flavors. Add the tomato mixture onto the pasta.
- 5 Mix in the vinegar, parmesan cheese and basil (or parsley). Season with salt and pepper to your liking. Slice the chicken; add to pasta. Toss the pasta with all of the ingredients until well combined.
- 6 Top with extra parmesan cheese (to your liking).

PREP: 10 MIN TOTAL: 30 MIN

 \mathcal{B} ICYCLE SAFETY

 Always wear a properly fitting bike helmet as most serious injuries are to the head. • Be sure your handlebars, seat and wheels fit snugly. • Keep your bike in good shape by checking and oiling your chain, making sure your brakes work properly and maintaining your tire pressure. • Always ride with both hands on the handlebars except when doing turn signals. • When leaving a driveway, curb or alleyway always stop and check for traffic in both directions. • Cross only at intersections. • Use the crosswalk to walk your bike across busy intersections and follow the traffic signals. • Never ride against traffic. Travel in the same direction as the cars. • Whenever you can, use bike routes and avoid busy streets. • Don't ride near parked cars as doors can open and cause accidents. • Obey all traffic signs and traffic lights. • When biking with friends, ride in a single file. • Always pass other bikers or pedestrians on the left and say "On your left!" to make your presence known. Always use bicycle hand signals to alert traf-

fic of your changing direction.



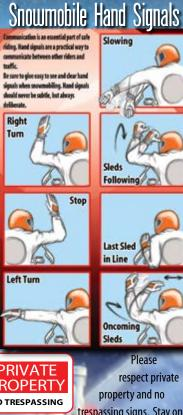
TV SAFETY

Read the owner's manual

and know your vehicle thoroughly. • Check your vehicle before you ride. • Wear protective equipment and clothing. • Don't lend your vehicle to unskilled riders. • Supervise young or inexperienced riders. • Never carry a passenger on vehicles meant for one rider. • Do not operate under the influence of drugs or alcohol. • Drive at speeds that are appropriate to trail conditions. • Stay to the right on trails. • Stay away from thin ice, open water and wetlands • Know the weather forecast. • Make sure headlights and taillights work properly. • Maintain safe distances between other riders. • Reduce your speed when riding at night. • Yield to other motor vehicles and trail users. • Young or beginning riders are encouraged to take a safety training course.

SNOWMOBILE SAFETY

• Do not consume alcohol or take drugs prior to or during your snowmobile trip. Doing so increases your chances of injury or death. Slow down and don't cut to the inside of the trail corners. It's dangerous and illegal. • If you snowmobile at night, don't override your lights. • Always use the buddy system. Never ride off alone. • Drowning is one of the causes of many snowmobile fatalities. Whenever possible, avoid the ice. • Wear sensible, protective clothing designed for operating a snowmobile. • Use a full size helmet, goggles, or visor to prevent injuries from twigs, stones, ice chips and other debris. • Avoid wearing long scarves. They may get caught in moving parts of the snowmobile. • Know the terrain you are going to ride. If unfamiliar to you, ask someone who has traveled over it before. • Know the weather forecast, especially the ice and snow conditions. • Be sure your snowmobile is in top-notch mechanical condition throughout the months of use. • Familiarize yourself with the snowmobile you are driving. Thoroughly read the manual that accompanies the snowmobile. • Do not pursue domestic or wild animals. That is not the conduct of a sportsman. Report such violations to the nearest law enforcement officer.





respect private property and no trespassing signs. Stay on

trails. Exercise extreme caution on all lakes and streams. Obey all state and local laws and ordinances. Do not operate snowmobiles/ATV's on county roads or state highways.

AREA TRAILS



Montevideo - Granite Falls Co-op

Is currently taking applications for the following positions:

Agronomy

Sales Agronomist
 Custom Applicators
 Truck Drivers

Convenience Stores

Assistant Managers
 Cashiers
 Food Preparation

A complete benefit package is available for full time positions.

Applications can be obtained by visiting **montevideocenex.com** or by calling 320-269-8861

Montevideo-Granite Falls Cenex 124 W Nichols Ave. Montevideo, MN 56265

Montevideo-Granite Falls Co-op is a strong and established local cooperative serving the Montevideo and Granite Falls, MN areas.



- Fresh Meat
- Produce
- Groceries

Larson Food Center

102 N Main Street, Hendricks 507-275-3714



DISC GOLF

Disc golf or frisbee golf is played a lot like traditional ball golf but instead of hitting a ball with a club into a hole the player throws a frisbee into a basket. Disc golf can be played by just about anyone at any age. It's also an inexpensive sport to get into. Specialized frisbees for disc golf cost around \$10-\$15 and a lot of courses are free. Playing disc golf is a great way to get out for some exercise, enjoy nature and have some fun.





Club Hours: Mon.-Sat. Open at 3 p.m. Drink Specials • Short Orders Available

Steak Fry

Bingo

2nd Tuesday of the Month 5:30 - 8 p.m.

Every Thursday Evening at 6:30 p.m.



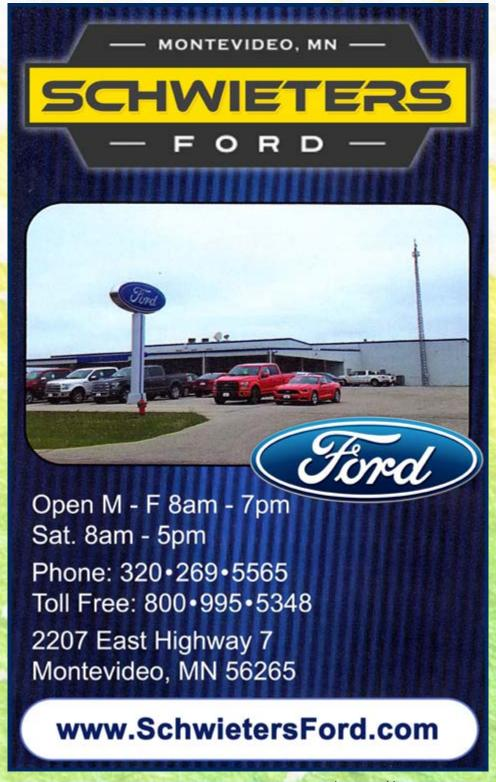
Banquet Facilities for up to 300 people Check Local Paper for Dance Ads Just off Hwy 75 in Madison 320-598-7498 Commander Eric Call

STINE HAS YIELD

CHOOSE YOUR NEXT SALES OPPORTUNITY WITH STINE.

JASON ASHLEY • (952) 567-1367 jmashley@stineseed.com





10 Tips for Green Inumb.

Don't like all the dirt in your fingernails while you work in the garden? Before you go out, run your fingernails across a bar of soap and you'll effectively seal the undersides of your nails so dirt cannot accumulate. Then, after you are all done gardening, use a toothpick or nailbrush to remove the soap and your nails will be sparkling clean.

Spray vegetable oil on your string trimmer to help prevent jamming or breaking (Treat before installing string in trimmer).





Make a convenient measuring tool out of a long handled garden tool by laying it on the ground next to a tape measure. Use a permanent marker to copy the inches and feet. Next time you are spacing plants you already have a dual-purpose measuring tool in your hand!

Write the names of your plants (With a permanent marker) on the flat parts of stones of any size and lay them in front of your plants for natural looking markers.



The next time you boil or steam vegetables, use the leftover water to water potted patio plants, and you'll be suprised at how the plants grow with "vege-soup."

You can use leftover tea and coffee grounds to help acidify the soil of acid-loving plants like azaleas, rhododendrons, camellias, gardenias and blueberries. A light sprinkle of about 1/4 of an inch applied once a month will help keep the pH of the soil on the acidic side.



Yo off the

You can use chamomile tea to control damping-off fungus, which often attacks young seedlings quite suddenly. Just add some tea to the soil around the soil of seedlings once a week for healthy plant.

Here is a really quick way to dry out your herbs: Just lay a sheet of newspaper on the seat of your car, arrange the herbs in a single layer, then roll up the windows and shut the car doors. Your herbs will be dry in no time!



Use your blender to grind up egg shells. Just like a mother bird chews up worms for the baby birds making the food easier to digest, grinding eggshells makes it easy for your garden to absorb the calcium egg shells retain.

Animals (cats especially) seem to think all of the hard work you've put into your garden looks like a huge litter box. To keep them from pooping on your basil and other plants, strategically place a few plastic forks around your plants to deter them from destroying your fresh herbs, fruits, and vegetables.





There is a phenomenon called cross-over flooding which affects the Lac qui Parle County area. It's the result of excess runoff crossing watershed boundaries. Because of the drop in elevation from the west, excess surface water during extreme rainfall or rapid snow melt may over flow one watershed and flow across drainage divides onto neighboring watersheds. Because of these conditions, flooding is possible in Lac qui Parle County after heavy rains in South Dakota, without any precipitation falling in Lac qui Parle County. Specific rivers where cross-over flooding is a problem include: the West Branch of the Lac qui Parle River; Florida Creek, Cobb Creek, Yellow Bank River, Lost Creek, Lazerus Creek, Canby Creek and Ten Mile Creek. Most damage is confined to agricultural lands, roads and bridges.

