## Mesopotamia and the Fertile Crescent

## If YOU were there.....

You are a farmer in Southwest Asia about 6,000 years ago. You live near a slow-moving river, with many shallow lakes and marshes. The river makes the land in the valley rich and fertile, so you can grow wheat and dates. But in the spring, raging floods spill over the riverbanks, destroying your fields. In the hot summers, you are often short of water.

How can you control the waters of the river?

## What you WILL learn.....

- Main Ideas
  - The rivers of Southwest Asia supported the growth of civilization.
  - New farming techniques led to the growth of cities.
- The Big Idea
  - The valleys of the Tigris and Euphrates rivers were the site of the world's first civilizations.

## **Building Background**

- In several parts of the world, bands of hunter-gatherers began to settle down in farming settlements.
- They domesticated plants and animals. Gradually their cultures became more complex.
  - Most early civilizations grew up along rivers, where people learned to work together to control floods.

## Rivers support the Growth of Civilization

- Early peoples settled where crops would grow.
- Crops usually grew well near rivers, where water was available and regular floods made the soil rich.
- One region in Southwest Asia was especially well suited for farming.
- It lay between two rivers.

# Rivers support the Growth of Civilization



Bernard States of Contract of Contract

 The Land Between the Rivers
The Tigris and Euphrates rivers are the most important physical features of the region sometimes known as Mesopotamia.

 Mesopotamia means "between the rivers" in Greek.



EGYPT

Nile River

## THE FERTILE CRESCENT

MESOPOTANS.

Euphrates River

Tigris Piler

Persian Gulf



- Please read the paper given and answer questions 1-3.
- Also answer the 4 and 5 by doing some research and/or using what was presented today.

• If you need use the extra paper provided to you.

## The Rise of Civilization

- Hunter-gatherer groups first settle in Mesopotamia more than 12,000 years ago.
- Over time, these people learned how to plant crops to grow their own food.

 Every year, floods on the Tigris and Euphrates rivers brought silt, a mixture of rich soil and tiny rocks, to the land.

• The fertile silt made the land ideal for farming.

## The Rise of Civilization

- The first farm settlements formed in Mesopotamia as early as 7000 BC.
- Farmers grew wheat barley, and other types of grain.
- Livestock, birds, and fish were also good sources of food.
- Plentiful food led to population growth, and villages formed.
- Eventually, these early villages developed into the world's first civilization.

# What made civilization possible in Mesopotamia?

## Farming and Cities

- Although Mesopotamia had fertile soil, farming wasn't easy there.
- The region received little rain.
- This meant that the water levels in the Tigris and Euphrates rivers depended on how much rain fell in eastern Asia Minor where the two rivers began.
- When a great amount of rain fell there, water levels got very high.

## Farming and Cities

- Flooding destroyed crops, killed livestock, and washed away homes.
- When water levels were too low, crops dried up.
- Farmers knew they need a way to control the river's flow.

## **Controlling Water**


- To solve their problems, Mesopotamians used <u>irrigation</u>, a way of supplying water to the land.
- To irrigate their land, they dug out large storage basins to hold water supplies.
- Then they dug canals, humanmade waterways, that connected these basins to a network of ditches.
- These ditches brought water to their fields.


## **Controlling Water**

 To protect their fields from flooding, farmers built up the banks of the Tigris and Euphrates.

 These built-up banks held back floodwaters even when river levels were high.

## Early settlements in Mesopotamia were located near rivers. Water was not controlled, and flooding was a major problem.





Later, people built canals to protect houses from flooding and move water to their fields.

### Formative

- Due Date: Friday September 30<sup>th</sup>, 2016
- Make a travel brochure for a trip back to Ancient Mesopotamia.
- Make this brochure double sided and please print or have printed your brochure by next Friday.
- This will be graded on the following points (worth 30 points):
  - Understanding of Mesopotamia History
  - Creativity with how to get people to go to Mesopotamia
  - Organization of the content.

## Formative (example)

City of Pleasantries Door is coursis a style Baronad and historical impact of Picture to overvisioning. Chart one of Italy's most stavophetic and pleasant, recentlence to the start of the start recentlence to

> that contributed so much to the calcutal development of Europe.

Its outling buildings, formalable goliettes and tossente crommal churches attent to the Florentine loss of display. Long after it had act on the political and accounts hostane, Florence upheld its degant appearance its skyline, all recent professys and kelly denses, is indeed plotting pair.

### Under the Tuscan Sun

Visitors to Transacty-come for many masses. Many come in search of fine art, others to acplicate the extraordinary country wide. Generators and wine buttle descend on Tracamy to enjoy the simple act wonderful cubins and wine. Walkars enjoy the mountain paths, cyclicits the rolling hills, summer recentioners the success and islands.

These is a lot to see and do in Turcomy the difficulty is scally where is start. The more you come to know the negles, the more extraordinary Turcomy appears.



#### City Surrounded by Water Venice is a unique marvel

Venezia, Lo Satanio intra, Quaven of the Adriatic, city of canado and pulsces? Or tanda y sever adire with crowds and charlatane? Venice's noture is dusk water and land, long bi-rowy and doubtful former, sity delicacy and dis melanchody. When this precises place sinks, the world will be the porter.

For achors and year othe city was one of the most enduring more sattle see powers on the face of the earth. Today the brillinesce and influence have long since fielded, leaving a town of tarnished glories, out of time and out of place, so achingly beautiful it's hard not to look, for the back of the set.

the state of the second second

#### When In Rome ....

See and do everything Roman Rishael to say what you'll find asset heathching about the Eleman City: the propert optimics of the Roman, the timelesmess of the Romania, the program of the Romania, the program of the Colossem, trying to cross amount instructions of the bill fire your calls here.

Make like the trials and some your senses in the real of planeaus the city has to obtain form the grandinos thath of facing contrasts of includent history under your fact to the small history under some fact to the small history under some fact day.



#### Living on the Edge The Breethtaking Analfi Court

A stranders journey down the fidded Analli Coast, their power taken them partnicky of the provident them partnicky of the provident in analysis with host of sing in analysis with host of sing the fide second method by the recht into shapes reactivity for in the single state of the sing in the single state of the sing in the single second by the recht into single satisfiest of the integration of the state of the state of the state integration of the state of the state of the state integration of the state of the state of the state integration of

#### your adventure awaits.

## Food Surpluses

- Irrigation increased the amount of food farmers were able to grow.
- In fact, farmers could produce a food surplus, or more than they needed.
- Farmers also used irrigation to water grazing areas for cattle and sheep.


• As a result, Mesopotamians ate a variety of foods. Fish, meat, wheat, barley, and dates were plentiful.

## Food Surpluses

- Because irrigation made farmers more productive, fewer people needed to farm.
- Some people became free to do other jobs.
- As a result, new occupations developed.
- For the first time, people became crafters, religious leaders, and government workers.
- This type of arrangement in which each worker specializes in particular task or job is called a division of labor.

## Food Surpluses

- Having people available to work in different jobs meant that society could accomplish more.
- Large projects, such as constructing buildings and digging irrigation systems, required specialized workers, managers, and organization.
  - To complete these projects, the Mesopotamians needed structure and rules.
- Structure and roles could be provided by laws and government.





With irrigation, the people of Mesopotamia were able to grow more food.

Food surpluses allowed some people to stop farming and concentrate on other jobs, like making day pots or tools.

4

## The Appearance of Cities

- Over time, Mesopotamian settlements grew in size and complexity.
- They gradually developed into cities between 4000 and 3000 BC.
- Despite the growth of cities, society in Mesopotamia was still based on agriculture.
- Most people still worked in farming jobs.
- However, cities were becoming important places.



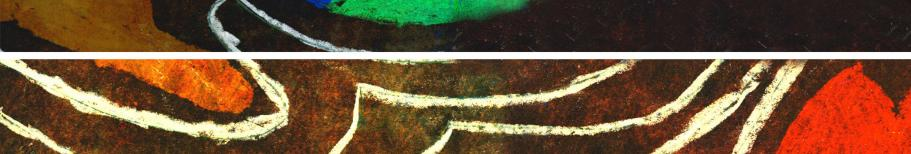
 People traded goods there, and cities provided leaders with power bases.

 They were the political, religious, cultural and economic centers of civilization.



# Why did the Mesopotamians create irrigation systems?

## The Rise of Sumer







## An Advanced Society

- In southern Mesopotamia, a people known as the Sumerians developed the world's first civilization.
- No one knows where they came from or when they moved into the region.
  - However, by 3000 BC, several hundred thousand Sumerians had settle in Mesopotamia, in a land they called Sumer.
  - There they created an advanced Society.



## The City-States of Sumer

- Most people in Sumer were farmers.
- They lived mainly in rural, or countryside, areas.
  - The centers of Sumerian society, however, were the urban, or city areas.
  - The First cities in Sumer had about 10,000 residents.

Over time, the cities grew. Historians think that by 2000 BC, some of Sumer's cities had more than 100,000 residents.

## The City-States of Sumer

- As a result, the basic political unit of Sumer combined the two parts.
- This unit was called a city-state.
- A city-state consisted of a city and all the countryside around it.
- The amount of countryside controlled by each city-state depended on its military strength.
- Stronger city-states controlled larger areas.
- City-states in Sumer fought each other to gain more farmland.
- As a result of these conflicts, the citystates built up strong armies.
- Sumerians also built strong, thick walls around their cities for protection.

## The City-States of Sumer

- Individual city-states gained and lost power over time.
- By 3500 BC, a city-state known as Kish had become quite powerful.
- Over the next 1,000 years, the city-states of Uruk and Ur fought for dominance.
- Of of Uruk's kings, known as Gilgamesh became a legendary figure in Sumerian literature.