

### Pacific Beach Taylor Library 4275 Cass Street, San Diego, CA 92109 Wednesday, January 28, 2015: 6:30-8:30 pm AGENDA (REVISED)

- Item 1 6:30 Call to Order, Quorum
- Item 2 Current Agenda Modifications and Approval Consent Items: World Gym AT&T Wireless (replace equipment)
- Item 3 December 2, 2014 Minutes Modifications and Approval
- Item 4 Chair's Report Presenter: Brian J. Curry Officer Vacancies (Possible Action Item) Year-End 2014 Report (Action Item) CPC, Vacation Rentals, SDUSD (Information Item)
- Item 5 6:50 **Non-Agenda Public Comments** (Note: 2 minutes maximum per speaker) Issues *not* on Agenda and within the jurisdiction of Pacific Beach Planning Group.
- Item 6 7:05 **Government Office Reports (Information Item)** Presenter: Liezl Mangonon (Rep - City Councilmember Zapf)
- Item 7 7:15 **Rose Creek Coastal Connection (Action Item)** Presenters: Ann Van Leer and/or Kelly Makley Motion: PBPG write a letter inn support of the Rose Creek Coastal Connection and urging the City to include the project in the City's CIP to build the project.
- Item 8 7:35 **Development Subcommittee (Information Item)** Presenter: Chris Olson PB Mobility Study, Barnard Asian Pacific, PB Pathways, PB Middle School/YMCA, De Anza/MB Gateway/Audubon Society Grant, PB EcoDistrict/SD Climate Action Plan, Balboa Transit TOD & SP
- Item 9 8:00 **Code Enforcement (Action and Information Items)** Presenter: Henish Pulickal 1. California Coconut Company Neighborhood Use Permit (Action Item) Presenters: Andrew Christensen and Ryan Ream
  - 2. 4104-4110 Jewell Street: dumpster issue (possible action item)
  - 3. South Quincy / PB Drive & Olney: tree removals (possible action item)
  - 4. Oliver Street: remove wall, street restoration w/o fencing (possible action item)

- Item 10 8:20 **Mission Bay Gateway update (Information Item)** Presenter: Scott Chipman
- Item 11 Other Subcommittees and Reports (Time Permitting) Elections: Imelda McClendon Communications Subcommittee: Baylor Triplett Special Events: Eve Anderson Traffic and Parking: Michael Beltran
- Item 12 8:30 Adjournment
- Next Meeting: Wednesday, February 25, 2015

### Minutes P.B.P.G. Code Compliance Subcommittee Tues. January 13, 2015 @ P.B. Library. 6:45 pm.

- 1. Call to order: 6:45
  - Introductions; sign in Henish Pulickal (chair), Baylor Triplett, Debbie Conca (left 7:57), Scott Chipman, Don Gross, Joe Wilding, Eve Anderson, Larry Emlaw (6:50), Jim Krokee (7:45)
  - Guests/presenters Sharon Quan, Andrew Christensen, Ryan Ream
- 2. Approval of the agenda (Action) with date and location correction approved without objection
- 3. Approval of minutes (Action) Posted on the website Henish/Debbie 4-0-2
- 4. Non-Agenda Public Comment
  - Don Environmental Department can be very helpful, more helpful, than some other city departments and should be considered a resource by Code Compliance committee
- 5. Chair's report: Henish Pulickal new baby, PROW update is pending. Apologies for the delay.
- 6. Action Item: **Motion** to approve a neighborhood use permit for the California Coconut Company. Presentation by Andrew Christensen and Ryan Ream. Questions were asked about bathrooms, trash, water, storage of the equipment and others. **Motion to approve NUP** Eve/Scott 6-0-1
- 7. Item 7 tabled until end of meeting
- 8. Mini-dorm information item. <u>Mini Dorm Info</u> 1804 Diamond. A citizen has expressed concern this is a mini-dorm. The citizen did not appear. The current owner is Baylor Triplet. He indicated there are 7 bedrooms with 6 parking spaces, that a PB resident, Ingrid Hohe, has filed a code compliance complaint. Baylor indicated that most of the surrounding properties are apartment structures and that he may have to apply for a high occupancy permit which includes yearly inspections and \$1,000 fee. According to 2008 code no more than 5 individuals can occupy a residence who are not related. When asked how many were occupying this residence Baylor indicated he "would rather not answer that question." NOTE: although it was not said during the meeting Baylor was considered the home owner during the discussion and not a member of the planning group subcommittee. No vote was taken.
- 9. Motion: Request City Arborist (Jim Tarbert) to discuss tree policy for general PBPG meeting. Motion

   to have the city arborist come to a general meeting and present and answer questions related to
   removing and replacing street trees. Joe/Larry 7-0-0
- 10. Code violation: Quik Corner at Garnet and Dawes. Windows covered with promo ads. Two community members have made mention of these violations. They will be encouraged to file code compliance complaints with the city if they think these are violations. No vote was taken.
- 11. PROW walk update Garnet Avenue assessment team According to Don several people at the city indicated this was good work.
- 12. Items a I. Review PB Project list and action item if necessary: Don Gross presented the following items:
  - PBMS. Angle parking, One-way street, Bike lane. (Design drawings provided 0) these were reviewed as a potential improvement on Diamond Street.

- Pacific Beach Drive between Noyes and Olney. (Pics provided 1). 10' width of street has been captured on the south side by an encroaching fence. This is a project for consideration in the near future.
- South Graham. Sidewalk right of way has been encroached by tree. (Pics provided 2). Tree has been removed to grade level. Next step stump removal. Replacing sidewalk is being encouraged. (Pics provided 2a). telephone pole and private step encroaching on public right of way.
- Pink dumpster/sidewalk 4104 and 4110 Jewell. (Pics provided 3). Dumpster, landscape and rocks blocking public accessibility to sidewalk area. Dumpster has been relocated/removed?
- Tourmaline and Dawes. (Pics provided 4). Landscaping and street barrier blocking public righ of way. In design voted on previously.
- Oliver street west. (Pics provided 5). Wall was to be removed by city by January 1<sup>st</sup>. Not yet done. **Motion: PBPG to write a letter to urge the city to remove the wall and restore the street with no fencing.** Scott/Debra 8-0-0
- Alley north of Strandway (dumpsters). (Pics provided 6). Public access and aesthetics have been improved with the elimination of dumpsters.
- Alley north of Strandway (parking). (Pics provided 7). Work to remove obstructions and parking pending. An inaccurate sign restricting parking on the public "street" to "Permit Parking Only" was exposed in a picture. Work to correct and remove all ongoing.
- South Quincy tree problem. (Pics provided 8). Just West of Mission Bay High School, this is an area of trash, overgrowth, dog poop and homeless encampment. The Navy and School District are coordinating removal.
- South Quincy Hideout. (Pics provided 9, 9a, 9b). At the Southwest corner of Mission Bay High School, this is an area of overgrowth, homeless encampment and all are blocking the free flow of street drainage from Mount Soledad area and south.
- PBD Hide out. (Pics provided 10) Also at the Southwest corner of Mission Bay High School, this is an area of overgrowth, homeless encampment and all are blocking the free flow of street drainage from Mount Soledad area and south. Lorie Zapf has been at the site and is helping to facilitate the work to clear.
- Deco Bikes. (Pics provided 11) The concrete pad was installed in a place that makes future improvement of the bike path transition nearly impossible. It was mentioned this location also competes directly with Campland bike rentals. Several committee members expressed concern over Deco Bikes business methods.

ITEM 7: James Krokee – the items below were identified as areas of great concern and degradation of quality of life in PB brought to the attention of the Vacation Rental Sub Committee by community members. No or little enforcement of problems associated with these issues is occurring.

- a. 7 day minimum rental for multifamily homes this is a Mission Beach code requirement that is not being followed.
- b. CAPP program effectiveness people call and complain but often the program isn't implemented.
- c. Granny flat conversions these have and are occurring but need to be addressed with individual code compliance complaints.
- d. Vacation rental permit discussion the subcommittee hopes to address some of the public concerns with effective regulations and enforcement.
- 13. Adjourned 8:20

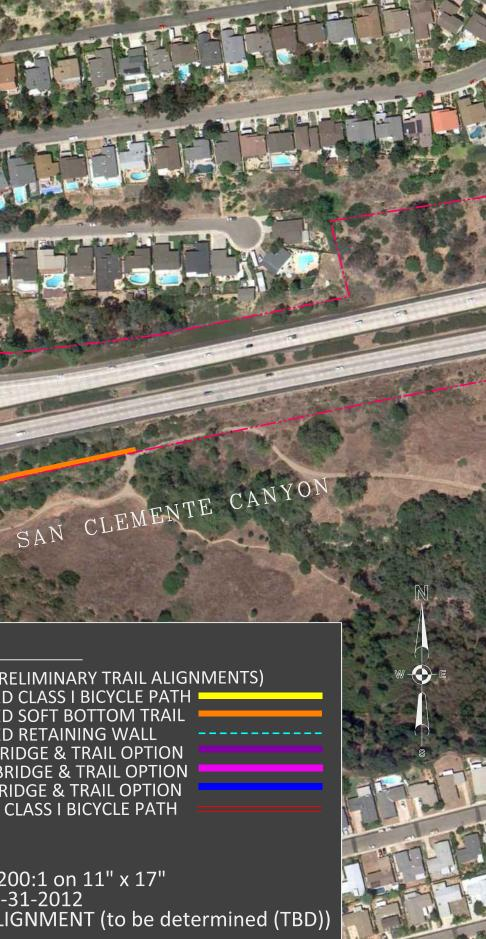
Minutes: Scott Chipman 619 990 7480, scott@chipman.info

# 52 LEGEND

Caltrans ROW

(USING PRELIMINARY TRAIL ALIGNMENTS) PROPOSED CLASS I BICYCLE PATH PROPOSED SOFT BOTTOM TRAIL PROPOSED RETAINING WALL NORTH BRIDGE & TRAIL OPTION CENTER BRIDGE & TRAIL OPTION SOUTH BRIDGE & TRAIL OPTION EXISTING CLASS I BICYCLE PATH

SCALE - 200:1 on 11" x 17" DATE - 8-31-2012 FINAL ALIGNMENT (to be determined (TBD))





Existing view from northeast

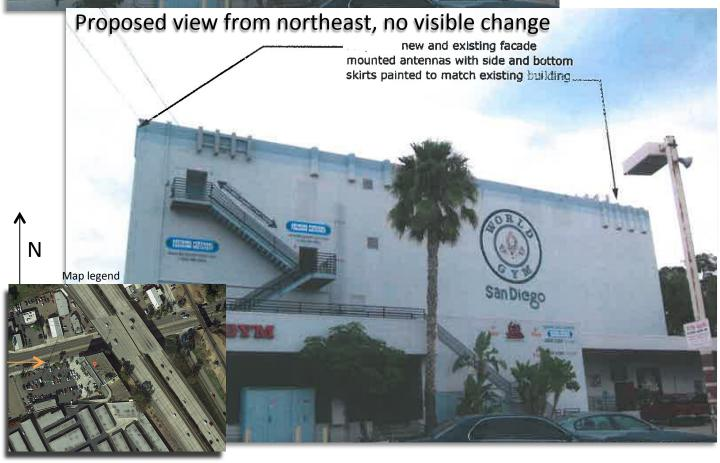
# AT&T E. Pacific Bch SD0306 WCS Photo Simulations



)ePratti Inc.

Site Address: 2949 Garnet Ave San Diego. CA 92109


AT&T Agent: Tim Henion DePratti, Inc. (503) 519-8591 thenion@deprattiinc.com





Existing view from southwest

# AT&T E. Pacific Bch SD0306 WCS Photo Simulations





Site Address: 2949 Garnet Ave San Diego. CA 92109

AT&T Agent: Tim Henion DePratti, Inc. (503) 519-8591 thenion@deprattiinc.com

### Proposed view from southwest, no visible change


facade mounted antennas with side and bottom skirts painted to match existing building \_\_\_\_\_

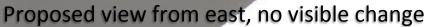
Map legend

Ν



# AT&T E. Pacific Bch SD0306 WCS Photo Simulations







Site Address: 2949 Garnet Ave San Diego. CA 92109

AT&T Agent: Tim Henion DePratti, Inc. (503) 519-8591 thenion@deprattiinc.com





# SITE NUMBER: SD0306 (WCS) SITE NAME: EAST PACIFIC BEACH

USID: 14091 FA LOCATION CODE: 10086209

DRAWING INDEX		REV.	DIRECTIONS			DEVELOPMEN
T01 TITLE SHEET A01 SITE PLAN A02 ANTENNA & EQUIPMENT LAYOUT PLANS A03 ELEVATIONS A04 ELEVATIONS D01 DETAILS D02 DETAILS		0 0 0 0 0 0 0	FROM AT&T SAN DIEGO OFFICE         1.       HEAD WEST ON TRADE ST TOWARD         2.       TAKE MIRAMAR RD, LA JOLLA VILLA         3.       TAKE THE 1ST LEFT ONTO CAMINO         4.       TURN RIGHT ONTO MIRAMAR RD         5.       CONTINUE ONTO LA JOLLA VILLAGE         6.       SLIGHT LEFT TO STAY ON LA JOLLA'         7.       SLIGHT RIGHT ONTO THE I-5 S RA         8.       TURN RIGHT ONTO I-5 S         9.       TAKE THE EXIT TOWARD BALBOA AN         10.       MERGE ONTO MISSION BAY DR         11.       TURN LEFT ONTO GARNET AVE         DESTINATION WILL BE ON THE RIGH	GE DR AND I–5 S TO GARNET AVE SANTA FE DR A VILLAGE DR MP /E/GARNET AVE		PROJECT SCOPE OF W 1. REPLACE (8) EXIST SKIRTS. TEXTURED 2. INSTALL (16) ADDIT 3. INSTALL (4) DC-6
				VICINITY MAP		BOXED BELOW IS A LIST O DEVIATIONS, AND THE REQU N/A IF LEFT BLANK:
			Per Soto	Estate Sale	Garnet St	SUBSTANTIAL CONFORMA 336532 EXISTING WCFs ON SA AT&T, OTHERS
7 SHEETS TOTAL ** NOTE: ALL WORK AN	ND MATERIALS SHALL BE PERFORMED A	ND INSTALLED	S Amber Financial Group	t St Nutri Sport Garnet Avenue		BUILDING CODE INFOR OCCUPANCY = CONSTRUCTION TYPE = SPRINKLER SYSTEM =
CODE COMPLIANCE IN ACCORDANCE WITH T	THE CURRENT EDITIONS OF THESE CODE CONSTRUED TO PERMIT WORK NOT C 5. 2013 CALIFORNIA ENERGY CODE (2008 EDITION CALIFORNIA ENERGY BUILDING ENERGY EFFICIENCY STAND 6. 2013 CALIFORNIA FIRE CODE (CF (2012 EDITION OF INTERNATIONAL FI	ES. NOTHING IN CONFORMING TO COMMISSION DARDS) FC) IRE CODE WITH	Amber Hinancial Group			PROJECT TEAM: CONSTRUCTION: PHONE: SITE ACQUISITION: PHONE: PLANNING: PHONE: ARCHITECT: PHONE:
7337 TRADE STREET, 3 EAST, ROOM 3684 SAN DIEGO, CA 92121-4202	Deprattine.	EA	ST PACIFIC BEACH SD0306 (WCS) 2949 garnet avenue san diego, ca 92109	DCI PACIFIC A E C WORKS A E C WORKS A CHITECTURE   ENGINEERING   CONSULTING 24 EXECUTIVE PARK   SUITE 110   IRVINE   CA 92614 2 94 975.1000   949 475.1001   F		0 07/08/14 ISSUED FOR ZONIN NO. DATE SCALE AS SHOWN DESIG

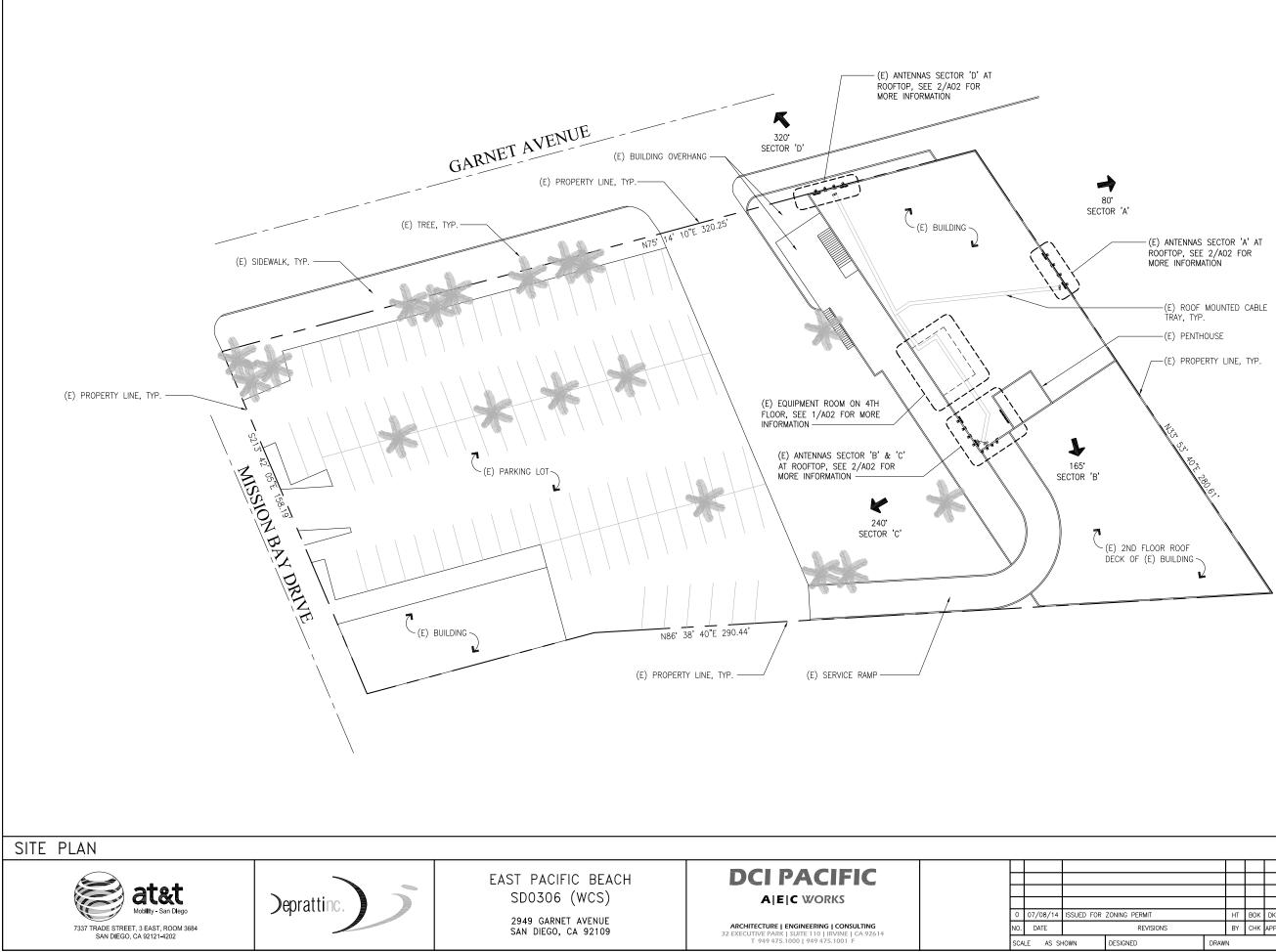
APPROVAL	DATE	SIGNATURE
P.M. :		
C.M. :		
S.A.C. :		
R.F. :		
ZONING :		

### ENT SUMMARY

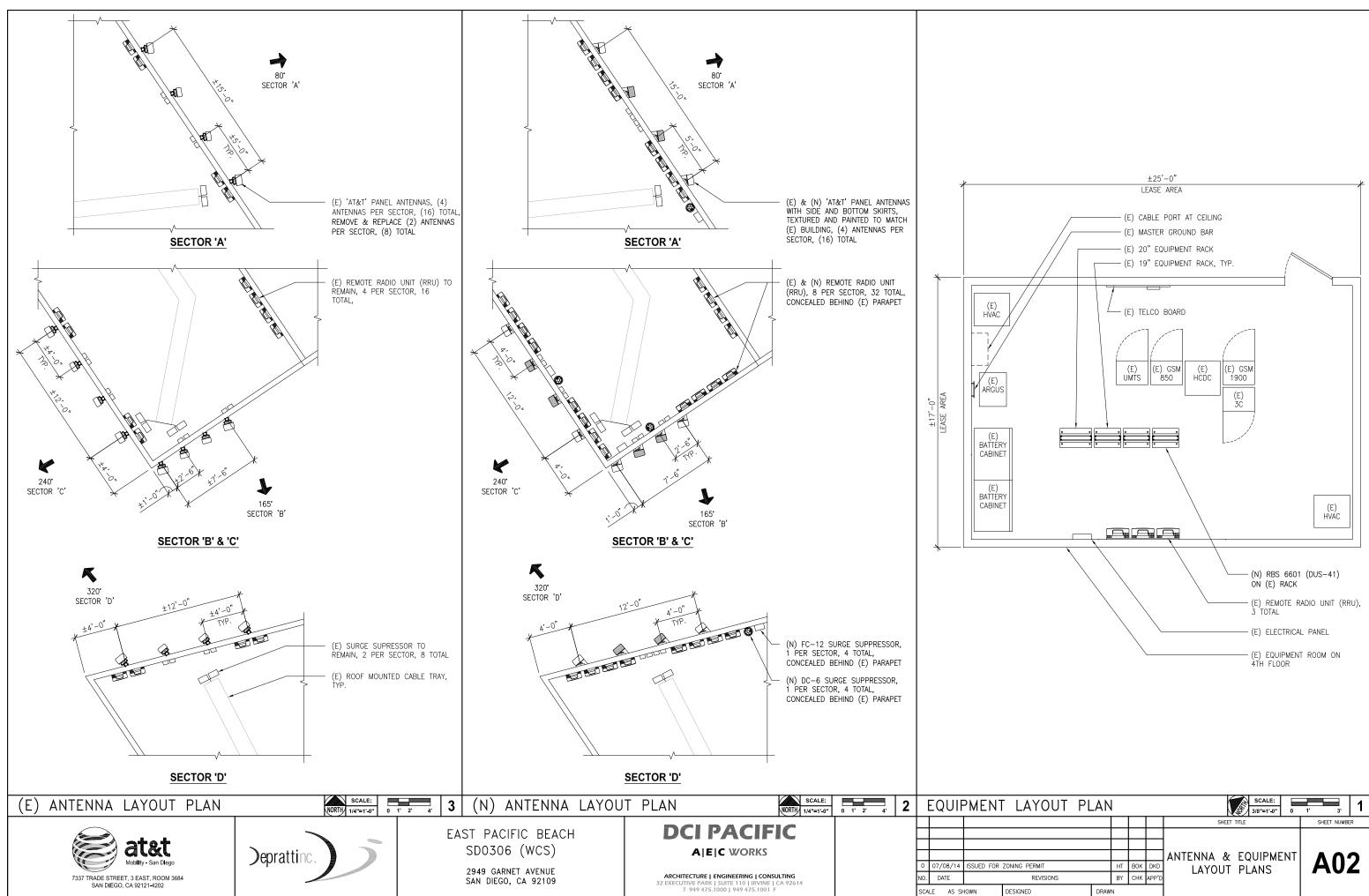
### WORK FOR SUBSTANTIAL CONFORMANCE REVIEW FOR LUP # 845920:

XISTING 6' PANEL ANTENNAS WITH (8) 4' PANEL ANTENNAS WITH SIDE AND BOTTOM 2ED AND PAINTED TO MATCH (E) BUILDING. DDITIONAL RRU'S TO EXISTING (16) RRU'S, 32 TOTAL, CONCEALED BEHIND (E) PARAPET. --6 AND (4) FC-12, CONCEALED BEHIND (E) PARAPET.

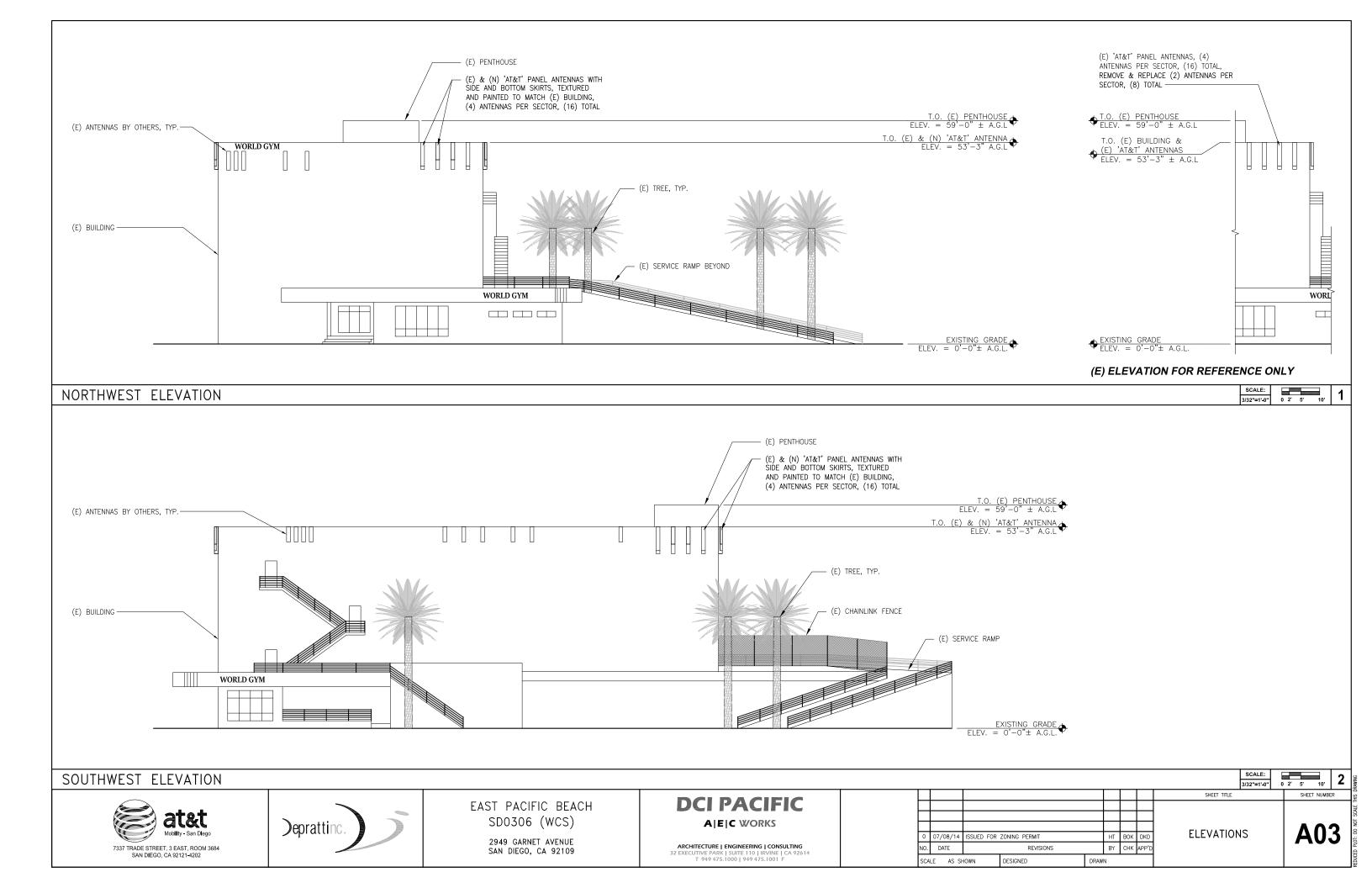
		PF	OPERTY INFORMATION:	
OF DEVELOPMENT REGULATION EQUIRED PERMITS/APPROVALS,		<u>LEG</u>	AL DESCRIPTION:	
MANCE REVIEW TO PTS				
SAME PROPERTY:				
		LEA	ESSOR PARCEL NUMBER: 424–141– SE AREA: ±425 SQ. VNER:	
DRMATION:			NER: VIKING EXPRESS LP DRESS: 2949 GARNET AVE.	
B, S-2 (AT EQUIPMENT ROOM)			SAN DIEGO, CA 92109	
V-B			NTACT: .	
		PH FA)	ONE: .	
		170	· ·	
		ZC	NING INFORMATION:	
		JU	RISDICTION: CITY OF SAN DIEC	GO
MATT SAIA			NING DESIGNATION: CC-4-2	
(858) 349-9390		EXI	STING ZONING NO.: .	
HARDI DESAI		1 11	ITUDE: 32°48'23.00" N	1
(858) 229–8736 HARDI DESAI			NGITUDE: 117° 12' 57.99"	
(858) 229-8736		то		
D.K. DO, RA			P OF (E) STRUCTURE: SE OF STRUCTURE:	
(949) 475-1000		50		
			SHEET TITLE	SHEET NUMBER
	-		TITLE SHEET	T01
NING PERMIT H	_	DKD APP'D		
		APP D		
ESIGNED DRAWN				

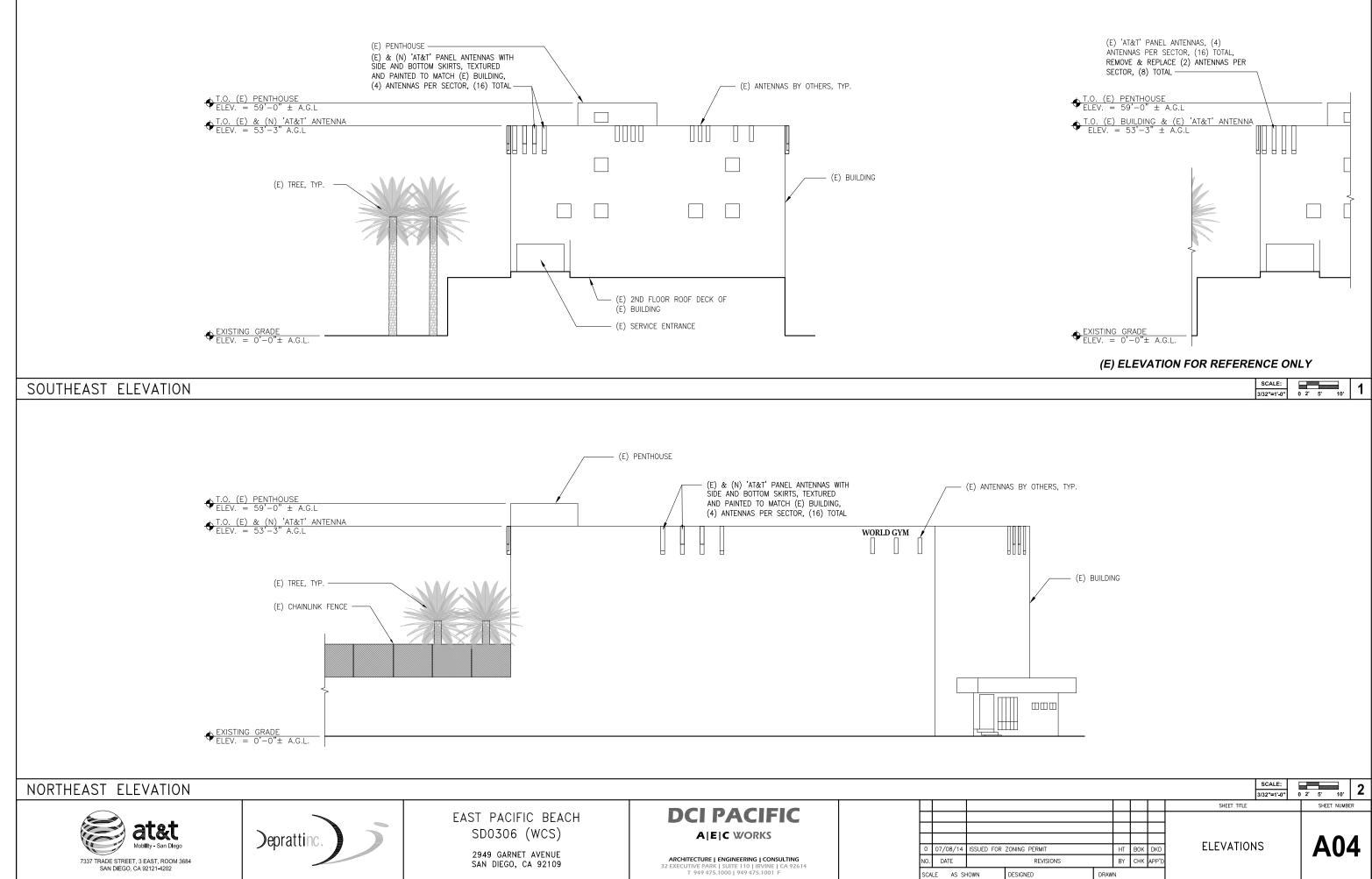


					SCALE: [ NORTH 1"=20'-0"	) 5'	10' 20'	1	DRAWING
					SHEET TITLE		SHEET NUMBE	R	THIS D
									SCALE T
NING PERMIT REVISIONS						ΛΛ	4	DO NOT	
		HT	BOK	DKD	SITE PLAN	AU		PLOT: D	
		BY	СНК	APP'D			-		
ESIGNED	DRAWN								REDUCED

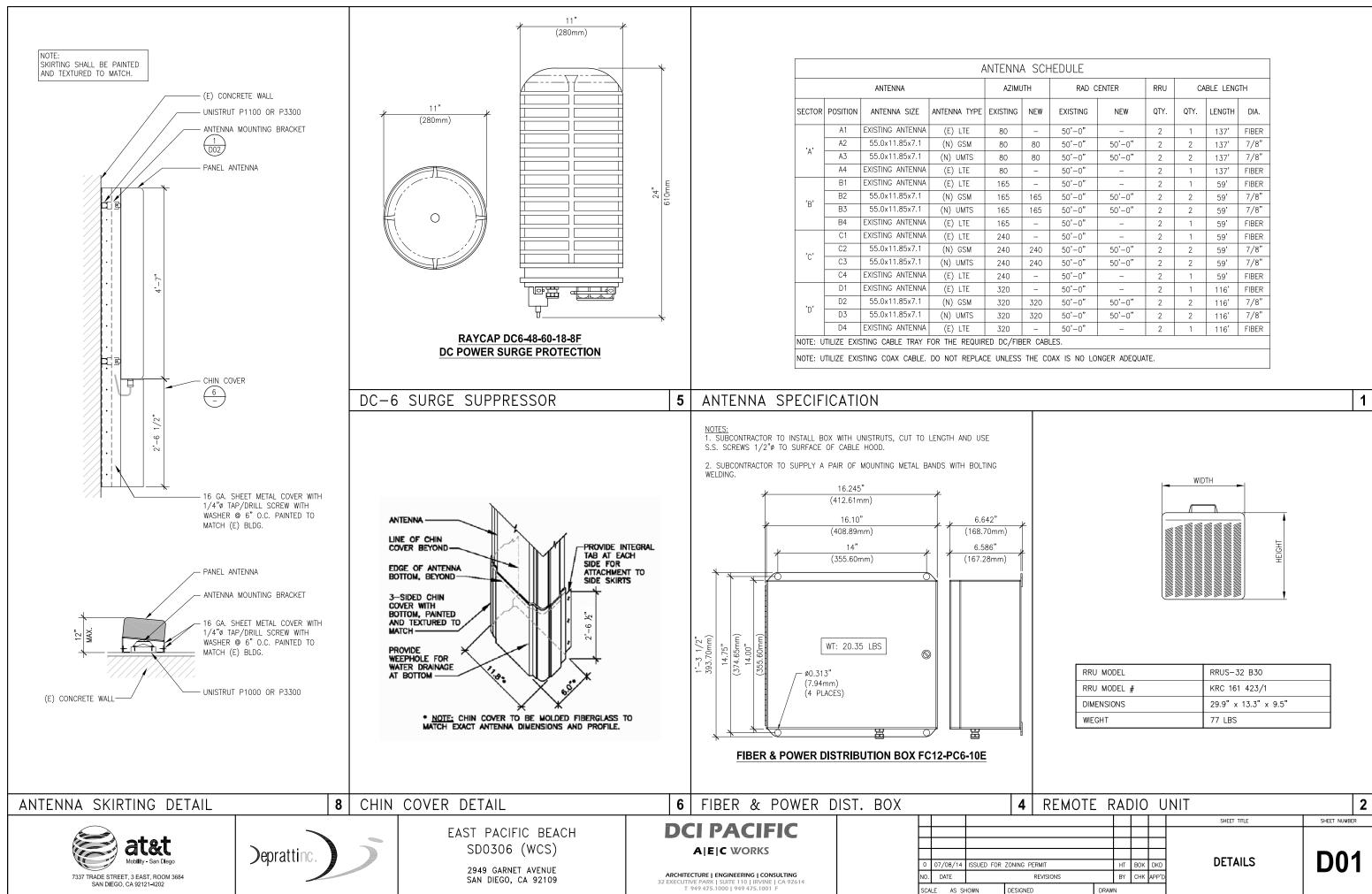


(N) RBS 6601 (DUS-41) ON (E) RACK (E) REMOTE RADIO UNIT (RRU) 3 TOTAL (E) ELECTRICAL PANEL (E) EQUIPMENT ROOM ON 4TH FLOOR	]
LAYOUT PLAN	1
NING PERMIT HT BOK DKD REVISIONS BY CHK APP'D ESIGNED DRAWN	



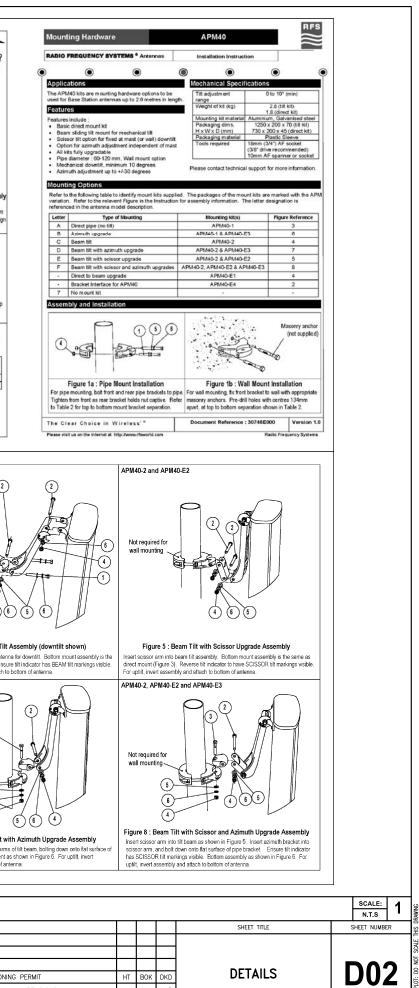


JCED PLOT: DO NOT SCALE THIS D



NA	A SCH	HEDULE									
IMU	MUTH RAD CENTER		ENTER	RRU	CA	BLE LENGTH					
IG	NEW	EXISTING	NEW	QTY.	QTY.	LENGTH	DIA.				
	-	50'-0"	-	2	1	137'	FIBER				
	80	50'-0"	50'-0"	2	2	137'	7/8"				
	80	50'-0"	50'-0"	2	2	137'	7/8"				
	-	50'-0"	-	2	1	137'	FIBER				
	-	50'-0"	-	2	1	59'	FIBER				
	165	50'-0"	50'-0"	2	2	59'	7/8"				
	165	50'-0"	50'-0"	2	2	59'	7/8"				
	I	50'-0"	-	2	1	59'	FIBER				
	Ι	50'-0"	-	2	1	59'	FIBER				
	240	50'-0"	50'-0"	2	2	59'	7/8"				
	240	50'-0"	50'-0"	2	2	59'	7/8"				
	-	50'-0"	-	2	1	59'	FIBER				
	-	50'-0"	-	2	1	116'	FIBER				
	320	50'-0"	50'-0"	2	2	116'	7/8"				
	320	50'-0"	50'-0"	2	2	116'	7/8"				
	-	50'-0"	-	2	1	116'	FIBER				
FIB	ER CABI	LES.									
SS	SS THE COAX IS NO LONGER ADEQUATE.										

					<image/> <image/>
NOT USED	7	NOT USED		5	
					<image/>
NOT USED	8	NOT USED		6 ANTENNA	MOUNTING BRACKET
Abbility - San Diego 7337 TRADE STREET, 3 EAST, ROOM 3684 SAN DIEGO, CA 92121-4202	Deprattinc.	SD0 2949	306 (WCS)	CHIPACI ALEIC WORK	ONSULTING NE   CA 92614         0         07/08/14         ISSUED FOR ZONING PER NO.



-	-	-	-

REVISIONS

BY CHK APP'D

DRAWN



# SITE NUMBER: SD0306 (WCS) SITE NAME: EAST PACIFIC BEACH

USID: 14091 FA LOCATION CODE: 10086209

DRAWING INDEX		REV.	DIRECTIONS			DEVELOPMEN
T01 TITLE SHEET A01 SITE PLAN A02 ANTENNA & EQUIPMENT LAYOUT PLANS A03 ELEVATIONS A04 ELEVATIONS D01 DETAILS D02 DETAILS		0 0 0 0 0 0 0	FROM AT&T SAN DIEGO OFFICE         1.       HEAD WEST ON TRADE ST TOWARD         2.       TAKE MIRAMAR RD, LA JOLLA VILLA         3.       TAKE THE 1ST LEFT ONTO CAMINO         4.       TURN RIGHT ONTO MIRAMAR RD         5.       CONTINUE ONTO LA JOLLA VILLAGE         6.       SLIGHT LEFT TO STAY ON LA JOLL'         7.       SLIGHT RIGHT ONTO THE I-5 S RA         8.       TURN RIGHT ONTO I-5 S         9.       TAKE THE EXIT TOWARD BALBOA AN         10.       MERGE ONTO MISSION BAY DR         11.       TURN LEFT ONTO GARNET AVE         DESTINATION WILL BE ON THE RIGH	GE DR AND I–5 S TO GARNET AVE SANTA FE DR A VILLAGE DR MP /E/GARNET AVE		PROJECT SCOPE OF W 1. REPLACE (8) EXIST SKIRTS. TEXTURED 2. INSTALL (16) ADDIT 3. INSTALL (4) DC-6
				VICINITY MAP		BOXED BELOW IS A LIST O DEVIATIONS, AND THE REQU N/A IF LEFT BLANK:
			Per Soto	Estate Sale	Garnet St	SUBSTANTIAL CONFORMA 336532 EXISTING WCFs ON SA AT&T, OTHERS
	ND MATERIALS SHALL BE PERFORMED A		S Amber Financial Group	t St Nutri Sport Garnet Avenue		BUILDING CODE INFOR OCCUPANCY = CONSTRUCTION TYPE = SPRINKLER SYSTEM =
CODE COMPLIANCE IN ACCORDANCE WITH T	THE CURRENT EDITIONS OF THESE CODE CONSTRUED TO PERMIT WORK NOT C 5. 2013 CALIFORNIA ENERGY CODE (2008 EDITION CALIFORNIA ENERGY BUILDING ENERGY EFFICIENCY 6. 2013 CALIFORNIA FIRE CODE (CF (2012 EDITION OF INTERNATIONAL FI	ES. NOTHING IN CONFORMING TO COMMISSION DARDS) FC) IRE CODE WITH	Amber Hinancial Group			PROJECT TEAM: CONSTRUCTION: PHONE: SITE ACQUISITION: PHONE: PLANNING: PHONE: ARCHITECT: PHONE:
7337 TRADE STREET, 3 EAST, ROOM 3684 SAN DIEGO, CA 92121-4202	Deprattine.	EA	ST PACIFIC BEACH SD0306 (WCS) 2949 garnet avenue san diego, ca 92109	DCI PACIFIC A E C WORKS A E C WORKS A CHITECTURE   ENGINEERING   CONSULTING 24 EXECUTIVE PARK   SUITE 110   IRVINE   CA 92614 2 94 975.1000   949 475.1001   F		0 07/08/14 ISSUED FOR ZONIN NO. DATE SCALE AS SHOWN DESIG


APPROVAL	DATE	SIGNATURE
P.M. :		
C.M. :		
S.A.C. :		
R.F. :		
ZONING :		

### ENT SUMMARY


### WORK FOR SUBSTANTIAL CONFORMANCE REVIEW FOR LUP # 845920:

XISTING 6' PANEL ANTENNAS WITH (8) 4' PANEL ANTENNAS WITH SIDE AND BOTTOM 2ED AND PAINTED TO MATCH (E) BUILDING. DDITIONAL RRU'S TO EXISTING (16) RRU'S, 32 TOTAL, CONCEALED BEHIND (E) PARAPET. --6 AND (4) FC-12, CONCEALED BEHIND (E) PARAPET.


		PF	OPERTY INFORMATION:	
OF DEVELOPMENT REGULATION EQUIRED PERMITS/APPROVALS,		<u>LEG</u>	AL DESCRIPTION:	
MANCE REVIEW TO PTS				
SAME PROPERTY:				
		LEA	ESSOR PARCEL NUMBER: 424–141– SE AREA: ±425 SQ. VNER:	
DRMATION:			NER: VIKING EXPRESS LP DRESS: 2949 GARNET AVE.	
B, S-2 (AT EQUIPMENT ROOM)			SAN DIEGO, CA 92109	
V-B			NTACT: .	
		PH FA)	ONE: .	
		170	· ·	
		ZC	NING INFORMATION:	
		JU	RISDICTION: CITY OF SAN DIEC	GO
MATT SAIA			NING DESIGNATION: CC-4-2	
(858) 349-9390		EXI	STING ZONING NO.: .	
HARDI DESAI		1 1 1	ITUDE: 32°48'23.00" N	1
(858) 229–8736 HARDI DESAI			NGITUDE: 117° 12' 57.99"	
(858) 229-8736		то		
D.K. DO, RA			P OF (E) STRUCTURE: SE OF STRUCTURE:	
(949) 475-1000		50		
			SHEET TITLE	SHEET NUMBER
	-		TITLE SHEET	T01
NING PERMIT H	_	DKD APP'D		
		APP D		
ESIGNED DRAWN				




					SCALE: NORTH 1"=20'-0"	) 5'	10' 20'	1	DRAWING
					SHEET TITLE		SHEET NUMBE	R	THIS D
									SCALE T
NING PERMIT REVISIONS						ΛΛ	4	DO NOT	
		HT	BOK	DKD	SITE PLAN	AU		PLOT: D	
		BY	СНК	APP'D			-		
ESIGNED	DRAWN								REDUCED




			(E) 3C	(E) HVAC
			<ul> <li>(N) RBS 6601</li> <li>ON (E) RACK</li> <li>(E) REMOTE R 3 TOTAL</li> <li>(E) ELECTRICA</li> <li>(E) EQUIPMEN 4TH FLOOR</li> </ul>	ADIO UNIT (RRU), L PANEL
LAYOUT PI	LAN	SHEET	SCALE: 3/8"=1'-0" 0	1' 3' 1 SHEET NUMBER
NING PERMIT REVISIONS ESIGNED	HT BOK DKD BY CHK APP'D	ANTENNA & LAYOUT	EQUIPMENT	A02






JCED PLOT: DO NOT SCALE THIS D



NA SCHEDULE							
IMUTH RAD CENTER		RRU	CABLE LENGTH				
IG	NEW	EXISTING	NEW	QTY.	QTY.	LENGTH	DIA.
	-	50'-0"	-	2	1	137'	FIBER
	80	50'-0"	50'-0"	2	2	137'	7/8"
	80	50'-0"	50'-0"	2	2	137'	7/8"
	-	50'-0"	-	2	1	137'	FIBER
	-	50'-0"	-	2	1	59'	FIBER
	165	50'-0"	50'-0"	2	2	59'	7/8"
	165	50'-0"	50'-0"	2	2	59'	7/8"
	I	50'-0"	-	2	1	59'	FIBER
	Ι	50'-0"	-	2	1	59'	FIBER
	240	50'-0"	50'-0"	2	2	59'	7/8"
	240	50'-0"	50'-0"	2	2	59'	7/8"
	I	50'-0"	-	2	1	59'	FIBER
	I	50'-0"	-	2	1	116'	FIBER
	320	50'-0"	50'-0"	2	2	116'	7/8"
	320	50'-0"	50'-0"	2	2	116'	7/8"
	-	50'-0"	-	2	1	116'	FIBER
FIBER CABLES.							
SS THE COAX IS NO LONGER ADEQUATE.							

					<image/> <image/>
NOT USED	7	NOT USED		5	
					<image/>
NOT USED	8	NOT USED		6 ANTENNA	MOUNTING BRACKET
Abbility - San Diego 7337 TRADE STREET, 3 EAST, ROOM 3684 SAN DIEGO, CA 92121-4202	Deprattinc.	SD0 2949	306 (WCS)	CHIPACI ALEIC WORK	ONSULTING NE   CA 92614         0         07/08/14         ISSUED FOR ZONING PER NO.



-	-	-	-

REVISIONS

BY CHK APP'D

DRAWN

To be voted on January 31

### 1. By owner occupied homes

The PB vacation rental sub-committee recommends restricting vacation short-term rentals to a maximum of 60 days in the RS single family zone to owners who resides in their dwelling and the dwelling is declared as their primary residence.

### 2. Not allowing additional commercial enterprise in RS zones

The purchase of a dwelling solely for a vacation short-term commercial rental should not be allowed because this is a commercial business enterprise that should not occur in single family zones. Additionally homes should not be demolished to construct a vacation short-term rental.

## 3. Total restriction of vacation rental short-term rentals from the single family RS zone

The PB vacation rental sub-committee recommends that the City include in the Municipal Code, a restriction on the rental of single family dwellings in the RS zone for less than 30 days. Renting a dwelling in the single family RS zone less than 30 days should be a violation of the Municipal code resulting in a substantial fine not less than 3 times the actual amount of the rental.

### Background

- VRs which are a commercial visitor accommodation are fundamentally inconsistent with the nature and the goals for RS single family zones. The PBPG vacation rental sub-committee recommends that the City reword the municipal code so that there is a clear and unambiguous statement of the intent to keep residential zones as they were intended to be, free from customer based businesses of any sort and free from Vacation short-term rentals of less than 30 days.
- Vacation rentals offer daily and weekly rentals to tourists and they displace long-term residents who are vested in the community, and may join the town council, coach little league and whose kids help keep local schools open. Short-term tenants have little interest in public agencies or in the welfare of the citizenry. They do not participate in local government, coach little league, or join the hospital guild. They do not lead a scout troop, volunteer at the library, or keep an eye on an elderly neighbor. Literally, they are here today and gone tomorrow -- without engaging in the sort of activities that weld and strengthen a community.
- Vacation rentals create nuisances and overburden infrastructure in the single family zone which is not prepared for the added impact.
- Hotel rooms, vacation rentals along the bay and ocean, and other visitor accommodations including vacation rentals in other zones of the city are available to handle all tourist needs without adding their impact to the RS single family zone.

### 4. For existing vacation rentals in the RS Single Family zone

It is recommended by the PB Vacation rental sub-committee that existing vacation rental units in the RS single family would be grandfathered in for a period of two years then told to cease operations.

### 5. Noise and disturbances

The PBPG vacation rental sub-committee requests that the City improve real-time police response times to citizen complaints about noise or disturbance of the peace and strengthen the Community-Assisted Party Program (CAPP) to respond to citizen complaints.

### 6. Requested by Chris Olsen

Should the restrictions for single family be applied to the RM zone too where there are a number of split lots which are single family homes and others? Discussion and vote

### Approved recommendations from the Sub Committee

### **Recommendation**

Therefore the PBPG appointed sub-committee for investigating the vacation short-term rental of residences less than 30 days, recommends that the City modify the San Diego Municipal Code to require a conditional use permit for the operation of any vacation short-term rental citywide and that the permit fees be determined to cover the City's cost for management and enforcement of the permit.- *approved 9-0 by members of sub-committee* 

The Vacation Rental sub-committee additionally recommends that the City permit for the establishment and operation of any vacation short-term rental less than 30 days city wide, at a minimum shall include the following standards

- All businesses, agents, property managers or owners of property applying for a Vacation Rental permit shall include their 24/7 contact information along with phone numbers. This list shall be published in the City online web site.
- The permit shall require TOT as per Municipal Code.
- All marketing for the property shall have the permit number listed.
- The dwelling to be used as a vacation rental shall be reviewed by the City's Vacation Rental Manager who will determine the maximum number of people that could be housed in the rental by number of bedrooms and dwelling square footage and the maximum number of vehicles that can be parked at the rental by the property's number of off street parking
- The City's Vacation Rental Manager shall determine that the residence is properly maintained with no known code violations, adequate safety features like fencing for pools, along with a one or more fire extinguisher, smoke detectors by code, adequate storage of flammable liquids, and adequate trash and recycling containers
- The residence shall be equipped with one identification sign, with the names of the managing agency, agent, property manager or owner of the residence with the telephone number, the maximum number of occupants permitted to stay in the unit; the number of vehicles allowed to be parked on the property and the phone number of the Cities Vacation Rental Manager.
- All noise or disturbance violations at the short-term rental, reported by neighbors, shall be recorded by the police and given an incident number stating that this is a short-term rental. A copy shall be sent to the Cities Vacation Rental Manager. The City shall notify the listed property manager, operator, owner in writing with the evidence to substantiate any violation of noise or other permit requirement as per the City's CAPP program. After the notification of three substantiated violations of the noise ordinance within a 6 month period, the permit for operation can be revoked and fines levied to the property owner as per the CAPP program.

This may be appealed to the City for consideration to keep the vacation short-term rental permit.

- Any business, agent, property manager or owner of property who rentals one or more transient private home rental unit shall be required to obtain a City Business license and permit for operation.
- All short-term rental units shall be covered by a liability insurance policy with amounts determined by the City.

### Approved by members of sub-committee 8-1 Ryan Janz Mission Bay Vacation Rentals voted against and stated that Bullet four should be –

Universal standards for occupancy and parking willb e established (i.e. 2 occupants per bedroom + 2) and verified on the permit application by the City's Vacation Rental Manager. Exceptions to these standards will have to be approved by the City's Vacation Rental Manager. Standards can not be more restrictive then current city building code.

**Mr**. **Janz** also stated for bullet 5 to replace City Vacation Rental Manager shall determine with "The permit application for Vacation Rental shall contain a signed affidavit stating ....."

**Mr**. **Janz** also stated that for bullet 6 "Unless prohibited by current zoning , the residence"...

Mr Janz made some minor changes to bullet 7 on some words.

# In addition to the sub-committees recommendation of a permit and conditions several restrictions in the single family RS zone were approved.

### 1. Vacation rental use allowed but restricted

• The PBPG vacation rental sub-committee recommends that some standard proximity to regulate the conversion of single family homes into short-term rentals to keep areas of the single family zone from being completely converted into short-term rentals.

### Passed by sub-committee 6-3

**Ryan Janz opposed** Doesn't want restriction in Single Family zone – already 300 VRBO in the zone so how can you restrict them by proximity.

**Ryan Michaels opposed** existing VR – what to do with them **Tom Coats opposed** 

- 2. By time of rental period
- The PBPG vacation rental sub-committee recommends that a 7 day minimum rental which would allow the use of a single family zone home for short-term rentals without the resulting turnover and abuse that comes

from extremely short term rentals. In multifamily zones, which might be possible more agreeable for vacation short-term rentals, rentals are not allowed for less than 7 days. Why isn't a similar restriction in single family RS zones??

### Passed by sub committee 6-3 Ryan Janz opposed Joe Wilding opposed Karon Sumok opposed

Karen Sumek opposed two short a period, would limit access

### 3. By owner occupied homes

• The PBPG vacation rental sub-committee recommends restricting vacation short-term rentals in the RS single family zone to dwellings where an owner resides in his or her dwelling for a minimum 6 months per year and applies for a permit complying with all its conditions.

Fails by Sub-committee 3-6 – some discussion about changing wordage Scott Chipman opposed concerned about time and owner occupied Ryan Janz opposed doesn't want restriction and can't be enforced Ryan Michaels opposed SF has owner occupied restriction for number of days Marcie Beckett opposed doesn't stop proliferation and damage to community Joe Wilding opposed

### Chris Olsen opposed

Some discussion about proposed restriction limiting VR to owner occupied Owner occupied then 30 days per year maximum. Limited to 60 days per year maximum. This restriction may be discussed at next meeting.

At the next meeting on January 31 we will discuss: 1. Owner occupied restrictions again to see if there is any number people will agree too: 2. Not allowing additional commercial enterprise in RS zones: 3. Total restriction of vacation rentals of 30 days or less in single family zone and: 4. What to do with existing vacation rentals in RS single family zones if a restriction is approved.

A presentation of our recommendation to the full PBPG is tentatively being scheduled in February at a separate vacation rental meeting.



Pacific Beach Planning Group

Minutes – Dec 2, 2014 (DRAFT)

**1. 6:32pm meeting called to order,** quorum established. Attendees: Brian Curry, Curtis Patterson, Eve Anderson, Michael Beltran, Kathy Combs, Deborah Conca, Patricia Dobson, Larry Emlaw, Don Gross, James Krokee, Imelda McClendon, Henish Pulickal, William Ramirez, Karen Sumek, Baylor Triplett and Joe Wilding **Members not present:** Hilary Lowe, Scott Chipman, Paul Falcone, Chris Olson

### 2. Current Agenda – Modification & Approval:

Modifications:

-Wrong address for #4 on development subcommittee: 1367-69 Felspar. -Subcommittee not going to approve cell phone towers and related items in the future. -Adding Congregational church T-Mobile cell phone tower extension to development subcommittee action items. Needs a vote to add to agenda. 11-0

Eve made a motion to approve the agenda, Curtis seconded, **Motion Passed 11-0-0.** 

### 3. October 22, 2014 Minutes - Modifications and Approval:

Modifications:

- Chris Olson on PB pathways under item 9. A brief history of Pacific Beach EcoDistrict was given and a presentation of the proposed PBPG specific list of action items. Re: Phase 1, signage, markers – approved. Motion: Chris Olson. Second: Curtis. Passed 16-1-0. Don Gross against.
- 2. PB Pathways (Phase 1 routes, sharrows, markers and signage). Committee recommends motion to approve. Chris Olson made a motion to approve the Phase One routes for implementation of the following PB Pathways Elements: Sharrows, Pavement Wayfinding Markers and signage using the concepts presented. The phase one routes are a) Ocean Front Walk (boardwalk) to bike path at Mike Gotch Bridge via Reed Ave, Haines Street, and PB Drive. b) Ocean Front Walk (boardwalk) to intersection of Haines and Diamond via Law Street and Haines c) Van Nuys Street to Bayside Walk (boardwalk) via Cass Street, d) Turquoise St. to Bayside walk (boardwalk) via Fanuel Street e) Cass St. to Olney Street via Diamond. Second: Eve Anderson. Passed 15-1-1. Against: Don Gross (other ways to do this). Abstain: James Krokee (too many signs).

Debra made a motion to approve October minutes as amended. Karen seconded, **Motion Passed 13-0-0.** 

### 4. Chair's Remarks

Michael McQuary board of education trustee. Contacted Brian regarding PBPG involvement, MB high school, middle school and pacific language school. Wants a representative to be a liaison from our group to his group. Karen Sumak and Pat will be representatives. Passed 13-0
Electric charging station, 8 stations on Reed. Counter proposal was 4 in library, 4 on street. Library said no to parking spots. Operator still wants to do 4 on the street. Don Gross: 3 charging stations in MB Park.

-CPC code update regarding SANDAG. Small carport ordinance. Regarding attached housing or detached units. CPC approved the ordinance.

- Drainage channel clean out was approved. No more flooding at MB high school. Focus on vegetation, trash and silt. Don will need to contact others regarding trees. Don Gross: Still "hideout" areas.

5. Non-Agenda Public Comments (Note: 2 minutes maximum per speaker)

**Don Gross:** PB lost \$1M. District 2 has \$900k. We don't have any money for neighborhood repairs. Group that has the money doesn't have an EcoDistrict.

**Sara Berns:** Holiday Events: Dec 13 all day in PB. San Diego Santa Run 5k at 10AM. PB Holiday parade at 1:00PM. Haines to Bayard. Christmas on Crystal Pier from 2-5pm with Santa Claus. \$10 for digital picture on pier. Tree lighting at 5PM.

**Eve Anderson:** 1: SANDAG turned down by courts for transportation plan. 2. Shuttle to downtown turned down by the court. Wants traffic subcommittee to address it. Wants PB to be the first to have it.

**Henish Pulickal**: PROW update. 92 total violations – 24 corrected or applied for PROW. Most of the news racks have been removed or permitted. Only 2 publishers remaining that city is trying to contact for newsracks.

**Frances Fellers**: Tarrant has been the best rep for our area. Roland Bush is also great staff. Writes great letters. Thank you to city staff.

**Joe Wilding**: 1. Mossy Toyota gave 34 trucks to lifeguards for free. 2. Went to Rosedale and on Rosedale Ave all traffic lights turn green. Lights in our city are not coordinated. Need lights to coordinate. 3. Overpopulation, change 30' height limit to 20' feet.

**Alan Harris:** Dark for December (no meeting for PBTC). Next meeting location will be Crown Point music academy at 6:30, January 22<sup>nd</sup>. Thanks to Imelda for 25 Cities presentation. Thanks to Joe W for his service. Thanks to Ed Harris and Tarrant and Chet. PROW audit. Gave certification.

### 6. Government Office Report: (Informational Item)

Presenter: Councilmember Ed Harris (Council District 2)

*Brian Curry:* Thanks for help with code compliance, EcoDistrict, PB pathways, diligence shutting down medicinal marijuana dispensaries.

Councilmember Harris. His honor serving us. Liked representing neighborhoods and taxpayers. Brought Toyota deal to city for free trucks. Never wanted to be a politician. Was on dive team and became intolerant of gov't. Money allocated based on political power and not need. Represented lifeguard since 2000. By 2009 trucks and boats undependable. Bad day for a lifequard is a tragic day for a family. Gave him a different perspective being in this office. Moving forward continue with community involvement. Only 30% voting. Calling on all groups, town councils, any civic organization. \$1.2 million spending on council member campaign, what is bought with that? General populace needs to have a voice. Some say community group isn't powerful enough. Need to bypass that. Only way to ensure our voice is by voting. Register, educate, and vote. Political strategy is to create negativity to avoid polls. Learned how to be effective. If issue is not in councilmember's budget, it's not a priority. Review community budget. Go to councilmember and tell them to put our issues on their budget. Need to get at least 4 council members to get on budget. As a group, do what lobbyists do. Why do councilmembers dictate rules of forum? Public should be able to ask any questions. Gov't works for people. Spread around some money \$60k into PB. \$30k for cross walk. Bike trails, etc. Marijuana dispensaries: shut down plenty. \$3m sitting in a fund from closed dispensaries. Use that money for police and code enforcement was his recommendation, but couldn't do that, ran out of time. Grew up in Orange County, played in fields, creeks. When he grew up everything was paved over. Then it took 2 hours to drive to beach because of traffic. Places being built without adequate parking, b/c it's close to transportation. But these residents don't use public transit. If residents take up all street parking, no room for visitors. Supports mass

transit. \$60m in budget surplus next year. Go after the money and make sure it's in the budget memo with Lori and other council members. PB deserves the money it generates from tourism. The priority budget is public info. Mayor's office puts out the budget. Independent Budget Analysis, Tarrant will forward. Gives key budget dates. Belmont Park: Things that are rushed are not disclosing something. Didn't support the deal. Did away with a key provision, requiring 2.5% spent for improvement annually. That comes to \$650k for investment back into the park per year. Over 50 years, that total is \$68m. City of San Diego would be paying for bar stools, glasses, stoves. Not a good deal. It's nuts. There's enough money in the city to be run very well. Audit ground leases and figure out where money is going. Questions:

- 1. Jim Krokee: vacation rentals: Additional staff with compliance, possibly police. Needs for monitoring and enforcing vacation rental issues.
  - a. Code compliance officer is \$100k/year. Funded for extra, but not up and running.
  - b. Belmont Park: Previous owner supports Ed Harris. Lessee is 100% responsible for the Plunge, pool and building. Effect: Company bought lease for 25% of value. Should be getting \$1.3m/year for the lease. That's way too low. Rent credits reduce profit by half. \$600-700k. Could pay for code compliance officers. Any time we don't get our city revenue, it affects our account. City has lost over \$4m in 25 years. We have to get fair market value for our assets.
- 2. Larry Emlaw: condo conversion issue. Density is becoming a real problem. SFR turning into 2-4 homes. Garage conversions.
  - a. Need to change community plan. Lori is on land use committee. Needs to go through that committee. Have to get town council and community on board. Not opposed to density, but doesn't believe it should be right here (PB). Should be along transit lines. There's so much money to be made that developers are tweaking how they can make money. Don't have infrastructure to support increased density. Let's get trolley line down Grand ave. Infrastructure first, development 2<sup>nd</sup>. Didn't see that happen in Mission Valley.
- 3. Don Gross: No one says anything bad about Ed Harris. Presenting a news clipping regarding getting \$1m.

Tarrant: Few projects: 1. Tree removed from S. Graham.

- 2. Working on sidewalk at Tourmaline and Dawes.
- 3. Crosswalks, Ingraham and La Playa and Fortuna
- 4. Newspaper racks, 2 vendors left. Everyone else cleaned up.

5. Introduce Liselle, works for Lori Zapf.

Liselle: Worked for 2 councilmembers. For 8 years total. Policy work and PB is her only community. Invitation to inauguration at next Wednesday 10AM. Golden Hall. Eve invited her to PB events, parade and PB town council.

### 7. Election Subcommittee Update (Informational Item)

Presenter: Imelda McClendon

- Reviewed bylaws and handbook. Elections in March. Eligibility, live in census tract or business owner. Need photo id and/or utility bill. Commercial rep: owner, or letter from owner designating employee. Packet has application, 25 signature petition. Turn in packets by March 11, 5pm. Pickup/drop-off location will be updated online.
- Election procedures: Wednesday March 25, 4:45 6:30PM. Different tables for residential/commercial. Thorough counting process. Coin toss if tie. Seated in April. Challenges need to be received within 24 hours to Imelda. Need to attend 1 meeting in past 12 months. Vacancies: 77.00, 78.00, 79.01, 79.03, 79.04, 80.01, 80.02/83.10, 3 commercial vacancies. Needs one more public member for subcommittee.

### 8. Vacation Rentals Ad Hoc Subcommittee (Informational Item)

Presenter: James Krokee

- First meeting was November. 33 attended. Half for/against. Discussed issues. Sent out minutes by email. 2 recommendations: 1. Permit at the city level/ordinance. Most other cities have permits. Most people agreed to that. Needs to have several components. 2. Restrictions on vacation rentals. Next meeting is Saturday in library at 10am. Asking for more members. Putting together statement of concern. Didn't say "28 day minimum," as printed in paper. Short term rental is less than 28 days. Will ask Lori to budget for permits, compliance and zoning issues. January 10, 11:30-1:30 is follow up meeting.
- Frances Feller: lives near crystal pier in 76 unit condo. Started as mostly owners, now lots of short term rentals.

### \*William Ramirez left

### 9. Development Subcommittee (Action Items)

Presenter: Curtis Patterson

- 1. T-Mobile project: Katelyn. Community Congressional Church. Parking lot lights that have antennae in them. Needs permit for another 10 years. Current permit about to expire.
  - a. Brian Curry: AT&T already in fake trees. No need to pass, already approved by FCC. Trees weren't maintained and they died.
    - i. Katelyn: should have been joint responsibility of church and AT&T.
  - b. Motion: Mike Beltran. Second: Deb Conca. Passed 11-1-2. Against: Patricia Dobson. Abstain: Kathy Combs and Don Gross.
- 2. 3954 Haines Street (PTS# 386464)
  - CDP to construct two new single-family residences

Subcommittee recommends motion to approve with recommendations.

- a. Curtis: Jacaranda trees. Carport letter regarding walls must be open. Parking exceeded parking requirements. 2 needed, 4 provided. Requested drought tolerant landscaping. 3 bedroom
- Scott presenting: basement parking. Upside down plan, bedrooms on main floor, living space on 2<sup>nd</sup> floor to take advantage of views to the west.
   Contemporary design, stucco and porcelain. Height, 24'7" on Haines, on alley 30'. Lot size: 2,500.
  - i. Rob (project owner): He's built 22 homes. 11 vacation homes. 11 long term, 5 families. Only one home with more than 2 drivers.
  - ii. Public: Solar? Yes.
  - iii. Don Gross: If it was a lot split, should be 3,000. Using grandfathered lots is not allowed.
  - iv. Curtis: two existing legal lots.
  - v. Motion: Mike Beltran. Second: Curtis. Passed 12-2. Against: Larry Emlaw (typical development), Don Gross (not on 3,000 sq ft. lot).
- 3. 945 Law Street (PTS# 386474)

CDP to construct two new single-family residences.

Subcommittee recommends motion to approve with recommendations.

- a. Curtis: photovoltaic, jacaranda street trees, carport letter, self-assessment rubric completed. Buyers wanted front yard instead of back yard. Preferred front yard fence. Drought tolerant landscaping
- b. Scott: 3,100sf lot, 2,300sf house. 2 car open garage, 4 bed/3bath. Set back 30'.

- c. Motion: Curtis. Second: Michael Beltran. Passed 9-5. Against: Eve Anderson (parking), Larry Emlaw ("Beach disease"), Don Gross, Baylor Triplett, Joe Wilding (Density).
- 4. 871 Agate Street

Two-unit condominium conversion.

Subcommittee recommends motion to approve with recommendations.

- a. Drought tolerant plants. Passed subcommittee 4-1.
- b. Don: 2 lots merged into one lot. Two 3 bed condos. 4 parking spots.
- c. Building under density. Easement is main reason. Just changing legal title. Currently apartments, changing to condo.
- d. Motion: Curtis. Second: Pat Dobson. Passed 11-2-1: Against: Larry Emlaw (Parking), Don Gross ("Hustle committee"), Abstain: Baylor Triplett (parking)
- 5. 1367-69 Felspar (PTS# 381122)
  - CDP to construct four new condominiums.

Subcommittee recommends motion to approve with recommendations.

- a. Curtis: loft not to be used as bedroom. Fence project due to proximity to school.
- b. 2 car garage for each unit. 3 story building. All to code. Under FAR. Walls between units have sound insulation. Double stud walls.
- c. Don Gross: How many adults live in these units?i. 8 adults.
- d. Jim Krokee: Mini dorm concern.
  - i. Curtis: It's on title that they are 2 bedroom units. Loft can't count as bedroom. Loft is 7x10. Too small for a bedroom.
- e. Lot size 6200 sf, 50x125 RM 2-5.
- f. Motion: Curtis. Second: Deb Conca. Passed 12-3: Against, Karen Sumek (didn't change landscaping), Joe Wilding ("which jelly donut made me fat?," doesn't like 30 foot development), Don Gross.

**\*MOTION** to extend until 8:40. Mike 1<sup>st</sup>, Joe 2<sup>nd</sup>. 16-0 approved.

### 10. Traffic & Parking Subcommittees (Action & Information Items)

Presenter: Michael Beltran

1. Foothill Boulevard (Action Item)

Committee recommends motion to "Lower the speed limit to 25 mph on Foothill Blvd and implement the traffic circles and other "complete street" elements for bicycle, pedestrian and vehicular safety on Foothill Blvd. between Fanuel and Beryl."

- a. 25mph due to speed trap laws. Average speed was 33.4. So city raised speed to 30mph so it's radar enforceable. Residents don't like it, want 25 mph. Lots of crashes, residents are posting signs. Subcommittee voted to reduce speed to 25mph 5-0-0.
- b. Jeff Rosen: cars are going faster. 59 residents on foothill, most signed petition. Only people that didn't sign weren't home.
- c. Went up to 30mph in September, we found out after the fact.
- d. Baylor: can we do speed dips?
  - i. Brian Curry: not sure if it's part of "complete streets."
- e. Joe Wilding: lots of areas need to have lower speeds, especially near schools.
- f. Allan: installing 2 solar speed signs.

g. Motion: Imelda. Second: Mike Beltran. Approved 14-0

### 11. Other Subcommittees (Action & Information Items)

Code Enforcement: Henish Pulickal - nothing

Communications Subcommittee: Baylor Triplett - creating a vacation rental section on website. Special Events: Eve Anderson - A new At-Large member was elected by the board: Norm Kleyh, who is a property manager in PB. The committee will elect officers in January.

### 12. Meeting Adjourned at 8:41pm.

(Next Meeting: Wednesday, January 28, 2014)



January 28, 2015

Mayor Kevin Faulconer Councilmember Lorie Zapf Ms. Lesley Henegar, Senior Planner City of San Diego

### VIA ELECTRONIC CORRESPODENCE

Re: Pacific Beach Planning Group Year-End 2014 Report

Mayor Faulconer, Councilmember Zapf, and Ms. Henegar:

We are pleased to submit a list of key accomplishments by the Pacific Beach Planning Group (PBPG) in 2014:

1. Pacific Beach EcoDistrist. The PBPG joined with other community partners approving the Pacific Beach EcoDistrict Framework and Declaration of Cooperation. The PBPG has committed to a community plan update and development review with EcoDistrict principles, changes to the City development and approval process to promote the EcoDistrict, providing a public forum for public input on EcoDistrict projects and a conduit for approval, and collaboration with Pacific Beach EcoDistrict Partners.

2. The Development & Mixed-Use subcommittee reviewed twenty-nine projects. The subcommittee requires applicants complete a checklist addressing EcoDistrict criteria with emphasis on sustainability.

3. Pacific Beach Parks. The PBPG partnered with Beautiful PB and the City to submit a CalTrans grant proposal "The Pacific Beach Mobility Study" which includes the PB Parks project.

4. Beautiful PB / Community Collaborators. The PBPG continues to work with Beautiful PB and Community Collaborators to inform the public, promote community involvement, and advance community-sponsored initiatives and projects.

5. The PBPG Traffic & Parking subcommittee was very active and instrumental in accomplishing several critical projects in Pacific Beach including but not limited to street improvements, traffic calming, installation of stop signs, and pedestrian crosswalks. The subcommittee reviewed and approved Phase 1 of the new PB Pathways bicycle-pedestrian plan.

6. An ad-hoc committee was formed to address the public's desire to address vacation rentals, primarily in single family neighborhoods. The committee intends to bring recommendations to the PBPG in early 2015.

7. An ad-hoc committee was formed to gather public input on Capital Improvement Projects (CIP) in Pacific Beach and a list of recommendations was approved and submitted to the City via the Community Planners' Committee (CPC).

8. The PBPG Code Compliance subcommittee was very active with prioritization of violations and protocol on City review and enforcement. Particular emphasis was placed on storefront medical



marijuana dispensaries, the PROW (public right-of-way) program, news racks, parking, encroachments, and illegal conversions.

9. Mission Bay Gateway. The PBPG continues to support the forward planning for the Mission Bay Gateway project which encompasses key community amenities including De Anza Cove, Mission Bay Golf Course, CampLand, recreational facilities, open space, wetlands, and Mission Bay High School. The recent settlement agreement with De Anza Cove residents now provides the opportunity to engage the public and move forward with planning on this extraordinary publicly-owned asset.

10. Balboa Station Transit Oriented District. The PBPG has been communicating with SANDAG and City Planning with regard to the new Transit Oriented District (TOD) at Balboa and Interstate 5. The Planning Group will be working with City Planning and the public in planning for the TOD via a Specific Plan (SP) which extends from Interstate 5, west to Rose Creek, and the length of Mission Bay Drive between the north- and south-bound I-5 on- and off-ramps.

11. Comprehensive Parking Plan. Public meetings were held to begin the process of developing a comprehensive parking plan for Pacific Beach. A request was made to City Planning to initiate a formal traffic and parking study to be used as a guiding document in determining a solution to ongoing traffic and parking challenges in the community.

12. San Diego Unified School District. An ad-hoc committee was formed to engage with the school district on several community projects, including the proposed YMCA at the PB Middle School, new development at Barnard Asian Pacific Language Academy, and recreational elements at Mission Bay High School.

13. DecoBikes. The traffic and parking subcommittee, along with Discover PB and the PB Town Council, held several open public meetings with DecoBikes and the City with regard to the proposed DecoBike share locations.

14. PB Middle School. The PBPG approved new stop signs at critical intersections north and south of PB Middle School to enhance safety for students and accommodate the Beautiful PB (EcoDistrict) student-designed street murals. The two murals were the first of several planned for PB and initiated the PB Pathways project which emphasizes non-motorized connectivity throughout the community.

15. North PB Lifeguard Station. The PBPG recommended one of two locations for the proposed North PB Lifeguard Station and will be interacting with the City on station design.

In addition to the projects outlined above, we continue to fully engage on comprehensive planning visions for our community emphasizing quality of life and the Pacific Beach culture. We remain dedicated to forward planning and implementation of these and other projects and are working diligently to promote the vision of the Pacific Beach Community Plan.

Respectfully,

Min

Brian J. Curry, Chair Pacific Beach Planning Group

cc: Liezl Mangonon, Council Representative, City of San Diego Tom Tomlinson, Interim Planning Director, City of San Diego Nancy Bragado, Deputy Planning Director, City of San Diego Dr. Michael McQuary, Board Member, San Diego School District Cathie Jolley, President, PB Town Council