TRANSPORT DEMAND FORECAST
& DEVELOPMENT
OF AN INTEGRATED
MULTI-MODAL PUBLIC TRANSPORT
NETWORK FOR NCT of DELHI

PROPOSED BRT SYSTEM NETWORK

presentation by

RITES Ltd

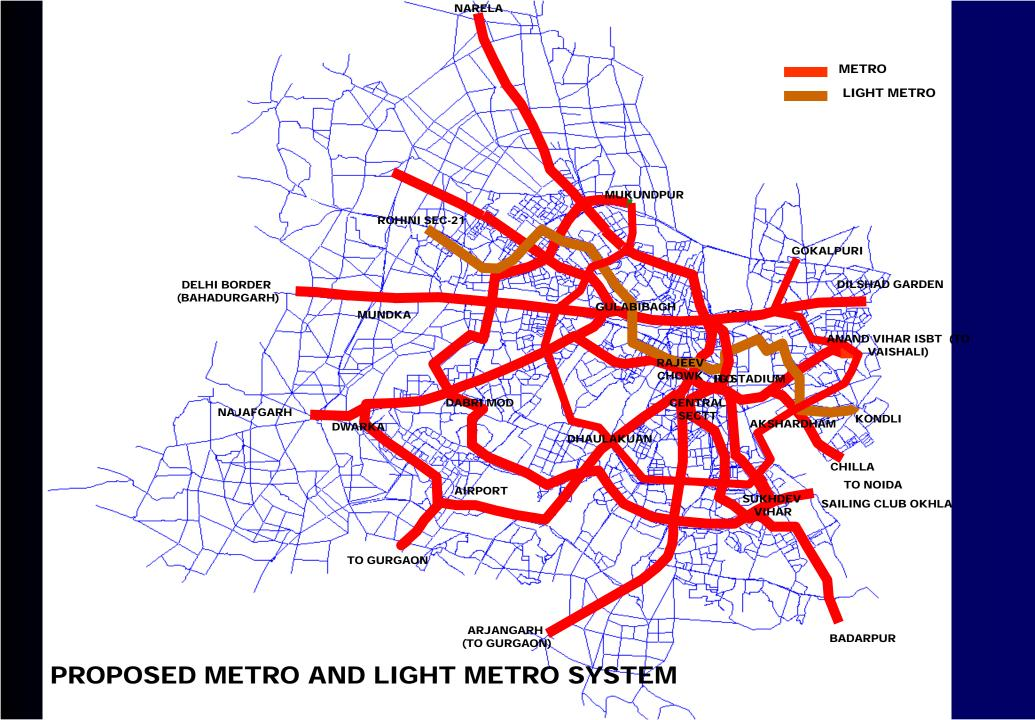
March 04, 2011

DELHI METRO AND BRT CORRIDORS IN PHASE I AND II (BUSINESS AS USUAL SCENARIO)

S.No	Corridor	Length in Phase I and II (km)
Metro		
1	Dilshad Garden to Rithala	25.1
2	Jehangirpuri to Arjangarh (to Gurgaon)	37.3
3	Anand Vihar ISBT(to Vaishali)/New Ashok Nagar (to NOIDA) to Dwarka Sector -21	48.8
4	Central Sectt to Badarpur	20.0
5	Kirti Nagar/Inderlok to Mundka	19.3
6	New Delhi RS to IGI Airport - Dwarka Sector 21	22.7
	Total	173.2
BRT		
	Delhi Gate to Ambedkar Nagar	14.5
	Grand Total	187.7

PROPOSED INTEGRATED PUBLIC TRANSPORT NETWORK- METRO/LIGHT METRO SYSTEM

S.No	System Type	Corridor	Max PHPDT (2021)	Length (Km)
	Metro			8 \
\overline{a}	Extension of Metro Co	orridors		
		Rithala to Barwala	5990	6.4
	I.			
	II.	Jhangirpuri to Narela	28447	15.3
	III.	Dwarka Mor to Najafgarh	5780	2.7
	IV.	Dwarka Sector 21 to Delhi Border (to be extended	9574	3.8
		to Gurgaon)	11000	
	V.	Central Secretariat to ISBT Kashmere Gate	11988	7.5
	VI.	Mundka to Delhi Border (to be extended to	13066	6.3
		Bahadurgarh)		
			Total (a)	42
b	New Metro Corridors			
	I.	Mukundpur to Gokalpuri (via Ring Road, NH24	21055	54.24
		byepass, Swami Dayanand Marg,)		
	II.	Sailing Club Okhla to Mukundpur (along Outer	17771	52.1
		Ring Road,)		
	III.	ITO to Sukhdev vihar	5541	8.6
			Total (b)	114.9
			Total Metro Length (a+b)	156.9
c	Light Metro			
	I.	Kondli to Delhi Gate to Rohini Sec - 21	21098	40.3
			Total	40.3
			Total (a+b+c)	197.2



ODICINALLY DOODOSED INTECDATED DURI IC

24.9

20.3

15

23.2

34.4

18.9

42.3

21.1

26.5

7.0

4.3

340.2 344.2

541.4

Total (b)

Total BRT Length (a+b)

Total Length (Km) (Metro +Light Metro + BRT)

	TRANSPORT NETWORK- BRT SYSTEM				
S.No	System Type	Corridor	Length (Km)		
1	BRT				
	a Extension of Bl	RT Corridor			
		Delhi Gate to ISBT Kashmere Gate	4.0		
		Total (a)	4.0		
	b New BRT Corrie	dors			
		Karawal Nagar to Chilla	18.8		
		Kondli to Gokalpuri to Mukandpur	25.4		
		Gulabi Bagh to Bakhtawarpur	18.8		
		ISBT Kashmere Gate to Kapeshera Border	26.8		
		Central Secretariat to Vasant Kunj	12.5		

Badarpur to Airport

Najafgarh to Narela

Mundka to Putkhurd

Khanjawala to Bawana

Rajokri to Badarpur

I.G Stadium to Mehrauli

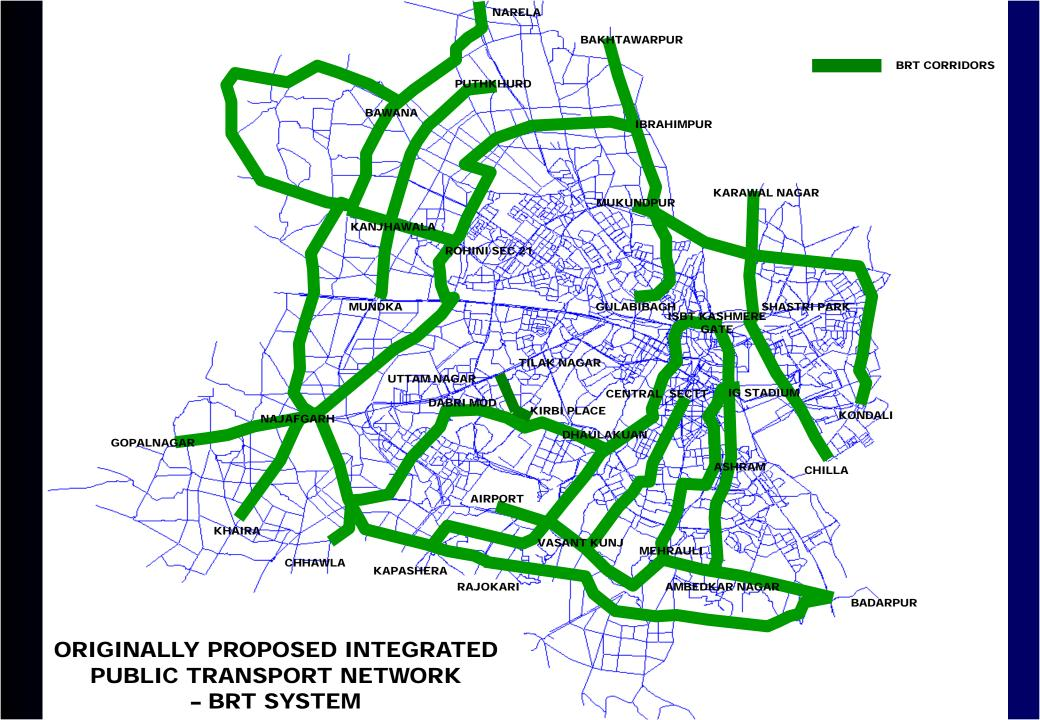
Dhaula Kuan to Dabri More to Chawala

Khaira to Najafgarh to Ibrahimpur

Rohini Sector 21 to Kanjhawala

Tilak Nagar to Kirbi Palace

Rajokri to Bijwasan to Chawala to Gopal Nagar



SCENARIO WITH HIGH PUBLIC BUS SPEED AND PARKING CHARGES

A SCENARIO WITH HIGH PARKING CHARGES AND INCREASED PUBLIC BUS SPEED AS SUGGESTED BY UTTIPEC DEVELOPED FOR THE YEAR 2021:

- PUBLIC BUS SPEED OF 25KMPH
- •HIGH to VERY HIGH PARKING CHARGES OF IN CONNAUGHT PLACE, CHANDNI CHOWK AREAS AND OTHER WORK/COMMERCIAL CENTRES

•TRANSPORT DEMAND MODEL RUN FOR THIS SCENARIO

MODAL SPLIT FOR VARIOUS SCENARIOS, 2021

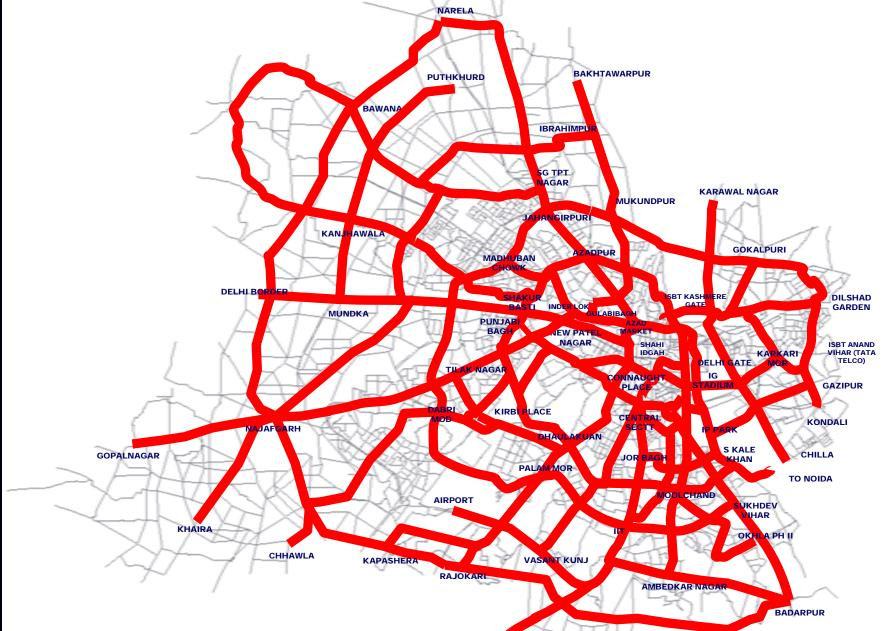
MODE	Base	2007	Origin Proposed		Originally Proposed 2021 + Bus Speed 25Kmph + Higher Parking Charges Daily Trips MS(%) (Lakh) 25.49 14.6		
	Daily Trips (Lakh)	MS (%)	Daily Trips (Lakh)	MS(%)	Trips	MS(%)	
CAR	18.06	15.5	29.83	17.1	25.49	14.6	
2W	29.76	27.1	34.90	20.0	15.09	8.7	
AUTO	5.18	4.4	5.49	3.2	7.19	4.1	
Public Transport	63.69	53.0	104.09	59.7	126.55	72.6	
TOTAL TRIPS	116.71	100.0	174.32	100.0	174.32	100.0	

TRAFFIC ON VARIOUS CORRIDORS - RRT SVETEM 2021

TRAFFIC ON VARIOUS CORRIDORS - BRT SYSTEM, 2021				
		MAX. PHPDT 2021		
S no.	Corridor	ORIGINALLY PROPOSED	With Higher Bus SPEED +PARKING CHARGES	
1	ISBT Kashmere Gate to Delhi Gate			
	(Delhi Gate to Ambedkar Nagar in Phase II)	10168	13683	
2	Karawal Nagar to Chilla	8942	9107	
3	Dilshad Garden to ISBT Kashmere Gate	6619	13636	
4	Narela to Azadpur	6684	12758	
5	ISBT Anand Vihar (Tata Telco) to Connaught Place	5268	14918	
6	ISBT Kasmere Gate to Shahi Idgah to Mundka to Delhi Border	9819	15239	
7	Karkari Mor to Gokalpuri	9149	14412	
8	Mukundpur to Palam Mor	6413	14153	
9	Sarai Kale Khan to Jor Bagh	4423	10254	
10	Badarpur to IGI Airport	10205	10543	
11	Mundka to Puthkhurd	6820	8608	
12	Dhaula Kuan to Chhawala	6149	10942	
13	Mukandpur to Kondli	14842	15408	
14	Kirbi Place to Tilak Nagar	2708	3637	
15	National Stadium to Gazipur	1620	6086	
16	Azad Market to Madhuban Chowk	8333	14977	
17	Delhi Gate to Central Secretariat	11271	15179	
18	Central Secretariat to IIT Gate	4046	9970	
19	Inderlok to Najafgarh	9451	14153	
20	Central Secretariat to Badarpur	6971	12953	

TRAFFIC ON VARIOUS CORRIDORS - BRT SYSTEM, 2021

		MAX. PHPDT 2021	
S no.	Corridor	ORIGINALLY PRPOSED	With Higher Bus SPEED +PARKING CHARGES
21	Moolchand to Nehru Place to Okhla IA Ph II	6981	10122
22	Azadur to Moolchand (West Ring Road)	8448	13563
23	Moolchand to Azadpur (East Ring Road)	10121	14112
24	Palam Mor to Sukhdev Vihar/Noida	3570	7556
25	SG Transport Nagar to Bawana	6158	7001
26	New Patel Nagar to Sagarpur	5549	8902
27	Punjabi Bagh to Central Secretariat/ Connaught Place	6682	14153
28	Azad Market to Azadpur	6066	9567
29	Shakur Basti to Khanjawala	9820	13563
30	IG Stadium to Arjangarh	5269	10470
31	Central Secretariat To Vasant Kunj	4046	8256
32	Shahi Idgah to Kapashera Border/ Rajokri Border	7358	15612
33	Rajokri to Gopal Nagar	9336	13719
34	Khaira to Ibrahimpur	10076	13805
35	Khanjawala to Bawana	6820	8608
36	Bakhtawarpur to Gulabi Bagh	7513	8158
37	Najafgarh to Narela	9336	13719
38	Rajokri to Badarpur	6971	8864



PROPOSED BRT CORRIDORS (WITH SCENARIO OF HIGH BUS SPEED AND PARKING CHARGES)

PROPOSED BRT CORRIDORS AND THEIR PHASING

			Ph III	Ph IV
			Length	Length
S no.	Corridor	Consider Description	(km)	(km)
2 110.	Corridor	Corridor Description	(KIII)	(KIII)
		ISBT Kashmere Gate - Netaji Subash Marg - Delhi Gate - Bhadurshah Jafar Marg - Mathura		
		Road - Lala Lajpat Rai Marg - Josip Broz Tito	4.0	
1	ISBT Kashmere Gate to Delhi Gate	Marg - Lal Bahadur Shastri Marg - Dr B.R		
	(14.5 km - Delhi Gate to Ambedkar Nagar in Phase II)	Ambedkar Marg - Ambedkar Nagar		
		Karawal Nagar - Pushta Rd - Yamuna Marginal		
		Bund - Geeta Colony Rd - Noida Link Rd -	18.8	
2	Karawal Nagar to Chilla	Chilla		
2	Dilahad Candan A. ISDT IZadan Cata	Along NH 24 (GT Road), then takes Lala	8	
3	Dilshad Garden to ISBT Kashmere Gate	Hardev Sahai road and ends at Kashmere Gate.		
4	Narela to Azadpur	Narela – NH 1 – Sanjay Gandhi Transport	15	
7	Natela to Azauput	Nagar- Azadpur		
		Tata Telco crossing along karkari Mor Road via Vikas Marg, Indraprastha Marg, DDU Marg,		
		Vivekanand Marg below the Minto Bridge and	11	
5	ISBT Anand Vihar (Tata Telco) to Connaught Place	ends at Connaught Place.		
		ISBT Kashmere Gate to Pulbangash along Lala		
		Hardev Sahai Road - Rani Jhansi Road upto		
	ISBT Kashmere Gate to Shahi Idgah to Mundka to	Shahi Idgah. From Shahi Idgah it follows New	26.5	
		Rohtak Road, Guru Gobind Singh Marg and ends		
6	Delhi Border	at Delhi Border near Mundka.		
		Karkari Mor crossing - Swami Dayanand Marg		
		(Road no. 57), then it takes left at GT Road NH	0	
		24. From GT road NH24, it takes right to Main	8	
7	Karkari Mor to Gokalpuri	road Jaffrabad from Seelampur Metro Station and		
		goes upto Gokalpuri. Mukundpur – Outer Ring Road – Janakpuri		
		District Center Road – Shaheed Balwant Singh	29	
8	Mukundpur to Palam Mor	Solanki Marg – Palam Road – Palam Mor		
		Elevated road on Barapulla Nalah, Jawahar Lal		
		Nehru Stadium, Fourth Avenue Road, Jor Bagh	6	
9	Sarai Kale Khan to Jor Bagh	Road and ends at Jor Bagh.		

PROPOSED BRT CORRIDORS AND THEIR PHASING

S no. Corridor Badarpur - Mehrauli Badarpur Rd - Anuvarat Marg - M.G Rd - Vasant Ku Abdul Gafar Khan Marg - Mahipalpu	Meharuli - lunj Marg - ır Mehrauli 24.9	Length (km)
Badarpur - Mehrauli Badarpur Rd - Anuvarat Marg - M.G Rd - Vasant Ku Abdul Gafar Khan Marg - Mahipalpu	Meharuli - unj Marg - ur Mehrauli 24.9	(KIII)
Anuvarat Marg - M.G Rd - Vasant Kı Abdul Gafar Khan Marg - Mahipalpu	unj Marg - r Mehrauli 24.9	
Abdul Gafar Khan Marg - Mahipalpu	ır Mehrauli 24.9	
	Modonnye	
10 Badarpur to IGI Airport Road - Crossing NH - 8 - IGI Airport	- Madanpur 100	
Mundaka - Rani Khera Kalan Marg -		
11 Mundka to Puthkhurd Dabas Karala Marg - Putkhurd		
Dhaula Kuan - Cariappa Marg - Par Bhagwan Mahavir Marg -Dabri More - A		
Dhaula Kuan to Chhawala Drain - Road no. 224 - Chawala	Along Palam 20.3	
Kondli - Gazipur Rd along Gazipur Dra	ain - Rd no.	
56 - Aradhak Marg - Seema Puri Rd - Rd		
no. 69 - Mangal Pandey Marg - Rd		
Wazirabad Rd - Waziarabad Barrage	- 1111 - 1	
13 Mukandpur to Kondli Bypass (Outer Ring Rd) - Dr K.B Hedeg Mukundpur	gwar Marg -	
Tilak Nagar along Jail Road via Hari Na	agar _ Tihar	
Iail – Laiwanti Garden – Nagal Raya -		
14 Kirbi Place to Tilak Nagar Kirbi Place	7.	
Bhairon Marg and moves on along Ring F		
15 Notional Stadium to Carinur follows Mir Bhoj Gujar samrat Marg NF		
15 National Stadium to Gazipur and ends at Gazipur chowk at Road no.56.		
Total Length (A)	233.3	
Azad Market -Kalidas Marg and Road no.		
Nagar, Shastri Nagar, and then follows		
Bairagi Marg - Maharaja Nahar Singh M		9.5
from Kanhaya Nagar, Keshav Puram, Ne Place then goes to Kohat Enclave, Pitar		
16 Azad Market to Madhuban Chowk Sheed Jagat Narayan upto Madhuban Chow		
Delhi Gate takes Jawaharlal Nehru Mar		
road, and then it takes to to. Sansad Mai		6
17 Delhi Gate to Central Secretariat at Central Secretariat.		
Central Secretariat then moves along Kris		
18 Central Secretariat to IIT Gate Marg, , Aurbindo Marg via AIIMS and on Outer Ring Road.	ends at III	8
Starts at Inderlok moves along Road no	40 Shiyaji	10
19 Inderlok to Najafgarh Marg, and ends at Najafgarh.	. 10, Shiraji	18.5

PROPOSED BRT CORRIDORS AND THEIR PHASING				
S no.	Corridor	Corridor Description	Ph III Length (km)	Ph IV Length (km)
20	Central Secretariat to Badarpur	Starts from Central Secretariat and follows Rafi Marg, Dr Rajender Prasad Marg, India Gate, Dr Zakhir Hussain Marg, and and ends at Badarpur.		18
21	Moolchand to Nehru Place to Okhla IA Ph II	Starts from Moolchand follows Josip Broz Tito Marg, Lala Lajpat Rai Path, , Guru Ravi Das Marg, Okhla Estate Marg and ends at Okhla Industrial Area Phase II.		9
22	Azadur to Moolchand (West Ring Road)	Starts at Azadpur follows Western Ring Road and ends at Moolchand.		25
23	Moolchand to Azadpur (East Ring Road)	Starts at Moolchand follows Eastern Ring Road (Mahatma Gandhi Marg) and ends at Azadpur.		22
24	Palam Mor to Sukhdev Vihar/Noida	Starts from Palam Mor at NH8 follows Rao Tula Ram Marg, Olof Palme Marg, Gamal Abdel Naseer Marg, Outer Ring Road, Ho Chi Minh Marg, Bhakti Vedanta Marg and ends at Sukhdev Vihar on Mathura Road.		16
25	SG Transport Nagar to Bawana	Starts from Sanjay Gandhi Transport Nagar from NH1 follows Auchandi-Bawana Road upto Bawana.		13
26	New Patel Nagar to Sagarpur	Starts from New Patel Nagar and follows Ch. Girdhari Lal Marg, Ring Road at Naraina, Satguru Ram Singh Marg and ends at Sagarpur on Pankha Road.		8
27	Punjabi Bagh to Central Secretariat/ Connaught Place	Starts from Punjabi Bagh moves along Patel Road and then follows Shankar Road, Park Street and Talkatora Road and Red Cross Road upto Central Secretariat and Sadhu Vasvani Marg, Link Road and Panchkunia Road upto Connaught Place		15
28	Azad Market to Azadpur	Starts from Azad Market and follows GT Road NH 1 upto Azadpur.		6
20	Chalmy Dagti to Whan invale	moves along Guru Harikishan Marg, Captain Satish Marg, crosses Outer Ring Road near Jaipur Golden Hospital, and follows Budh Vihar Road, Qutabgarh Road, Khanjawala		16

Road and ends at Khanjawala.

Gurgaon Road

I.G Stadium - Indraprastha Marg - Bhadurshah Zafar Marg -Tilak Marg - India Gate - Dr Zakhir Husain Marg -Subramaniam Bharti Marg - Maharishi Raman Marg -

Bhisham Pitahma Marg - Khel Gaon Marg - August Kranti Marg - Ch Dilip Singh Marg - Aurbindo Marg - Mehrauli 25.5

Shakur Basti to Khanjawala

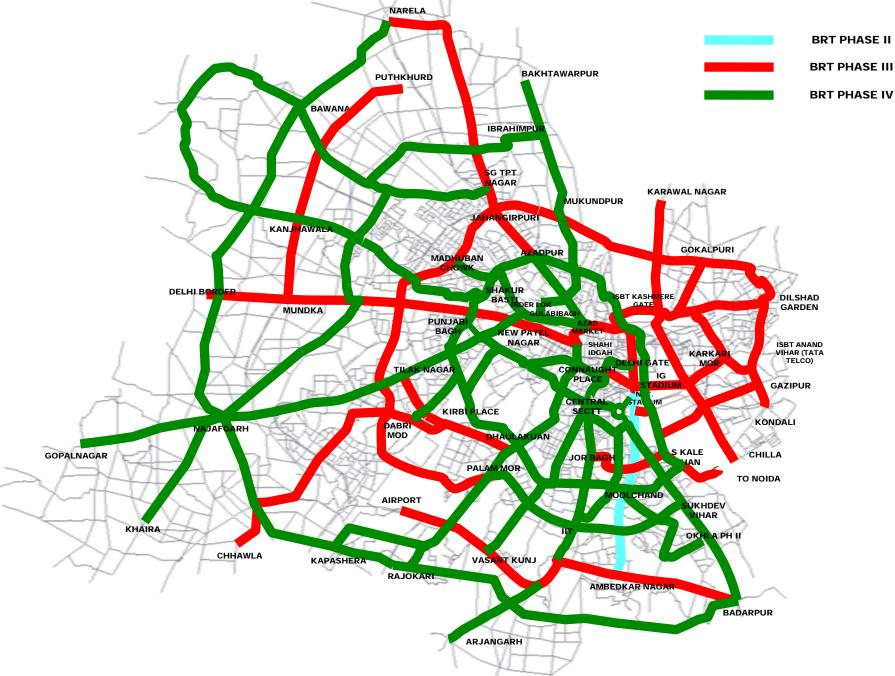
IG Stadium to Arjangarh

29

30

PROPOSED BRT CORRIDORS AND THEIR PHASING

			Ph III	Ph IV
			Length	Length
S no.	Corridor	Corridor Description	(km)	(km)
31	Central Secretariat To Vasant Kunj	Rafi Ahmed Kidwai Marg - Kamraj Marg - Duplex Rd - Rajaji Marg - Race Course Rd - Pancheel Marg - Vinay Marg - Africa Avenue - Ring Road - Vivekanand Marg - Nelson Mandela Marg - Vasant Kunj		12.5
	Shahi Idgah to Kapashera Border/ Rajokari Border	The corridor starts from Rani Jhansi Road it follows Panchkunia Road - Mandir Marg - Park Street - Talkatora Stadium along Willingdon Crecent - Sardar Patel Marg - Dhaula Kuan - NH - 8 upto Shiv Murti - Uppal Orchid - Samalkha Road and ends at Kapeshera Border.		26
33	Rajokari to Gopal Nagar	Along Mehrauli Nazafgarh Road		23.2
	Khaira to Ibrahimpur	Nazafgarh Road - Kirari Road - Gali no. 4 - Mangal Bazar Road - Sukh Bazar Road - Begampur Main Road - Begampur Barwala Road - Bawana Auchindi Road - Railway Road - Ibrahimpur		42.3
35	Kanjhawala to Bawana	Kanjhawala - Jonti - Punjab Khor - Qutab Garh - Mungesh Pur Village - Auchandi - Daryapur - Bawana		21.1
36	Bakhtawarpur to Gulabi Bagh	Gulabi Bagh - Nagia Park -Inderchandra Shastri Marg - Stayawati Marg - Guru Teg Bahadur Rd - Vijay Nagar Rd - Kingsway Camp Rd - Lok Marg - Bhai Parmanad Marg - Shanti Swaroop Tyagi Marg - Sant Nagar Marg - Bakhtawarpur		18.8
	Najafgarh to Narela	Najafgarh - Proposed Master Plan Rd 2021 to NH 10 (Gherva Village) - MDR 138 - Kanjhawala - MDR 138 - Bawana Road - Narela		34.7
38	Rajokari to Badarpur	Rajokri - New Master Road - 2021 - Kant Enclave - Badarpur		26.5
	Total Length (B)			420.6
	Grand Total (A+B)		65	3.9
	Total BRT Network in all Phases		66	8.4



PHASING OF BRT CORRIDORS IN DELHI

- Equity- Buses to carry about 50% of total motorised transport demand, while cars about 15%.
- 'YOU ARE NOT IN TRAFFIC JAM, YOU ARE THE TRAFFIC JAM'
- So priority for buses desirable.
- Many measures needs to be adopted to boost modal split in favour of PT- supply, demand management and quality measures

- The proposed BRT system is not merely bus system but also includes segregated facilities for pedestrians, NMT and other motor vehicles. The proposed corridors may be known as INTEGRATED TRANSPORT CORRIDORS.
- Many variants of BRT to be adopted
 - -1 Lane for BRT for each side
 - -2 Lanes for BRT each side
 - -BRT Lanes on one side of road only
 - -Elevated BRT along roads having limited ROW
 - -Close-cum-open BRT systems

- Special treatment at junctions to achieve BRT speed of 25 kmph
 - bus priority at minor junctions
 - grade separation at major junctions (with higher gradients)
- Traffic management plan for the influence area of the BRT corridors to be prepared
 - -Closing of junctions
 - -Ban on turning movements
 - -Junction improvements

- Higher parking charges in Delhi, city wide parking plan.
 Later other car restraint measures
- Supply of high quality urban buses to be increased substantially. Otherwise BRT loses its attractivity
- City-wide network can also be used for crisis management services (fire tenders, ambulances, special events etc)
- Segregated lanes for different vehicles & pedestrians to inculcate better traffic discipline in road users
- The proposed corridors to provide city wide high quality road network

THANKS