Raze Applications Applied for March 21, 2016 through April 8, 2016

SSUED	ID	Address	TYPE	STATUS	DCRA	ANC Review	SSL		W	AN	Zoning	Applicant	Owner Name	Description of Work
ATE					Notice	Expiration			ar					
4/5/2016	R1600143	1114 MONROE ST NW	Raze	New Application	April 11, 2016	May 26, 2016	2839	0072	1	1A	R-4	AKINSON	OMER BUYUKBAYRAK	ONE STORY GARAGE
3/25/2016	R1600105	1403 CRITTENDEN ST NW	Raze	New Application	April 11, 2016	May 26, 2016	2706	0028	4	4C	R-4	HAROLD HOFFMAN- LOGSDON	JOSEPH E MALONEY	To Raze Garage
4/5/2016	R1600141	1344 MARYLAND AVE NE	Raze	New Application	April 11, 2016	May 26, 2016	1027	0804	6	6A	C-3-A	ASSET	CAROL MATHURA	one story brick building
3/31/2016	R1600116	1433 PENNSYLVANIA AVE SE	Raze	New Application	April 11, 2016	May 26, 2016	1065	0820	6	6B	C-2-A	JESSEE	J RIVER 1433 PENNSYLVANIA AVENUE LLC	THREE STORY BRICK MULTI FAMILY BUILDING
3/31/2016	R1600117	1401 PENNSYLVANIA AVE SE	Raze	New Application	April 11, 2016	May 26, 2016	1065	0142	6	6B	C-2-A	JESSEE	AMERICA SECURITY & TRUST	ONE STORY BRICK RETAIL BUILDING
3/25/2016	R1600114	595 3RD ST NW	Raze	New Application	April 11, 2016	May 26, 2016		0855	2	2C	c	LDS CPH LLC	ARCHBISHOP OF WASHINGTON	PARTIAL RAZE OF A TWO STORY BRIC RECTORY AND EDUCATIONAL FACILIT AT HOLY ROSARY CHURCH
· ·	R1600111	1200 SOUTH CAPITOL ST SE	Raze	New Application	April 11, 2016	May 26, 2016		0043			<u> </u>	MITCHELL	SQ700 TRUST LLC	
	R1600110	1200 SOUTH CAPITOL ST SE	Raze	New Application	April 11, 2016	May 26, 2016						MITCHELL	SQ700 TRUST LLC	RAZE A METAL BUILDING
			Raze	New Application	April 11, 2016	May 26, 2016						BARNES	JEANNE E JOHNSON	ONE STORY WOOD SINGLE FAMILY DWELLING
3/24/2016	R1600113	5212 B ST SE	Raze	New Application	April 11, 2016	May 26, 2016	5309	0802	7	7E	R-5-A	DERESSO	MENTROTONE BAPTIST CHURCH	TO RAZE A SINGLE FAMILY DWELLING
4/4/2016	R1600124	4019 SOUTH CAPITOL ST SW	Raze	New Application	April 11, 2016	May 26, 2016	6172	0807	8	8D		FOSTER	SOUTH CAPITOL CENTER LLC	SINGLE STORY MASONRY BUILDING
4/4/2016	R1600125	4021 SOUTH CAPITOL ST SW	Raze	New Application	April 11, 2016	May 26, 2016	6172	0807	8	8D		FOSTER	SOUTH CAPITOL CENTER LLC	SINGLE STORY MASONRY BUILDING
4/4/2016	R1600118	4001 SOUTH CAPITOL ST SW	Raze	New Application	April 11, 2016	May 26, 2016	6172	0807	8	8D		FOSTER	SOUTH CAPITOL CENTER LLC	single story building masonry building
4/4/2016	R1600119	4009 SOUTH CAPITOL ST SW	Raze	New Application	April 11, 2016	May 26, 2016	6172	0807	8	8D		FOSTER	SOUTH CAPITOL CENTER LLC	single story masonry building
4/4/2016	R1600120	4011 SOUTH CAPITOL ST SW	Raze	New Application	April 11, 2016	May 26, 2016	6172	0807	8	8D		FOSTER	SOUTH CAPITOL CENTER LLC	single story masonry building
4/4/2016	R1600121	4013 SOUTH CAPITOL ST SW	Raze	New Application	April 11, 2016	May 26, 2016	6172	0807	8	8D		FOSTER	SOUTH CAPITOL CENTER LLC	SINGLE STORY MASONRY BUILDING
4/4/2016	R1600122	4015 SOUTH CAPITOL ST SW	Raze	New Application	April 11, 2016	May 26, 2016	6172	0807	8	8D		FOSTER	SOUTH CAPITOL CENTER LLC	ONE STORYMASONRY BUILDING
4/4/2016	R1600123	4017 SOUTH CAPITOL ST SW	Raze	New Application	April 11, 2016	May 26, 2016	6172	0807	8	8D		FOSTER	SOUTH CAPITOL CENTER LLC	SINGLE STORY MASONRY BUILDING
4/4/2016	R1600126	4025 SOUTH CAPITOL ST SW	Raze	New Application	April 11, 2016	May 26, 2016	6172	0807	8	8D		FOSTER	SOUTH CAPITOL CENTER LLC	SINGLE STORY MANSONRY BUILDING
4/4/2016	R1600127	4031 SOUTH CAPITOL ST SW	Raze	New Application	April 11, 2016	May 26, 2016	6172	0807	8	8D		FOSTER	SOUTH CAPITOL CENTER LLC	SINGLE STORY MANSONRY BUILDING



Government of the District of Columbia

Department of Consumer and Regulatory Affairs Permit Operations Division



1100 4th Street SW

Washington DC 20024

Tel. (202) 442 - 4589 Fax (202) 442 - 4862

TO SCHEDULE INSPECTIONS PLEASE CALL (202) 442 - 9557

Date:	April 12, 2016	Cap Id:	R1600141
1100 4t	fistoric Preservation Office h Street S.W., Rm E650 egton, DC 20024		
Re: Req	uest for clearance of premises subject to razing operations		
this dat	dication to raze the structure identified below, located in the Dist e with the Permit Operations Division. Our records do not reveal property. We are hereby requesting confirmation from your office,	any kind o	f conservation holds
Address	S: MARYLAND AVE NE		
LOT: 08	304 SQUARE: 1027 TYPE:	VA	CANT: No
the clea	notify our office of the satisfactory completion of your inspection arance section below and returning this form to the D.C.R.A. Per et S.W Washington D.C. 20024.	-	
	CLEARANCE	<u></u>	
	to inform you that we researched our records concerning the structure iden objections to proceeding with the proposed razing of said structure.	tified above	and we
Date: _	Signature:		
Name o	f releasing HPO Official. (print)		····







APPLICATION FOR RAZE PERMIT

Application cambe disvolveded and is filled to exception suggested. I may allow out government under stope or particulation hunt. Nexas provide alterated anior metion. We to by Althonisp possibility in Steer. This in No. apply Emiting, "Constitution," Thomas in concretative appropriate interest information will with this importations the owner of recordings and other abalication with an engine regnature. Appliesble consideration the Courte became that Shaplemen, Chapter 4, 1964 A. 1964 A. 1964 A. 1964 A. 1964 A. 2 16 00 141 Application Date: 1. INFORMATION ON PROPERTY 1. Address of Proposed Work 2. Quad 3. Ward 4a. Square 4b. Suffix 5. Lot 804 Maryland Aux NE 1027 2. APPLICANT INFORMATION 7. Complete mailing address (include zip) 8. Phone Number(s) 9. Email 6. Property Owner 4612 Chase Ave MHHOLAHAND GMail.com 1344 Maryland Ave LLC 301-674-2160 Betherda , MD 20814 11. Complete mailing address (include zip) 10. Agent/Contractor for Owner (if applicable) 12. Phone Number(s) 13. Email 3. TYPE OF PERMIT 14. Check all that apply: Raze Permit 4. DESCRIPTION OF BUILDING 15. Description of Building to be Razed (e.g., two story brick single family dwelling) 16. Existing Number of Stories of Bldg: 1 Story Brick Building 17. Use(s) of Property (specifically indicate if any use is residential.) 18. Materials of Building (brick, wood, etc.) Brick Office 19. Bldg Length (ft) 20. Bldg Width (ft) 21. Bldg Height (ft) 22. Bldg Volume (cu ft) (L x W x H) 20 16 55 17,600 - Of HWA DEED I The state of the state of

		SECTIO	N A. RAZE PERMIT					
23. Raze Contractor's Name MH Holahan Development, a	111		Address (including zip code)	25. Contractor's Phone				
MH HOLAHAN LEVELOFFICAN 10			814 Bethsola 301-674-2160					
26. Historic District?	□Yes	☑No	33. Raze Contractor Signature	11/				
27. CFA?	Yes	□No	1/1011 1					
28. Raze Entire Building?	☑Ýes	□No	34. Property Owner Signature	+ 1///				
29. Building Condemned?	□Yes	₽Ño	/ / / N/ N	HIM				
30a. Party Wall?	□Yes	UNO	30b. If yes, adjacent prop	erty owner signature is required.				
				on for a building(s) involving party walls must be show how the party wall(s) will be profected.				
31. Building Vacant?	Yes	□No	Building must be vacant before is	Raze Permit Issuance.				
32. Public Space Vault?	□Yes	□No	10					
33. Plumber's Name		34. Plumber's Li	icense Number	35. Raze Method (ball, buildozer, by hand, etc.)				
Richard Plumly	1		699	By hand & Bulldozer				
។ ស្រាប់ក្រោម ប្រើប្រជាធិបានប្រើប្រើប្រើប្រើប្រើប្រើប្រើប្រើប្រើប្រើ		BURNING A PROPERTY OF THE PARTY						
and of the first of the second of the secon	Signal Fall (e	2.(s		urssinida (* 2012) ildza Enriesz z				
esnov Bengline de majnesija Postavajnesa desa 1700. incendi		ojii katilojoje, evo						
		ali evi o kili)	e e e e e e e e e e e e e e e e e e e					
A Service in the Helperson		(2,4)-121(Nov. In 65)	Principles all annes della section	to the design of the control of the				
The first subside California (1)	eld(Exclusive			and the term of the Art South House and the South				
36. Insurange Company	O Commenter of the Comm	1	Certificate No.	38. Expiration Date				
(Vlarke)		M	K620016	6/10/17				
39. Asbestos in Building?	☐Yes[]No		(light tise only				
If yes, indicate location:								



1027 0804 08/16/2004

13 44 Maryland Ame. NE



1065 0820 09/02/2004

1433 Pennsylvanna Are. SE



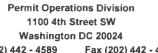
1065 0142 09/02/2004

1401 Pennsylvania Ane. SE



Government of the District of Columbia

Department of Consumer and Regulatory Affairs



Tel. (202) 442 - 4589 Fax (202) 442 - 4862
TO SCHEDULE INSPECTIONS PLEASE CALL (202) 442 - 9557

	'	O SCHEDOLE MAPLE HOP	13 FEEASE CALL (202) 442 - 5	337	
Date:	March 25, 2016			Cap Id:	R1600114
	Historic Preservation O th Street S.W. , Rm E650	ffice			
Washii	ngton, DC 20024				
Re: Req	uest for clearance of premi	ses subject to razing op	erations		
this da	plication to raze the strate with the Permit Oper property. We are hereb	ations Division. Our	records do not reveal	any kind	of conservation holds
Address	s: RD ST NW				
LOT: 08	855 SQUARE: 0566	TYPE:		VA	ACANT: No
the cle	notify our office of the arance section below are section below as	nd returning this for	*		
		CLE	ARANCE		
	to inform you that we rese		_	tified above	e and we
Date: _		Signature:			
Name o	of releasing HPO Official.	(print)			






APPLICATION FOR RAZE PERMIT


Application can be downloaded and is fillable except for signature area. If not filling out on computer, please type or print legibly in ink. Please provide **detailed information**. Write N/A (non-applicable) for items that do not apply. Erasing, crossing out, whiting out, or otherwise altering any entered information will void this application. The owner of record must sign the application with an original signature.


Applicable code sections are in the 2008 DC Building Code Supplement Chapter I § 105.1.7, 105.1.7.1, 105.1.7.1.1, 105.1.7.1.2, 105.1.7.2, and Section 155A.

105.1.7.2, and Section 155A.							
			Ap	oplication Date:			
	1. INFORMATIO	N ON PR					
1. Address of Proposed Work			3. Ward		4	4b. Suffix	5. Lot
595 3rd Street NW		NW	One	566			0858
	2. APPLICANT	INFORM	ATION				
6. Property Owner	(include z	p) 8. l	Phone Number(s)		9. Email		
LDS CPH LLC	1101 New York Ave NW	WDC 200	05 20	2-470-4900		bcarter@pg	p.us.com
10. Agent/Contractor for Owner (if applicable)	11. Complete mailing address	(include	zip) 12.	Phone Number(s))	13. Email	
Interagency Consultants	24 1/2 Q St NW Suite 100	WDC 20	001 20	2-550-3405		ad@interag	encyconsultant
	3. TYPE 0	F PERM	IT .				
14. Check all that apply:							- different
The Court of the Court of the	4. DESCRIPTIO	N OF BL	JILDING		i deli	ACT THE	
15. Description of Building to be Razed (e.g.,	two story brick single family dwe	lling)		1	16. E	disting Number of	of Stories of Bldg:
Partial raze of two-story brick rectory a	nd educational facility at Ho	oly Rosan	y Church		2		
17. Use(s) of Property (specifically indicate if	any use is residential.)	1	8. Materia	als of Building (brid	ck, wo	ood, etc.)	
Rectory		В	rick and	Block			
19. Bidg Length (ft) 20. Bid	ig Width (ft)	21. Bldg	Height (ft)	22, Bldg Volume (cu ft) (L x W x H)		
120 60		25			18	80,000	
	OFFICIAL	USE ON	LY		-3 6		
CONDITIONS/ COMMENTS:							

三、五、五、五、五、五、五、五、五、五、五、五、五、五、五、五、五、五、五、五	- 基本	SEC	TION A. RAZE PE	RMIT 3						
23, Raze Contractor's Name		24. Contract	tor's Address (including	g zip code)	25. Contractor's	Phone				
Balfour Beatty Construction DC		222 Mass A	Ave NW WDC 20002	e NW WDC 20002 202-289-0182						
26. Historic District?	☐ Yes	× No	33. Raze Contra	33. Raze Contractor Signature						
27. CFA?		s⊠ No	Leavel -							
28. Raze Entire Building?		× No	34. Property Ow	34. Property Owner Signature						
29. Building Condemned?		⊠ No	oms	Della						
30a. Party Wall?	☐Yes	⊠No	30b. If yes, a	djacent prop	perty owner sign	ature is required.				
			30c. Any raze permit application for a building(s) involving party wall include 2 copies of a plan that show how the party wall(s) will be prote							
31. Building Vacant?	Yes	× No	Building must be	vacant before	Raze Permit issuan	ice.				
32. Public Space Vault?		× No				ly				
			Fee	By	1	Date				
33. Plumber's Name		34. Plumbe	34. Plumber's License Number			35. Raze Method (ball, bulldozer, by hand, etc.)				
Magnolia Plumbing		1000672	1000672			bulldozer				
1.You must submit a Certificate of Insur square feet or less in area and not mo 2. The Certificate should: Show the holder of the insur Include a 30-day advance in Include these amounts of insurance cov	ance as: Do otice cance surance covers "Razing	e story, wholly eputy Director llation clause. verage: Bodily Operations Ir	detached from any other, Permit Division, 1100 Injury, \$100,000; Agg the District of Columb	her building on 0 4th St SW, W regate, \$300,0 bia," if the scop	the same or adjoin Jashington, DC 2000 000; and Property D	ing premises. 24 amage, \$100,000. is for blanket coverage.				
36. Insurance Company	- 18 mil - 18 mil	37. Policy	or Certificate No.		38. Expiration					
Willis of Tennessee		GLO64766			October 1, 2016					
39. Asbestos in Building? If yes, indicate location:		No	A CONTRACTOR OF THE CONTRACTOR	0	fficial Use Only					
			Fee	Ву		Date				









Date:

March 21, 2016

Government of the District of Columbia Department of Consumer and Regulatory Affairs



1100 4th Street SW

Washington DC 20024

Tel. (202) 442 - 4589 Fax (202) 442 - 4862

TO SCHEDULE INSPECTIONS PLEASE CALL (202) 442 - 9557

Cap Id:

R1600110

Permit Operations Division

D.C. Historic Preservation Office 1100 4th Street S.W., Rm E650 Washington, DC 20024
Re: Request for clearance of premises subject to razing operations
An application to raze the structure identified below, located in the District of Columbia, was filed on this date with the Permit Operations Division. Our records do not reveal any kind of conservation holds on this property. We are hereby requesting confirmation from your office, in order to release the subject permit.
Address: 1200 SOUTH CAPITOL ST SE
LOT: 0043 SQUARE: 0700 TYPE: VACANT: Yes
Please notify our office of the satisfactory completion of your inspection of the premises, by filling out the clearance section below and returning this form to the D.C.R.A. Permit Operations Division, 1100 4th Street S.W., Washington D.C. 20024.
CLEARANCE
This is to inform you that we researched our records concerning the structure identified above and we have no objections to proceeding with the proposed razing of said structure.
Date: Signature:
Name of releasing HPO Official. (print)



AFFLICATION FOR RALE FERIVITI

Application can be downloaded and is fillable except for signature area. If not filling out on computer, please type or print legibly in ink. Please provide detailed information. Write N/A (non-applicable) for items that do not apply. Erasing, crossing out, whiting out, or otherwise altering any entered information will void this application. The owner of record must sign the application with an original signature.

Applicable code sections are in the 2008 DC Building Code Supplement Chapter I § 105.1.7, 105.1.7.1, 105.1.7.1.1, 105.1.7.1.2,

105.1.7.2, and Section 155A.								
R16 00 110					Applie	cation Date:	March 3, 2016	5
		1. INFORMATIO	N ON PE	ROPE	RTY			
Address of Proposed Work	National State of the State of		2. Quad	3. W	ard	4a. Square	4b. Suffix	5. Lot
1200 S. Capitol Street	1200 S. Capitol Street					700		48
		2. APPLICANT	INFORM	ITAN	ON			
6. Property Owner		7. Complete mailing address	(include z	ip)	8. Pho	one Number(s)	9. Email	
SQ 700 Trust LLC on behalf of AG/ MR SQ 700 Residential Own	er LLC	c/o Monument Realty LLC 1700 K Street NW, Suite 600 Washington, DC 20006			202-	777-2018	amphillips@r	nonumentrealty.com
10. Agent/Contractor for Owner (if app	olicable)	11. Complete mailing address	ss (include	zip)	12. Ph	none Number(s)	13. Email	
Kim Mitchell		CDKM Consulting, LLC 1615 New Hampshire Ave NW, 4 Washington, DC 20009	h Floor		202-7	777-0160	kim@cdk	mconsulting.com
		3. TYPE ()F PERM	IIT				
14. Check all that apply:	ze Perr	and the second of the second o	71 T ERW					
		4. DESCRIPTION	N OF B	JILD	ING			
15. Description of Building to be Raze	d (e.g., tv	vo story brick single family dw	elling)			16	6. Existing Numbe	r of Stories of Bldg:
Fence, shed and curbs from former one story str	ucture.						N/A	
17. Use(s) of Property (specifically inc	licate if an	ny use is residential.)	1	8. Ma	terials	of Building (brick	(, wood, etc.)	
Currently used for baseball parking. Lot to be r	edeveloped.			Concr	ete, meta	1.		
19. Bldg Length (ft)	20. Bldg	Width (ft)	21. Bldg	21. Bldg Height (ft)			22. Bldg Volume (cu ft) (L x W x H)	
N/A 17.5	N/A	12'	- N/A	12'			N/A 2 V	520
		OFFICIAL	USE ON	LY				
CONDITIONS/ COMMENTS:								

Kadcon		1053 31	st Street NW, WD0	20007	202-944-9	9400		
26. Historic District?	☐Yes [x No	33. Raze Contrac	tor Signature				
27. CFA?	☐Yes[× No						
28. Raze Entire Building?	☐Yes[No	34. Property Owner Signature					
29. Building Condemned?	☐Yes[x No	· ·					
30a. Party Wall?	☐Yes[x No	30b. If yes, adjacent property owner signature is required.					
			30c. Any raze permit application for a building(s) involving party walls mu include 2 copies of a plan that show how the party wall(s) will be protected					
31. Building Vacant?	☐Yes[No	Building must be	acant before	Raze Permit issu	uance.		
32. Public Space Vault?	☐Yes[JNo		(Official Use C	Only		
			Fee	Ву		Date		
TBD 1. You must submit a Certificate of Ins square feet or less in area and not received. • Show the holder of the instance	more than one so	tory, wholly uty Director	detached from any other, Permit Division, 1100	er building on	the same or adj	oining premises.		
 Include a 30-day advance Include these amounts of State that the insurance of If the insurance is for one 	insurance cover overs "Razing C	rage: Bodily Operations in	/ Injury, \$100,000; Aggrent the District of Columbi	a," if the scop	e of the insuran	y Damage, \$100,000. ce is for blanket coverage. fraze operation)		
36. Insurance Company		37. Policy	y or Certificate No.		38. Expiration			
Erie & Colony		Q47-125	50616		11/12/16			
39. Asbestos in Building? If yes, indicate location:	☐Yes 5	No		Of	ficial Use O	Official Use Only		
			Fee	Ву				





5092 0831 07/08/2004

4248 Foote ST. NE

OUSmare 202-5380025



Government of the District of Columbia **Department of Consumer and Regulatory Affairs**

Permit Operations Division



1100 4th Street SW Washington DC 20024 Tel. (202) 442 - 4589 Fax (202) 442 - 4862 TO SCHEDULE INSPECTIONS PLEASE CALL (202) 442 - 9557

Date:	March 24, 2016	Cap Id:	R1600113
1100 4t	istoric Preservation Office h Street S.W. , Rm E650 egton, DC 20024		
	uest for clearance of premises subject to razing operations		
ке. кец	uest for clearance of premises subject to razing operations		
this dat	dication to raze the structure identified below, located in the Dise with the Permit Operations Division. Our records do not reveal property. We are hereby requesting confirmation from your office	any kind o	f conservation holds
Address	S:		
5212 E	B ST SE		
LOT: 08	302 SQUARE: 5309 TYPE:	VA	CANT: Yes
the clea	notify our office of the satisfactory completion of your inspection arance section below and returning this form to the D.C.R.A. Peter S.W. Washington D.C. 20024.	-	
	CLEARANCE		
	to inform you that we researched our records concerning the structure ide objections to proceeding with the proposed razing of said structure.	ntified above	and we
Date: _	Signature:		
Name o	of releasing HPO Official. (print)		



APPLICATION FOR RAZE PERMIT

Application can be downloaded and is fillable except for signature area. If not filling out on computer, please type or print legibly in ink. Please provide **detailed information**. Write N/A (non-applicable) for items that do not apply. Erasing, crossing out, whiting out, or otherwise altering any entered information will void this application. The owner of record must sign the application with an original signature.

Applicable code sections are in the 2008 DC Building Code Supplement Chapter I § 105.1.7, 105.1.7.1, 105.1.7.1.1, 105.1.7.1.2, 105.1.7.2, and Section 155A.

R/6 00 113	Application Date: 02/15/2016							
	1. INFORMATIO	N ON PROP	ERTY					
1. Address of Proposed Work		2. Quad 3.	Ward	4a. Square		4b. Suffix	5. Lot	
5212 B Street		SE Se	ever	5309			26	
	2. APPLICANT	INFORMAT	TION			e al cos		
6. Property Owner	7. Complete mailing address	(include zip)	8. Pho	one Number(s))	9. Email		
Frehiwot Deresso	5405 Tuckerman Ln B-23	0, Rockville I	2404	231566		bdebde@yma	ail.com	
10. Agent/Contractor for Owner (if applicable)	11. Complete mailing addres	s (include zip)	12. Ph	none Number(s)	13. Email		
Olymane for	318 I ST# 22	3000g	20	2-5380	702	ousmane 392		
	3. TYPE 0	F PERMIT	erasa de					
14. Check all that apply:	mit							
	4. DESCRIPTIO	N OF BUIL	DING	per and Street was				
15. Description of Building to be Razed (e.g.,	two story brick single family dwe	elling)			16. E	xisting Number of	Stories of Bldg:	
Two story single family dwelling					2			
17. Use(s) of Property (specifically indicate if a	any use is residential.)	18. N	/laterials	of Building (br	ick, w	ood, etc.)		
vacant		woo	d					
19. Bldg Length (ft) 20. Bld	dg Width (ft)	21. Bldg Hei	ght (ft)		22. Bidg Volume (cu ft) (L x W x H)			
39 16.5		20			12,870 CF			
	OFFICIAL	USE ONLY			NAME OF	774 1-24 - 44	TP-E	
CONDITIONS/ COMMENTS:			700		Sixt?			

P (S		SECTION A. RAZE PERM	IT							
23. Raze Contractor's Name	24. Co	ntractor's Address (including zip o	code) 25. Cont	ractor's Phone						
Frehiwot Deresso	5405	ruckerman Ln-B230 Rockville	erman Ln-B230 Rockville MD, 208 2404231566							
26. Historic District?	☐Yes ☒ No	33. Raze Centractor	Signature							
27. CFA?	☐ Yes ☒ No	In	(Fig)							
28. Raze Entire Building?		34. Property Owner S	ignature							
29. Building Condemned?	☐ Yes 🗵 No	Kr)							
30a. Party Wall?	☐Yes ⋈ No	30b. If yes, adjac	ent property own	er signature is required.						
			30c. Any raze permit application for a building(s) involving party wal include 2 copies of a plan that show how the party wall(s) will be prof							
31. Building Vacant?	▼Yes No	Building must be vaca	ant before Raze Perm	nit issuance.						
32. Public Space Vault?	☐Yes ☒ No	Maria de Santa de la compansión de la comp	Official U							
		Fee	Ву	Date						
33. Plumber's Name	34. PI	lumber's License Number	35. Raze	35. Raze Method (ball, bulldozer, by hand, etc.)						
 Include a 30-day advance no Include these amounts of ins State that the insurance cover 	re than one story, vance as: Deputy Di otice cancellation of surance coverage: I ers "Razing Operat	wholly detached from any other b	uilding on the same of St SW, Washington, te, \$300,000; and Print if the scope of the install.	DC 20024 operty Damage, \$100,000.						
36. Insurance Company	37, F	Policy or Certificate No.	38. Exp	iration Date						
ACORD										
39. Asbestos in Building? If yes, indicate location:	☐ Yes ☒ No		Official Us	se Only						
		Fee	Ву	Date						







4001, 4009, 4011, 4013, 4015, 4017, 4019, 4021, 4025, 4031 South Capitol Street SW

