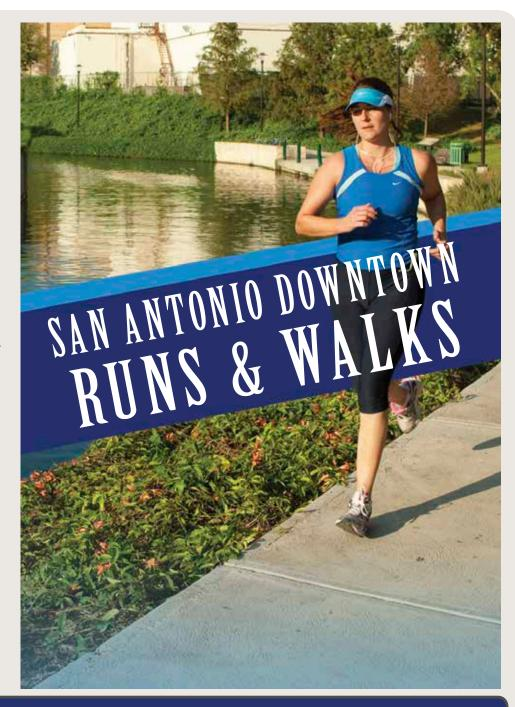
Slip on your running or walking shoes and explore San Antonio

on one of the scenic routes we've created especially for you! Along the way, you'll see some of the city's most recognizable landmarks, both historic and contemporary. We've designed short courses as well as more ambitious routes to give you several options.

Be sure to dress appropriately for the weather, use sunscreen and take a water bottle. You'll find parks with shady spots for resting and you'll encounter plenty of restaurants should you need to stop and re-fuel.

The highlights you'll pass on each route are listed below. For more information about any of the sites, including maps and brochures, please visit the San Antonio Visitor Center at 317 Alamo Plaza.



FOR ADDITIONAL INFORMATION, CONTACT THE FOLLOWING



Office of Sustainability

1400 S. Flores | San Antonio, TX 78204 210.207.6321 sanantonio.gov/sabikes gis.sanantonio.gov/oep/bike/index.html



San Antonio Convention & **Visitors Bureau**

203 S. St. Mary's St., Suite 200 San Antonio, TX 78205 210.207.6700 VsitSanAntonio.com

SAN ANTONIO Bayela



B-Cycle Customer Service

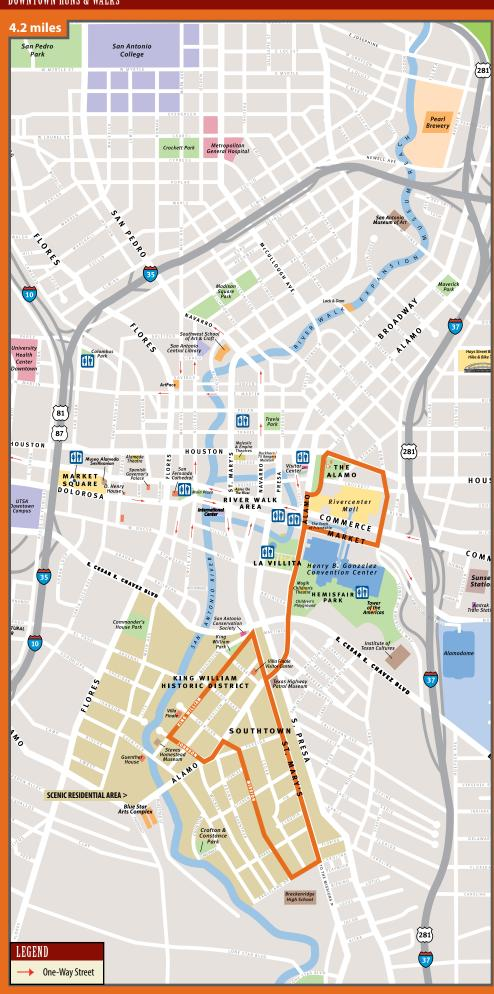
210.281.0101 sanantonio.bcycle.com



San Antonio Parks & Recreation

114 West Commerce, Suite 1006 San Antonio, TX 78205 210.207.6124 Recreation sanantonio.gov/sapar

DOWNTOWN RUNS & WALKS



Downtown/ Southtown Route

This route begins near the Henry B. Gonzalez Convention Center, winds past the Alamo, and encompasses artsy Southtown and the tree-lined King William Historic District. It offers an intriguing blend of both urban and residential areas.

- Rivercenter Mall—Opened in 1988; features stores, restaurants, IMAX theater and more
- The Alamo—Spanish mission, construction began in 1724, site of the legendary 1836 battle
- Emily Morgan Hotel—Originally the Medical Arts Building, 1924
- Historic Menger Hotel—Built in 1859 by German beer maker William Menger
- The Torch of Friendship—65 ft. tall, enameled, bright red sculpture by Sebastián, given to the city by the government of Mexico
- La Villita Historic Arts Village—San Antonio's first settlement, early 1800s, shopping opportunities
- HemisFair Park—Public park created in 1968 for World's Fair, home of the Tower of the Americas
- Blue Star Arts Complex—Historic warehouse buildings featuring galleries, a bike shop, restaurants and more
- Steves Homestead Museum—Three-story
 French Second Empire-style residence built in
 1876
- Villa Finale—The first National Trust Historic Site in Texas, construction began in 1876 (opens Fall 2010)
- King William Park
 Community park in the center of the neighborhood showcasing late 1800s mansions



Public restrooms can be found in Rivercenter Mall and La Villita Historic Arts Village.



The Downtown/Southtown Route passes by the Steves Homestead Museum, a three-story residence built in 1876.

DISCLAIMER The City of San Antonio does not guarantee the accuracy, adequacy, completeness, or usefulness of any information. Individuals assume all risk and responsibility.

DOWNTOWN RUNS & WALKS 2.66 miles Brackenridge Park Golf Course EJOSEPHINE BROADWAY Pearl Brewery Metropolitan General Hospital ockett Park NEWELL AVE MARY Madisor NAVARRO Southwest School of Art & Craft Hays Street Bridge Hike & Bike Trail LAMO HOUSTON CROCKETT Rivercenter Mall COMMERCE MARKET COMMERCE Henry B. Gonzalez Convention Center Sunset Station LEGEND One-Way Street Amtrak Train Station River Level

River Walk Museum Reach Out & Back

Make your way along the newest section of the River Walk, an urban river park beginning at the Lexington Ave. Bridge and continuing 1.3 miles to the newly renovated Pearl Brewery complex. The new Museum Reach features native landscaping and dazzling public art installations.

- Brooklyn Ave. Lock and Dam—Two independent lock chambers for river barges, each holding 40,000 gallons of water when filled
- San Antonio Museum of Art—Housed in the historic 1892 Lone Star Brewery complex; renowned for superior collection of Latin American art and Greek, Roman and Egyptian antiquities
- Pearl Brewery—Established as a brewery in 1883, the complex is now an exciting culinary, commercial and residential development



Public restrooms can be found at the Rio San Antonio Cruises Ticket Office near the Lock and Dam.

The new River Walk Museum Reach features native landscaping and dazzling public art.





DISCLAIMER The City of San Antonio does not guarantee the accuracy, adequacy, completeness, or usefulness of any information. Individuals assume all risk and responsibility.

Metro Health to Lexington Out & Back

This easy, scenic run begins at San Antonio's Metropolitan Health District, 332 W. Commerce, passing:

- Spanish Governor's Palace, a National Historic Landmark built in the 18th century.
- San Fernando Cathedral, founded in 1731 and the oldest, continuously functioning religious community in Texas.



Newly renovated Main Plaza offers a public gathering place for cultural events (and provides public restrooms).


 From there, you'll enter the famed River Walk, where you'll enjoy the shade from the lush, tropical vegetation lining the river banks. The Lexington Ave. Bridge marks the end of your journey.



The Spanish Governor's Palace, reopened in 2010, once housed the officials of the Spanish Province of Texas.



San Fernando Cathedral overlooks Main Plaza in the heart of downtown San Antonio.

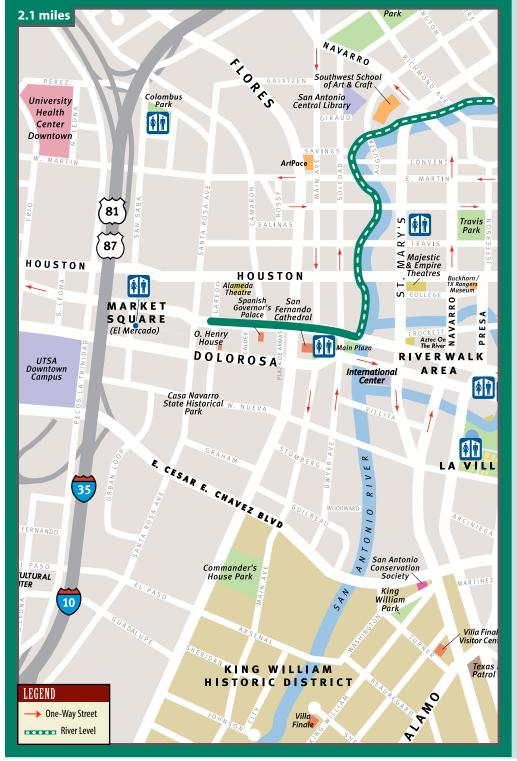


The River Walk winds along the San Antonio River downtown, one story below the bustling street level.



The River Walk Expansion links the downtown stretch to the San Antonio Museum of Art and the Pearl Brewery.

DISCLAIMER The City of San Antonio does not guarantee the accuracy, adequacy, completeness, or usefulness of any information. Individuals assume all risk and responsibility.



DOWNTOWN RUNS & WALKS 8 miles Trinity University Brackenridge Park Brackenridge Park Golf Course San Antonio College HOUSTON COMMERCE

LEGEND

One-Way Street

Brackenridge/Alamo Loop Out & Back

With the Alamo as your starting base, you'll venture through the heart of the downtown business district on Commerce St.

- Once you make a loop around **Rivercenter** Mall, head west on Commerce till you pass the Aztec Theater, which opened in 1926 and was recently renovated. Here you will turn right onto St. Mary's St.
- Stay on St. Mary's St. for quite some time. Eventually you will pass the **Southwest School of Art** which is housed in the former Ursuline Academy, San Antonio's first school for girls, built in 1851.
- As you pass the intersection of St. Mary's and Josephine, you will see a variety of diverse commercial areas including several blocks of popular resturants, coffee shops and bars.
- Your destination is Brackenridge Park, home of the Japanese Tea Gardens and San Antonio Zoo as well as additional running/ walking trails.



Along the way, you'll find public restrooms at Rivercenter Mall and Brackenridge Park.



The San Antonio Zoo Eagle offers a nostalgic ride through Brackenridge Park.



Brackenridge Park encompasses the Japanese Tea Gardens (above) and the San Antonio Zoo.

DISCLAIMER The City of San Antonio does not guarantee the accuracy, adequacy, completeness, or usefulness of any information. Individuals assume all risk and responsibility.

5 San Antonio Highlights Route

You will get to see a lot of downtown attractions on this loop. Begin at Main Plaza, in front of San Fernando Cathedral.

- Head north on Main Ave., right on Pecan towards
 Travis Park which was named for Alamo defender
 Col. William Barrett Travis.
- Head towards Houston Street where you will pass the Buckhorn Saloon and Museum plus run along the side of the Alamo.
- Following the route make your way pass
 Rivercenter Mall and the Henry B. Gonzalez


Convention Center. Enjoy the view of the **Tower of the Americas** as you run through **HemisFair Park**.

- After passing La Villita Historic Arts Village, head down to river level to enjoy a scenic stretch of the River Walk.
- Now you are heading into the King William Historic District where you can enjoy tree-shaded streets and Victorian mansions.
- Once you make your loop in King William, you will head back to Main Plaza to cool down and stretch.



Public restrooms are available at Main Plaza, Market Square, La Villita and Rivercenter Mall.

DISCLAIMER The City of San Antonio does not guarantee the accuracy, adequacy, completeness, or usefulness of any information. Individuals assume all risk and responsibility.



HemisFair Park was built to host the 1968 World's Fair and is home to the famous Tower of the Americas.

