US ERA ARCHIVE DOCUMENT



Florida Department of Environmental Protection

State of Florida Response to 2016 South Florida Algal Bloom

October 20, 2016
Inland HABs Discussion Group Webinar













- Florida does not have an agency specifically tasked to monitor for freshwater harmful algal blooms
- Surveillance for freshwater HABs is done while field staff are performing other field sampling, monitoring, and reconnaissance work
- FDEP provides its field staff with bloom sampling kits to take with them in case they observe a bloom while in the field



Jordan Skaggs, St. Lucie River near St. Lucie Inlet, June 27, 2016



FDEP

- Sampling, analysis, and dissemination of results
- Water quality protection

FDOH

- Issues health advisories
- Investigates reports of illness related to HAB exposure
- Online information sharing through their CyaonoHAB tracking module in Caspio

FWC

- Addresses fish kills and sick wildlife
- Principle agency for marine HABs
- Sampling and analysis

WMD

- Sampling and reconnaissance
- County Governments
 - Sampling, reconnaissance, advisories




FDEP Biology Laboratory



Kalina Warren, June 23, 2016 Leighton Park



- Starting in Late February or early March, FDEP staff send out a request to other state agency staff to update our Cyano HAB Contact List
- Each agency typically has a primary and one or more secondary contacts
- When a significant bloom is report, the Cyano HAB contacts coordinate agency response principally through emails, phone calls, and teleconferences



Kalina Warren, June 23, 2016 Leighton Park



- FDOH's Caspio web tool allows CyanoHAB contacts to keep up to date with reconnaissance, sampling and analysis efforts
- Generates an email to each CyanoHAB contact when a record is added or updated
- Can append maps, tables, and photos to the record

Bloom Notification

Auto Generated Bloom Contact ID: 371

Descriptive Bloom ID: FDEP_2016-06-14 StLucieRiver

14_Structeriive

Name of Water Body: St. Lucie Canal

Date Received:

Date First Seen:

Location: S80 upstream of St. Lucie Lock

Nearest Town:

County: Martin

Bloom Description:

Health Effects:

Environmental Impacts:

Recorder's Name: Cheryl Swanson

Recorder Agency: FDEP (HQ)

Recorder Phone Number 8502458171

Recorder Email cheryl.swanson@dep.state.fl.us

Agency Assigned for Follow-Up: FDEP (HQ)

Agency Person Contacted:

Comments:

Other Comments:

Site Visit

Site Visit Conducted: Yes

Waterbody Name: St. Lucie Canal

Response Date: 06/14/2016

Location: S80 upstream of St. Lucie Lock

Nearest Town:

Lat Degrees:

Lat Minutes:

Lat Seconds:

Lon Degrees:

Long Minutes:

Long Second:

Visit Type: Initial

Visit Team: SFWMD

Agency: WMD

Fish Kills:

Warnings or Advisories:

Lab Results Available: Yes

Comments on Lab Results: The dominant taxon was Planktolyngbya limnetica.

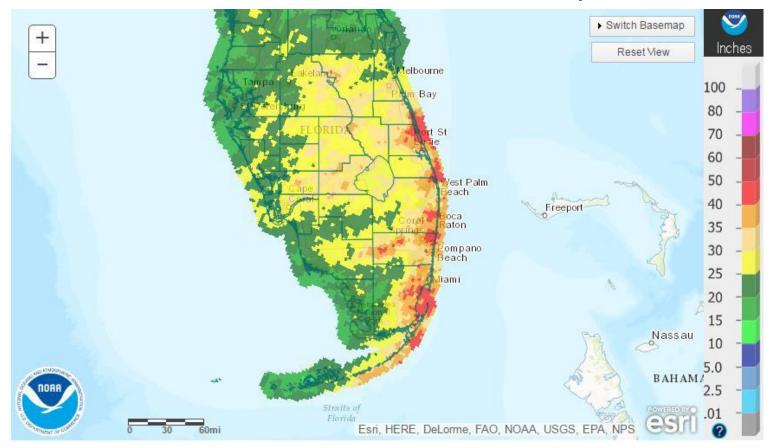
Please login to the Florida HAB Online Tracking Module for more information about this record. If you need further assistance, please email andy.reich@flhealth.gov or Joseph.Higginbotham@flhealth.gov Thank

you.



2016 Bloom Season

South Florida experienced a wetter than normal dry season (November – May) during 2015/2016, with the wettest winter on record for multiple cities





2016 Bloom Season

- FDEP was notified by the U.
 S. Army Corps of Engineers about an algal bloom on Lake Okeechobee on May 13, 2016.
- Lake Okeechobee is Florida's largest lake (730 square miles) that averages only 2.7 meters deep
- Lake Okeechobee is classified as a Class I potable drinking water source

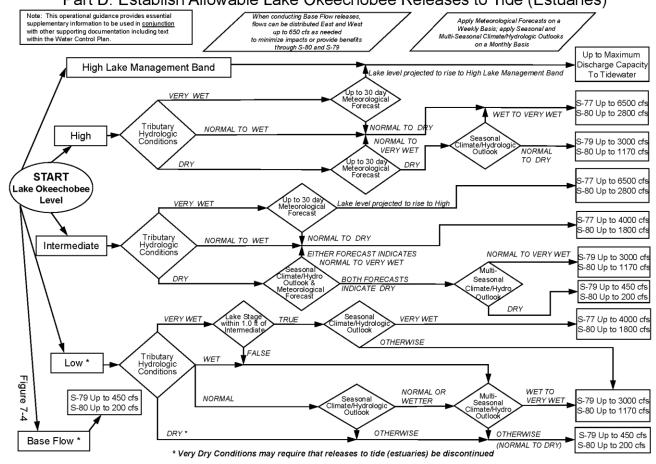


NASA Earth Observatory images by Joshua Stevens, using Landsat data from the <u>U.S. Geological Survey</u>.



Due to concerns about the structural integrity of the Herbert Hoover Dike, the **USACE** must maintain the lake level according to a prescribed schedule

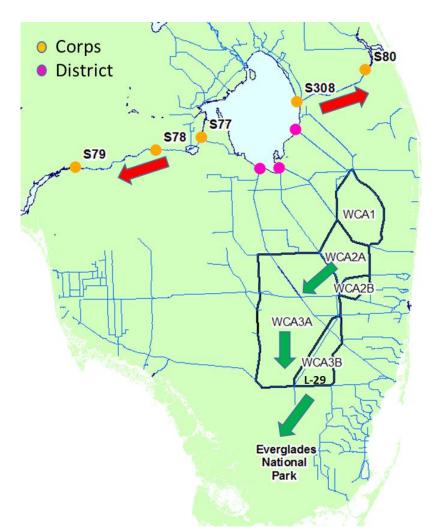
2008 LORSPart D: Establish Allowable Lake Okeechobee Releases to Tide (Estuaries)



http://www.saj.usace.army.mil/Portals/44/docs/h2omgmt/LORSdocs/2008_LORS_WCP_mar2008.pdf



- Majority of the water is released to the Caloosahatchee and St. Lucie River systems, which lead to the Caloosahatchee and St. Lucie Estuary systems
- Past high volume releases have resulted in seagrass and shellfish die offs in the estuaries and contributed to significant algal blooms in these systems
- Smaller volumes of water are released to the south to the Water Conservation Areas



https://content.govdelivery.com/accounts/FLDEP/bulletins/1389c24



The Lake Okeechobee algal bloom and releases to the estuaries were well covered by the media





Johann Hoffend @Chopper5WPTV - Jun 21

This shows the Flow from The Lake to the St Lucie lock To the St Lucie River THIS CAN'T BE GOOD




47 13

.

000



- Caloosahatchee River bloom impacts occurred predominantly in June, 2016
- Despite getting more than twice the amount of water that the St. Lucie River received, significant sustained algal blooms were not common on the Caloosahatchee
- Prevailing winds pushed the bloom on Lake Okeechobee to the east, away from the S77 lock and towards the S308 lock



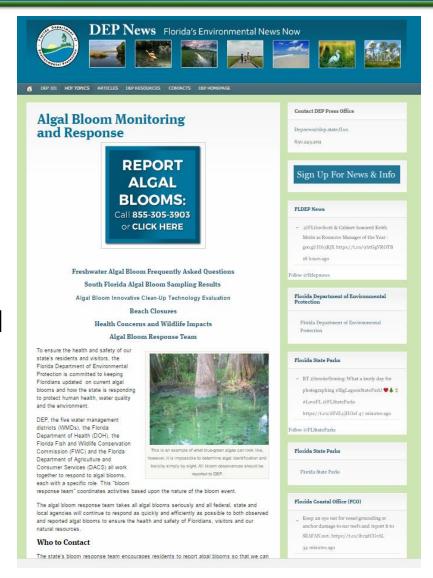
Chase Conley, Franklin Lock, June 22, 2016



FDEP Response

FDEP set up an algal bloom information page that provided:

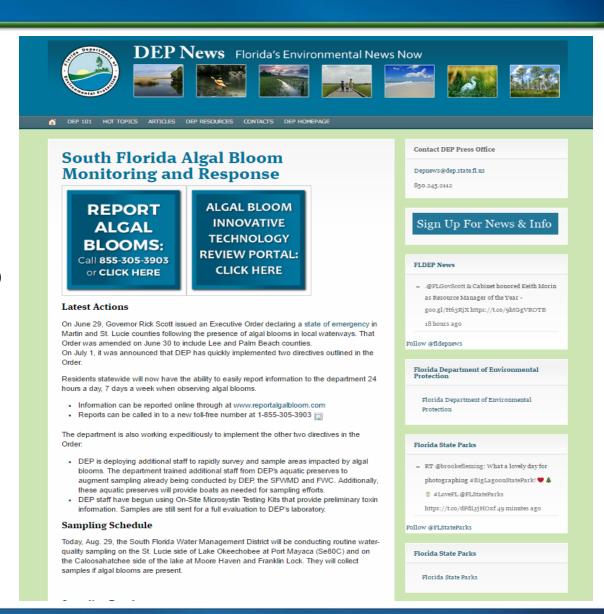
- An algal bloom reporting hotline and webpage where citizens could report a bloom
- CyanoHAB FAQs
- Sampling results
- Information on innovative algal bloom clean-up technology evaluations
- Beach closure Information
- Human health and wildlife impact information
- Algal Bloom Response Team information





FDEP Response

- Algal bloom response updates were provided to the public via the DEP webpage
- Majority of calls into the Algal Bloom Reporting Hotline were asking about beach conditions rather than to report a bloom





FDEP Response

- Contact information was provided for each of the responding state agencies as well as for affected counties
- Providing local links and phone numbers for beach condition information helped us manage the hotline call volume

natural resources

Who to Contact

The state's bloom response team encourages residents to report algal blooms so that we can respond quickly and effectively.

- Florida Department of Environmental Protection collects and analyzes algal bloom samples.
- To report a bloom, call the toll-free hotline at 855-305-3903 or report online at
 - Freshwater Algal Bloom Frequently Asked Questions
- Florida Department of Health issues health advisories when toxin levels present a risk to human health.
 - To report illnesses or symptoms, contact the Florida Poison Control Center at 1-800-222-1222.
 - Florida Department of Health Blue-Green Algae Frequently Asked Questions
- · For information on health advisories, contact your local county health department
- Florida Fish and Wildlife Conservation Commission (FWC) responds to reported fish kills and collects aloae samples at nearshore sites.
 - To report a fish kill, contact the Fish Kill Hotline at 800-636-0511
- To report any other wildlife injuries, call FWC's Wildlife Alert at 1-888-404-3922.
- County governments issue public beach closures. For more information, contact:
 - Martin County: 772-320-3112
 - St. Lucie County: 772-229-2850
 - Palm Beach County
 - North Palm Beach County (Juno Beach and north): 561-624-0065
 - South Palm Beach County (Riviera Beach and south): 561-629-8775
 Lee County
 - State park beach closures

Monitoring and Testing

DEP and Florida's water management districts frequently monitor Florida's water quality, and routinely collect algal bloom samples as soon as they are observed as part of this effort. In addition, staff can be deployed to take additional samples in response to reported blooms—whether from a citizen, other response team agencies or other sources.







- FDEP reported sampling and analysis results up to twice per week
- Microscopic analysis performed to determine dominant species present in the sample and whether potential toxin-producing cyanobacteria were present
- Analyzed for microcystins, cylindrospermopsin, and anatoxin-a

Sampling Results

To date, a majority of the results continue to indicate low to extremely low levels of toxins. All results are reported to the Florida Department of Health (DOH), the Florida Fish and Wildlife Conservation Commission (FWC) and the Florida Department of Agriculture and Consumer Services (DACS).

On August 16-17, DEP and FWC staff were deployed to survey and collect samples on the St. Lucie river and estuary and nearshore marine locations. A total of 9 samples were collected. All sample results were non-defect for toxins.

Since May 13, 2016, when the South Florida Water Management District (SFWMD) first observed an algal bloom on Lake Okeechobee during their routine sampling, DEP and the SFWMD have regularly responded to and sampled observed and reported algal blooms on Lake Okeechobee, in the St. Lucie River and Estuary and the Caloosahatchee River and Estuary.



Click on the image to access interactive map.

Sample Date	Samples Collected By	Samples Analyzed By	Sampling Location (Latitude and Longitude)	Sample Depth (meters)	Algae ID	Microcystin Toxin (measurement in micrograms per liter)
8/17/2016	FDEP	FDEP	Martin County St. Lucie River (docks just east of Dyer Pt. Rd.) (-80.2676254, 27.2014)	0.3	mixed algae; no dominant species in sample	not detected
8/17/2016	FDEP	FDEP	Martin County St. Lucie River	0.3	mixed algae; no dominant species in	not detected

Florida Coastal Office (FCO)

Keep an eye out for vessel grounding or anchor damage to our reefs and report it to SEAFAN.net. https://t.co/ihradCGrAL 26 minutes ago

Follow @Aquatic_FL

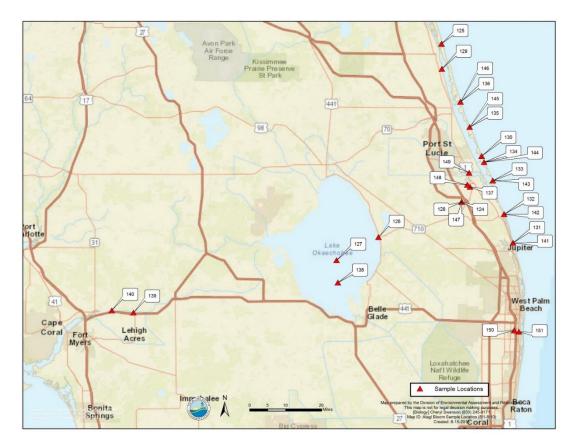
FLDEP Alert

 RT @FLGovScott: There will also be a lot of debris, including uprooted trees and fallen limbs. Do not travel unless absolutely necessary. 2 weeks ago

Follow @FLDEPAlert



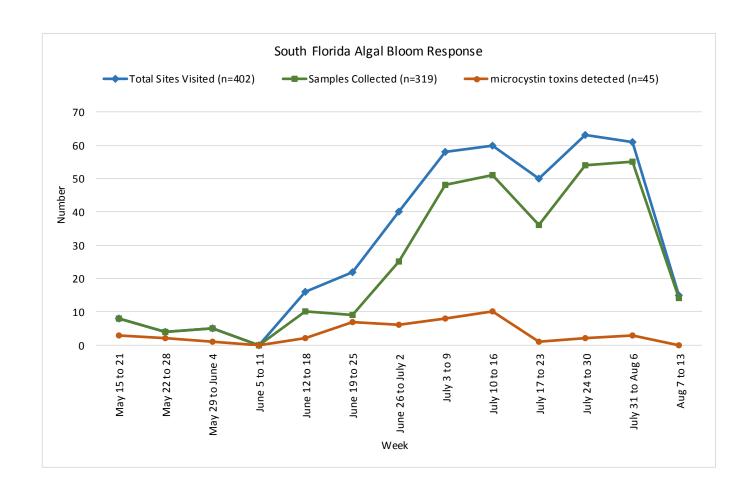
- Samples collected by multiple agencies (FDEP, FDOH, SFWMD, FWRI, Lee County)
- Toxin samples collected for informational purposes only
- Advisories currently based on visual observation
- Precautionary principle – if it's green, avoid contact or use



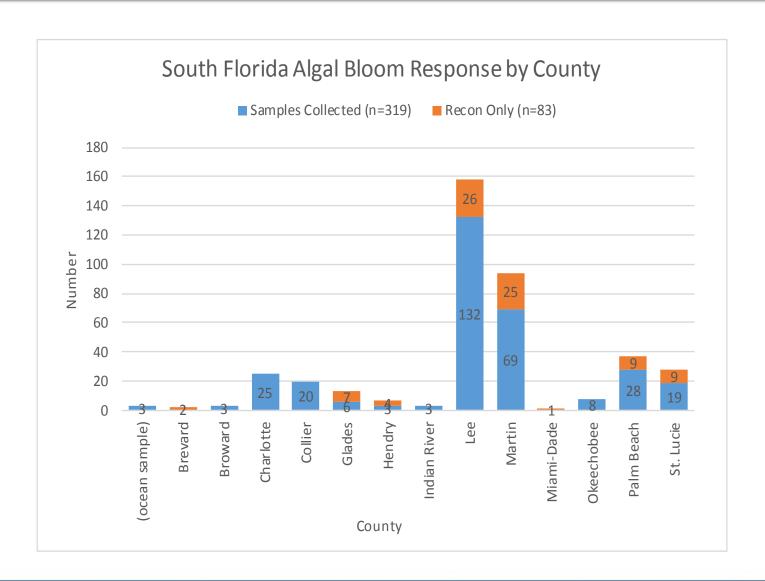


Sample # websit e	Sample Date	Samples Collected By	Samples Analyzed By	Sampling Location	County	Depth	Algae ID	Microcystin Toxin	Cylindrospermopsin Toxin	Anatoxin Toxin
152	8/10/2016	FDEP	FDEP	Indian River Lagoon, Port St. John boat ramp (-80.766446, 28.475095)	Brevard	0.3	not collected	not detected	not detected	not detected
151	8/10/2016	SFWMD	FDEP	C51S155 (N 26° 38' 41.2000", W -80° 03' 17.9800")	Palm Beach	0.25	mixed algae; no dominant species in sample	not detected	not detected	not detected
150	8/10/2016	SFWMD	FDEP	Lake Clarke Shores (N 26° 38' 58.8", W -80° 04' 27.2")	Palm Beach	0.25	mixed algae; no dominant species in sample	not detected	not detected	not detected
149	8/10/2016	FDEP	FDEP	S. Fork St. Lucie River - Central Marine (N 27° 12' 55.0332", W - 80° 15' 18.6444")	Martin	0.3	mixed algae; no dominant species in sample	not detected	not detected	not detected
148	8/10/2016	FDEP	FDEP	S. Fork St. Lucie River - Leighton Park (N 27° 10' 20.9028", W -80° 15' 46.1808")	Martin	0.3	mixed algae; no dominant species in sample	not detected	not detected	not detected
147	8/9/2016	SFWMD	FDEP	C44 S80, St. Lucie Canal (N 27° 6' 37.442", W -80° 17' 7.095")	Martin	0.3	mixed algae; no dominant species in sample	2.31	not detected	not detected
146	8/9/2016	FWC	FWRI - algal ID; FDEP -toxins	Ft. Pierce Inlet Beach (N 27° 28.165', W -80° 17.425')	Martin	0.5	mixed algae; no dominant species in sample	not detected	not detected	not detected











June, 2016





June, 2016

Due to the scale of the algal bloom on Lake Okeechobbee (> 300 square miles at times), the volume of water that had to be released, and runoff from the rest of the St. Lucie River watershed, intense algal blooms were observed throughout the St. Lucie estuary and out several miles into the **Atlantic Ocean**



Brian Ingram, June 26, 2016, Atlantic Ocean off St. Lucie Inlet




Highly Variable Conditions



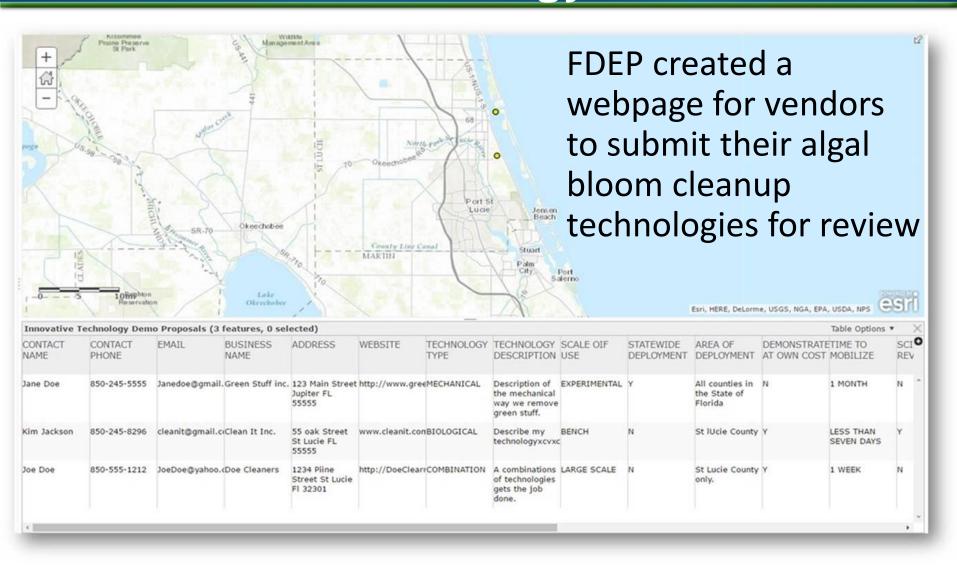


June, 2016



Greg Lovett, The Palm Beach Post via AP, June 29, 2016, Central Marine, Stuart, FL







- Portal was created as a result of two unpermitted algal clean up projects that were initiated at affected marinas
- A review committee was created with representatives from FDEP, DOH, FWC, SFWMD, U. S. EPA, U. S. ACE, U. S. Geological Survey, and Martin County
- Wide range of technologies submitted, which the committee broke into several groups
 - Mechanical (16)
 - Biological (15)
 - Chemical (7)
 - Combination (14)
- Committee reviewed submitted technologies with an eye towards applicability, human and environmental health concerns, scalability, mobility, and deployment time requirements



- Mechanical technologies included:
 - Autonomous or manned skimmers, both stationary and mobile
 - Autonomous algae-harvesting "robot" that converted algae into paraffin
 - Suction / vacuum pumps, stationary and mobile
 - Aerators
 - Floating barriers
- Biological technologies included:
 - Biopolymers
 - Microbial mixes
 - Fertilizers to boost microbial community



- Chemical technologies included:
 - Polymers
 - Flocculants
 - Chlorine dioxide
 - Algaecide/bactericide
- Combination technologies included:
 - Pumping on both mobile and stationary platforms with:
 - Polymers/flocculants
 - Filtration
 - Ozonation
 - Cavitation
 - Oxidation
 - Electro-Chemical Oxidation to aerate and mineralize nutrients



- Committee members expressed a strong preference for technologies that did not require chemical or biological agents to be added directly to surface waters
- Technologies that removed algal biomass from the surface water would need a disposal plan if the algal biomass was not being used as feedstock for the production of a product (e.g., bioplastic products, paraffin, syngas)
- Potential worker and resident exposure to cyanotoxins needs to be addressed if aerosols could be created by technology



- Algal bloom in Caloosahatchee and St. Lucie River and estuary systems dissipated before pilot projects could be set up through the technology portal
- Current plan is to review the submitted technologies and add those technologies that appear to be safe and efficacious to our Innovative Technologies Library
- These technologies would then be available for use in future CyanoHAB events if appropriate
- Use of these clean up technologies would require human and environmental safety precautions as well as monitoring and disposal plans



Size matters!





Scale of the Event

- Coordination and communication tools that worked fine for past smaller scale bloom events were inadequate for this summer's South Florida blooms
- In order to expedite the reporting of reconnaissance and sampling results, new tools were deployed
 - Geoforms
 - Surveygismo.com
 - webinars
- Clean up technologies span all size ranges and timelines
 - Some technologies were developed for pools or ponds, while others were geared towards large open water applications
 - Some technologies would require weeks to months to see an effect,
 while others would be more immediate



The public is highly interested in a "one-stop shop" for information about HABs and local conditions

 CyanoHAB response is handled by multiple agencies in Florida; however, FDEP included links and contact information for all of the responding state agencies and affected counties

Educating the public and the media about HABs is an ongoing process

 Just because you provide information on a webpage doesn't mean the everyone has found it, looked at it, or understood it



Bloom conditions can be highly variable

- Beach conditions near St. Lucie Inlet were highly depended on the tide, with toxin concentrations ranged from nondetect to hundreds of micrograms per liter within hours
- Dead end canals and marinas can be severely impacted for a much longer timeframe than more open water areas

Have an algal clean up technology review and approval plan before the bloom season starts

Algal clean up technologies need to be selected and implemented in a manner that minimizes their potential for adverse health or environmental impacts while still being effective



Contact

David Whiting, Deputy Director
Florida Department of Environmental Protection
Division of Environmental Assessment and Restoration
2600 Blair Stone Road
Tallahassee, FL 32399-2400
(850) 245-8191

david.d.whiting@dep.state.fl.us