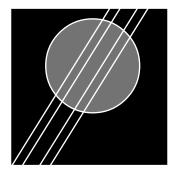
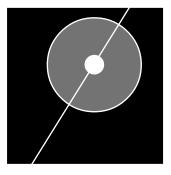


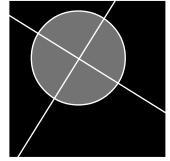
The City of San Diego Street

November 2002

"If we can develop and design streets so that they are wonderful, fulfilling places to be—community-building places, attractive for all people—then we will have successfully designed about onethird of the city directly and will have had an immense impact on the rest," Alan B. Jacobs, Great Streets.









The City of San Diego Street Design Manual 2002

"To offer guidelines for the design of streets that will create harmony and promote function for all users while respecting and supporting the needs of the surrounding community."

City of San Diego Street Design Manual Advisory Committee

Prepared by:

City of San Diego Street Design Manual Advisory Committee and the City of San Diego Planning Department

With the assistance of:

The M.W. Steele Group and the Stepner Design Group

Approved by: Council of the City of San Diego

Resolution Number: 297376 Adopted on: November 25, 2002

City Council:

Mayor Dick Murphy

District 1, Scott Peters

District 2, Byron Wear

District 3, Toni Atkins

District 4, George Stevens

District 5, Brian Maienschein

District 6, Donna Frye

District 7, Jim Madaffer

District 8, Ralph Inzunza

Planning Commission:

William Anderson, Chair Anthony Lettieri, Vice Chair Bruce Brown Carolyn Chase Kathleen Garcia Barry Schultz Mark Steele

Project Team:

Jared Bradley
Mark Steele, M.W. Steele Group
Michael Stepner, Stepner Design Group
Rosado Wiseman, Stepner Design Group
Gail Goldberg, City Planning Director
Gary Halbert, Chief Deputy Director
Samir Hajjiri, Sr. Traffic Engineer
Rick Brown, Graphic Designer
Lisa Goehring, Graphic Designer

Street Design Manual Advisory Committee

Roger Ball

Jim Baross

Beth Fisher

Tom Fuller

Tony Gangitano

Andy Hamilton

David Hopkins

Kathy Keehan

Brent McDonald

Doug Paul

Drew Potocki

Guy Preuss

Theresa Quiroz

Jim Roberts

Chris Schmidt

Martin Schmidt

David Schumacher

Dave Sorenson

Jeffery Tom

Stephan Vance

Jim Varnadore

Linda Woodbury

Table of Contents

Street Design Manual 2002



	Introduction	1
	Applicability	3
	How To Use This Manual	4
	Design Requirements	7
Aly	Alleys	9
Res	Residential Streets	13
	Cul-de-Sac	14
	Low Volume Residential Local	16
	Residential Local	18
(Cm)	Commercial Streets	21
	Commercial Local	22
	Industrial Local	26
(CI)	Collector Streets	29
	Two-Lane Sub-Collector	30
	Two-Lane Collector	32
	Two-Lane Collector with Two-Way Left Turn Lane	34
	Two-Lane Industrial Collector	36
	Four-Lane Urban Collector with Two-Way Left Turn Lane	38
	Major Streets	41
	Four-Lane Urban Major	42
	Four-Lane Major	44
	Six-Lane Urban Major	46
	Six-Lane Primary Arterial	48
(Ru)	Rural Roads	51
	Rural Local	52
	Rural Collector	54

Table of Contents

Street Design Manual 2002

(F) Facilities Without the Automobile	57
Shared Pedestrian/Bikeway Facility	58
Pedestrianway	58
Transitway	60
(Pd) Pedestrian Design	61
1. Understanding ADA & Designing for Various Disabilities and Ages	63
2. Street Design	65
3. Intersection Design and Operation 4. Sight Distance	67 68
5. Pedestrian Crossings	68
6. Pedestrian Refuge Islands	72
7. Sidewalks for Overpasses, Underpasses and Highway On/Off Ramps	72
8. Creating Pedestrian Realm	73
(Tc) Traffic Calming	77
General Guidelines	79
Traffic Calming Techniques	80
Horizontal Deflections Vertical Deflections	80
Intersection Pop-outs	81 82
Traffic Diverters	83
Channelization	83
(Lt) Street Lighting	93
Parkway Configurations	
(Up) Urban	97
(Rp) Rural	10
(Std) Design Standards	
Geometric Design	11
A. Horizontal Curves	118
B. Vertical Curves	111
C. Intersections	110
D. Transitions	117
E. Cul-de-Sacs	117

Table of Contents

Street Design Manual 2002

Street Element Design		119
A. Standard Drawings		119
B. Street Requirements		119
C. Drainage		119
D. Medians		119
E. Pavement		119
F. Rolled Curbs		120
G. Right-of-Way		120
H. Sidewalks		120
I. Landscape Requiremen	its .	121
J. Driveways		122
K. Guardrail and Safety De	vices	122
L. Street Name Signs		122
M. Traffic Control and Sign	alization	122
N. Street Furniture		123
	ign	123
		125
I. Street Classification		126
II. Land Use		129
III. References		131
IV. Mid-Block Pedestrian Cros		132
V. Summary of Traffic Calmin		133
VI. Best Management Practice	es avaliable to aduress v Associated with Street Design	135
Storiii nuiivii water quaiit VII. Transit Streets	y Associateu with Street Design	141
	Form	141 145
VIII. Deviation from Standards	ruriii	141
01		
GIOSSARY		147
index		151





Introduction

Introduction

"Community streets are public rights-of-way, which unite neighborhoods, provide access for motorists and non-motorists, and promote neighborhood identity, health, comfort, and safety." Moorish and Brown, Planning to Stay.

INTRODUCTION

Streets play a major role in shaping the form of the urban environment. The quality of the street experience is a key element in the quality of a neighborhood. *The Progress Guide and General Plan* describes the function of the City's street system as follows:

Streets serve a variety of purposes. One is for the circulation of people, vehicles, goods, and services (utilities). Streets also serve as shopping corridors, restaurant rows, linear parks, residential front yards, extensions of office lobbies, ceremonial gathering places, parade grounds, racing courses, display areas, entertainment strips, etc. The street is really the City, organized along a corridor. It is a continuous forum for gathering where all those activities have their overture, making city life what it is. It has economic, social, aesthetic, political, ecological-even philosophical-implications. And, all this is in addition to providing a right-of-way for people and things.

The City of Villages Initiative recognizes streets as an important element in shaping our urban form and improving our neighborhood quality by:

- Balancing the needs of emergency vehicles with everyday traffic concerns—such as vehicle speeding and pedestrian safety through street design policy.
- Promoting an interconnected street network that includes pedestrian and bicycle access where topography and land form permit.

- Creating a more attractive and safe pedestrian environment through the promotion of an active streetscape and the use of public art and artistic elements.
- Reducing peak energy demand through the incorporation of urban heat island reduction measures into the appropriate site and street design guidelines, landscape standards, and building codes.
- Promoting pedestrian- and transit-friendly design of City streets.
- Providing capacity and operational improvements to streets to minimize congestion and focus on persons and goods, not just vehicles.

These are the guiding principles of the Street Design Manual.

The purpose of the Street Design Manual is to provide information and guidance for the design of the public right-of-way that recognizes the many and varied purposes that a street serves. The Street Design Manual is intended to assist in the implementation of the *Progress Guide and General Plan*, the Strategic Framework Element, the *Transit-Oriented Development Design Guidelines*, and the Land Development Code. In addition, it is intended to assist in the implementation of the special requirements established through community plans, specific plans, precise plans, or other City Counciladopted policy and/or regulatory documents.

APPLICABILITY

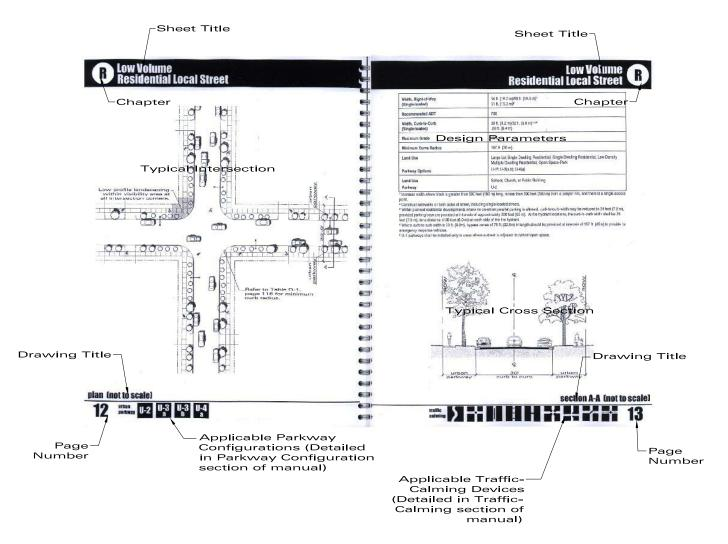
These guidelines are applicable primarily to newly developing areas and to older areas that are undergoing major revitalization and redevelopment. In areas with sensitive habitat or unusual and difficult terrain, these guidelines may be modified as appropriate. In historic and older, developed neighborhoods, the existing character of the streets should be maintained and enhanced. In these older neighborhoods, nonstandard street widths are frequently in place in many locations. Existing street designs and configurations not illustrated in this manual may be considered appropriate for continued use in such neighborhoods.

The manual establishes guidelines to carry out the City's street design functions. It does not establish a legal standard for such functions nor is it intended that it should do so. Moreover, these guidelines do not supersede requirements and policies established through community plans, specific plans, precise plans, regional and City standard drawings or other City Counciladopted policy and/or regulatory documents; but, rather, they are designed to work in concert with them.

It should be noted that all drawings included in this manual are for illustrative purposes only and should not be used as construction plans.

How To Use This Manual

The Street Design Manual is divided into six sections: Roadway Design, Pedestrian Design, Traffic Calming, Street Lighting, Parkway Configurations, and Design Standards. It is important to understand how all six parts work. All six parts should be considered, in order to design an effective street system. The manual complements the Transit-Oriented Development Design Guidelines and substantiates the importance of site planning in the design of an effective street system. Each of the street classifications described in this manual includes icons (at the bottom of the page) that indicate the appropriate parkway configuration and traffic calming devices for the type of street, as illustrated below and on the following page.



How To Use This Manual

Parkway Configurations

- U-1 10' parkway contiguous sidewalk
- U-2 10' parkway with tree grates
- U-3 12' parkway noncontiguous sidewalk
 - 15' parkway noncontiguous sidewalk
 - 1 22' parkway noncontiguous sidewalk
 - 14' parkway with tree grates
 - U-5 ___ 14' parkway with tree grates
 (transit area)
 - U-6 20' parkway -with tree grates
 - 20' parkway (transit area)

Traffic Calming

- chicane
- traffic circle
- median slow point
- road hump
- speed table raised crosswalk
- intersection pop-out
- semi-diverter
- channelization


- R-1 12' parkway

 R-2 14' parkway
- R-2 14' parkway
 - **R-3** 18' parkway
 - R-4. 26' parkway

Design Requirements


DESIGN REQUIREMENTS

- The necessary width and configuration of a street is also related to the estimated future average daily traffic (ADT).
- Ordinarily, the ADT is the motor vehicle volume projected within the next twenty years.
 However, in newly developing communities, the volume after buildout may be considered.
- Special studies may be required to establish future traffic volumes for a given street. When required, the study must be performed by a Registered Traffic Engineer. In the absence of such a study, ADT in residential areas will computed on the basis of the City's standard trip generation factors.
- The "Design ADT" for streets of Collector classification and higher indicates an ADT range. The lower number represents the maximum ADT for LOS C as indicated in the City of San Diego Traffic Impact Study Manual. The higher number represents LOS D according to the Manual. LOS C is the appropriate design parameter for streets in urbanizing communities in accordance with the City's General Plan. LOS D is an acceptable level of service for CEQA (California Environmental Quality Act) review.
- The ADTs corresponding to the various LOS included in the Traffic Impact Studies Manual are intended as guidelines to correlate the quality of traffic service with typical sections of different street classifications. The ADT should not be used as the sole factor in determining the appropriate street classifications, since other factors play an important role in shaping the operating conditions on a facility. Designers are encouraged to perform analysis using Highway Capacity Manual method-ologies to assist in determining appropriate street classifications and accompanying levels of service for their street projects.
- Basic width and alignment requirements are described in the Roadway Design section of this Manual.

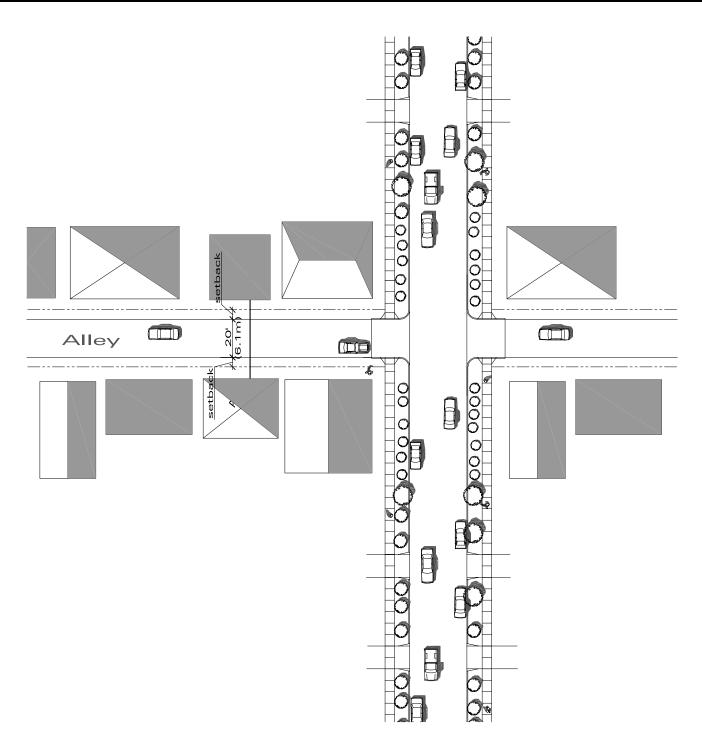




Alleys

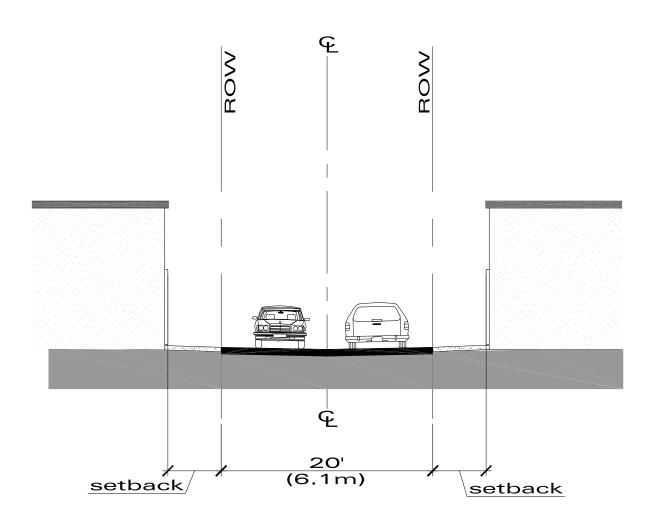






plan (not to scale)

- A. An alley is a secondary means of access usually lying along the rear of property, the front of which abuts on and has primary access from a street. Alleys should not intersect streets of four-lane urban major or higher classification.
- B. Alleys are to be improved 20 feet (6.1 m) wide within a 20-foot (6.1 m) right-of-way. Where utility services, fire hydrants, etc. are located in the alley, the right-of-way must be widened as required. At the intersection of two alleys, a triangular area at the corner, 20 feet (6.1 m) on each side, shall be improved and included in the right-of-way.
- C. Maximum grade is 15 percent. Minimum curve radius is 100 feet (30 m) or as needed to accommodate commercial and emergency vehicle access and provide for 15 mph (25 km/h) minimum sight distance.
- D. Curb ramps shall be installed on both sides of an alley entrance in the sidewalk path of travel.
- E. Alleys shall be constructed in accordance with San Diego Regional Standard Drawings.



section A-A (not to scale)

