12-083E PIACF01327 U.S. DEPARTMENT OF HOMELAND SECURITY s/18/18 ELEVATION CERTIFICATE OMB No. 1660-0008 Expires March 31, 2012 Federal Emergency Management Agency Important: Read the instructions on pages 1-9. National Flood Insurance Program **SECTION A - PROPERTY INFORMATION** For Insurance Company Use: A1. Building Owner's Name Raymond brown Policy Number A2. Building Street Address (including Apt., Unit, Suite, and/or Bldg. No.) or P.O. Route and Box No. Company NAIC Number 13651 W. Manville Rd State AZ ZIP Code 85741 City Tucson A3. Property Description (Lot and Block Numbers, Tax Parcel Number, Legal Description, etc.) Tax Code: 213-28-0320 Township 13 South Range 11 East A4. Building Use (e.g., Residential, Non-Residential, Addition, Accessory, etc.) Accessory: Detached Storage, Garage, and Addition A5. Latitude/Longitude: Lat. 32.290378 Long. -111.257047 Horizontal Datum: ■ NAD 1927 ■ NAD 1983 A6. Attach at least 2 photographs of the building if the Certificate is being used to obtain flood insurance. A7. Building Diagram Number 1B A8. For a building with a crawlspace or enclosure(s): Addition A9. For a building with an attached garage: a) Square footage of crawlspace or enclosure(s) 234 sq ft a) Square footage of attached garage 765 b) No. of permanent flood openings in the crawlspace or b) No. of permanent flood openings in the attached garage enclosure(s) within 1.0 foot above adjacent grade within 1.0 foot above adjacent grade Total net area of flood openings in A8.b 235 Total net area of flood openings in A9.b 982 sq in d) Engineered flood openings? ⊠ No d) Engineered flood openings? ⊠ No ☐ Yes ☐ Yes SECTION B - FLOOD INSURANCE RATE MAP (FIRM) INFORMATION B1. NFIP Community Name & Community Number B2. County Name B3. State Pima County / 040073 Pima County AZ B8. Flood B7. FIRM Panel B9. Base Flood Elevation(s) (Zone B4. Map/Panel Number B5. Suffix B6. FIRM Index 04019C 1620 Effective/Revised Date AO, use base flood depth) Date Zone(s) AO Depths and 2 6/16/11 6/16/11 2.0 B10. Indicate the source of the Base Flood Elevation (BFE) data or base flood depth entered in Item B9. ☐ FIS Profile ☐ Community Determined ☐ Other (Describe) ■ NAVD 1988 Other (Describe) Highest Adjacent Natural Grade B11. Indicate elevation datum used for BFE in Item B9:

NGVD 1929 B12. Is the building located in a Coastal Barrier Resources System (CBRS) area or Otherwise Protected Area (OPA)? ☐ Yes Designation Date N/A ☐ CBRS ☐ OPA SECTION C - BUILDING ELEVATION INFORMATION (SURVEY REQUIRED) C1. Building elevations are based on: ☐ Construction Drawings* ■ Building Under Construction* Complete Items C2.a-h

	*A new Elevation Certificate will be required when construction of the building is complete.
C2.	Elevations - Zones A1-A30, AE, AH, A (with BFE), VE, V1-V30, V (with BFE), AR, AR/A, AR/AE, AR/A1-A30, AR/AH, AR/AC
	below according to the building diagram specified in Item A7. Use the same datum as the BFE.
	Panahmark Hilliand HANG = 100 0 Vertical Datum level

Benchmark Utilized HANG = 100.0

Conversion/Comments N/A

Check the measurement used. feet meters (Puerto Rico only) Top of bottom floor (including basement, crawlspace, or enclosure floor) 100.6 a) b) Top of the next higher floor Bottom of the lowest horizontal structural member (V Zones only) ☐ feet ☐ meters (Puerto Rico only) N/A C) d) Attached garage (top of slab) 100.6 e) Lowest elevation of machinery or equipment servicing the building (Describe type of equipment and location in Comments) f) Lowest adjacent (finished) grade next to building (LAG) 99.7 Highest adjacent (finished) grade next to building (HAG) 100.9 g) h) Lowest adjacent grade at lowest elevation of deck or stairs, including structural support

SECTION D - SURVEYOR, ENGINEER, OR ARCHITECT CERTIFICATION

This certification is to be signed and sealed by a land surveyor, engineer, or architect authorized by law to certify elevation information. I certify that the information on this Certificate represents my best efforts to interpret the data available. I understand that any false statement may be punishable by fine or imprisonment under 18 U.S. Code, Section 1001. Check here if comments are provided on back of form. Were latitude and longitude in Section A provided by a

licensed land surveyor?

⊠ No ☐ Yes

ZIP Code 85629

License Number AZ RLS 41603

Title Reg. Land Surveyor Company Name J.D.Reyes, RLS

Certifier's Name John David Reyes

Address 1731 W. Pla Escalera City Sahuarita State AZ

> Date 5/14/12 Telephone 520-322-6400

Signature FEMA Form 81/31, Mar 09

See reverse side for continuation.

41603 JOHN DAVID

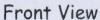
Replaces all previous editions


IMPORTANT 1 (I		-tifu O	1	
	, copy the corresponding inform pt., Unit, Suite, and/or Bldg. No.) or P.C			Insurance Company Use:
13651 W. Manville Rd.		5. Rodic and Box 110.		
City Tucson State AZ ZIP Code 8	85741		Col	mpany NAIC Number
SECTIO	ON D - SURVEYOR, ENGINEER, O	OR ARCHITECT CERTIFIC	CATION (CONTIN	JED)
Copy both sides of this Elevation Ce	rtificate for (1) community official, (2) ir	surance agent/company, and	(3) building owner.	
	for the room addition; C2b) Next higher ery servicing structure is at or above C2			
Signature	1	Date 5/14/12		
SECTION E PUIL DINGEL	EVATION INFORMATION (SURV	EV NOT REQUIRED) FOR	ZONE AO AND	Check here if attachments
and C. For Items E1-E4, use natura E1. Provide elevation information of grade (HAG) and the lowest at a) Top of bottom floor (includin b) Top of bottom floor (includin b) Top of bottom floor (includin b) Top of bottom floor (includin E2. For Building Diagrams 6-9 with (elevation C2.b in the diagram E3. Attached garage (top of slab) in E4. Top of platform of machinery at E5. Zone AO only: If no flood deprordinance? ☐ Yes ☐ No	ng basement, crawlspace, or enclosure in basement, crawlspace, or enclosure in permanent flood openings provided in s) of the building is	rement used. In Puerto Rico riate boxes to show whether the riate boxes to show the ri	only, enter meters. e elevation is above meters above meters abov see pages 8-9 of Inst or below the HAG e HAG. meters above or rdance with the common G.	or below the highest adjacent e or below the HAG. e or below the LAG. ructions), the next higher floor below the HAG. munity's floodplain management
	prized representative who completes S			
	atements in Sections A, B, and E are co			saca or community isoaca bi Ly
Property Owner's or Owner's Author	ized Representative's Name			
Address		City	State	ZIP Code
Signature		Date	Telephone	
Comments				
Onlinents				
				Check here if attachmen
		TY INFORMATION (OPTI		
The local official who is authorized by and G of this Elevation Certificate. Co	law or ordinance to administer the con emplete the applicable item(s) and sign	nmunity's floodplain managem below. Check the measurem	ent ordinance can co ent used in Items G	omplete Sections A, B, C (or E), B and G9.
G1. The information in Section (C was taken from other documentation fy elevation information. (Indicate the	that has been signed and sea	led by a licensed sur	veyor, engineer, or architect who
	eted Section E for a building located in tems G4-G9) is provided for community			ued BFE) or Zone AO.
G4. Permit Number	G5. Date Permit Issued	G6. Date Cer	tificate Of Compliano	e/Occupancy Issued
G7. This permit has been issued for:	□ New Construction □ S	ubstantial Improvement		
G8. Elevation of as-built lowest floor			ters (PR) Datum	
G9. BFE or (in Zone AO) depth of flo	ooding at the building site:	feet	ters (PR) Datum	
G10. Community's design flood elevat	tion _	feet	ters (PR) Datum	
Local Official's Name		Title		
Community Name		Telephone		M=10.01=10.01=15
Signature		Date		
Comments				
51/2/2/33	THE PROPERTY OF STREET			Check here if attachmen

Building Photographs See Instructions for Item A6.


Building Street Address (including Apt., Unit, Suite, and/or Bldg. No.) or P.O. Route and Box No.	Policy Number
13651 W. Manville Rd.	1
City Tucson State AZ ZIP Code 85741	Company NAIC Number

If using the Elevation Certificate to obtain NFIP flood insurance, affix at least two building photographs below according to the instructions for Item A6. Identify all photographs with: date taken; "Front View" and "Rear View"; and, if required, "Right Side View" and "Left Side View." If submitting more photographs than will fit on this page, use the Continuation Page on the





Left Side View



Building Photographs Continuation Page


	For Insurance Company Use:
Building Street Address (including Apt., Unit, Suite, and/or Bldg. No.) or P.O. Route and Box No. 13651 W. Manville Rd.	Policy Number
City Tucson State AZ ZIP Code 85741	Company NAIC Number

If submitting more photographs than will fit on the preceding page, affix the additional photographs below. Identify all photographs with: date taken; "Front View" and "Rear View"; and, if required, "Right Side View" and "Left Side View."





Right Side View



South Vent - Addition



West Vents - Addition

