

Department of Transportation Office of the Secretary Office of the Assistant Secretary for Research and Technology (OST-R)

## **U.S. Dept. of Transportation Update**

## **CGSIC Plenary**

September 21, 2021

# **Assured PNT: Embrace PTA Principle**

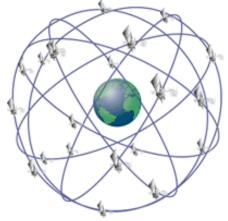
- Protect
  - Ensure performance monitoring of space-based civil PNT services
  - Facilitate international coordination for development of monitoring standards
  - Implement interference monitoring capabilities to identify, locate, and attribute PNT threats
  - Prevention of harmful interference
- Toughen
  - Authenticate signals and harden user equipment (receiver/antenna/algorithms)
- Augment
  - Implement and utilize GPS augmentations and Complementary PNT services

# **SPD-7 Implementation Plan - DOT Responsibilities**

DOT is the lead department for civil PNT, and is responsible for coordinating, defining, and validating requirements for civil applications. DOT represents all civil departments and agencies in GPS development, acquisition, management, and operations.

To implement SPD-7, DOT responsibilities are grouped under the following categories:

- Space-Based PNT Requirements for Civil Applications
- Space-Based PNT Management and Modernization for Civil Applications
- Performance Monitoring and Interference Detection for Civil Space-Based PNT Services
- PNT Resiliency
- Space-Based PNT Data and Signal Authentication
- International Engagement



# **Executive Order 13905**

- Engage Public and Private Sectors to identify and promote the responsible use of PNT services.
  - It is the policy of the United States to ensure that disruption or manipulation of PNT services does not undermine the reliable and efficient functioning of its critical infrastructure.
  - The Federal Government must increase the Nation's awareness of the extent to which critical infrastructure depends on, or is enhanced by, PNT services, and it must ensure critical infrastructure can withstand disruption or manipulation of PNT services.
  - To this end, the Federal Government shall engage the public and private sectors to identify and promote the responsible use of PNT services.



# **EO 13905 Implementation – DOT Activities**

#### **Planned Activities:**

- a. PNT Profile tailoring for transportation applications
- b. PNT vulnerability assessment and testing
- c. Development of form/fit/function requirements on Ready Reserve Fleet (MARAD) PNT sensor suite based on results based on the DOT Pilot Program
- d. Implementation of the goals and objectives of the OSTP R&D Plan for PNT Resilience

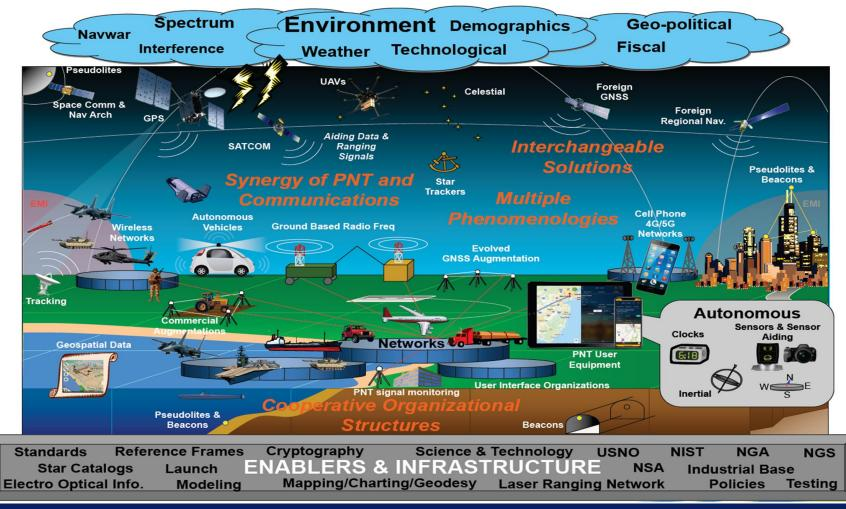
# National R&D Plan for PNT Resilience

			DHS	DOC/NIST	DOC/NOAA	DOI/USGS	DOT	NASA
ize		Characterize PNT system requirements	٠		٠	•	٠	٠
acter	del	Improve test capabilities and test protocols for assessing equipment and services			٠	٠	٠	٠
aracte and	Mo	Conduct modeling, simulation, and testing to assess vulnerabilities	٠			•	٠	٠
÷		Develop tools to identify appropriate sources of PNT service based on functional requirements				•	•	٠
		Improve PNT holdover capabilities		٠	٠	٠	٠	٠
ş_	P	Develop and improve external sources of additional PNT services	•	•	٠	•	•	٠
Improviation	bai	Establish calibration and traceability techniques		•	٠	•		
<u>=</u>	ā	Improve and expand disruption detection tools and mitigation methods	•		•		•	•
		Prototype and demonstrate new PNT services	•	٠			•	٠
		Determine concepts and techniques for securely integrating multiple sources of PNT service	٠	٠			٠	٠
_ ate	δ	Common hardware platforms	•				•	٠
ntegrate and	pla	Common hardware platforms Develop resilient PNT system architectures	•	•		٠	•	•
5		Investigate operating internal sources as primary sources of PNT service	•	•	٠		•	٠
		Develop cybersecurity standards, best practices, and other guidance	•	•		•	•	٠

National R&D Plan for PNT Resilience Issued By OSTP on January 20, 2021: Presents a national plan of research and development to improve the resilience of positioning, navigation, and timing services and the critical infrastructure that depends on such services.

#### **National R&D Plan for PNT Resilience**

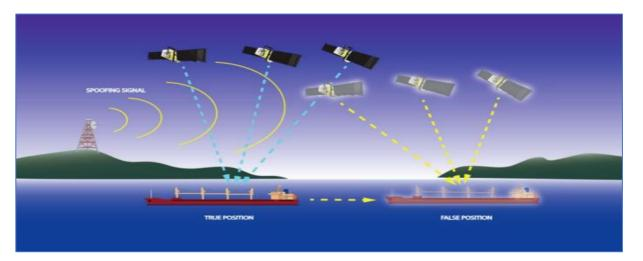
#### **National PNT Architecture**



U.S. Department of Transportation

# **DOT Pilot Program Overview**

- Focus on addressing GPS jamming and spoofing impacting maritime vessels:
  - Conduct stakeholder engagement
  - Evaluate Complementary PNT technologies suitable for the maritime environment
  - Develop a jamming and spoofing detection capability



 Results will provide insights to support the development of PNT profiles for maritime applications, as well as to inform additional PNT R&D

# **GPS Jamming and Spoofing in the Maritime Environment**

- DOT public workshop held December 3, 2020
- 426 Registrants
- USG Briefers: NSC, OST-R, MARAD, USCG, Volpe Center
- Industry Briefers: Maersk, APL Maritime, RNT Foundation
  - Operational experience/impacts from GPS jamming and spoofing

#### Presentations available at:

<u>https://www.transportation.gov/pnt/agenda-virtual-workshop-gps-jamming-and-spoofing-maritime-environment</u>

Results and lessons learned may benefit PNT resiliency for other modes of transportation (aviation, rail, vehicles, and pipeline)

## **GPS Backup/Complementary PNT Demonstration**



- Awarded 11 PNT technology vendor demonstration contracts on rapid acquisition purchase orders through OST-R/Volpe Center
  - Technologies included: Terrestrial RF, Low Earth Orbit, Fiber Optic, and Map Match
- Executed three field campaigns, technology demonstration, and analysis and assessment of data
- Report to Congress submitted on January 15, 2021 (along with NTRSA Report)

## **PNT Technology Vendor Participation**

Vendor	PMTEchnology		Denosie	ne spicoud	an inning	state Bas	Prent Ining Presences	aton Offset	utoot with hold	soot state made	or Positioning	Positioning
Vendor	Technology	Site			ning Scenar					g Scenarios		
Echo Ridge LLC	LEO commercial S-band (2483.5 - 2500 MHz)	LaRC					N/A		х			
Hellen Systems, LLC	eLORAN terrestrial RF (90-110 kHz)	JBCC	х			х	x					
NextNav LLC	UHF terrestrial RF (920 - 928 MHz)	LaRC	х	х	x	х	N/A	х	x	x	x	
OPNT B.V.	fiber optic time service (white rabbit PTP)	LaRC	х				N/A					
PhasorLab Inc.	802.11 terrestrial RF (2.4 GHz)	JBCC	х	x	x		N/A	х	x		x	
Satelles, Inc.	LEO commercial L-band (1616 - 1626.5 MHz)	JBCC	х	х	x	х	N/A		х			
Serco Inc.	R-mode terrestrial RF (283.5 - 325 KHz)	JBCC					N/A	Х	x			
Seven Solutions S.L.	fiber optic time transfer (white rabbit PTP)	LaRC	х				N/A					
kyhook Wireless, Inc.	802.11 terrestrial RF (900 MHz, 2.4 & 5 GHz)	LaRC					N/A	х	x	x	x	
TRX Systems, Inc.	UWB & IMU map matching (3.1 - 5 GHz)	LaRC					N/A	Х*	x	x		
UrsaNav Inc.	eLORAN terrestrial RF (90 - 110 kHz)	JBCC	х		х	х	x					
GPS (SPS PS)	MEO government L-band (1575, 1227, 1176 MHz)	All	х	х			x	х	x		x	

\*static holds only

Key: M/A Technology incompatible with scenario definition

#### **Government Host Platforms, 2D and 3D**



## Fourteen Measures of Effectiveness (MoEs): 1-9: More Quantitative Capabilities

- I. Technical Readiness: System (TRL 6-9)
- 2. Technical Readiness User Equipment (TRL 6-9)
- 3. Timing and Positioning Accuracy (meters, nanoseconds)
  - Largest 95% bound across the runs in a scenario
- 4. Spectrum Protection (protected, owned, leased, shared)
- 5. Service Deployment Effort (low, medium, high)
- 6. Service Coverage per Infrastructure
  - Count, e.g. number of transmitters, per unit coverage area

- 7. Service Synchronization (UTC, cascade, selfsynchronizing)
  - Timing: UTC, cascade, self-synch
- 8. PNT Signal Robustness (strong, weak)
  - Emitted power limits, propagation loss, environments
- 9. Service Resilience (fail-safe, -over, -soft, -hard)
  - System response to changing or off-nominal operating conditions

## Fourteen Measures of Effectiveness (MoEs): 10-14: More Qualitative Capabilities

- PNT Distribution Mode (terrestrial RF, orbital RF, fiber, database)
  - Basic indicator/qualifier on information security
- II. Interoperability (high, low)
  - Common platform, in-band/out-of-band, layered components
  - Compatibility with GPS user equipment
- 12. PNT Information Security (low, medium, high)
  - Authentication, encryption, open
  - Broadcast, point-to-point, controlled access, monitoring

13. Time to Implement Service (short, medium, long)

- Infrastructure, standards, equipage
- 14. System/Service Longevity (short, medium, long)
  - Operational life of infrastructure
  - Compatibility with other PNT services & standards
  - Spectrum policy stability

# **PNT Technology Timing and Positioning Accuracy**

		Tir	ning Scenar	ios			Positionin	g Scenarios				
Vendor	72-Hr Bench Static Timing	Static Outdoor Timing	Static Indoor Timing	Static Basement Timing	Reference Station Offset (eLORAN Timing)	Dynamic Outdoor Positioning with Holds	Static Outdoor Positioning	Static Indoor Positioning	Airborne 3D Positioning			
Echo Ridge					N/A		333.2			Rubric:		
Hellen Sys	114.9			DNC	3.4					positioning:	max 95%{rı	ıns} (m)
NextNav	23.1	7.1	5.8	17.5	N/A	15.6	6.7	8.9	3.8	1.0		
OPNT*	0.2				N/A					to		
PhasorLab	9.4	17.4	18.7		N/A	11.7	7.4		8.6	10		
Satelles	75.5	75.0	9.0	117.0	N/A		9.0			350		
Serco					N/A	DNQ	39.4			timing:	max 95%{rı	ıns} (ns)
Seven Soln*	0.1				N/A					0.1		
Skyhook					N/A	7.6	1.8	23.5	14.6	to		
TRX					N/A	9.7	6.2	9.8		to		
UrsaNav	80.1		57.4	DNC	9.7					120		
GPS (SPS PS)	30	30			30	5	5		7			

\*1 pps from USG at measurement node

# **Observations from the FY18 NDAA PNT Demonstration**

- FY'18 NDAA GPS Backup and Complementary PNT Demonstration results indicate there are suitable and mature private-sector PNT technologies that have the potential to meet a diversity of application-specific needs.
- The FY'18 NDAA demonstration was designed to showcase technologies in the "best light" possible
  - Complementary PNT technologies were not stress-tested.
- The transportation sector has some of the most stringent PNT performance requirements in terms of accuracy, integrity, availability, and reliability.
  - Not all safety-critical transportation requirements may be met by market-based business models for PNT technologies.
- Private-sector Complementary PNT technologies do not currently have the level of open specifications and standards that have made GPS such a critical and widely adopted service.
  - A similar level of standards, resiliency and vulnerability testing, and performance monitoring must be developed for these technologies.

# **Complementary PNT: Recommended Next Steps**

- 1. Safety-critical PNT requirements and standards development for transportation services
- 2. PNT vulnerability and performance testing framework for demonstrated and suitable complementary technologies
  - Procedures, facilities, and platforms for testing PNT performance and resilience to threats
  - Certification protocols for safety-critical PNT functions
- 3. PNT performance monitoring capabilities to ensure operational PNT services provide resilience and achieve safety-critical standards for transportation and critical infrastructure applications

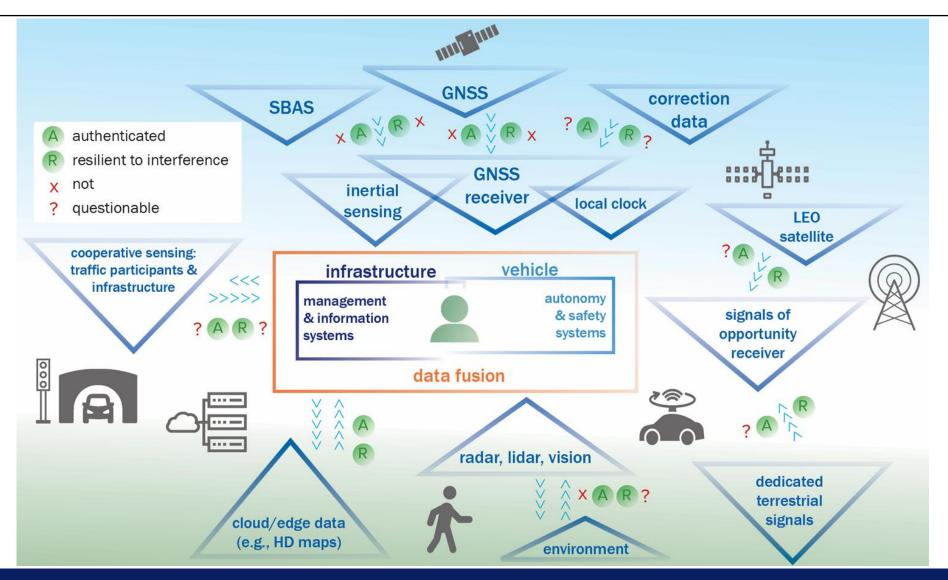
# <u>Center of Automated Vehicles Research with Multimodal AssurEd Navigation (CARMEN) – Initiated Fall 2020</u>

- Research Activities
  - Generate and analyze a set of realistic PNT threat scenarios
  - Develop risk mitigation strategies for Highly Automated Transportation System (HATS)
  - Craft standards and guidelines for cyber resilient PNT systems
  - Validate in real-world jammed and spoofed environments
- Education & Workforce Development
  - Curricula, senior design projects, and K-12 outreach
  - Exchange program and connecting students with industry
- Technology Transfer & Collaboration
  - Industry Advisory Board: 35+ stakeholders
  - Bi-annual symposium





## **CARMEN University Transportation Center Vision**



U.S. Department of Transportation

# **DOT Focus on PNT for Highly Automated Systems**

#### **PNT for Automated Vehicles (AV): ITS Joint Program Office**

- AV use cases / scenarios
- Determine PNT requirements for AV operations
- Assess GNSS and other candidate sensor technologies
- Analyze PNT performance of individual sensors
- Determine navigation performance enhancements achieved by sensor fusion

#### DOT University Transportation Center: Highly Automated Transportation System Research

- Vulnerability cataloging and test threat vector development
- Resiliency testing
- Standards, Guidelines, and Best-practices for cyber resiliency

#### **OST-R Highly Automated System Safety Center of Excellence**

• Resilient PNT Services for Highly Automated Safety Systems

# **Resource Implications for DOT**

Areas of Significant Increase in Level of Effort or New Responsibility:

- GNSS Performance Monitoring
- Space-Based PNT Interference Detection, Monitoring, Location, and Attribution
- GPS Signal and Data Authentication
- EO 13905 Implementation
- Implementation of Complementary PNT Demonstration Recommendations

\$17M Increase Requested Through OST-R Input into FY'22 President's Budget Request (Released May 28, 2021)

#### **Questions?**

