UNDERSTANDING RF PROPAGATION

BY TIM KUHLMAN, PE

KD7RUS



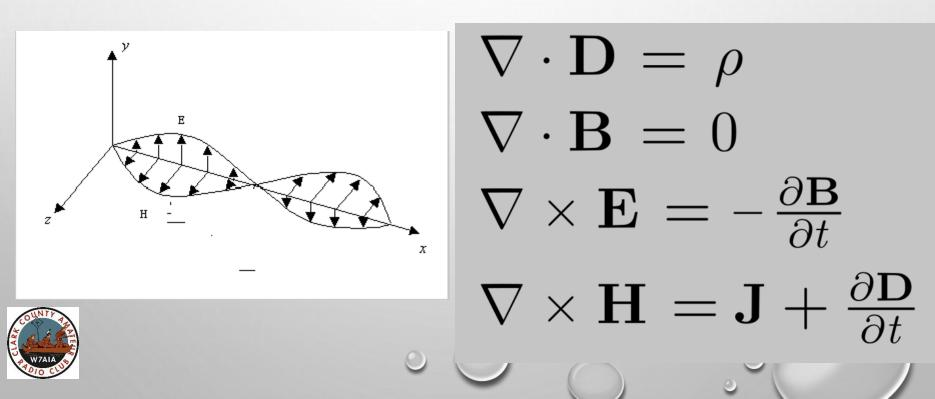
RF PROPAGATION

- WHAT IS RF PROPAGATION?
- WHAT ARE THE DIFFERENT TYPES OF PROPAGATION?
- HOW DOES OUR ENVIRONMENT AFFECT PROPAGATION?
- HOW TO PREDICT PROPAGATION
- WHAT ARE RADIO SIGNALS AND HOW THEY REACT? \bigcirc



WHAT IS RF PROPAGATION?

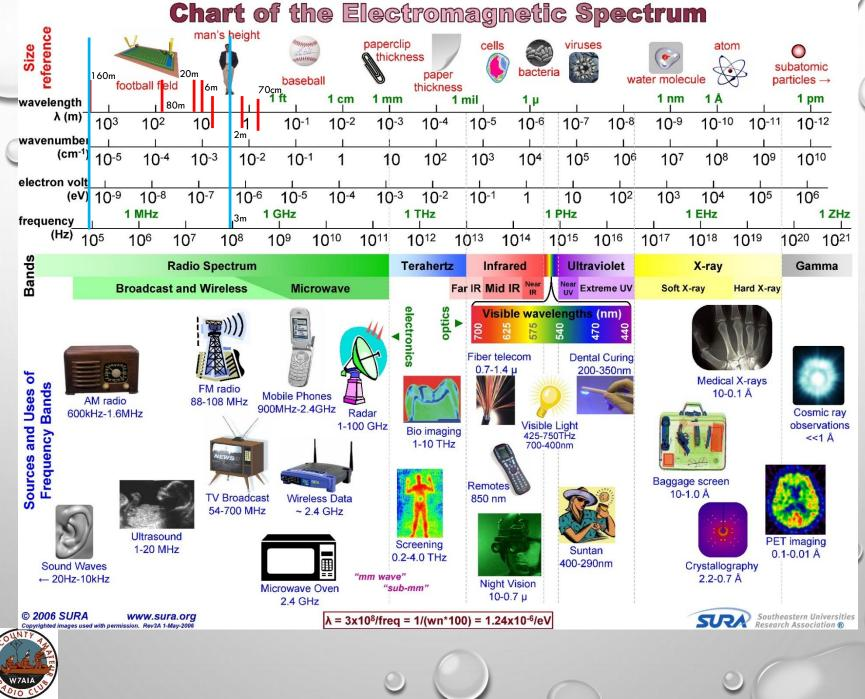
- IT IS THE MEANS IN WHICH RADIO SIGNALS TRAVEL.
- RADIO SIGNALS ARE ELECTROMAGNETIC WAVES. THEY WERE STUDIED AND QUANTIFIED MY JAMES MAXWELL IN A SET OF EQUATIONS NAMED AFTER HIM.

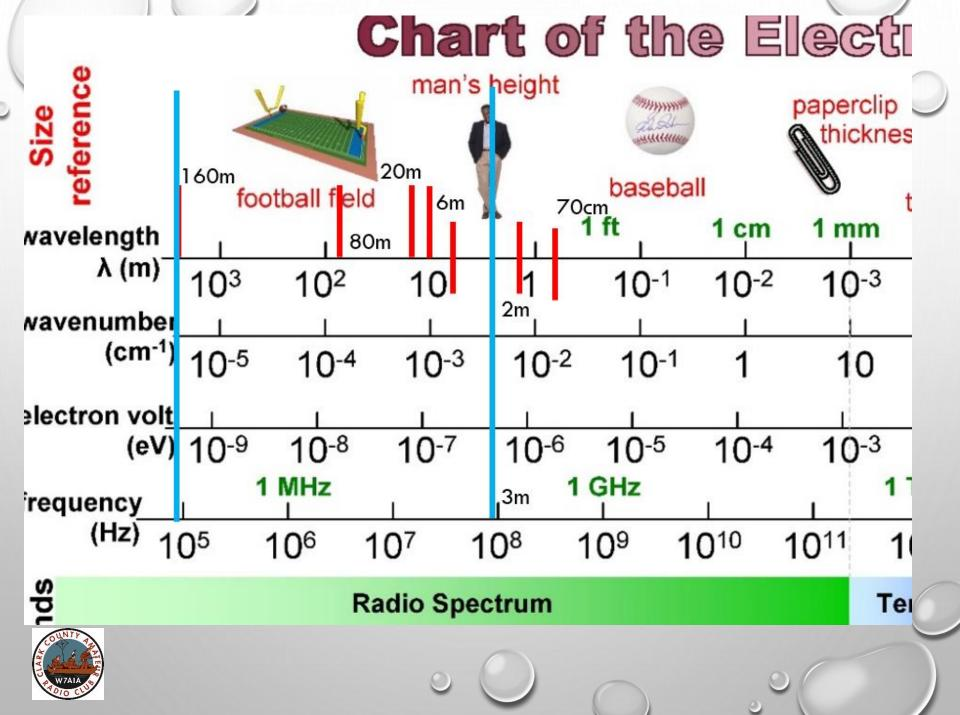


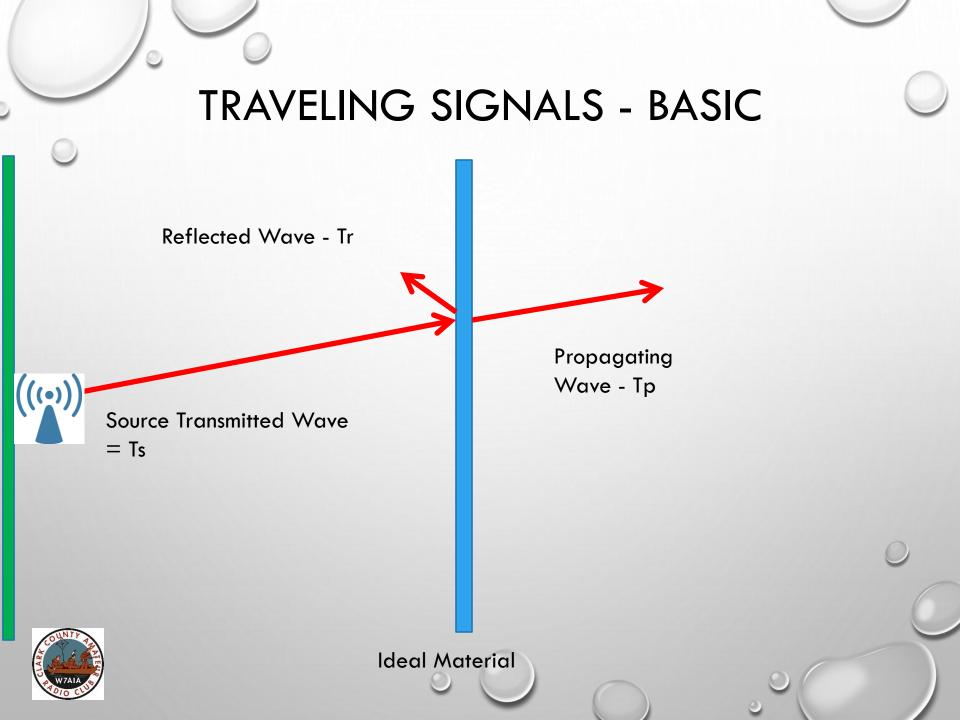
WHAT IS RF PROPAGATION?

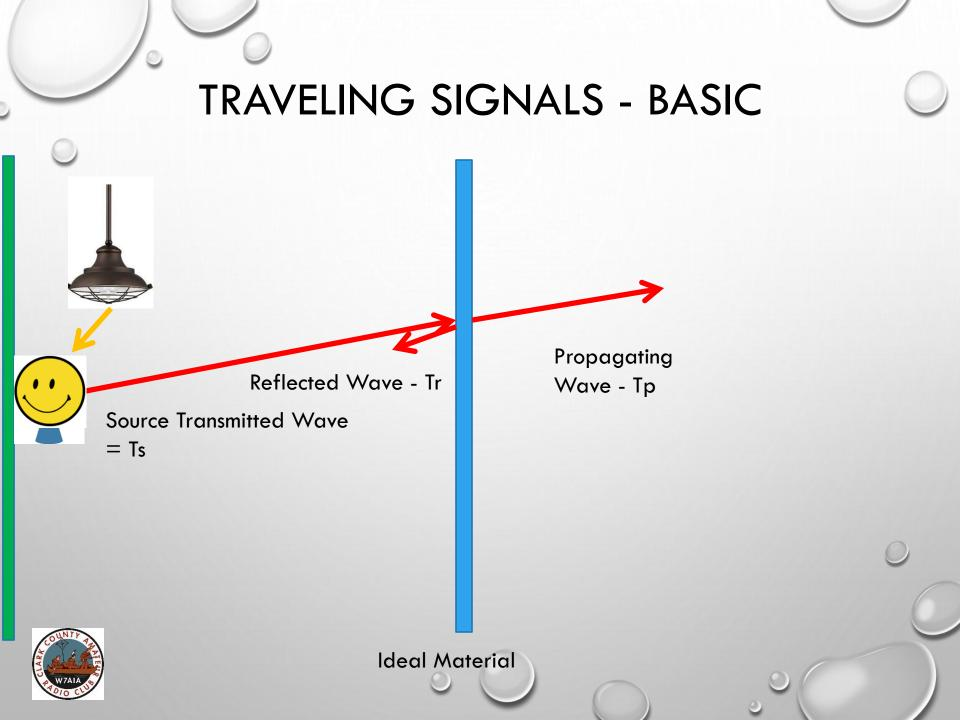
- EXPERIMENTS RELATING TO THE WORK OF MAXWELL WERE PERFORMED BY HEINRICH HERTZ.
- THE RESEARCH OF BOTH MEN, AND OTHER SCIENTIST SHOWED A RELATIONSHIP BETWEEN THE ELECTRIC FIELD AND MAGNETIC FIELD OF A RADIO WAVE AS IT TRAVELS.
- AS A WAVE TRAVELS, IT WANTS TO TRAVEL IN A STRAIGHT LINE AND WILL BE:
 - CONDUCTED
 - ATTENUATED (ABSORBED, SCATTERED)
 - REFLECTED
 - REFRACTED

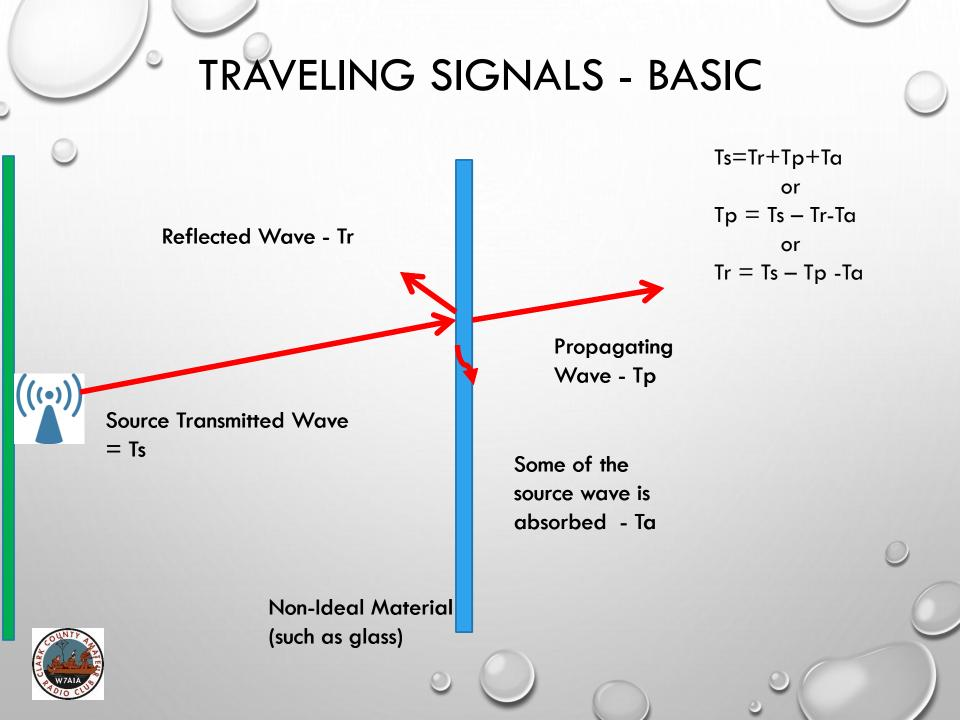


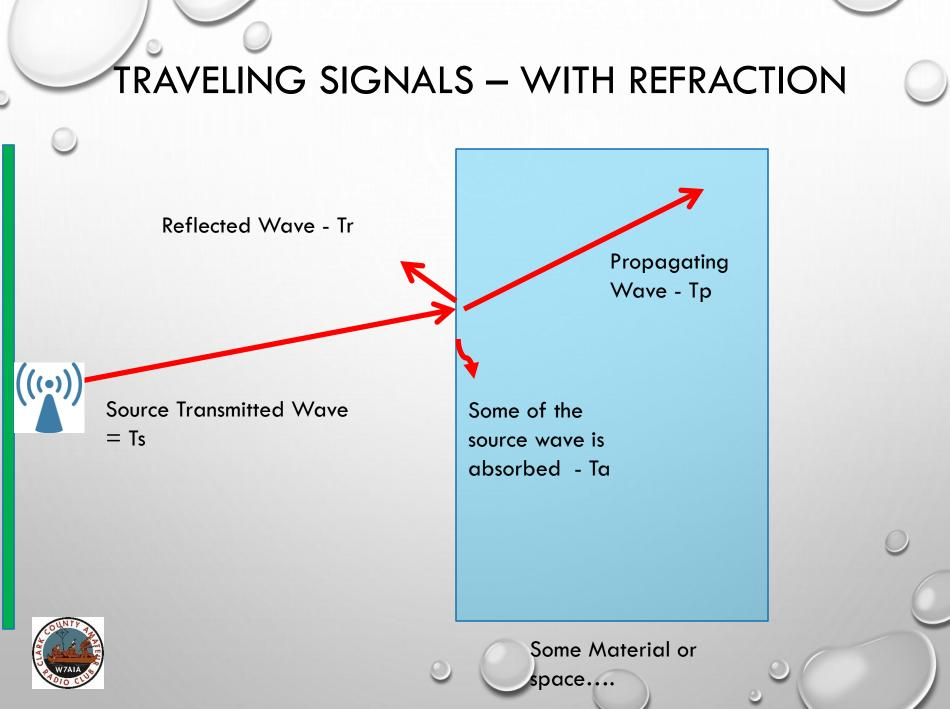


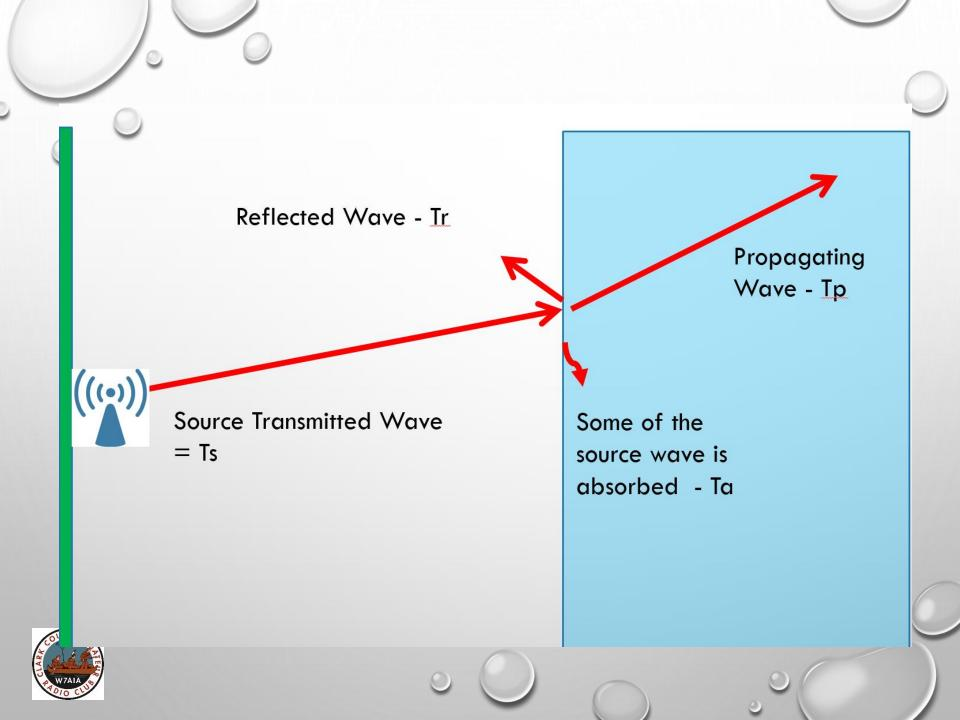


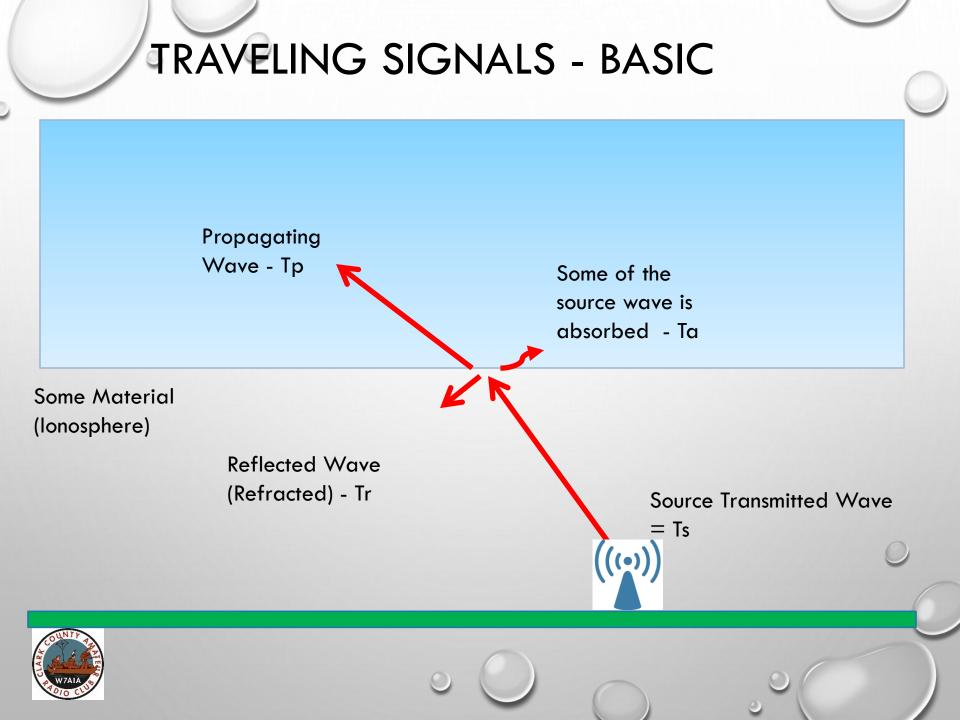


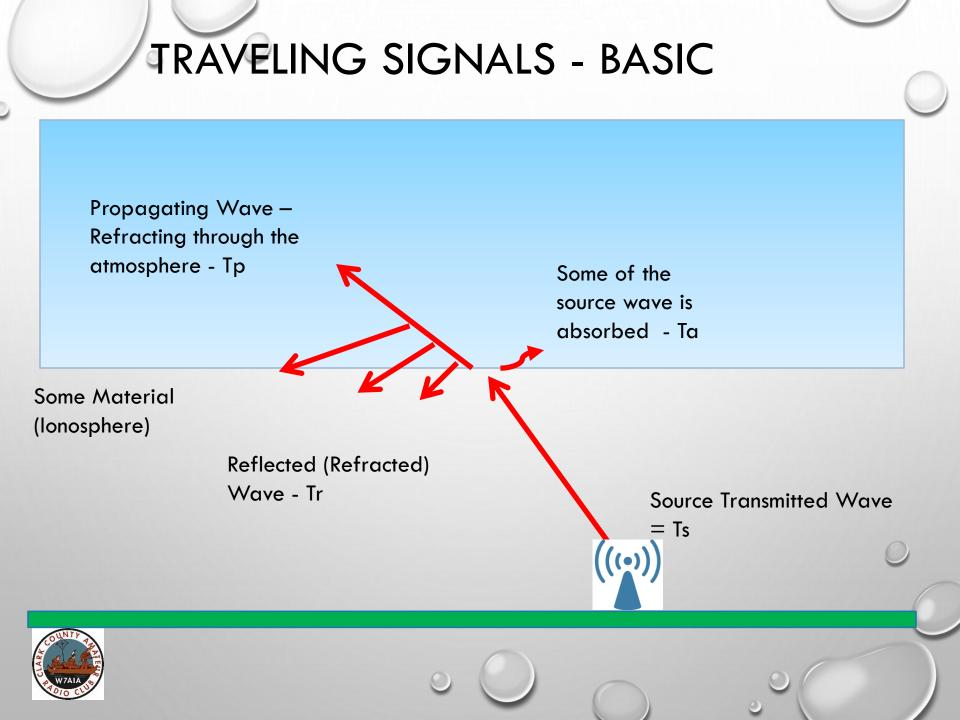




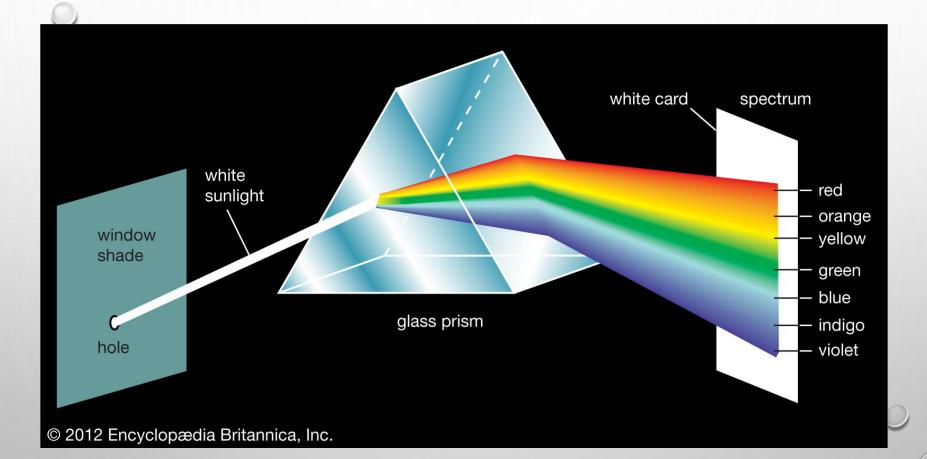




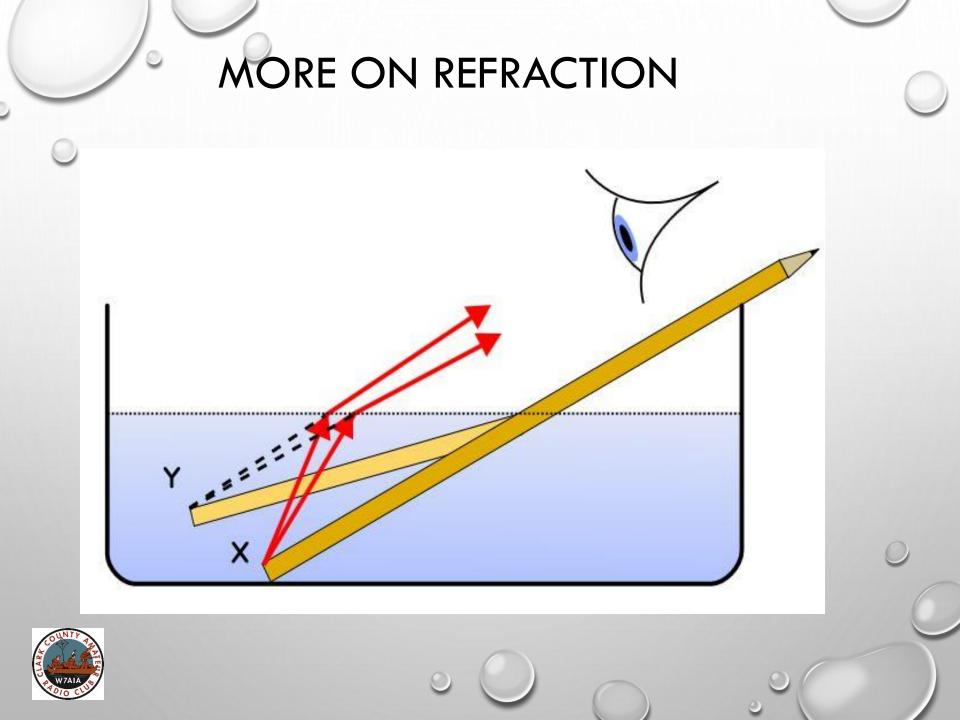




MORE ON REFRACTION







• FREE SPACE -

- THIS IS THE IDEAL MODE OF WAVE PROPAGATION. THERE IS NOTHING TO GET IN THE WAY OR TO INTERACT WITH THE SIGNAL. IN REALITY, THIS RARELY EVER OCCURS.
- THE BEST ENVIRONMENT TO TEST THIS IS IN OUTER SPACE, OUTSIDE OUR SOLAR SYSTEM. ON EARTH, IN AN ANECHOIC CHAMBER.
- FREE SPACE AND OPEN SPACE ARE FORMS OF "DIRECT WAVE" PROPAGATION.

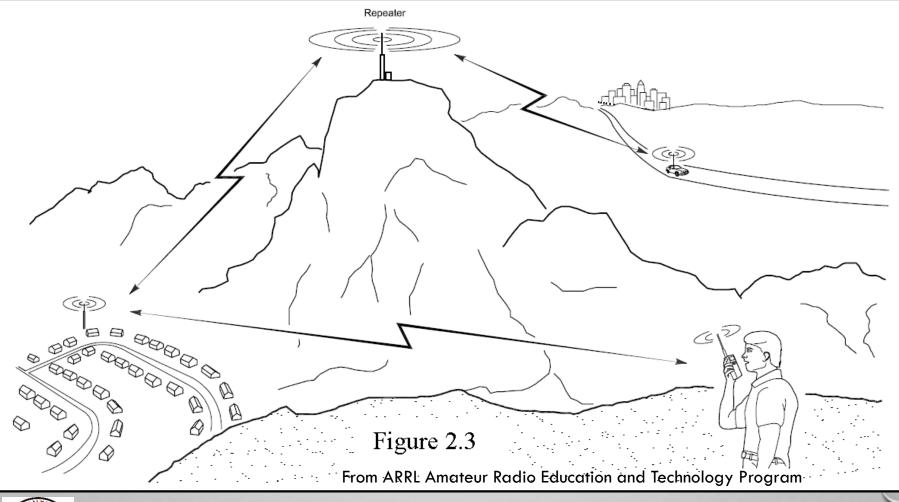


• OPEN SPACE

- SIMILAR TO FREE SPACE EXCEPT THERE ARE OBSTACLES SUCH AS BUILDINGS, TREES, HILLS, PEOPLE....
- BUILDINGS AND HILLS CAN CAUSE SIGNALS TO BE REFLECTED OR ABSORBED DEPENDING ON THE FREQUENCY. A PHENOMENON CALLED KNIFE EDGE REFRACTION CAN DIFFRACT A SIGNAL AROUND A CORNER.
- TREES, HILLS AND PEOPLE CAN ABSORB SIGNALS.
- THESE PROPERTIES ARE MOST LIKELY TO BE OBSERVED AT VHF FREQUENCIES (50 MHZ) AND HIGHER.
- REFLECTED SIGNALS CAN CAUSE A RECEIVER TO SEE MULTIPLE SIGNALS OF
 THE SAME TRANSMISSION (MULTIPATH).



• OPEN SPACE





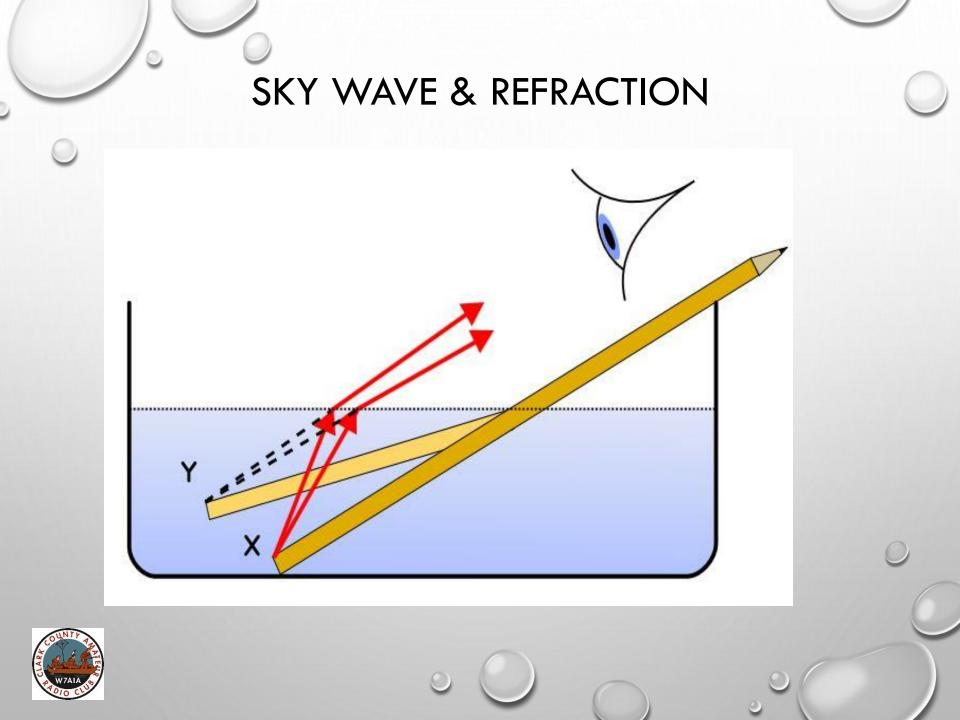
- GROUND WAVE
 - GROUND WAVE PROPAGATION OCCURS AT LOW FREQUENCIES. TYPICALLY 4 MHZ AND BELOW. (THINK 80M, 160M BANDS AND AM BROADCAST).
 - IN GROUND WAVE PROPAGATION, THE MAGNETIC FIELD OF THE RF SIGNAL COUPLES WITH THE EARTH. A VERTICALLY POLARIZED ANTENNA WORKS WELL FOR THIS TYPE OF PROPAGATION.
 - OFTEN GROUND WAVE PROPAGATION IS CONFUSED FOR OPEN SPACE (DIRECT WAVE) PROPAGATION.



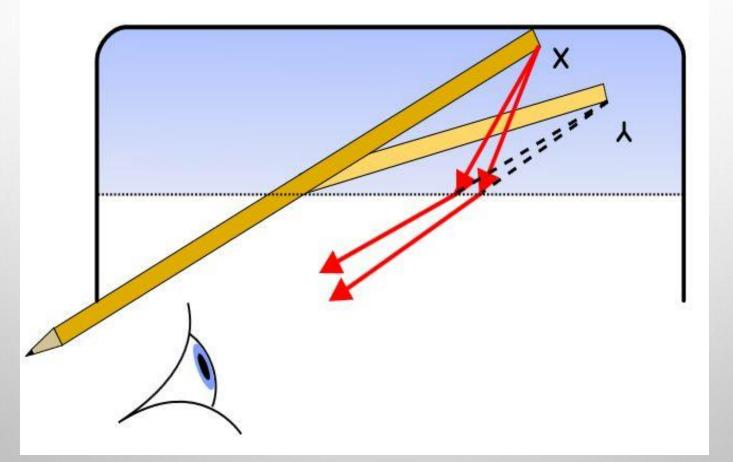
SKY WAVE

- RADIO SIGNALS ARE REFRACTED OR REFLECTED OFF OF THE EARTHS UPPER ATMOSPHERE – THE IONOSPHERE.
- BY BOUNCING A SIGNAL OFF THE IONOSPHERE, RADIO SIGNALS CAN TRAVEL GREAT DISTANCES.
- THE SUNS RADIATION ACTS DIRECTLY ON THE ATMOSPHERE TO IONIZE GAS
 PARTICLES.
- THE HIGHER THE IONIZATION, THE MORE RADIO SIGNAL REFLECTION.
- THE SUNS AFFECT ON THE ATMOSPHERE CHANGES BASED ON THE TIME OF DAY AND THE SOLAR ACTIVITY AS INDICATED BY THE SUN SPOTS.







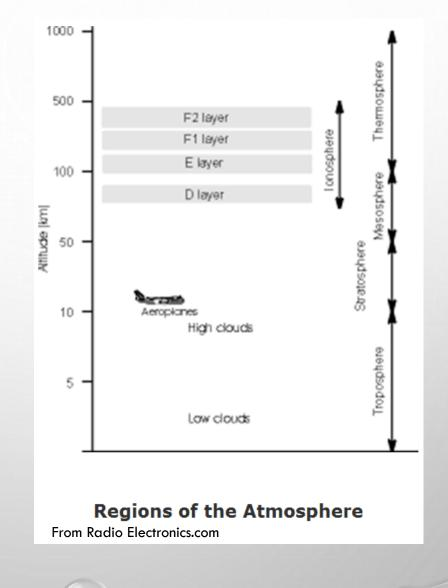




THE ATMOSPHERE

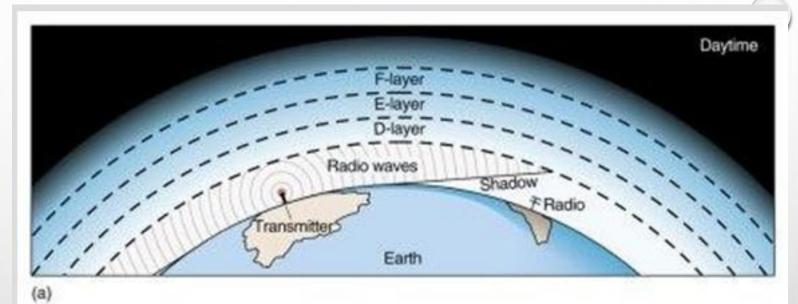
F1 and F2 Layers combine at night to form 1 layer.

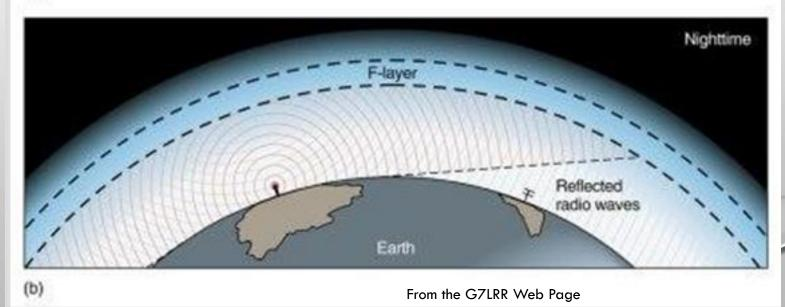
D Layer exists during the day.





THE ATMOSPHERE

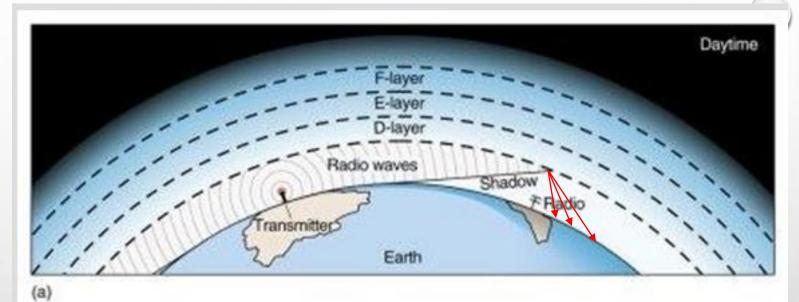


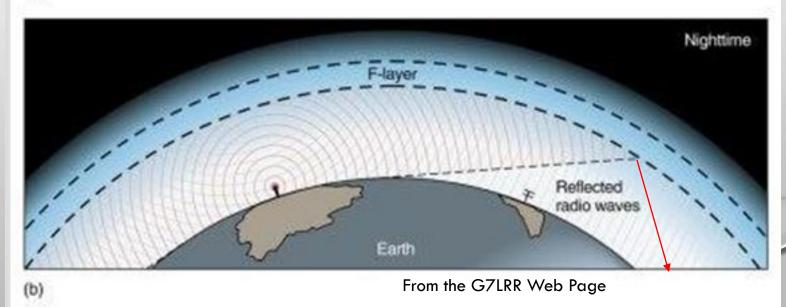


9



THE ATMOSPHERE





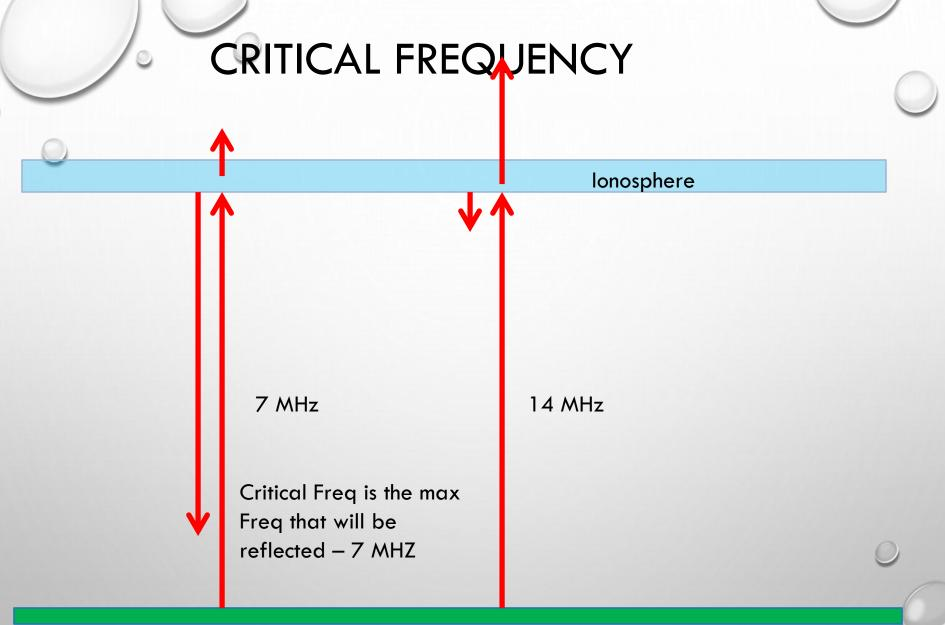




SKY WAVES

- AS THE CHARGED PARTICLES OF THE IONOSPHERE INCREASES, THE AMOUNT OF RF REFLECTION (REFRACTION) ALSO INCREASES.
- THIS IS CALLED THE <u>CRITICAL FREQUENCY</u> AND IS MEASURED BY LOOKING AT THE HIGHEST FREQUENCY THAT CAN BOUNCE OFF THE ATMOSPHERE.



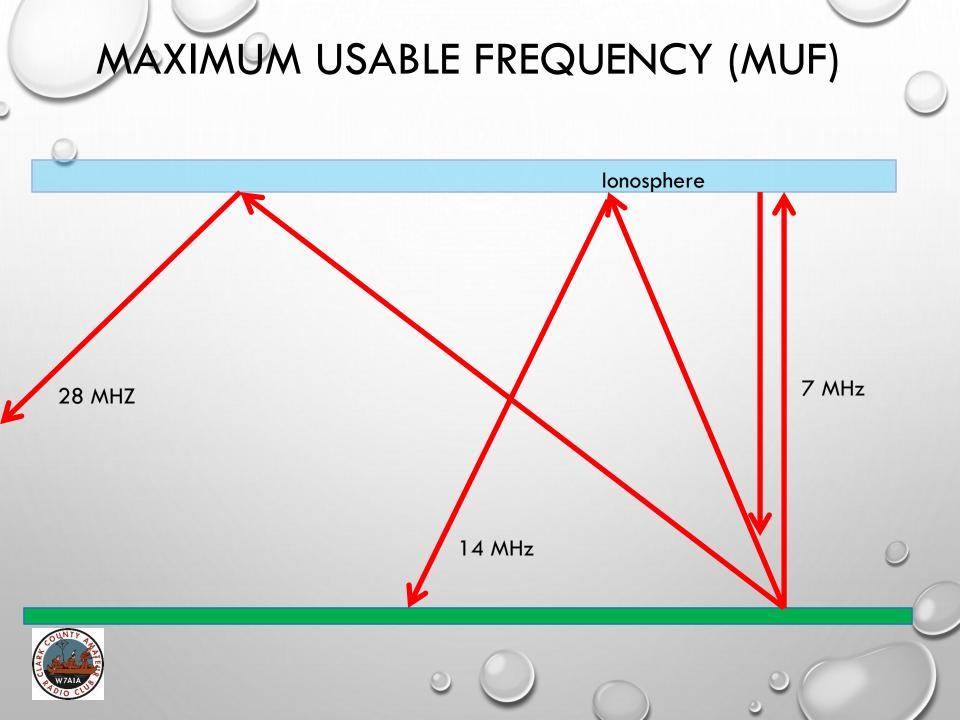




SKY WAVES

- THE CRITICAL FREQUENCY IS MEASURED WITH A VERTICAL SIGNAL, A SIGNAL POINT STRAIGHT UP. (THINK NVIS ANTENNA.)
- THE UPPER LIMIT OF FREQUENCY THAT CAN BE REFLECTED CAN BE INCREASED BY CHANGING THE ANGLE THAT IT HITS THE IONOSPHERE.
 - (SNELL'S LAW)
- THE SHARPER THE ANGLE, THE HIGHER THE FREQUENCY UNTIL THE MAXIMUM USEABLE FREQUENCY (MUF) IS ACHIEVED.



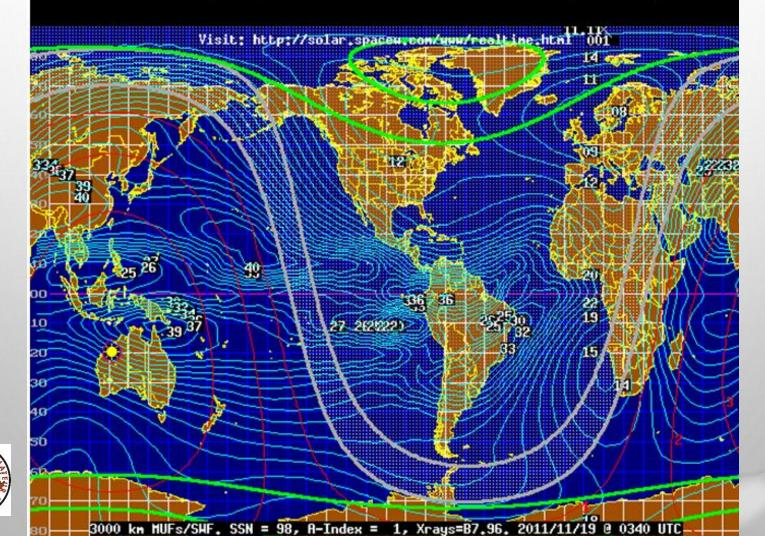


MUF MAP - www.spacew.com/www/realtime.php

NEW Proplab-Pro Version 3.0

http://www.spacew.com/proplab

Full Windows compatibility and more horse-power under the hood than you can imagine!



FOLLOW THE RULES OF THE PROPAGATION SUMMARY.

- HIGHER FREQUENCIES DURING THE DAY, 14MHZ 29 MHZ.
- LOWER FREQUENCIES AT NIGHT. 1.6MHZ TO 14 MHZ
- DURING THE SOLAR MINIMUM, POOR PROPAGATION ON 10 MHZ AND HIGHER, GOOD LOW FREQUENCY AT NIGHT DUE TO LESS ATMOSPHERIC NOISE.
- DURING THE SOLAR MAXIMUM, GOOD PROPAGATION ON 14 MHZ AND HIGHER EVEN INTO THE EVENING. POOR LOW FREQUENCY DUE TO HIGHER ATMOSPHERIC NOISE.



- MUF FORECAST
- MONITOR THE SOLAR INDEX
 - HTTP://WWW.WM7D.NET/HAMRADIO/SOLAR/INDEX.SHTML
 - <u>HTTP://WWW.ANZADX.NET/</u>
 - <u>WWW.ARRL.ORG</u> K7RA SOLAR UPDATE
 - SOLAR FLUX INDEX OF 70 IS LOW = POOR DX
 - SOLAR FLUX OF 110 IS MODERATE = GOOD DX
 - SOLAR FLUX OF 150 IS HIGH = GREAT DX
- LISTEN TO HF BANDS
- LISTEN TO WWV
- POOR DX DOES NOT MEAN NO DX. WEAK SIGNAL MODES CAN PROVIDE A LOT OF DX FUN.



LISTEN TO BEACONS SUCH AS

• <u>HTTP://WWW.NCDXF.ORG/BEACON/BEACONSCHEDULE.HTML</u> NCDXF/IARU Beacon Transmission Schedule

Each beacon transmits every three minutes, day and night. This table gives the minute and second of the start of the first transmission within the hour for each beacon on each frequency. A transmission consists of the callsign of the beacon sent at 22 words per minute followed by four one-second dashes. The callsign and the first dash are sent at 100 watts. The remaining dashes are sent at 10 watts, 1 watt and 100 milliwatts.

Search the DX Summit Database for recent reception reports by callsign.

Call		Location	14.100	18.110	21.150	24.930	28.200	Operator	Status
4U1UN	4 6	United Nations	00:00	00:10	00:20	00:30	00:40	UNRC	OFF ³
VE8AT	∢ ⊬	Canada	00:10	00:20	00:30	00:40	00:50	RAC/NARC	OK1
W6WX	∢ ⊬	United States	00:20	00:30	00:40	00:50	01:00	NCDXF	ОК
KH6WO	4 K	Hawaii	00:30	00:40	00:50	01:00	01:10	KH6BYU	ON
ZL6B	∢ ⊮	New Zealand	00:40	00:50	01:00	01:10	01:20	NZART	ОК
VK6RBP	∢ ⊬	Australia	00:50	01:00	01:10	01:20	01:30	WIA	OFF ⁴

If you can hear a beacon now, send a report to DX Summit.

SPOTTING NETWORKS - <u>HTTP://WWW.DXSCAPE.COM</u>



Index

Selectable multiple DX Cluster | Data Base Search

[DX] WW25 | WW500 | JA25 | JA500 | US25 | US500 | For Mobile Phone [IOTA] WW25 | WW500 | JA25 | JA500 [Digital] WW | JA | US [TopTen] [BAND Repot] DX-JA | IOTA-JA [OTHERS] SOLAR | COMPACT WINDOW | SEND SPOT [WW] All HF High WARC VHF Low DIGI IOTA 1.8 3.5 7 10 14 18 21 24 28 50 144 [JA] All HF High WARC VHF Low DIGI IOTA 1.8 3.5 7 10 14 18 21 24 28 50 144 [US] All HF High WARC VHF Low DIGI IOTA 1.8 3.5 7 10 14 18 21 24 28 50 144 [US] All HF High WARC VHF Low DIGI IOTA 1.8 3.5 7 10 14 18 21 24 28 50 144 [JAS] All HF High WARC VHF Low DIGI IOTA 1.8 3.5 7 10 14 18 21 24 28 50 144

[DX] [WW25] Last 25 spots from World Wide <refreshes every minute>

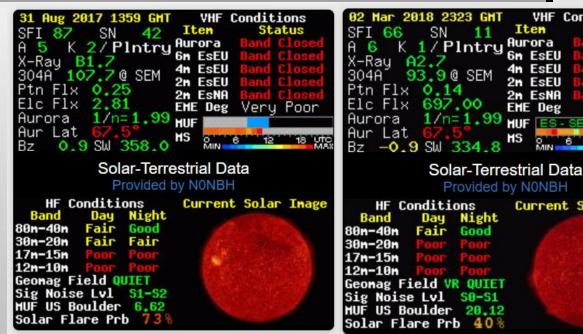
<u>9N7MD</u>	0528z	18103.6	RTTY via	IK2VUC	up	SP3RBG
RU2FZ	0528z	7006.7	FB IN AR.	CQCQ		W5TZC
VK7RST	0528z	50296.0	Beacon	.519		VK5AYD
JT1DA	0527z	28008.0				VK7ZE
XV2RZ	0527z	28001.9	cq cq qsx	up but	Lonely	UA4FCO
VK4KUS	0527z	14190.0	dreaming (of 59		VK2GJC



Solar-Terrestrial Data/Predictions at www.qrz.com						
11 Jun 2015 2120 GHT	Current Solar	Band	Day	Night		
SFI 137 SN 105		80n-40n	Fair	Good		
A 012 K 2		30n-20n	Good	Good		
XRY C2.3 304A 161.3		17n-15n	Good	Good		
Aur 1 Lat 67,5°		12n-10n	Fair	Poor		
Bz -0.0 SH 516.8	0	Geonag F.	ield 🛛	UIET		
PF 0.2 EF 4670.0		Sig Nois	e Lvl	S1-S2		
MUF Bdr 22,02 @ 2045		CHĒ (UTC				
EME Deg Good	NAL PROFESSION	(C) P Henr	man NO	NBH 2013		

SFI – Solar Flux Index A Index K Index Signal Noise Level **Geomagnetic Field**





VHF Conditions

Status

Iten

Aurora

6n EsEU

4n EsEU

2n EsNA

EME Deg

2n

HUF

HS

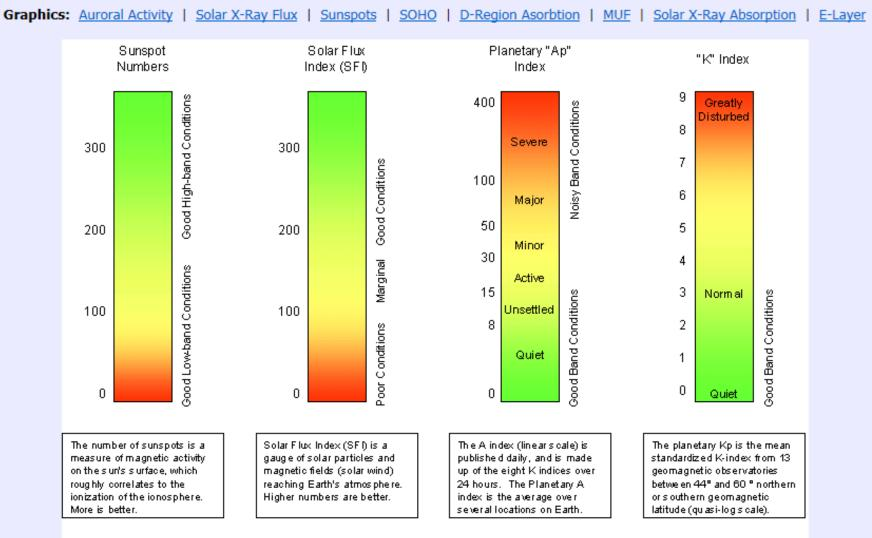
EsEU

P.AINI

6

Current Solar Image

N2LVI's Quick Guide to HF Propagation Using Solar Indices



Copyright © 2003 Pete Greene, N2LVI



ATMOSPHERIC DISTURBANCE





ATMOSPHERIC DISTURBANCE

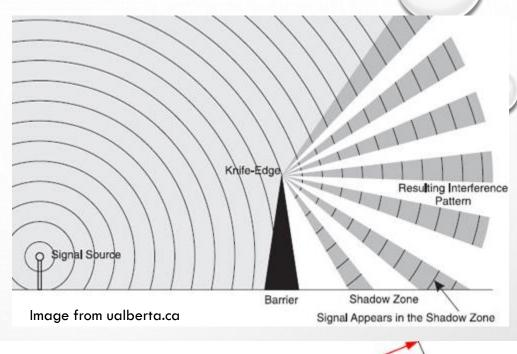


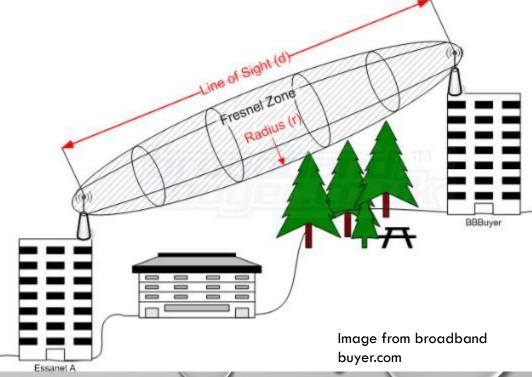


THE STRANGE

KNIFE EDGE
 DIFFRACTION

• FRESNEL ZONE



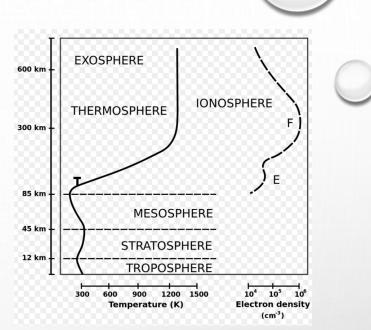


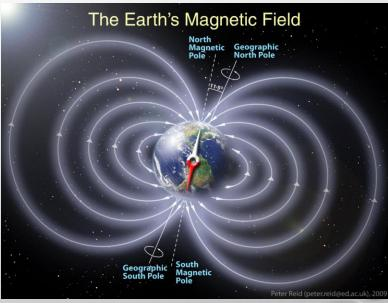
Fresnel Zone in Feet Link distance between antennas (d) in Miles Link frequency (f) in GHz

r = 72.05 x
$$\sqrt{\frac{d}{4f}} (Miles)$$

THE UNPREDICTABLE

- SPORADIC E
 - AFFECTS FREQUENCIES 28 MHZ TO 222 MHZ
 - MAY BE INTENSE FOR SHORT PERIODS
 - OFTEN MORE FREQUENT DURING THE SOLAR
 MINIMUM
- TROPOSPHERIC DUCTING
 - CAN OCCUR FROM CHANGES IN TEMPERATURE, HUMIDITY AND PRESSURE.
 - OCCURS WHEN REFRACTION IS SO GREAT RADIO WAVES ARE BENT BACK TO THE SURFACE.
- MAGNETOSPHERIC DUCTING
 - A STRANGE PHENOMENON WHERE RADIO SIGNALS ARE BELIEVE TO FOLLOW THE EARTHS MAGNETIC FIELD LINES.







THE END

- REFER TO THE ARRL HANDBOOK CHAPTER 21 FOR MORE INFORMATION
 ON PROPAGATION.
- REFER TO "RADIO PROPAGATION PRINCIPLES AND PRACTICE" BY IAN POOLE, G3YWX

• QUESTIONS???

• TIM KUHLMAN, KD7RUS KD7RUS@ARRL.NET

