## Uranium mineralization in the Guindani Canyon area of the northern Whetstone Mountains, Cochise County, Arizona

by

Russell M. Corn, Richard Ahern, and Jon Spencer

Arizona Geological Survey Contributed Report CR-08-B

version 1.0

June 2008

21 page text

Arizona Geological Survey 416 W. Congress St., #100, Tucson, Arizona 85701

The views and conclusions contained in this document are those of the authors and should not be interpreted as necessarily representing the official policies, either expressed or implied, of the Arizona Geological Survey.



### Arizona Geological Survey Contributed Report CR-08-B

# Proposed Mineral Withdrawal, Guindani Basin Area Northern Whetstone Mts., Cochise County, AZ Russell M. Corn (Registered Geologist)

The Coronado National Forest proposed a mineral withdrawal of approximately 2,600 acres covering all of the Guindani Basin drainage as shown on the attached copy of a topographic map. The proposed withdrawal includes virtually all of the Northern Whetstone Mining District, an area with numerous old small mines, prospects, known occurrences and past production of uranium, tungsten, fluorite and silica. It also includes the entire surface exposures of unusual alaskitic altered granite that contains disseminated fluorite and uranium minerals. Attached are copies of gamma logs and uranium assay logs fro three drill holes in the alaskite and a copy of a summary of Rocky Mountain Energy's drilling results for uranium in shear and fracture zones on claims north of the alaskite exposures.

The uranium exploration effort was carried out between 1973 and 1976 and the effort was terminated when the bottom dropped out of the uranium market. As indicated by the drill logs, the alaskitic altered granite is the source of soluble uranium that was precipitated in a supergene enriched zone in the alaskite and also mobilized laterally to be precipitated in fractured and sheared zones in granite and other reactive rocks. The soluble primary uranium mineral is believed to be brannerite (uranium – titanium oxide) and primary uranium values in the alaskite appear to be 20- to 30-ppm  $U_3O_8$ . Surface radioactivity over the leached alaskite is abnormally low except where seeps of ground water exhibit emanations of radon.

The proposed withdrawal stands out because of its excessive size. At 2,600 acres, it is far larger than the normal Forest Service withdrawal. It appears probable that the extensive withdrawal was proposed primarily because the area exhibits numerous mineral occurrences, past mineral production and has been of previous exploration interest. Although none of the known mineral occurrences are currently economically viable, these features are exactly the characteristics that indicate a favorable exploration potential and the possibility of undiscovered economic mineral deposits.

The indicated reason for the proposed withdrawal is "protection of the watershed above Kartchner Caverns State Park". The caverns are a wet cave system that depends upon near-surface ground water for moisture. Guindani Canyon is an ephemeral watercourse that only carries water during storms with the runoff dissipating and sinking into the valley fill alluvium. It is not know whether the Forest Service or Park personnel have any data on ground water in either the major mountain front fault zone west of the caverns or in the alluvium in the vicinity of the caverns. Surface runoff from Guindani Basin should be relatively free of uranium or other metal contaminants. However, ground water withdrawal that taps fractures at depths within the zone of uranium enrichment in

both the alaskite and granite will result in mobilization and migration of uranium and radon.

In my opinion, the Forest Service and State Park objective could be accomplished with a less extensive mineral withdrawal together with State Park control over the use of surface and ground water in the entire vicinity of Kartchner Caverns. Reportedly, the proposed withdrawal is being considered by upper levels in the Forest Service and will be transferred to the State Office of the Bureau of Land Management for their review and approval. The application requesting withdrawal from mineral entry was published in the Federal Register dated 30 October 2006. The proposed withdrawal was identified as Guindani Basin (AZA 33316). Should you or your Agency wish to comment on the proposed withdrawal, comments should be directed to Elaine Zielinski, State Director, Arizona State Office, Bureau of Land Management, One North Central Ave, Phoenix, AZ 85004.

Russell M. Corn 1 December 2007

Accepted for publication as AZGS CR-08-B on 4 April 2008.

## Uranium mineralization in the Whetstone Mountains

#### Introduction

Rain and snow contain dissolved oxygen because of equilibration with atmospheric oxygen. In contrast, groundwater deep in the Earth, especially at depths of hundreds to thousands of meters, contains little dissolved oxygen. As erosion gradually lowers the Earth's surface, oxygen-bearing groundwater gradually gains access to rock within the Earth that had not previously been exposed to oxidizing conditions. Uranium is generally stable under anoxic conditions, but is dissolved and transported by oxidizing waters. Gradual downward movement of uranium with a lowering groundwater table may produce a uranium enrichment zone at depth (supergene enrichment) overlain by rocks that have been depleted in uranium. Uranium may also be carried laterally for great distances away from sites where it was dissolved, and may be concentrated in secondary, supergene deposits.

### **Uranium Mineralization**

Four types of uranium mineralization have been described from the northern Whetstone Mountains, including 1) in sulfide veins and localized in the margins of basic dikes, 2) in shear and fracture zones cutting granite and alaskite, 3) as a flat laying supergene enrichment zone in alaskite localized at the water table in the Guindani Basin area, and 4) exotic deposits of uranium transported outside of the Whetstone Mountains and redeposited elsewhere. All four of these depositional habits are the result of leaching of uranium from a source rock and migration through the groundwater system into reducing environments where the uranium was precipitated. The source of the uranium concentrated in any of theses deposits types is most likely the alaskite which prominently exposed in Guindani Basin (Creasy, 1967).

The alaskite in Guindani Basin is a medium to coarse-grained, muscovite-only, highly siliceous, porphyritic leucogranite of Precambrian age. It contains minor pyrite, disseminated fluorite, and quartz and fluorite veinlets. The primary uranium mineral in the alaskite is believed to be brannerite as evidenced by felty  $TiO_2$  in voids centered within reddened radiation halos. Mineralization of economic interest occurring within and near the Guindani Basin alaskite is limited to the lithophile assemblage of fluorite, tungsten, uranium, and silica.

Geochemical testing by the U.S. Geological Survey (Drewes and Bultman, 1996) demonstrated elevated levels of these and other lithophile elements in the area, associated with anomalously low values for some other element groups such as chalcophiles and siderophiles, confirming the relationship of these lithophile elements and the alaskite. Past production of locatable minerals within and adjacent to the alaskite includes uranium, tungsten, fluorite and silica. Several mineral exploration programs conducted in the area over the past 50 years have been directed toward the identification of uranium resources as described below.

#### Supergene uranium mineralization in the Whetstone Mountains

Supergene uranium mineralization within the alaskite was the target for a drilling program in Guindani Canyon by Kerr-McGee Corporation in 1978. The one vertical and two angle holes drilled by Kerr-McGee encountered prominent supergene uranium mineralization that generally occurred as sooty black material in seams and on fracture surfaces. A perched, near-surface supergene zone in one angle drill hole exhibited oxide uranium minerals (autunite and torbernite) and averaged near 0.01% U<sub>3</sub>O<sub>8</sub> (100 ppm) over a 27.5 foot interval. The supergene zone encountered in the other drill holes was a 30- to 50-foot interval averaging 50- to 70-ppm U<sub>3</sub>O<sub>8</sub>. Included in this zone were thin, 3- to 5-foot intervals with values in excess of 0.02% U<sub>3</sub>O<sub>8</sub>. In contrast, the indicated primary uranium values at depth beneath the supergene zone were 20- to 30-ppm U<sub>3</sub>O<sub>8</sub> and the thoroughly leached alaskite near the surface contained only 3- to 5-ppm U<sub>3</sub>O<sub>8</sub>.

Uranium exploration in the mid-1950's concentrated on a series of veins, dikes and shear zones in the Cottonwood Canyon area north of Guindani Basin. The mineralized veins are localized in sections 9 and 10, T. 18 S., R. 19 E., and are hosted in a two-mica phase of the granite. The veins include sulfide minerals such as galena, sphalerite, and chalcopyrite with their oxidation products as well as local occurrences of uranium mineralization. Uranium is also localized in shear zones within the Cottonwood Canyon area which was the target of the Rocky Mountain Energy uranium exploration drilling in 1978.

During the early 1950's, approximately 600 tons of uranium ore grading 0.11% U<sub>3</sub>O<sub>8</sub> were shipped from the Bluestone or Lucky Star No. 1 Mine on the north flank of Guindani Canyon (SE1/4, NE1/4, Sec. 25, T. 18 S., R. 19 E.), within the east-central part of the Guindani Canyon alaskite. Secondary uranium minerals at the Lucky Star, including uraninite, occur along the contact of the alaskite with an andesite dike striking N 8° W, dipping 35° W. Normally, andesitic rocks are deficient in uranium in comparison to granite. However, during the weathering process, mafic rocks such as andesite create a reducing environment which will precipitate uranium from groundwater.

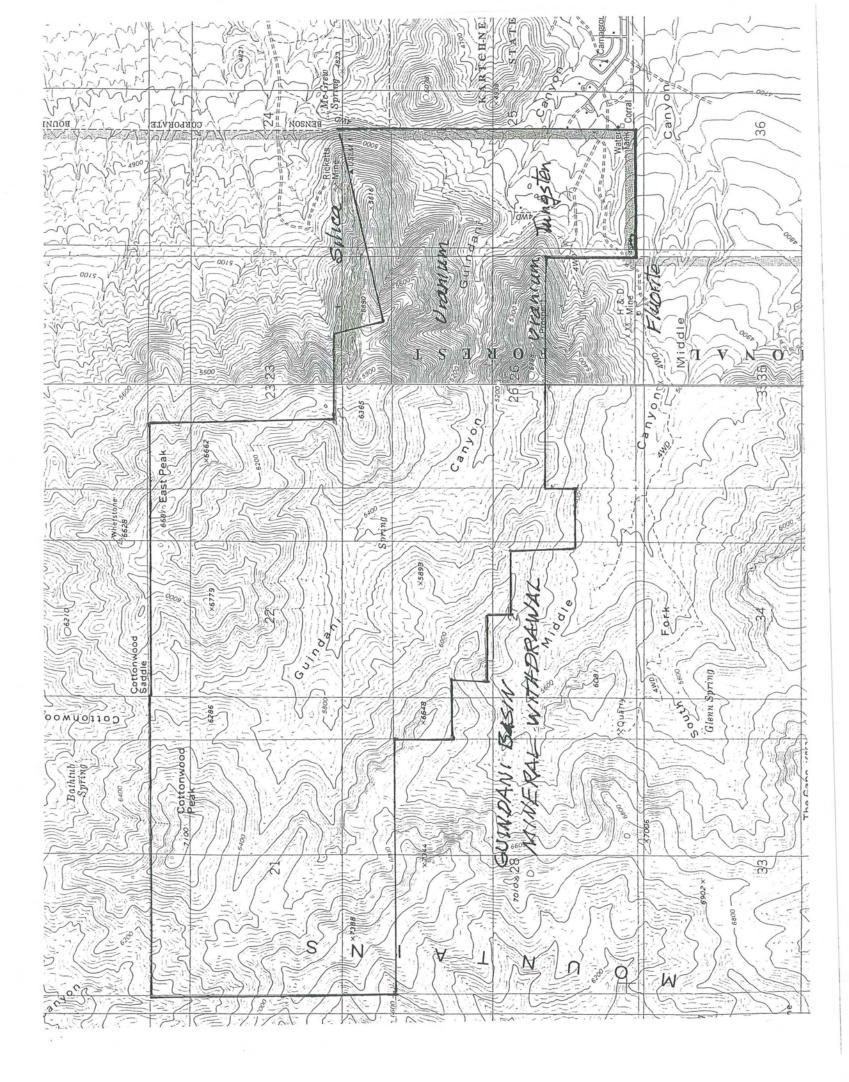
A possible fourth type of deposit was reportedly searched for at the northern end of the Whetstone Mountains, 3.2- to 8.1-kilometers (2- to 5-miles) north of the alaskite, and in the margins of the San Pedro Basin, 1.5 kilometers (1 mile) or so east of Kartchner Caverns, along the projected subsurface outflow zone from Guindani Basin (e.g., Shipman and Ferguson, 2003). This potential style of uranium mineralization is only inferred by indirect field evidence and anecdotal accounts by local ranchers, Cochise County mining claim records, and personal recollections. Reportedly during the late 1940's and early 1950's a number of deep pits were dug by Sohio (now Exxon) and/or other oil companies on the broad, alluvial covered pediment between the northern end of the Whetstone Mts, and Interstate 10. They were reportedly testing for possible uranium mineralization in what was described as black dirt noted at the bottom of many of the pits

(Sebring, 1997, reference uncertain) who described a number of widely spaced, deep pits in the area, now mostly sloughed in. Possibly, the black dirt is black shale related to the partially lacustrine, Oligocene to lower Miocene Pantano Formation, although no black shale has been recognized in nearby areas (Spencer et al., 2001; Skotnicki, 2001), or to the Fort Crittenden Formation or Bisbee Group. Such black shale could represent a strong reducing environment capable of precipitating uranium from groundwater after it had been leached out of the alaskite in the northern Whetstones. Uranium occurrences in this type of environment have been identified elsewhere.

Also, in 1978 St. Joe American tested the valley sediments directly east of Guindani Basin for a somewhat similar target based on assumed leaching of uranium from Guindani Basin and precipitation in adjacent sediments. The results of their work are unknown but can be assumed to be negative.

### **References Cited**

- Creasey, S.C., 1967, Geologic map of the Benson quadrangle, Cochise and Pima Counties, Arizona [McGrew Spring, Apache Peak, Benson, and Mescal 7.5 min]: U.S. Geological Survey Miscellaneous Geologic Investigations Map I-470, 11 p., 1 sheet, scale 1:24,000.
- Drewes, H., and Bultman, M.W., 1996, Summary and Introduction: Mineral resource potential of Coronado National Forest, southeastern Arizona and southwestern New Mexico: U.S. Geological Survey Bulletin 2083-A, p. 1-15.
- Shipman, T.C., and Ferguson, C.A., 2003, Geologic Map of the McGrew Spring 7<sup>1</sup>/<sub>2</sub>' Quadrangle, Cochise County, Arizona: Arizona Geological Survey Digital Geologic Map 35 (DGM-35), 1 sheet, scale 1:24,000.
- Skotnicki, S.J., 2001, Geologic map of the Mescal 7 <sup>1</sup>/<sub>2</sub>' Quadrangle, Pima and Cochise Counties, Arizona: Arizona Geological Survey Digital Geologic Map 9, layout scale 1:24,000, with 25 p. text.
- Spencer, J.E., Ferguson, C.A., Richard, S.M., Orr, T.R., Pearthree, P.A., Gilbert, W.G., and Krantz, R.W., 2001, Geologic map of The Narrows 7 <sup>1</sup>/<sub>2</sub>' Quadrangle and the southern part of the Rincon Peak 7 <sup>1</sup>/<sub>2</sub>' Quadrangle, eastern Pima County, Arizona: Arizona Geological Survey Digital Geologic Map 10, layout scale 1:24,000, with 32 p. text (revised May, 2002).



#### Whetstone Mountain Project Summary

#### Location: The Whetstone Mountain Project is situated in northwestern Cochise County, Arizona, 40 miles southeast of Tucson.

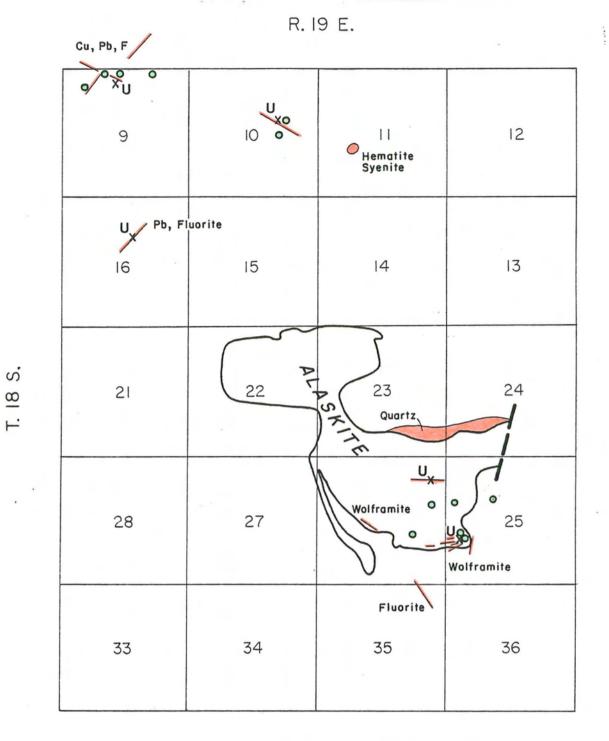
Land Position: RMEC controls a total of 5700 acres of National Forest land with 285 lode mining claims.

Project evaluation has undergome several stages of Exploration to Date: Initially an airborne radiometric and exploration. magnetometer survey was employed to identify anomalous zones. Preliminary mapping of the property was accomplished on a scale of 1" = 500 ft. with more detailed mapping in three selected areas. Radon emanation surveys were utilized to evaluate the major shear zones, Additionally, a spectrometer survey covering the area was conducted on a 300 ft. grid. Several drilling programs totalling 19,148 ft. in 55 holes have tested favorable targets.

Classification of Occurrence: Uranium mineralization has been emplaced within fracture surfaces and voids along major zones cutting a Precambrian two mica granite porphyry. Wall rock alteration has accompanied the introduction of the hydrothermal uranium bearing fluids.

Results:

Subsurface investigations have resulted in locating two encouraging mineralized areas. Several targets have yet to be tested. 58% of the drill holes encountered 0.01% U<sub>3</sub>O<sub>8</sub> or better. 30 of the 55 holes drilled were to satisfy the claim validation requirements. The best mineralized drill hole intercepts included 11' of 0.23% eU<sub>3</sub>O<sub>8</sub> at 50 ft.; 36' of 0.05% eU<sub>3</sub>O<sub>8</sub> at 52 ft.; 8' of 0.10% eU<sub>3</sub>O<sub>8</sub> at 418 ft. down hole: 7' of 0.27% eU<sub>3</sub>O<sub>8</sub> at 302 ft. Drill hole density is not sufficient to establish continuity of the mineralized trends. Structurally prepared zones are present where potential high grade reserves of greater than 5 million pounds could be deposited down dip.



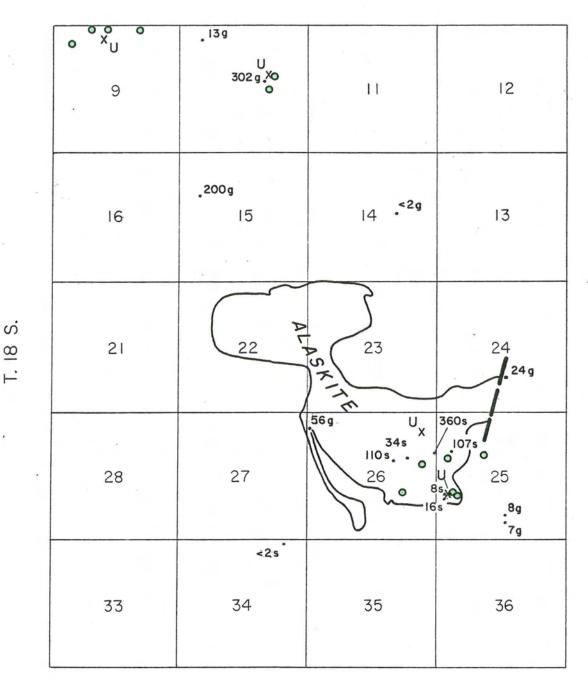
GENERALIZED MINERAL AND METAL DISTRIBUTION WHETSTONE DISTRICT COCHISE COUNTY, ARIZONA 1 INCH = 4,000 FEET

 $\mathbf{U}_{\mathbf{X}}$  Uranium Prospect

o Drill Hole

- Vein or Zone of Mineralization

R. 19 E.



GENERALIZED PATTERN OF URANIUM IN WATER WHETSTONE DISTRICT COCHISE COUNTY, ARIZONA

1 INCH = 4,000 FEET

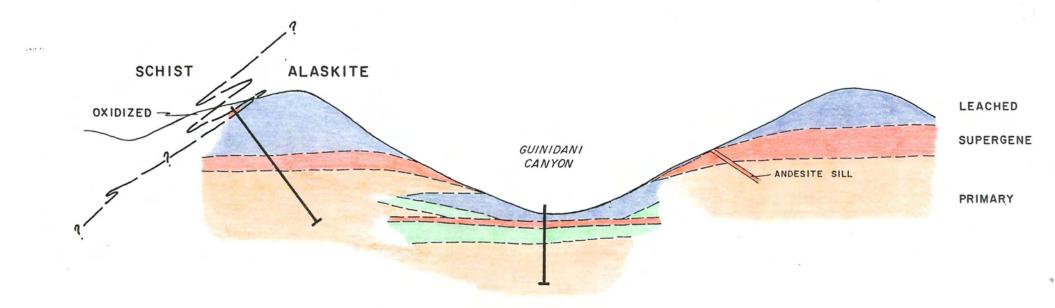
Water Sample Site

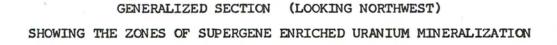
- Ground water
- s. Surface water
- 54 PPB U

g.

UX Uranium Prospect

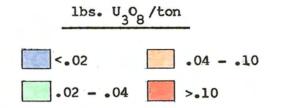
o Drill Hole








WHETSTONE ALASKITE COCHISE COUNTY, ARIZONA


1 INCH = 500 FEET














#### **Bibliography of Whetstone Mountains geology**

- Acaba, J.M., 1992, Primary sediment production from granitic rocks in southeastern Arizona: Tucson, University of Arizona, M.S. thesis, 92 p.
- Allen, M.A., and Butler, G.M., 1919, Barytes: Arizona Bureau of Mines Bulletin no. 99, 18 p.
- Andreasen, G.E., Mitchell, C.M., and Tyson, N.S., 1965, Aeromagnetic map of Tombstone and vicinity, Cochise and Santa Cruz Counties, Arizona: U.S. Geological Survey Open-File Report (Geophysical Investigations Preliminary Map), 1 sheet, scale 1:125,000.
- Archibald, L.E., 1982, Stratigraphy and sedimentology of the Bisbee Group in the Whetstone Mountains, Pima and Cochise Counties, southeastern Arizona: Tucson, University of Arizona, M.S. thesis, 195 p.
- Archibald, L.E., 1987, Stratigraphy and sedimentology of the Bisbee Group in the Whetstone Mountains, southeastern Arizona, in Dickinson, W.R., and Klute, M.A., eds., Mesozoic rocks of southern Arizona and adjacent areas: Arizona Geological Society Digest, v. 18, p. 273-282.
- Arizona Bureau of Mines, 1959, Geologic map of Cochise County, Arizona: Arizona Bureau of Mines, 1 sheet, scale 1;375,000 [now available as Arizona Geological Survey Map M-3-1].
- Arizona Department of Water Resources, 1990, Preliminary hydrographic survey report for the San Pedro River watershed, Volume 1: General assessment, In re The general adjudication of the Gila River system and source: [Phoenix], Arizona Department of Water Resources, [630] p.
- Arizona Geothermal Commercialization Team, 1980, Geothermal development plan: Cochise and Santa Cruz Counties: Arizona Bureau of Geology and Mineral Technology Open-File Report 80-09, 40 p.
- Arizona Geothermal Commercialization Team, 1982, Geothermal development plan: Pima County: Arizona Bureau of Geology and Mineral Technology Open-File Report 79-09, 46 p.
- Armin, R.A., 1985, Red chert-clast conglomerate in the Earp Formation (Pennsylvanian-Permian), southeastern Arizona: Stratigraphy, sedimentology, and tectonic significance: Tucson, University of Arizona, Ph.D. dissertation, 338 p.
- Armin, R.A., 1987, Sedimentology and tectonic significance of Wolfcampian (lower Permian) conglomerates in the Pedregosa Basin: Southeastern Arizona, southwestern New Mexico, and northern Mexico: Geological Society of America Bulletin, v. 99, no. 1, p. 42-65.
- Armstrong, A.K., Mamet, B.L., and Repetski, J.E., 1980, The Mississippian System of New Mexico and southern Arizona, in Fouch, T.D., and Magathan, E.R., eds., Paleozoic paleogeography of the west-central United States - Rocky Mountain Paleogeography Symposium 1, Denver, Colo., 1980: Society of Economic Paleontologists and Mineralogists, Rocky Mountain Section, Denver, Colo., p. 82-99.
- Bankey, V., and Kleinkopf, M.D., 1985, Geophysical maps of the Whetstone Roadless Area, Cochise and Pima Counties, Arizona: U.S. Geological Survey Miscellaneous Field Studies Map MF-1614-C, 1 sheet, scale 1:48,000.
- Barnes, R.L., 1997, Maps showing groundwater conditions in the Upper San Pedro Basin, Cochise, Graham, and Santa Cruz Counties Arizona--1990: Arizona Department of Water Resources Hydrologic Map Series Report no. 31, 2 sheets, scale 1:250,000.
- Bilodeau, W.L., and Lindberg, F.A., 1983, Early Cretaceous tectonics and sedimentation in southern Arizona, southwestern New Mexico, and northern Sonora, Mexico, in Reynolds, M.W., and Dolly, E.D., eds., Mesozoic paleogeography of the west-central United States - Rocky Mountain Paleogeography Symposium 2, Denver, Colo., 1983: Society of Economic Paleontologists and Mineralogists, Rocky Mountain Section, Denver, Colo., p. 173-188.
- Bilodeau, W.L., Kluth, C.F., and Vedder, L.K., 1987, Regional stratigraphic, sedimentologic and tectonic relationships of the Glance Conglomerate in southeastern Arizona, in Dickinson, W.R., and Klute, M.A., eds., Mesozoic rocks of southern Arizona and adjacent areas: Arizona Geological Society Digest, v. 18, p. 229-256.
- Bisdorf, R.J., 1990, Geophysics Electrical and seismic methods, in Peterson, J.A., ed., Preliminary mineral resource assessment of the Tucson and Nogales 10 by 20 quadrangles, Arizona: U.S. Geological Survey Open-File Report 90-0276, p. 65-67.
- Bittson, A.G., 1976, Analysis of gravity data from the Cienega Creek area, Pima and Santa Cruz Counties, Arizona: Tucson, University of Arizona, M.S. thesis, 76 p., 5 sheets, scale 1:62,500.
- Boaz, Debra, Bolander, Susan, Dierking, Peggy, Dornan, Michael, and Tegowski, B.J., eds., 1995, Proceedings of the Third Annual Fossils of Arizona Symposium, November 18, 1995: Mesa, Ariz., Mesa Southwest Museum, and Southwest Paleontological Society, 111 p.
- Bryant, D.L., 1968, Diagnostic characteristics of the Paleozoic formations of southeastern Arizona, in Titley, S.R., ed., Southern Arizona Guidebook III: Arizona Geological Society, p. 33-47.
- Bultman, M.W., and Drewes, H., 1996, Mineral resources, ore deposit models, and resource potential of Coronado National Forest locatable minerals, *in* duBray, E.A., ed., Mineral resource potential and geology of Coronado National Forest, southeastern Arizona and southwestern New Mexico: U.S. Geological Survey Bulletin 2083-A-K, p. 141-168.
- Burnette, C.R., 1957, Geology of the Middle Canyon, Whetstone Mountains, Cochise County, Arizona: Tucson, University of Arizona, M.S. thesis, 55 p.
- Butler, G.M., and Allen, M.A., 1921, Petroleum: Arizona Bureau of Mines Bulletin no. 116, 45 p.
- Butler, G.M., and Tenney, J.B., 1931, Petroleum: Arizona Bureau of Mines Bulletin no. 130, 50 p.
- Chaffee, M.A., 1990, Geochemistry, in Peterson, J.A., ed., Preliminary mineral resource assessment of the Tucson and Nogales 1o by 2o quadrangles, Arizona: U.S. Geological Survey Open-File Report 90-0276, p. 19-40.
- Chatman, M.L., 1994, Mineral appraisal of Coronado National Forest, Part II: U.S. Department of the Interior, Bureau of Mines Mineral Land Assessment 2-94, Open-File Report.
- Cherkauer, D.S., 1969, Longitudinal profiles of ephemeral streams in southeastern Arizona: Tucson, University of Arizona, M.S. thesis, 83 p.
- Conley, J.N., and Koester, E.A., 1974, Well location map, Pima and Santa Cruz Co., Arizona: Arizona Oil and Gas Conservation Commission, County Well Location Map 7, 1 sheet, scale 1:500,000 [superseded by Conley, J.N., Koester, E.A., and Rauzi, S.L., 1995, Arizona Geological Survey Oil and Gas Publication OG-9].
- Conley, J.N., Koester, E.A., and Rauzi, S.L., 1995, Well location map, Pima and Santa Cruz Co., Arizona wells posted to January 1995: Arizona Geological Survey Oil and Gas Publication OG-9, 1 sheet, scale 1:500,000.

- Connolly, W.M., and Stanton, R.J., Jr., 1992, Interbasinal cyclostratigraphic correlation of Milankovitch band transgressive-regressive cycles: Correlation of Desmoinesian-Missourian strata between southeastern Arizona and the midcontinent of North America: Geology, v. 20, no. 11, p. 999-1002.
- Copeland, P., 1986, Geochemistry and geology of the Pinal Schist, Cochise and Pima Counties, Arizona: Socorro, New Mexico Institute of Mining and Technology, M.S. thesis, 176 p.
- Copeland, P., and Condie, K.C., 1986, Geochemistry and tectonic setting of lower Proterozoic supracrustal rocks of the Pinal Schist, southeastern Arizona: Geological Society of America Bulletin, v. 97, no. 12, p. 1512-1520.
- Creasey, S.C., 1967, Geologic map of the Benson quadrangle, Cochise and Pima Counties, Arizona [McGrew Spring, Apache Peak, Benson, and Mescal 7.5 min]: U.S. Geological Survey Miscellaneous Geologic Investigations Map I-470, 11 p., 1 sheet, scale 1:48,000.
- Dale, V.B., Stewart, L.A., and McKinney, W.A., 1960, Tungsten deposits of Cochise, Pima, and Santa Cruz Counties, Ariz.: U.S. Bureau of Mines Report of Investigations R.I. 5650, 132 p.
- Davis, G.H., 1979, Laramide folding and faulting in southeastern Arizona: American Journal of Science, v. 279, p. 543-569.
- DeRuyter, V.D., 1979, Geology of the Granitic Peak stock area, Whetstone Mountains, Cochise County, Arizona: Tucson, University of Arizona, M.S. thesis, 121 p.
- Dickinson, W.R., and Klute, M.A., eds., 1987, Mesozoic rocks of southern Arizona and adjacent areas: Arizona Geological Society Digest, v. 18, 393 p.
- Dickinson, W.R., Fiorillo, A.R., Hall, D.L., Monreal, R., Potochnik, A.R., and Swift, P.N., 1989, Cretaceous strata of southern Arizona, in Jenney, J.P., and Reynolds, S.J., eds., Geologic evolution of Arizona: Arizona Geological Society Digest 17, p. 447-461.
- Donahue, Charles M., 1925, Map of Township No. 18, Range No. 19 East of the Gila & Salt River Meridian, Arizona. Drewes, H.D., 1976, Laramide tectonics from Paradise to Hells Gate, southeastern Arizona, in Wilt, J.C., and Jenney, J.P., eds., Tectonic digest: Arizona Geological Society Digest, v. 10, p. 151-167.
- Drewes, H.D., 1980, Tectonic map of southeast Árizona: U.S. Geological Survey Miscellaneous Investigations Series Map I-1109, 2 sheets, scale 1:125,000.
- Drewes, H.D., 1981, Tectonics of southeastern Arizona: U.S. Geological Survey Professional Paper 1144, 96 p., 10 plates.
- Drewes, H., 1979, Preliminary tectonic map of southeast Arizona: U.S. Geological Survey Open-File Report 79-0775, 2 sheets, scale 1:125,000.
- Drewes, H., and Bultman, M.W., 1996, Summary and Introduction: Mineral resource potential of Coronado National Forest, southeastern Arizona and southwestern New Mexico: U.S. Geological Survey Bulletin 2083-A, p. 1-15.
- Dumble, E.T., 1902, Notes on the geology of southeastern Arizona: American Institute of Mining Engineers, Transactions, v. 31, p. 696-715.
- Duncan, J.T., and Spencer, J.E., 1993, The AZGS core repository: Arizona Geological Survey Open-File Report 93-02, 29 p.
- E.L. Montgomery and Associates, 1985, Water adequacy report: Stage one development, Empirita Ranch area, Pima County, Arizona: Arizona Department of Water Resources, contractor report, 48 p.
- Elevatorski, E.A., 1971, Arizona fluorspar: Arizona Department of Mineral Resources, 51 p.
- Elevatorski, E.A., 1978, Uranium deposits of Arizona California Nevada: Dana Point, Calif., Minobras, 125 p.
- Gehrels, G.E., and Spencer, J.E., eds., 1990, Geologic excursions through the Sonoran Desert Region, Arizona and Sonora, Geological Society of America, Cordilleran section, 86th Annual Meeting, Tucson Ariz., March 14-16, 1990, Field-Trip Guidebook: Arizona Geological Survey Special Paper 7, 202 p.
- Goldhammer, R.K., and Elmore, R.D., 1984, Paleosols capping regressive carbonate cycles in the Pennsylvanian Black Prince Limestone, Arizona: Journal of Sedimentary Petrology, v. 54, no. 4, p. 1124-1137.
- Graybeal, F.T., 1962, Geology and gypsum deposits of the southern Whetstone Mountains, Cochise County, Arizona: Tucson, University of Arizona, M.S. thesis, 80 p.
- Hagstrum, J.T., Lipman, P.W., and Moore, R.B., 1994, Late Cretaceous paleomagnetism of the Tombstone District and vicinity: Evidence for a rotational domain boundary in southeastern Arizona: Tectonics, v. 13, no. 5, p. 1295-1308.
- Hayes, P.T., 1970, Cretaceous paleogeography of southeastern Arizona and adjacent areas: U.S. Geological Survey Professional Paper 658-B, 42 p.
- Hayes, P.T., and Cone, G.C., 1975, Cambrian and Ordovician rocks of southern Arizona and New Mexico and westernmost Texas: U.S. Geological Survey Professional Paper 873, 98 p., 1 sheet.
- Hayes, P.T., and Drewes, H.D., 1968, Mesozoic sedimentary and volcanic rocks of southeastern Arizona, in Titley, S.R., ed., Southern Arizona Guidebook III: Arizona Geological Society, p. 49-58.
- Hayes, P.T., and Drewes, H.D., 1978, Mesozoic depositional history of southeastern Arizona, in Callender, J.F., Wilt, J.C., and Clemons, R.E., eds., Land of Cochise, southeastern Arizona: New Mexico Geological Society 29th Field Conference Guidebook, p. 201-207.
- Hayes, P.T., and Raup, R.B., 1968, Geologic map of the Huachuca and Mustang Mountains, southeastern Arizona: U.S. Geological Survey Miscellaneous Geologic Investigations Map I-509, 1 sheet, scale 1:48,000.
- Heidrick, T.L., 1974, A dynamic model for fracturing and diking in Laramide plutons of Arizona [abs.]: Geological Society of America Abstracts with Programs, v. 6, no. 5, p. 445-446.
- Heidrick, T.L., and Rehrig, W.A., 1971, Mesoscopic fracturing in nonproductuve Laramide stocks and porphyry copper deposits of Arizona, a comparative study [abs.]: Geological Society of America Abstracts with Programs, v. 3, no. 6, p. 387.
- Heidrick, T.L., and Titley, S.R., 1982, Fracture and dike patterns in Laramide plutons and their structural and tectonic implications, American southwest, in Titley, S.R., ed., Advances in geology of the porphyry copper deposits, southwestern North America: Tucson, University of Arizona Press, p. 73-91.
- Hess, F.L., 1909, Note on a wolframite deposit in the Whetstone Mountains, Arizona, in Contributions to economic geology, 1908; pt. I, metals and nonmetals except fuels: U.S. Geological Survey Bulletin 380, p. 164-165.
- Hess, F.L., 1917, Tungsten minerals and deposits: U.S. Geological Survey Bulletin 652, 85 p.
- Hill, J.M., 1912, The mining districts of the western United States, with a Geologic Introduction by Waldemar Lindgren: U.S. Geological Survey Bulletin 507, 309 p.
- Hill, J.M., 1946, Report on SOM investigations in Arizona (except the Plateau province area): U.S. Atomic Energy Commission Report RMO-26, 98 p., 20 sheets, various scales.
- Hiller, J.W., 1986, Seismic refraction study of the southeastern Arizona crust between Globe, Arizona and Cananea, Mexico: Tucson, University of Arizona, M.S. thesis, 177 p.

- Holm, D.A., 1938, The oil possibilities of Arizona: Arizona State Land Department, 56 p. [reprinted and now available as Arizona Geological Survey Oil and Gas Publication OG-34].
- Hummer-Miller, S., and Knepper, D.H., Jr., 1990, Geophysics Remote sensing, in Peterson, J.A., ed., Preliminary mineral resource assessment of the Tucson and Nogales 10 by 20 quadrangles, Arizona: U.S. Geological Survey Open-File Report 90-0276, p. 57-64.
- Jones, G.M., 1990, Mineral resources, with appendix List of mines and prospects, in Peterson, J.A., ed., Preliminary mineral resource assessment of the Tucson and Nogales 10 by 20 quadrangles, Arizona: U.S. Geological Survey Open-File Report 90-0276, p. 68-129.
- Jones, R.W., 1961, A structural synthesis of part of southeast Arizona: Chicago, University of Chicago, Ph.D. dissertation, 198 p.
- Jones, R.W., 1963, Structural evolution of part of southeastern Arizona, in Childs, O.E., and Beebe, B.W., Backbone of the Americas-Tectonic history from Pole to Pole: American Association of Petroleum Geologists Memoir 2, p. 140-151.
- Keith, Stanley B., Lehman, N.E., Sell, J.D., and Wilt, J.C., 1978, Supplemental road log no. 1, Tucson to Benson via Nogales, Patagonia, Sonoita and Whetstone Junction, in Callender, J.F., Wilt, J.C., Clemons, R.E., and James, H.L., eds., Land of Cochise, southeastern Arizona: New Mexico Geological Society 29th Field Conference Guidebook, p. 88-104.
- Keith, Stanton B., 1969, Gypsum and anhydrite, in Mineral and water resources of Arizona: Arizona Bureau of Mines Bulletin 180, p. 371-382.
- Keith, Stanton B., 1973, Index of mining properties in Cochise County, Arizona: Arizona Bureau of Mines Bulletin 187, 98 p. [reprinted 1985, Arizona Bureau of Geology and Mineral Technology].
- Keith, Stanton B., 1974, Index of mining properties in Pima County, Arizona: Arizona Bureau of Mines Bulletin 189, 156 p. [reprinted 1984, Arizona Bureau of Geology and Mineral Technology].
- Kennard, Michele, Johnson, A.E., and Perry, T.W., 1988, Preliminary report on the hydrology of Cienega Creek Groundwater Basin: Arizona Department of Water Resources, Division of Hydrology, Special Studies, 11 p.
- Klute, M.A., 1987, Tectonic significance of sandstone petrofacies within the Bisbee Basin of southeastern Arizona, in Dickinson, W.R., and Klute, M.A., eds., Mesozoic rocks of southern Arizona and adjacent areas: Arizona Geological Society Digest, v. 18, p. 263-272.
- Klute, M.A., 1991, Sedimentology, sandstone petrofacies, and tectonic setting of the late Mesozoic Bisbee Basin, southeastern Arizona: Tucson, University of Arizona, Ph.D. dissertation, 268 p.
- Koester, E.A., and Conley, J.N., 1972, Well location map, Cochise County, Arizona: Arizona Oil and Gas Conservation Commission, County Well Location Map 4, 1 sheet, scale 1:500,000 [superseded by Koester, E.A., Conley, J.N., and Rauzi, S.L., 1995, Arizona Geological Survey Oil and Gas Publication OG-6].
- Koester, E.A., Conley, J.N., and Rauzi, S.L., 1995, Well location map, Cochise County, Arizona wells posted to January 1995: Arizona Geological Survey Oil and Gas Publication OG-6, 1 sheet, scale 1:500,000.
- Kottlowski, F.E., 1960, Summary of Pennsylvanian sections in southwestern New Mexico and southeastern Arizona: New Mexico Bureau Mines and Mineral Resources Bulletin 66, 163 p.
- Kottlowski, F.E., 1962, Pennsylvanian rocks of southwestern New Mexico and southeastern Arizona, in Branson, C.C., ed., Pennsylvanian System in the United States - a symposium: American Association of Petroleum Geologists, p. 331-371.
- Lemmon, D.M., and Tweto, O.L., 1962, Tungsten in the United States exclusive of Alaska and Hawaii: U.S. Geological Survey Mineral Investigations Resource Map MR-25, 25 p., 1 sheet, scale 1:3,168,000.
- LeMone, D.V., 1959, Devonian stratigraphy of Cochise, Pima, Santa Cruz Counties, Arizona, and Hidalgo County, New Mexico: Tucson, University of Arizona, M.S. thesis, 108 p.
- Lindberg, P.A., 1989, Precambrian ore deposits of Arizona, in Jenney, J.P., and Reynolds, S.J., eds., Geologic evolution of Arizona: Arizona Geological Society Digest 17, p. 187-210.
- Loring, A.K., 1976, The age of basin-range faulting in Arizona, in Wilt, J.C., and Jenney, J.P., eds., Tectonic digest: Arizona Geological Society Digest, v. 10, p. 229-257.
- Luning, R.H., and Brouillard, L.A., 1982, National Uranium Resource Evaluation, Nogales quadrangle, Arizona: U.S. Department of Energy Report PGJ/F-130(82), 70 p., 6 microfiche, 16 sheets.
- Lutton, R.J., 1958, Some structural features in southern Arizona [abs.]: Arizona Geological Society Digest, v. 1, p. 51.
- Lutton, R.J., 1958, Some structural features in southern Arizona: Tucson, University of Arizona, M.S. thesis, 138 p.
- Machette, M.N., 1985, Calcic soils of the southwestern United States, in Weide, D.L., ed., Soils and Quaternary geology of the southwestern United States: Geological Society of America Special Paper 203, p. 1-21.
- Marvin, R.F., Naeser, C.W., and Mehnert, H.H., 1978, Tabulation of radiometric ages-including unpublished K-Ar and fission-track ages--for rocks in southeastern Arizona and southwestern New Mexico, in Callender, J.F., Wilt, J.C., and Clemons, R.E., eds., Land of Cochise, southeastern Arizona: New Mexico Geological Society 29th Field Conference Guidebook, p. 243-252.
- Marvin, R.F., Stern, T.W., Creasey, S.C., and Mehnert, H.H., 1973, Radiometric ages of igneous rocks from Pima, Santa Cruz, and Cochise Counties, southeastern Arizona: U.S. Geological Survey Bulletin 1379, 27 p.
- Mayo, E.B., and Pye, W.D., 1959, General geology of southeastern Arizona, Trip V, road log, in Heindl, L.A., ed., Southern Arizona Guidebook II, combined with the 2nd annual Arizona Geological Society Digest: Arizona Geological Society, p. 227-251.

McColly, R.A., and Scott, D.C., 1982, Mineral investigation of the Whetstone Roadless Area, Cochise and Pima Counties, Arizona: U.S. Bureau of Mines Mineral Land Assessment Open File Report MLA 129-82, 22 p.

- McGuire, C.E., 1997, Soil Survey of San Pedro Valley, Arizona An interim report from the Soil Survey of Cochise County, Douglas-Tombstone part: U.S. Department of Agriculture, Soil Conservation Service, 343 p., 22 sheets, scale 1:24,000.
- Miller, H.W., Jr., 1964, Cretaceous dinosaurian remains from southern Arizona: Journal of Paleontology, v. 38, p. 378-384.
- Miller, R.A., 1955, [Bluestone mine]: U.S. Atomic Energy Commission Preliminary Reconnaissance Report, File A-25, 1 p. [also available in U.S. Atomic Energy Commission Report RME-154, p. 56].
- Moore, R.T., 1969, Lead and zinc, in Mineral and water resources of Arizona: Arizona Bureau of Mines Bulletin 180, p. 182-205. Moore, R.T., Jones, W.C., and Peterson, J.W., 1974, Maps showing nonmetallic mineral deposits in the Tucson area, Arizona: U.S.

Geological Survey Miscellaneous Investigations Series Map I-844-J, 1 sheet, scales 1:250,000, 1:500,000.

- Murphy, B.A., and Hedley, J.D., 1984, Maps showing groundwater conditions in the upper Santa Cruz Basin area, Pima, Santa Cruz, Pinal, and Cochise Counties, Arizona - 1982: Arizona Department of Water Resources Hydrologic Map Series Report no. 11, 3 sheets, scale 1:125,000.
- Naiman, Zachary, Quade, Jay, and Patchett, P.J., 2000, Isotopic evidence for eolian recycling of pedogenic carbonate and variations in carbonate dust sources throughout the southwest United States: Geochimica et Cosmochimica Acta, v. 64, no. 18, p. 3099-3109.

Nations, J.D., 1963, Evidence for a Morrowan age for Black Prince Limestone of southeastern Arizona: Journal of Paleontology, v. 37, no. 6, p. 1252-1264.

- Osterkamp, W.R., 1973, Ground-water recharge in the Tucson area, Arizona: U.S. Geological Survey Miscellaneous Investigations Series Map I-844-E, 1 sheet, scale 1:250,000.
- Osterkamp, W.R., 1973, Map showing depth to water in wells in the Tucson area, Arizona, 1972: U.S. Geological Survey Miscellaneous Investigations Series Map I-844-D, 1 sheet, scale 1:250,000.
- Peirce, H.W., 1983, Earth materials evaluation, Arizona RARE II areas: Arizona Bureau of Geology and Mineral Technology Open-File Report 83-13, 23 p.
- Peirce, H.W., and Wilt, J.C., 1970, Coal, in Peirce, H.W., Keith, S.B., and Wilt, J.C., Coal, oil, natural gas, helium, and uranium in Arizona: Arizona Bureau of Mines Bulletin 182, p. 11-41.
- Peirce, H.W., Keith, S.B., and Wilt, J.C., 1970, Coal, oil, natural gas, helium, and uranium in Arizona: Arizona Bureau of Mines Bulletin 182, 289 p., 19 sheets, scales 1:300,000, 1:500,000, 1:1,000,000, 1:2,500,000 [reprinted 1975].
- Peterson, J.A., Bergquist, J.R., Reynolds, S.J., and Page-Nedell, S.S., 1990, Geology, in Peterson, J.A., ed., Preliminary mineral resource assessment of the Tucson and Nogales 1o by 2o quadrangles, Arizona: U.S. Geological Survey Open-File Report 90-0276, p. 8-18.
- Peterson, J.A., ed., 1990, Preliminary mineral resource assessment of the Tucson and Nogales 1o by 2o quadrangles, Arizona: U.S. Geological Survey Open-File Report 90-0276, 134 p., 24 sheets, scale 1:250,000.
- Peterson, J.A., Page-Nedell, S.S., and Bergquist, J.R., 1984, Map showing mineral-resource potential of U.S. Forest Service and Bureau of Land Management Wilderness Study Areas in Arizona: U.S. Geological Survey Open-File Report 84-0408, 14 p., 1 sheet, scale 1:1,000,000.
- Pima Association of Governments, 1994, Water quality: State of the region report: Tucson, Ariz., [177] p.
- Ponce, D.A., 1990, Geophysics Gravity and magnetic methods, in Peterson, J.A., ed., Preliminary mineral resource assessment of the Tucson and Nogales 10 by 20 quadrangles, Arizona: U.S. Geological Survey Open-File Report 90-0276, p. 41-56.
- Purves, W.J., 1978, Paleoenvironmental evaluation of Mississippian age carbonate rocks in central and southeastern Arizona: Tucson, University of Arizona, Ph.D. dissertation, 672 p., 6 sheets.
- Ratkevich, Ron, 1998, New Cretaceous brachiosaurid dinosaur, Sonorasaurus Thompsoni gen. et sp. nov, from Arizona: Arizona-Nevada Academy of Science, Journal, v. 31, no. 1, p. 71-82.
- Rea, D.K., and Bryant, D.L., 1968, Permian red chert-pebble conglomerate in Earp Formation, southeastern Arizona: American Association of Petroleum Geologists Bulletin, v. 52, no. 5, p. 809-819.
- Rehrig, W.A., and Heidrick, T.L., 1972, Regional fracturing in Laramide stocks of Arizona and its relationship to porphyry copper mineralization: Economic Geology, v. 67, no. 2, p. 198-213.
- Richard, S.M., and Harris, R.C., 1996, Geology and geophysics of the Cienega Basin area, Pima and Cochise Counties, Arizona Final report to the Arizona Department of Water Resources Water Protection Fund Grant 95-016WPF: Arizona Geological Survey Open-File Report 96-21, 37 p., 4 sheets, scale 1:100,000.
- Richardson, M.L., and Miller, M.L., 1974, Report and interpretations for the general soil map, Pima County, Arizona: U.S. Department of Agriculture, Soil Conservation Service, 49 p., 1 sheet, scale 1:500,000.
- Richmond, D.L., 1971, General soil map, Cochise County, Arizona: U.S. Department of Agriculture, Soil Conservation Service, 52 p., 1 sheet, scale 1:500,000.
- Rojo, H.A., Bredehoeft, John, Lacewell, Ronald, Price, Jeff, Stromberg, Julie, and Thomas, G.A., 1998, Sustaining and enhancing riparian migratory bird habitat on the upper San Pedro River: Public review draft, 15 June 1998, prepared for the Secretariat of the Commission for Environmental Cooperation, 141 p.
- Ross, C.A., 1973, Pennsylvanian and Early Permian depositional history southeastern Arizona: American Association of Petroleum Geologists Bulletin, v. 57, no. 5, p. 887-912.
- Ross, C.A., 1978, Pennsylvanian and Early Permian depositional framework, southeastern Arizona, in Callender, J.F., Wilt, J.C., Clemons, R.E., and James, H.L., eds., Land of Cochise, southeastern Arizona: New Mexico Geological Society 29th Field Conference Guidebook, p. 193-200.
- Ross, C.A., and Tyrrell, W.W., Jr., 1965, Pennsylvanian and Permian fusulinids from the Whetstone Mountains, southeast Arizona: Journal of Paleontology, v. 39, no. 4, p. 615-635.
- Rubel, A.C., 1915-16, Tungsten Second issue: Arizona Bureau of Mines Bulletin no. 11, 17 p.
- Scarborough, R.B., 1981, Radioactive occurrences and uranium production in Arizona Final report: Arizona Bureau of Geology and Mineral Technology Open-File Report 81-01, 297 p., 21 sheets, scales 1:24,000, 1:62,500, 1:125,000 and 1:250,000 [also released as U.S. Department of Energy Report GJBX-143(81)].
- Scarborough, R.B., 1981, Radioactive occurrences and uranium production in Arizona: U.S. Department of Energy Report GJBX-143(81), 297 p., 21 sheets, scales 1:24,000, 1:62,500, 1:125,000 and 1:250,000 [also released as Arizona Bureau of Geology and Mineral Technology Open-File Report 81-01].
- Schafroth, D.W., 1965, Structure and stratigraphy of the Cretaceous rocks south of the Empire Mountains, Pima and Santa Cruz counties, Arizona: Tucson, University of Arizona, Ph.D. dissertation, 135 p.
- Schafroth, D.W., 1968, Stratigraphy of some Cretaceous formations of southeastern Arizona, in Titley, S.R., ed., Southern Arizona Guidebook III: Arizona Geological Society, p. 59-67.
- Schrader, F.C., 1915, Mineral deposits of the Santa Rita and Patagonia Mountains, Arizona, with contributions by J.M. Hill: U.S. Geological Survey Bulletin 582, 373 p., 3 sheets, scale 1:125,000.
- Schreiber, J.F., Jr., Armin, R.A., Connolly, W.M., Stanton, R.J., Jr., Armstrong, A.K., Lyons, T.W., and Wrucke, C.T., 1990, Upper Paleozoic stratigraphy of the Whetstone Mountains, Cochise and Pima Counties, Arizona, in Gehrels, G.E., and Spencer, J.E., eds., Geologic excursions through the Sonoran Desert Region, Arizona and Sonora, Geological Society of America, Cordilleran section, 86th Annual Meeting, Tucson Ariz., March 14-16, 1990, Field-Trip Guidebook: Arizona Geological Survey Special Paper 7, p. 104-113.
- Schumacher, Dietmar, 1978, Devonian stratigraphy and correlations in southeastern Arizona, in Callender, J.F., Wilt, J.C., Clemons, R.E., and James, H.L., eds., Land of Cochise, southeastern Arizona: New Mexico Geological Society 29th Field Conference Guidebook, p. 175-181.
- Schwalen, H.C., 1942, Rainfall and runoff in the upper Santa Cruz River drainage basin: Tucson, University of Arizona, College of Agriculture, Agricultural Experiment Station, Technical Bulletin no. 95, p. 421-472, 1 sheet, scale 1:450,000.

- Shipman, T.C., and Ferguson, C.A., 2003, Geologic Map of the McGrew Spring 7½' Quadrangle, Cochise County, Arizona: Arizona Geological Survey Digital Geologic Map 35 (DGM-35), 1 sheet, scale 1:24,000.
- Silver, L.T., 1978, Precambrian formations and Precambrian history in Cochise County, southeastern Arizona, in Callender, J.F., Wilt, J.C., Clemons, R.E., and James, H.L., eds., Land of Cochise, southeastern Arizona: New Mexico Geological Society 29th Field Conference Guidebook, p. 157-163.
- Skirvin, S.M., 1991, Use of processed Landsat Thematic Mapper data to detect surface soil moisture over mountain pediments, southeastern Arizona: Tucson, University of Arizona, M.S. thesis, 57 p.
- Skotnicki, S.J., 2001, Geologic map of the Mescal 7.5' Quadrangle, Pima and Cochise Counties, Arizona: Arizona Geological Survey Digital Geologic Map Series DGM-09, v. 1.0, 1 CD-ROM (25 p., 1 sheet, scale 1:24,000).
- Soil Conservation Service, Economic Research Service, Forest Service, and Arizona Water Commission, 1977, Santa Cruz-San Pedro River basin, Arizona: Resource inventory: U.S. Department of Agriculture Soil Conservation Service, [350] p.
- Stoyanow, A.A., 1936, Correlation of Arizona Paleozoic formations: Geological Society of America Bulletin, v. 47, p. 459-540.
- Tellman, Barbara, Glass, Clint, Wallace, John, and Fuller, J.E., 2000, An overview of Pima County's watersheds and watercourses: Pima County, Ariz., Sonoran Desert Conservation Plan Report, 215 p.
- Texas Instruments, Inc., 1978, Aerial radiometric and magnetic reconnaissance survey of portions of Arizona-New Mexico Nogales quadrangle, V. 2-E: U.S. Department of Energy Report GJBX-23(79), 210 sheets, scale 1:500,000.
- Thayer, D.W., and Ratkevich, R.P., 1995, In-progress dinosaur excavation in the mid-Cretaceous Turney Ranch Formation, southeastern Arizona, in Boaz, Debra, and others, eds., Proceedings of the Third Annual Fossils of Arizona Symposium, November 18, 1995: Mesa, Ariz., Mesa Southwest Museum, and Southwest Paleontological Society, p. 63-74.
- Thayer, D.W., Ratkevich, R.P., and Krzyzanowski, S.E., 1996, A new dinosaur for the Arizona-Sonora Desert Museum, Tucson, Arizona: Rocks and Minerals, v. 71, no. 1, p. 34-38.
- Titley, S.R., 1968, Southern Arizona The view from Gemini, in Titley, S.R., ed., Southern Arizona Guidebook III: Arizona Geological Society, p. 2-6.
- Tosdal, R.M., Haxel, G.B., and Wright, J.E., 1989, Jurassic geology of the Sonoran Desert region, southern Arizona, southeastern California, and northernmost Sonora: Construction of a continental-margin magmatic arc, in Jenney, J.P., and Reynolds, S.J., eds., Geologic evolution of Arizona: Arizona Geological Society Digest 17, p. 397-434.
- Turner, R.M., 1974, Map showing vegetation in the Tucson area, Arizona: U.S. Geological Survey Miscellaneous Investigations Series Map I-844-H, 1 sheet, scale 1:250,000.
- Tyrrell, W.W., Jr., 1957, Geology of the Whetstone Mountain area, Cochise and Pima Counties, Arizona: New Haven, Conn., Yale University, Ph.D. dissertation, [236 p.], 8 sheets, scale 1:62,500, 31,680, 1:125,000, and 1:528,000.
- U.S. Atomic Energy Commission, and U.S. Geological Survey, 1970, Preliminary reconnaissance for uranium in Apache and Cochise Counties, Arizona, 1950 to 1957: U.S. Atomic Energy Commission Report RME-154, 86 p.
- U.S. Bureau of Mines, 1943, Nunnelley claims, Cochise County, Ariz.: U.S. Bureau of Mines War Minerals Report 312, 4 p.
- U.S. Department of Agriculture, and Arizona Water Commission, comps., 1973, Map of land status in the Tucson area, Arizona: U.S. Geological Survey Miscellaneous Geologic Investigations Map I-844-A, 1 sheet, scale 1:250,000.
- U.S. Geological Survey, 1973, Map showing potential for copper deposits in the eastern three-quarters of the Nogales 20 quadrangle, Tucson area, Arizona: U.S. Geological Survey Miscellaneous Investigations Series Map I-844-G, 1 sheet, scale 1:250,000.
- U.S. Geological Survey, 1978, Land use and land cover and associated maps for Ft. Huachuca, Arizona: U.S. Geological Survey Open-File Report 77-0810, 5 sheets, scale 1:100,000.
- Wenrich, K.J., Chenoweth, W.L., Finch, W.I., and Scarborough, R.B., 1989, Uranium in Arizona, in Jenney, J.P., and Reynolds, S.J., eds., Geologic evolution of Arizona: Arizona Geological Society Digest 17, p. 759-794.
- Wertz, J.B., 1968, Fracture intersectionsa and domes, in Exploration guides in southern Arizona: Western Miner (Vancouver, Western Miner Press), v. 41, Oct. 1968, p. 99-103.
- Wilde, D., and Howard, E.L., 1982, Arizona New Mexico geologic and photogeologic compilation map: Denver, Wilde, Inc., and Terrascan Group, Inc., 1 sheet, scale 1:250,000.
- Wilson, E.D., 1941, Tungsten deposits of Arizona: Arizona Bureau of Mines Bulletin no. 148, 54 p.
- Wilson, E.D., 1941, Tungsten: Arizona Bureau of Mines Circular no. 10, 11 p.
- Wilson, E.D., 1950, Fluorspar in Arizona: Arizona Bureau of Mines Circular no. 15, 13 p.
- Wilson, E.D., 1962, Geologic cross-sections, Section 8, in Moore, R.T., and Wilson, E.D., Geologic cross-sections of Arizona: Arizona Bureau of Mines, 1 sheet [now available as Arizona Geological Survey Map M-7-3].
- Wilson, E.D., Moore, R.T., and O'Haire, R.T., 1960, Geologic map of Pima and Santa Cruz Counties, Arizona: Arizona Bureau of Mines, 1 sheet, scale 1:375,000 [now available as Arizona Geological Survey Map M-3-8].
- Wilson, J.P., 1995, The mining frontier, in Farrell, M.M., and others, Tearing up the ground with splendid results: Historic mining on the Coronado National Forest: U.S. Department of Agriculture, Forest Service, Southwestern Region, Heritage Resources Management Report no. 15, p. 3-26.
- Worl, R.G., Grifitts, W.R., and Van Alstine, R.E., 1976, Colorado-New Mexico-western Texas-southwestern Arizona, in Shawe, D.R., ed., Geology and resources of fluorine in the United States: U.S. Geological Survey Professional Paper 933, p. 48-62.
- Wright, R.J., 1950, Reconnaissance of certain uranium deposits in Arizona: U.S. Atomic Energy Commission Report RMO-679, 21 p.
- Wright, R.J., 1950, Reconnaissance study of certain uranium deposits in Arizona: U.S. Atomic Energy Commission Report RMO-590, 27 p.
- Wrucke, C.T., and Armstrong, A.K., 1984, Geologic map of the Whetstone Roadless Area, Cochise and Pima Counties, Arizona; summary report: U.S. Geological Survey Miscellaneous Field Studies Map MF-1614-B, 1 sheet, scale 1:48,000.
- Wrucke, C.T., and Armstrong, A.K., 1987, Paleozoic stratigraphic section in Dry Canyon, Whetstone Mountains, Cochise County, Arizona, in Hill, M.L., ed., Cordilleran Section of the Geological Society of America: Geological Society of America, Centennial Field Guide Volume 1, p. 29-34.
- Wrucke, C.T., and McColly, R.A., 1984, Whetstone Roadless Area, Arizona, in Marsh, S.P., and others, eds., Wilderness mineral potential - Assessment of mineral resource potential in U.S. Forest Service lands studied 1964-84, v. 1: U.S. Geological Survey Professional Paper 1300, p. 126-129.
- Wrucke, C.T., McColly, R.A., Werschky, R.S., Scott, D.C., Bankey, V.L., Kleinkopf, M.D., Staatz, M.H., and Armstrong, A.K., 1983, Mineral-resource potential map of the Whetstone Roadless Area, Cochise and Pima Counties, Arizona: U.S. Geological Survey Miscellaneous Field Studies Map MF-1614-A, 10 p., 1 sheet, scale 1:48,000.