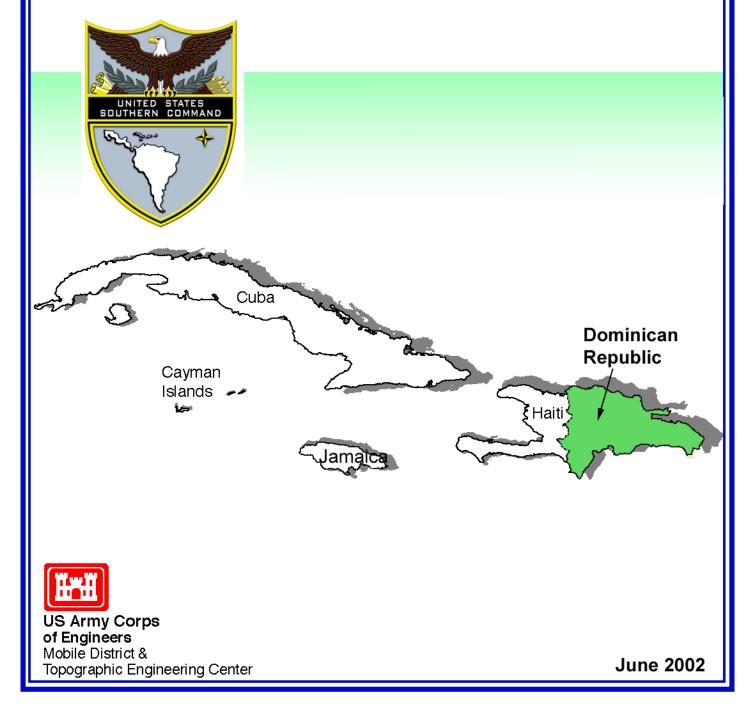
WATER RESOURCES ASSESSMENT OF THE DOMINICAN REPUBLIC



Executive Summary

The Dominican Republic is diverse in relief and climate, which causes a scarcity of water in some areas and abundance of water in other areas of the country. Overall, the Dominican Republic has adequate water resources to meet the demand for potable water, industry, and irrigation. The largest demand for water is for irrigation. However, much water is wasted by irrigation inefficiency, and water discharged back into the streams from irrigation projects is usually high in total dissolved solids, fecal coliform, nitrates, phosphates, pesticides, and herbicides.

Most of the water supply comes from surface water resources (about 67 percent), but a significant amount comes from ground water (about 33 percent). The surface water and shallow ground water aquifers are increasingly polluted with biological and agricultural wastes near and downstream of populated places. Due to the increasing migration of the population to urban centers, such as Santo Domingo and Santiago, biological contamination has been growing. Very little sewage is treated before being discharged into streams, unlined pits, and some wells. Solid waste disposal, also a problem, is usually dumped in unlined pits. In areas with very permeable limestone, these wastes are carried a long distance from the source in the underlying aquifer.

Deforestation, with its devastating environmental consequences, is a large problem in the Dominican Republic. One of the major consequences of deforestation is that many of the reservoirs in the country are significantly silted. Deforestation causes water to run off of the ground surface at a faster rate, causing larger peak flows in streams, and also prevents water from infiltrating into the subsurface. The decreased amount of infiltration into the subsurface causes drier than expected soil conditions, less recharge to aquifers, and less flow from ground water aquifers to streams during the low flow season.

Currently, the National Institute of Hydrological Resources (INDRHI) has the authority to control and regulate surface water and ground water and is in charge of the management and conservation of river basins. However, other government agencies also have responsibility for water resources and supply. Non-government agencies have done some excellent work in the Dominican Republic in environmental research, management, and conservation of river basins. However, overlapping responsibilities and lack of coordination between government agencies, and between non-government agencies and government agencies, has created a duplication of work and inefficient uses of the available resources. With the newly created Secretariat of Environment and Natural Resources, Law 64, hopefully a comprehensive water law will be established that sets the environmental policy of the country. This may also increase the dialog and coordination between government and non-government agencies.

Preface

The Engineer's Office of U.S. Southern Command commissioned the U.S. Army Corps of Engineers District in Mobile, Alabama, and the U.S. Army Corps of Engineers, Topographic Engineering Center in Alexandria, Virginia, to conduct a water resources assessment of the Dominican Republic. This assessment has two objectives: to provide an analysis of the existing water resources and identify some opportunities available to the Government of the Dominican Republic to maximize the use of these resources; the other objective is to provide Dominican Republic and U.S. military planners with accurate information for planning various joint military training exercises and humanitarian civic assistance engineer exercises.

A team consisting of the undersigned water resources specialists from the U.S. Army Corps of Engineers Mobile District and the Topographic Engineering Center conducted the water resources investigations for this report.

Amy E. Harlan Hydrologist Engineer Research and Development Center Topographic Engineering Center Telephone: 703-428-7851 Facsimile: 703-428-6991 Email: amy.e.harlan@usace.army.mil

Alan W. Fong Hydrologist Engineer Research and Development Center Topographic Engineering Center Telephone: 703-428-6935 Facsimile: 703-428-6991 Email: alan.w.fong@usace.army.mil Laura W. Roebuck Geologist and Report Manager Mobile District Telephone: 251-690-3480 Facsimile: 251-690-2674 Email: laura.w.roebuck@sam.usace.army.mil

Contents

Title Pa	age
Executive Summary Preface	
List of Acronyms and Abbreviations	
List of Place Names	
I. Introduction	1
II. Country Profile	2
 A. Geography B. Population and Social Impacts C. Economy D. Flood Control and Flooding E. Legislative Framework 	4 5 6
III. Current Uses of Water Resources	7
A. Water Supply and Distribution 1. Domestic Uses, Needs, and Sanitation	7
a. Urban Areas	
b. Rural Areas 2. Industrial and Commercial Uses and Needs	
3. Agricultural Uses and Needs	11
4. Impact on Health and Consumptive Use B. Hydropower	
C. Stream Gage Network	
D. Waterway Transportation	
E. Recreation	
IV. Existing Water Resources	
A. Surface Water Resources 1. Precipitation and Climate	
2. River Basins	
3. Reservoirs, Lakes, Ponds, and Swamps	23
4. Deforestation Effects and Other Contamination B. Ground Water Resources	
1. Aquifer Definitions and Characteristics.	
2. Hydrogeology	27
a. Alluvial Aquifers (Map Unit 1) b. Limestone Aquifers (Map Unit 2)	27
c. Sedimentary Rock Aquifers (Map Unit 3)	
d. Other Aquifers (Map Units 4, 5, and 6)	28
3. Ground Water Quality	
V. Water Resources Provincial Summary	
A. Introduction B. Water Conditions by Map Unit	
C. Water Conditions by Province and District	

Contents

Page

Title	Page
Provincia de Azua	
Provincia de Baoruco	
Provincia de Barahona	
Provincia de Dajabon	
Distrito Nacional	
Provincia Duarte	
Provincia de Elias Pina	41
Provincia de El Seibo	
Provincia Espaillat	44
Provincia de Hato Mayor	45
Provincia de Independencia	46
Provincia de La Altagracia	
Provincia de La Romana	48
Provincia de La Vega	
Provincia Maria Trinidad Sanchez	
Provincia de Monsenor Nouel	
Provincia de Monte Cristi	
Provincia de Monte Plata	
Provincia de Pedernales	
Provincia de Peravia	
Provincia de Puerto Plata	
Provincia de Salcedo	
Provincia de Samana	
Provincia Sanchez Ramirez	
Provincia de San Cristobal	
Provincia de San Juan	
Provincia de San Pedro de Macoris	
Provincia de Santiago	
Provincia de Santiago Rodriguez	
Provincia de Valverde	
VI. Recommendations	75
A. General	75
B. National Water Resources Management and Policy	75
1. National Water Commission	
2. National Water Law	76
3. Water Resources Council	77
4. Comprehensive Water Resources Evaluations	77
5. National Clearinghouse	77
6. National and International Meetings	77
7. Formulation of Task Forces	
8. Suggested Strategy	
C. Watershed Protection and Management	78
D. Troop Exercise Opportunities	
1. Well Exercises	
2. Small Surface Impoundments	79
E. Water Quality and Supply Involvement	79

Contents

Title	Page
VII. Summary	80
Endnotes	81
Bibliography	92
Figures Figure 1. Country Map Figure 2. Vicinity Map Figure 3. Physiographic Provinces of the Dominican Republic Figure 4. Hydrologic Basins and Gaging Stations Figure 5. Precipitation	2 3 14
TablesTable 1. Population DistributionTable 2. Annual Water DemandsTable 3. Hydropower Statistics for Major Dams	7
Appendix A. List of Officials Consulted and List of Agencies Contacted List of Officials Consulted List of Agencies Contacted	
Appendix B. Glossary Glossary	B-1
Appendix C. Surface Water Resources and Ground Water Resources Tables Table C-1. Surface Water Resources Table C-2. Ground Water Resources	
Figures Figure C-1. Surface Water Resources Figure C-2. Ground Water Resources	

List of Acronyms and Abbreviations Acronyms

CDE	Dominican Electric Corporation
CAASD	Corporation for Water Supply and Sanitation in Santo Domingo
CORASSAN	Corporation for Water Supply and Sanitation in Santiago
CORAAMOCA	Moca Sewerage System Corporation
INAPA	National Institute of Potable Water and Sewerage Systems
INDRHI	National Institute of Hydrological Resources
USACE	U.S. Army Corps of Engineers
USAID	U.S. Agency for International Development

Abbreviations

As BOD CaCO $_3$ Cd Cl CO $_2$ DO DDT F Fe gal/min Hg km	arsenic biological oxygen demand calcium carbonate cadmium chloride carbon dioxide dissolved oxygen dichlorodiphenyltrichloroethane fluoride iron gallons per minute mercury kilometers
km ²	square kilometers
L	liters meters
m ³ /km ² /yr m ³ /s mg/L mL Mm ³ NTU MPN Na PCBs pH SO₄	cubic meters per square kilometer per year cubic meters per second milligrams per liter million cubic meters nephelometric turbidity units most probable number sodium polychlorinated biphenyls hydrogen-ion concentration sulfate
TDS TSS	total dissolved solids total suspended solids

List of Place Names

	Geographic
Place Name	Coordinates
Aguacate Reservoir	
Armando Bermudez (national park)	
Arroyo Comate	
Atlantic Coastal Plain	
Azua, Bani, and San Cristobal Basin (II)	1827N07023W
Azua Plain	
Bahia de Samana (Samana Bay)	1910N06925W
Baitoa	
Вао	
Bao Reservoir	1918N07045W
Boca de los Rios	
Caribbean coastal plain	1840N06919W
Chacuey Reservoir	1937N07132W
Cibao Valley (Valle del Cibao)	1915N07015W
Concepcion de la Vega	1913N07031W
Cordillera Central (mountain range)	1845N07030W
Cordillera Oriental (mountain range)	1855N06915W
Cordillera Septentrional (mountain range)	1945N07115W
Costa Norte Basin (VIII)	1938N07029W
Dajabon (populated place)	1933N07142W
Distrito Nacional (National District)	1833N06950W
Duarte (port)	
El Caobal	1835N07010W
El Corozo	1841N07103W
El Limon	1909N07117W
El Puente	1841N07104W
Gaging Station Near Baitoa	1943N07134W
Gaging Station Near Bao	
Gaging Station Near Boca de los Rios	
Gaging Station Near Concepcion de La Vega	
Gaging Station Near El Caobal	1835N07010W
Gaging Station Near El Limon	
Gaging Station Near El Puente	
Gaging Station Near Guazumal	1856N07116W
Gaging Station Near Hatillo	
Gaging Station Near Hato Viejo	
Gaging Station Near Higuana	
Gaging Station Near La Antonia	
Gaging Station Near Mendez	1829N07029W
Gaging Station Near Palo Verde	1946N07133W
Gaging Station Near Puente San Rafael	1935N07104W
Gaging Station Near San Cristobal	
Gaging Station Near Santiago de los Caballeros	1927N07042W

	Geographic
Place Name	Coordinates
Gaging Station Near Villa Riva	
Gaging Station Near Villa Nizao	
Gaging Station Near Villarpando	
Guazumal	
Haina	
Hatillo	
Hatillo Reservoir	
Hato Viejo	
Higuana	
Higuey Basin (V)	
Hoya de Enriquillo (structural basin)	
Isabel de Torres scientific reserve	
Isla Cabritos (national park)	
Isla Saona	
Jaragua (national park)	1748N07130W
Jiguey Reservoir	1832N07022W
Jimenoa Reservoir	
Jose del Carmen Ramirez (national park)	
La Antonia	
Lago Enriquillo (lake)	
Lago Enriquillo Basin (XIII)	
Laguna de Bavaro (lake)	
Laguna de Rincon (lake)	
Laguna Limon (lake)	
Laguna Oviedo (lake)	
Laguna Redonda (lake)	
Laguna Saladilla (lake)	
Lagunas Redonda and Limon scientific reserve	
La Romana (populated place)	
Las Barias Reservoir	
Los Haitises (national park)	
Lopez-Angostura Reservoir	
Maguaca Reservoir.	
Mendez	
Miches and Sabana de la Mar Basin (VI)	
Monte Cristi (national park)	
Nagua (populated place)	
Palo Verde	
Parque Nacional de Este (national park)	
Pedro Santana	
Peninsula de Samana Basin (VII)	
Pico Duarte (mountain)	
Pieda Gorda Reservoir	1850N07029W
Potrero	
Provincia de Altagracia	
Provincia de Azua	
Provincia de Bahoruco	

	-eoorannic
	Geographic Coordinates
Provincia de Barahona 1	
Provincia de Dajabon	
Provincia de Dajabon	
Provincia de Elias Pina	
Provincia de El Seibo	
Provincia de Espaillat 1	
Provincia de Hato Mayor 1	
Provincia de Independencia 1	
Provincia de La Altagracia 1	
Provincia de La Romana 1	
Provincia de La Vega 1	
Provincia de Maria Trinidad Sanchez 1	
Provincia de Monsenor Noel 1	
Provincia de Monte Cristi 1	940N07125W
Provincia de Monte Plata 1	850N06950W
Provincia de Pedernales 1	804N07130W
Provincia de Peravia1	830N07027W
Provincia de Puerto Plata 1	945N07045W
Provincia de Salcedo1	925N07020W
Provincia de Samana1	915N06927W
Provincia de Sanchez Ramirez 1	900N07010W
Provincia de San Cristobal 1	
Provincia de San Juan 1	
Provincia de San Pedro de Macoris 1	
Provincia de Santiago	
Provincia de Santiago Rodriguez 1	
Provincia de Valverde	
Puente San Rafael	
Rincon Reservoir	
Rio Amina	
Rio Artibonito	
Rio Artibonito Basin (XIV)	
Rio Bao	
Rio Bajabonico	
Rio Boba	
Rio Boya	
•	
Rio Camu	
Rio Chacuey	
Rio Chavon	
Rio Cumayasa	
Rio Dajabon	942INU/145W
Rio Dajabon Basin (XI)	935NU/136W
Rio del Medio 1	
Rio Dulce	
Rio Guayubin 1	
Rio Haina 1	
Rio Isabela 1	831N06954W

	Geographic
Place Name	Coordinates
Rio Jima	1910N07023W
Rio Jimenoa	
Rio La Palma	
Rio Las Cuevas	
Rio Las Damas	
Rio Macasia	
Rio Macoris	
Rio Maguaca Rio El Manguito	
Rio Mao	1935N07103W
Rio Mijo	
Rio Nagua	
Rio Nigua	
Rio Nizaito	
Rio Nizao	
Rio Ocoa	
Rio Ozama	
Rio Ozama Basin (III)	
Rio Pedernales	
Rio San Juan	
Rio Soco	
Rio Yabacao	
Rio Yasica	
Rio Yaque del Norte	
Rio Yaque del Norte Basin (X)	
Rio Yaque del Sur	1817N07106W
Rio Yaque del Sur Basin (XII)	
Rio Yuna	
Rio Yuna Basin (IX)	
Rio Yuma	
Sabana de la Mar (populated place)	1904N06923W
Sabana Yegua Reservoir	1843N07103W
Sabaneta Reservoir	1858N07118W
Samana Peninsula	1915N06925W
San Cristobal	1825N07006W
San Felipe de Puerto Plata	1948N07041W
San Pedro de Macoris and La Romana Basin (IV)	1840N06910W
Santa Barbara de Samana (port)	
Santiago (Santiago de los Caballeros)	1927N07042W
Santo Domingo	
Sierra Baoruco Basin (I)	
Sierra de Bahoruco (national park)	1818N07140W
Sierra de Baoruco (mountain range)	1810N07125W
Sierra de Neiba (mountain range)	
Tavera Reservoir	
Valdesia Reservoir	

. .

	Geographic
Place Name	Coordinates
Valle del Cibao (Cibao Valley)	1915N07015W
Valle de San Juan (San Juan Valley)	1850N07120W
Valle Nuevo (scientific reserve)	1848N07042W
Villa Elisa scientific reserve	1941N07116W
Villa Nizao	1801N07111W
Villa Riva	1911N06955W
Villarpando	1839N07102W

Geographic coordinates for place names and primary features are in degrees and minutes of latitude and longitude. Latitude extends from 0 degrees at the Equator to 90 degrees north or south at the poles. Longitude extends from 0 degrees at the meridian established at Greenwich, England, to 180 degrees east or west established in the Pacific Ocean near the International Date Line. Geographic coordinates list latitude first for Northern (N) or Southern (S) Hemisphere and longitude second for Eastern (E) or Western (W) Hemisphere. For example:

Aguacate Reservoir.....1829N07018W

Geographic coordinates for Aguacate Reservoir that are given as 1829N07018W equal 18° 29' N 70° 18' W and can be written as a latitude of 18 degrees and 29 minutes north and a longitude of 70 degrees and 18 minutes west. Coordinates are approximate. Geographic coordinates are sufficiently accurate for locating features on the country-scale map. Geographic coordinates for rivers are generally at the river mouth.



Figure 1. Country Map

I. Introduction

Water, possibly the world's most indispensable resource, nourishes and sustains all living things. At least 400 million people in the world live in regions with severe water shortages. By the year 2050, shortages are expected to affect 4 billion people. At least 5 million people die every year from water-related illnesses. The projected short supply of usable potable water could result in the most devastating natural disaster since history has been accurately recorded, unless something is done to stop it.^{1,2} Water resources are projected to be among the principal global environmental challenges of the 21st Century.

A direct relationship exists between the abundance of water, population density, and quality of life. As the world's population grows, pressure on the limited water resources grows. Unless water resources are properly managed, scarcity can be a roadblock to economic and social progress. A plentiful supply of water is one of the most important factors in the development of modern societies. The two major issues in the development of water resources are quantity and guality. Availability of water for cleansing is directly related to the control and elimination of disease. The convenience of water improves the quality of life.³ In developing countries, water use drops from 40 liters per day per person when water is supplied to the residence to 15 liters per day per person if the source is 200 meters away. If the water source is more than 1,000 meters away, water use drops to less than 7 liters per day per person.⁴ As well as being in abundant supply, the available water must have specific quality characteristics, such as the low concentration of total dissolved solids (TDS). The TDS concentration of water affects the domestic, industrial, commercial, and agricultural uses of water. The natural nontoxic constituents of water are not a major deterrent to domestic use until the TDS concentration exceeds 1,000 milligrams per liter. As TDS values increase over 1,000 milligrams per liter, the usefulness of water for commercial, industrial, and agricultural uses decreases. In addition to TDS concentrations, other quality factors affect water. These factors include the amount of disease-causing organisms, the presence of manufactured chemical compounds and trace metals, and certain types of natural ions that can be harmful in higher concentrations.

The purpose of this assessment is to document the overall water resources situation in the Dominican Republic. This work involves describing the existing major water resources in the country, identifying special water resources needs and opportunities, documenting ongoing and planned water resources development activities, and suggesting practicable approaches to short- and long-term water resources development. This assessment is the result of an in-country information-gathering trip and of information obtained in the United States. The scope is confined to a "professional opinion," given the size of the country and the host of technical reports available on the various water resources aspects of the Dominican Republic.

This information can be used to support current and potential future investments in managing the water resources of the country and to assist military planners during troop engineering exercises. The surface water and ground water graphics, complemented by the tables in Appendix C, should be useful to water planners as overviews of available water resources on a countrywide scale. The surface water graphic divides the country into surface water regions, based on surface water quantities available. The ground water graphic divides the country into regions with similar ground water characteristics.

In addition to assisting the military planner, this assessment can aid the host nation by highlighting its critical need areas, which supports potential water resources development, preservation, and enhancement funding programs. Highlighted problems are the lack of access to water supply by a significant part of the population, the high population density in Santo

Domingo, the lack of wastewater treatment, the devastating effects of deforestation, and the lack of hydrologic data. Watershed management plans should be enacted to control deforestation and to manage water resources.

Responsibility for overseeing the water resources of the Dominican Republic is shared by several government agencies and institutions. The U.S. Army Corps of Engineers (USACE) assessment team met and consulted with the organizations most influential in deciding priorities and setting goals for the water resources (see Appendix A). Most of these agencies conduct their missions with little or no coordination with other agencies, which creates duplication of work and inefficient use of resources.

II. Country Profile

A. Geography

The Dominican Republic covers about 48,730 square kilometers, which includes land and inland water bodies (see figure 1). The country, in land area comparison, is slightly larger than twice the size of the U.S. state of New Hampshire. About 275 kilometers of the Dominican Republic borders Haiti to the west (see figure 2).

The mountains and valleys of the Dominican Republic divide the country into the northern. the central, and the southwestern regions.⁵ The northern region bordering the Atlantic Ocean consists of the Atlantic coastal plain, the **Cordillera Septentrional** (Northern Mountain Range), the Valle del Cibao (Cibao Valley), and the Samana Peninsula (see figure 3). The Atlantic coastal plain is a narrow strip that extends from the northwestern coast at Monte Cristi to Nagua, northwest of the Samana Peninsula. The Cordillera Septentrional is south of and parallel to the coastal



Figure 2. Vicinity Map

plain. Its highest peaks rise to an elevation of over 1,000 meters. The Valle del Cibao is south of the Cordillera Septentrional. It extends 240 kilometers from the northwest coast to the Bahia de Samana in the east and ranges in width from 15 to 45kilometers. The Samana Peninsula is an eastward extension of the northern region, separated from the Cordillera Septentrional by an area of swampy lowlands. The peninsula is mountainous; its highest elevations reach 600 meters.

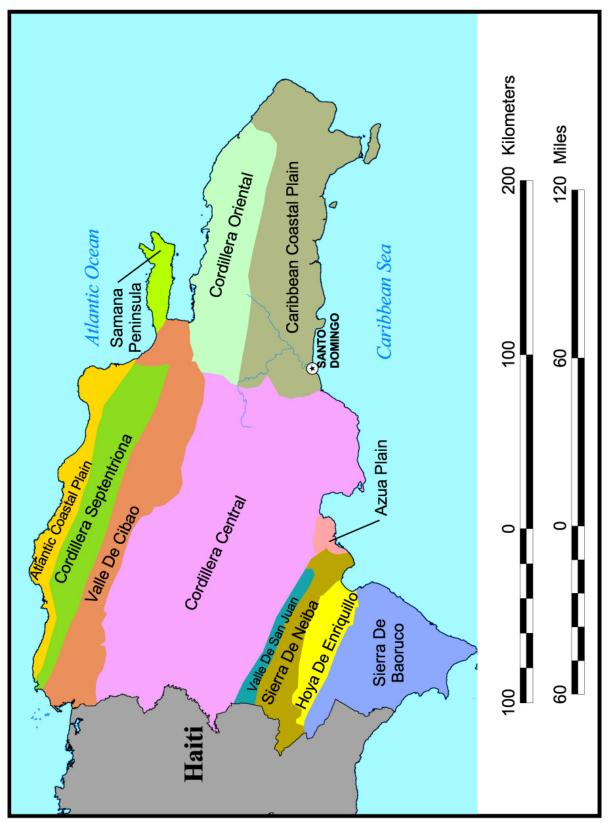


Figure 3. Physiographic Provinces of the Dominican Republic

The central region is dominated by the Cordillera Central (Central Range). Its mountains are 2,000 meters high near the border with Haiti and reaches a height of 3,087 meters at Pico Duarte, the highest point in the country. The Cordillera Oriental (Eastern Range) is an eastern branch of the Cordillera Central. The Caribbean coastal plain is south of the Cordillera Oriental from the mouth of the Rio Haina to the extreme eastern end of the island. The Caribbean coastal plain is 10 to 40 kilometers wide and consists of a series of limestone terraces that gradually rise to a height of 100 to 120 meters at the foothills of the Cordillera Oriental. The Azua Plain is south of the Cordillera Central.

The southwestern region encompasses the Sierra de Neiba, which extends 100 kilometers from the border with Haiti to the Rio Yaque del Sur. The main peaks are about 2,000 meters high, while other peaks range from 1,000 to 1,500 meters. The Hoya de Enriquillo is a structural basin south of the Sierra de Neiba that encompasses Lago Enriquillo, a major saline lake.

The northeastern part of the Dominican Republic separates the two active tectonic plates: the North American plate to the north and the Caribbean plate to the south. The junction between the two plates results in a left-lateral strike-slip fault zone. Previous investigations by the U.S. Geological Survey on radiocarbon analysis of the soil horizons within the Valle del Cibao indicate three large prehistoric (pre-1492) earthquakes that resulted in significant offset along the fault zone from these events.⁶

B. Population and Social Impacts

The population of the Dominican Republic is increasing at a slow annual rate. In 2000, the population totaled about 8,553,744 (see table 1).

The growth rate peaked during the 1950s at 6.1 percent per year. By the mid-1980s, the rate was roughly 2.5 percent annually. Presently, the population growth rate is estimated at 4.7 percent annually.⁷ Much of the urban growth is concentrated within Santo Domingo.

Population is unevenly distributed throughout the country. About one-third of the population lives in the Distrito Nacional. About 20 percent of the population lives in the central part of the Valle del Cibao.

Population growth and rural-to-urban migration strained the capacity of cities to provide housing and amenities. By the mid-1980s, an estimated housing deficit of 400,000 units existed with the greatest need in the Distrito Nacional.⁸ Squatter settlements grew in response to the scarcity of low-cost urban housing.

Brovince or Autonomous Pagion	(Estimated for 2000)	Area (km²)
Province or Autonomous Region Azua	243,157	2,531.77
Bahoruco	124,592	1,282.23
Barahona	179,945	1,739.38
Dajabon Distrito Nacional	78,045	1,020.73
	2,677,056	1,400.79
Duarte	318,151	1,605.35
Elias Pina	66,267	1,426.20
El Seibo	105,447	1,786.80
Espaillat	228,173	839
Hato Mayor	87,595	1,329
Independencia	41,778	2,006.44
La Altagracia	128,627	2,474.34
La Romana	213,628	653.95
La Vega	390,314	2,287
Maria Trinidad Sanchez	142,030	1,271.71
Monsenor Nouel	174,923	992
Monte Cristi	103,711	1,924.35
Monte Plata	174,126	2,633.0
Pedernales	19,698	2,074.53
Peravia	223,273	1,647.73
Puerto Plata	302,799	1,856.90
Salcedo	106,450	440.43
Samana	82,135	853.74
Sanchez Ramirez	194,282	1,196.13
San Cristobal	519,906	1,265.77
San Juan	265,562	3,569.41
San Pedro de Macoris	260,629	1,255.46
Santiago	836,614	2,839
Santiago Rodriguez	65,853	1,111.14
Valverde	198,979	823.38
Total	8,553,744	48,137.66

 Table 1. Population Distribution

Source: Internet, http://www.one/gov.do/proyecciones.htm, Accessed 12 November 2001.

C. Economy

The Dominican Republic's economy experienced dramatic growth over the last decade, even though the economy was hit hard by Hurricane Georges in 1998. Although the country has long been viewed primarily as an exporter of sugar, coffee, tobacco, meats, gold, and silver, in recent years, the service sector has overtaken agriculture and commodities as the economy's largest employer. The strength of the service sector is due to the growth in tourism and free trade zones within the country. Services and government account for 58.7 percent of the labor force, whereas industry and agriculture account for 41.3 percent of the labor force.

The country, however, suffers from marked income inequality. The poorest half of the receives less than one-fifth of the gross national product (GNP), while the richest 10 percent enjoys 40 percent of the GNP. About 25 percent of the population falls below the poverty line. The estimated gross domestic product in the Dominican Republic was \$48.3 billion in 2000. In December 2000, the new Mejia administration passed broad new tax legislation, which it hoped would provide enough revenue to offset rising oil prices and to service foreign debt. Additionally, a trade deficit existed between imports and exports in 2000. Exports accounted for \$5.8 billion and included sugar, coffee, cocoa, tobacco, beans, bananas, cattle, dairy products, nickel, gold, and silver primarily to the United States. Imports accounted for \$9.6 billion and

included foodstuffs, petroleum, cotton, chemicals, and pharmaceuticals, also primarily from the United States.

D. Flood Control and Flooding

Flash floods occur frequently from June to October and are a constant threat to low-lying areas. The Dominican National Planning Office deals with flood control issues for the country.⁹ The government has established regulatory, as well as public participatory measures to address natural disasters. However, no disaster emergency fund has been established, and a plan that integrates disaster policy into the national development planning process has yet to be developed.¹⁰

On 22 September 1998, Hurricane Georges brought heavy rains to nearly 70 percent of the country. Damages to farms, roads, and buildings surpassed \$1.2 billion.¹¹ Between 20 and 25 September 1998, rainfall totaled nearly 500 milimeters.¹² The effect of such a hurricane is magnified within a country with extensive deforestation. In 1998, forest cover made up 27 percent of the country.¹³ Roots from trees generally prevent excessive sediment erosion and runoff. Without trees, vast amounts of eroded soil are washed into lakes and rivers. This results in the silting of these water bodies, which hinders their ability to carry water away and results in additional flooding. Flooding triggers landslides, increases water and food contamination, and also destroys the physical infrastructure (roads, houses, schools, etc.) of the country.

E. Legislative Framework

The Dominican Republic lacks a comprehensive water policy. Various agencies and nongovernmental organizations share the responsibility for overseeing the water resources and supplies. Deficiencies within the country's water resources infrastructure include the lack of water quality criteria for streams, the lack of ground water contamination standards, and the lack of enforcement to treat all wastewater discharge or effluent.

A few government agencies are involved with limited management of water resources.¹⁴ The National Institute of Hydrological Resources (INDRHI) and other agencies have been given specific mandates for managing hydrographic regions. Although INDRHI manages irrigation systems throughout the country, it is gradually delegating some of this responsibility to the Juntas (local governing boards). The National Institute for Potable Water and Sewage Systems (INAPA) provides sanitary sewer service for rural communities. The newly created Environment and Natural Resources Institute manages watersheds, and is developing a national environmental action plan.

The creation of the Secretariat of the Environment and Natural Resources in August 2000 (as Law 64) integrated the Secretariat and other public institutions with environmental functions. It also established a series of environmental policies to which the private sector and current and successive governments must adapt. Law 64 created a judicial system for the defense and protection of the environment, which is housed administratively in the Office of the Attorney General. This law seeks to identify and hold accountable the parties responsible for damage to the environment.

Non-governmental organizations are an existing institutional resource that can carry out actions beneficial to the sustainability of water resources in the Dominican Republic.¹⁵ These organizations also contribute to public awareness and academic research concerning these water resources. The Junta de Ocoa is developing 18 small irrigation projects with plans for

17 more. The Junta Agroempresarial Dominicana Inc. is improving water quality of the Rio Ozama. The Pedro Henriquez Urena University is also diagnosing water pollution of the Rio Ozama and the Rio Yaque del Norte and assisting the INDRHI with the management of watersheds.

III. Current Uses of Water Resources

A. Water Supply and Distribution

According to a 1998 sectoral analysis on potable water and sanitation in the Dominican Republic, there is ample of water available for domestic, agricultural, and industrial uses. However, this water is unevenly distributed and shortages may occur, especially in areas where irrigation water is in great demand, such as in the Cibao Valley, the Azua plain, and the plains east of Lago Enriquillo. Annual precipitation averages 1,500 millimeters; however, annual precipitation ranges from less than 500 millimeters in the northwest and southwest to over 2,500 millimeters in the northeast part of the country.¹⁶ Precipitation produces about 73 billion cubic meters of water per year. Of this amount, about 51 billion cubic meters of water is lost by evapotranspiration. The remaining 22 billion cubic meters supplies streams and lakes and infiltrates into the subsurface, recharging the ground water.¹⁷ The Rio Yaque del Norte and the Rio Yuna-Canu watersheds are the largest in the country, providing 25 and 20 percent of the runoff for the country, respectively.¹⁸ Most of the ground water resources are in the southern part of the country, such as the Rio Ozama and the Rio Yague del Sur Basins. In the southern part of the country, recharge to the underlying aguifers may be greater than 2.2 billion cubic meters per year.¹⁹ Surface water plays an important role for hydropower, irrigation, and domestic needs, whereas ground water plays an important role for industrial and domestic needs. See table 2 for further details on annual water demands.

Type of Use	Quantity of Water (Mm ³)
Domestic	1,450
Irrigation	7,500
Tourism	40
Cattle Activities	45
Environmental	500
Industrial	305

Sources: Tomas Gonzalez, *The Water in Dominican Republic*, Santo Domingo: Instituto Nacional de Aguas Potables y Alcantarillados, No date.

International Resources Group, Ltd. *Dominican Republic Environmental Assessment*. Contract No. PCE-I-00-96-00002-00, Santo Domingo: U.S. Agency of International Development, September 2001.

1. Domestic Uses, Needs, and Sanitation

About 48 percent of the population is connected to public water supply systems. The connections are via water taps either within or outside of homes on private plots of land. Approximately 39 percent of the population is supplied with water by rainfall catchment systems, protected springs, public standpipes, boreholes with hand pumps, or protected wells. These types of water supplies are within 200 meters of homes they serve and provide at least 20 liters

of safe water per person, per day. Close to 12 percent of the total population does not have potable water supply service and may be using untreated water from rivers, springs, rainwater catchment systems, and wells. Some of the population may travel greater than 200 meters to public water supplies. Water quality standards are less strict than those of the World Health Organization.²⁰

Identified problems which occur in the domestic water supply sector include:

- Inadequate or poor legal and institutional framework;
- Inadequate operation and maintenance of equipment, which causes intermittent water service;
- Lack of trained professionals and technicians;
- Deterioration in water quality resulting from over pumping, pollution from fertilizers, human and animal wastes, and other pollutants;
- Insufficient knowledge of water resources;
- Deficiency of water resources in some areas, which requires the transfer of water from one basin to another;
- Inadequate cost-recovery framework;
- Lack of definite government policy and lack of planning;
- Funding limitations; and,
- Logistical problems.

Many of the same problems that are identified for the domestic water supply sector also apply to the sanitary sector. This affects the sanitation of drinking water because many water sources are biologically contaminated by human and animal wastes. On the national level, about 20 percent of the population is connected to a public sewerage system, and about 70 percent of the population uses public or private septic systems or latrines, ²¹ which are used by most of the population. Nationwide, only a small amount of wastewater collected by sewers is treated.

The potable water supply and sewer collection and disposal services fall under the responsibility of the National Institute of Potable Water Supply and Sewerage Service (INAPA). Exceptions are urban areas such as Santo Domingo, in which the Corporation for Water Supply and Sanitation in Santo Domingo (CAASD) provides these services. In Santiago, the Corporation for Water Supply and Sanitation in Santiago (CORASSAN) provides these services. Other exceptions are in La Romana, where La Romana Sewerage System Corporation is responsible for sewerage services, and in the Provincia de Espaillat, where Moca Sewerage System Corporation (CORAAMOCA) is responsible for the sewerage service. The quality of water in the Dominican Republic is declining. The coverage and supply of water and sanitary services have not met the demand or the expectations of the public (for good service and access to these services). Most water supply and sanitation services are funded and run by the Government. From 1996 to 1998, the annual investment for the potable water and sanitation sector was only 7.9 percent of the social expenses for the country.²² Except for CORASSAN, all government institutions involved in the sanitation and water supply services operate at a deficit.

a. Urban Areas

In urban areas, 62 percent of the people have a connection to a public water system and 35 percent of the people have access to a public water supply point within 200 meters of their home. ²³ Even though there have been great efforts to supply the public with drinking water, nearly 850,000 people in cities are still without connection to water supplies.²⁴ In addition, only 31 percent of the population has access to a public sewerage system. ²⁵ These deficiencies are largely due to demographic changes. In the last 20 years, most of the Dominican Republic

population has migrated from rural areas to over 65 percent residing in cities.²⁶ With this rapid migration, the water and sewerage infrastructure has not correspondingly increased in size.

Perhaps the city with the most acute water and sewerage system problems is the capital, Santo Domingo. The city contains about one-half of the country's urban population and almost one-third of the total national population. Immigration to this city is exceeding the water and sewerage capacity by ten-fold.^{27,28} There, CAASD is responsible for supplying the Santo Domingo with a potable water supply and a sanitary sewerage system.

About 67 percent of the water supply for Santo Domingo comes from surface water, and 33 percent comes from ground water.²⁹ The surface water supply comes from many sources, such as the Valdesia Reservoir (about 6 cubic meters per second) on the Rio Nizao, the Rio Haina (about 4 cubic meters per second), Rio Isabela (about 0.5 cubic meter per second), and from various small streams.³⁰ Several well fields also supply water to the city. Plans exist to create another well field with 25 wells that will each produce 1 cubic meter per second of water for the city.³¹ Also planned is a diversion from the Rio Ozama that will divert about 4 cubic meters per second for potable water supply.³² This water is treated and placed in the water supply system. About 40 to 60 percent of the water produced is lost; about 30 percent of this loss is probably due to household and business waste.³³ In an effort to better monitor the distribution system, the city is installing water meters to determine the quantities that are being dispensed and how much of these quantities are reaching their destinations. Current estimations show 20 to 30 percent is lost from the distribution system.³⁴ Typically, water is available for 18 hours per day in Santo Domingo.³⁵

Sewerage systems in Santo Domingo are very poor; only 27 percent of the population has access to service.³⁶ The rest of the population uses septic systems, latrines, or no form of managed waste disposal. The city has 14 waste treatment facilities, but none are working properly due to lack of finances, untrained personnel, and lack of demand from the public or from politicians for improvement.³⁷ The major concerns are the marginal districts of the city such as Gualey, Guachupita, Los Guandules, 24 de Abril, Simon Bolivar, Capotillo, Cristo Rey, and Los Alcarrizos. These districts are sites of large, dense populations of poor urban dwellers, who mostly live in one-room houses. Sewage disposal is usually in open drains or latrines. In some places, the latrines are bottomless and perched over streams. Hotels have been known to inject wastewater into wells, contaminating the ground water aguifers. Overflowing sewage drains, cross contamination with potable water supplies, and the storm drainage system are other major concerns in Santo Domingo. The storm drainage system does not have the capacity to carry water from storms and often becomes clogged with garbage and other debris. Rainfall that enters the storm drainage system is often contaminated with sediment, heavy metals, bacteria, oil, grease, rubber, organic matter, and other pollutants from industries and households. Wastewater from the waste treatment facilities, households, and the storm drainage system is being discharged into the ocean, the Rio Ozama and the Rio Isabela with little to no treatment. This water has high amounts of fecal coliform, nitrates, phosphates, and other contaminants.

About 15 percent of the population of the Dominican Republic lives in Santiago, in the northcentral part of the country.³⁸ CORAASAN is responsible for supplying the city with water and a sanitary sewerage system. An estimated 44 percent of the water in the water supply system cannot be accounted for. Of that amount, 38 percent is physically lost from the system.³⁹ Also, 77 percent of homes have water meters to monitor use and to charge accordingly. Perhaps this is the reason that CORAASAN is the only government agency in the water supply and sanitation sector that is not operating with a deficit. In Santiago, about 75 percent of the population is connected to a public sewerage system.⁴⁰ INAPA supplies smaller urban areas with potable water and sanitary sewerage service. About 140 water purification plants (54 rapid filtration and 86 slow filtration) exist in the Dominican Republic; many more are under construction to supply cities and towns.⁴¹ However, many of the smaller urban areas rely on private wells, bottled water, water delivery trucks, and sometimes rainfall catchments to supply potable water needs, and many smaller urban areas have no sanitary sewerage service.

Urban centers are also dealing with inadequate solid waste disposal, which contaminates the surface water. Private companies handle solid waste removal. However, adequate waste disposal service to all urban centers is lacking. Local governments and health ministries in urban centers, such as Santo Domingo, have programs to encourage people to dispose of solid wastes to prevent or reduce the incidence of diseases and to prevent water contamination. About 98 percent of all solid waste nationwide is deposited in open, unlined pits.⁴² When it rains, the water percolates through the waste and picks up or dissolves organic matter, nitrates, chlorides, sulfates, oil, and other wastes. If the underlying rock is very permeable, the water will percolate down through the bedrock and contaminate the subsurface aquifer. Depending on how permeable the bedrock is, the contaminants can spread much farther than the extent of a pit. The slope of the water table generally mirrors the elevation of the ground surface. Therefore, the contaminants will probably flow down slope from a pit. This is a large problem in the southeastern coastal areas, where the underlying bedrock is very permeable limestone and the ground water table is very shallow.

b. Rural Areas

In rural areas, about 25 percent of the population is connected to a public water supply system. However, about 48 percent of the population has access to a public water supply, at less than 200 meters from the user's home. This public water supply may be a rainwater collection point, a public standpipe, borehole with a hand pump, or a protected well. Other people may use untreated water from streams, ponds, rooftop catchments, and in some places wells, or may travel more than 200 meters for water.⁴³ Water treatment usually only consists of chlorination. Due to the low population density in rural areas, the cost of providing potable water service is usually much greater than in urban areas, and since incomes in many rural areas are less, people may find it hard to afford high-quality service.

2. Industrial and Commercial Uses and Needs

Traditionally, the agricultural industry has employed the most people in the Dominican Republic. While this sector remains very important for domestic consumption and for export, the service industry is now the leading employer, mainly due to free-trade zones and tourism. Free-trade zones have also promoted the growth of industries. These zones are areas where imports from other countries can be sold without any import duties, trade quotas, or other restrictions, and goods from companies in the Dominican Republic can be sold to the other countries without restrictions (mainly the United States).

In 1999, 32.2 percent of the gross domestic product was generated from the industry sector, and the current industrial demand for water is 40 million cubic meters per year. About 70 percent of the 7,000 registered industries and commercial businesses are in Santo Domingo, which has created some water quality problems.⁴⁴ An estimated 90 percent of the industries in the country discharge wastewater to sewers or water bodies without any treatment.⁴⁵ For example, a 1993 study found that the Rio Ozama, which flows through Santo Domingo, contained elevated levels of chloride, lead, iron, and nickel, due to industrial discharges.⁴⁶

3. Agricultural Uses and Needs

Irrigation is very important in the Dominican Republic because of the seasonal and geographical variations in rainfall. One of the most important areas for crop growth, the Cibao Valley, in the Yaque del Norte basin, is one of the driest areas in the country. Crops need irrigation because the rainfall generally ranges from 500 millimeters per year in the western part of the valley to 1,000 millimeters per year in the eastern part.⁴⁷ Other areas requiring intense irrigation are in the Rio Yuna Basin and a broad area that stretches from the border with Haiti in Lago Enriquillo Basin through the middle to lower reaches of the Rio Yaque del Sur Basin, which includes the Azua, Bani, and San Cristobal Basin.

The Dominican Republic has the second largest irrigated area among Caribbean and Central American countries after Cuba. In 2000, about 275,000 hectares of land were irrigated and another 319,302 hectares could be developed for irrigation.⁴⁸ About 85 percent of water demand in the country is for irrigation water.⁴⁹ However, current irrigation systems are very inefficient, and only about 18 to 20 percent of the irrigation water is beneficially used to grow crops.⁵⁰ This inefficiency is due to several factors: canal infrastructure and its state of repair, high evaporation rates, the methods used for applying water to crops, the management of the canal system, and the education or skill of the farmers applying the water.

The canal infrastructure, its state of repair, and the methods used for applying water to crops are very important to water efficiency. For instance, some canals are unlined and much of the water leaks into the subsurface. Other problems include drainage problems, neglect of canals, and in some areas, the chaotic construction by farmers of feeder canals on the main canals. The methods used to apply irrigation water are also very inefficient. Most farmers in the country use furrow or flood irrigation methods. The furrow method has an unlined furrow or small ditch constructed in between rows of crops. If the soil is not the proper type, much of the water will be absorbed before reaching the end of the row. This method can cause the buildup of salts in the soil. Flood irrigation occurs when the entire field is flooded. This method usually causes runoff and has the potential to leach important nutrients from the soil. Generally, more efficient methods such as drip irrigation are only used in scientific or specially funded projects.

Farmers often over-water their fields. For farmers that have little experience with irrigation, the overuse of water can lead to the salinization or leaching of soils, increasing runoff from fields, and the raising of the water table. As soils become more saline, the productivity of the land decreases and can become useless. In the Rio Yaque del Norte Basin, a total area of 102,609 hectares is irrigated, and 48 percent of this land is slightly to very strongly saline.⁵¹ Much of the land in the drier, more arid lower basin is slightly to very strongly saline, while much of the irrigated land in the upper basin near Santiago is generally not saline.

Other areas that have experienced salinity problems are the Azua Plain, the plain between Lago Enriquillo and Laguna de Rincon, and areas around Lago Enriquillo. Poor drainage and the reuse of irrigation water, which increases the dissolved salt content of the water, can also cause salinization of soils. Reuse of irrigation water also causes the water to contain higher levels of pesticides, fertilizers, and other nutrients. Leaching of nutrients from soils usually occurs with flood irrigation, where the nutrients are flushed out of the soil because of excessive water use. This is good in some places with a buildup of soluble salts; however, when nutrients are flushed out of the soil, more fertilizers need to be applied to the soil to maintain productivity. Due to the increase in fertilizers, the amount of nitrates and phosphates in the surface water runoff increases and contaminates streams. Overuse of irrigation water also raises the water table, causing the unconfined aquifer to be contaminated with biological and chemical wastes (pesticides).

Significant improvements have been made in the efficiency of canal systems due to local associations called the Junta de Regentes (Board of Regents). These associations are elected. The election process for each association begins with a group of 10 to 15 farmers that is served by a common outlet.⁵² In general, when under governmental control, only 15 percent of the fees for water supply were collected; these associations generally collect 60 to 85 percent of the fees.⁵³ Under the management of the Junta de Regentes, and their success in collecting fees, the canals are generally better maintained, and water loss prevention is promoted to the farmers. Some Junta de Regentes are also able to buy modern water management equipment and to offer scholarships for members to study water management technology.

4. Impact on Health and Consumptive Use

Even though the Dominican Republic has an abundance of natural resources, a large labor force, a favorable geographical location, and a growing economy, it has some of the worst health conditions in Central America. For instance, 56 out of every 1,000 children (live births) die before the age of five (1999 estimate).⁵⁴ This mortality rate is due to poor prenatal care and the lack of vaccinations for preventable illnesses in children.

The availability and quality of drinking water directly affects the health of a population and the quality of life. Due to inadequate sewer and wastewater treatment facilities, deficiencies in potable water supplies, lack of quality controls, and water source protection, several water-transmitted diseases are common, such as acute diarrhea, typhoid fever, hepatitis, and paratyphoid fever. Due to the high incidence of water-transmitted diseases, a large part of the urban population has begun to use bottled water. In 1995 an estimated 40 percent of the urban population used bottled water, even though the cost is much greater than the water supplied through the city water systems.⁵⁵

B. Hydropower

The Dominican Electric Corporation (Corporacion Dominicana de Electricidad (CDE)) is responsible for the electricity production in the Dominican Republic. Hydroelectricity supplies the country with 27.62 percent of its electricity demands. See table 3 for further details. The Dominican Republic contains an extensive network of streams and valleys that would make ideal locations for dams for hydroelectric production. In fact, many dams and reservoirs have been built or are in the planning stage to increase electricity production. This is necessary because other sources of energy, such as fossil fuel resources, are lacking and must be imported. Two of the largest threats to the current production of hydroelectric power are deforestation and the destruction of watersheds, which causes massive erosion to fill reservoirs and rapidly wears down turbines and other machine parts.

Dam Name	Stream	Dam Height (m)	Dam Type	Reservoir Capacity (MCM)	Installed Capacity (MW)	Power Generation (GW-h/yr)
Taveras	Rio Yaque del Norte	80.0	Earthen	137.10	96.0	220
Lopez-Angostura	Rio Bao	20.0	Earthen	4.40	18.9	120
Jimenoa	Rio Jimenoa	14.5	Gravity	0.03	8.6	40
Moncion	Rio Mao	120.0	Rock	369.40	45.0	158
Contraembalse Moncion	Rio Mao	19.0	Reinforced Concrete	7.60	3.2	15
Hatillo	Rio Yuna	50.0	Earthen	375.30	8.0	50
Rincon	Rio Jima	54.0	Gravity	60.10	10.1	30
Rio Blanco	Rio Blanco	43.0	Gravity	1.10	25.0	108
Sabana Yegua	Rio Yaque del Sur	76.0	Earthen	422.30	12.5	30
Sabaneta	Rio San Juan	70.0	Earthen	63.10	6.4	25
Las Damas	Rio Las Damas	15.0	Gravity	0.04	7.5	25
Jiguey	Rio Nizao	110.0	Arc	167.20	98.0	202
Aguacate	Rio Nizao	48.0	Gravity	4.30	52.0	208
Valdesia	Rio Nizao	78.0	Buttress	187.00	54.0	80

Table 3. Hydropower Statistics for Major Dams

Source: Corporacion Dominicana de Electricidad, Internet, http://www.cde.gov.do, Accessed August 2001.

C. Stream Gage Network

By 1967, 90 stream gaging stations had been established; however, it is unclear how many of these stations are still in operation today. Of this total number, 30 stations are automatic recording stations and the rest are manual stations that must be read.⁵⁶ Historically, technicians recorded flow and turbidity measurements twice a day. However, due to a lack of funding and personnel, many historical records are discontinuous and may have been read wrong. Currently, some of the stream gaging stations may be buried with silt and poorly maintained, making it difficult to take measurements. See figure 4 for further details on the hydrologic basins and stream gaging stations.

D. Waterway Transportation

Most of the rivers in the Dominican Republic are not navigable; however, some rivers are navigable for short distances. The Rio Ozama is navigable for a short distance, and can accommodate large cruise ships and commercial cargos. Other ports that accommodate tourist ships and commercial cargoes are San Felipe de Puerto Plata, Santa Barbara de Samana, Duarte, and La Romana. A port at Haina, west of Santo Domingo, handles a large part of the commercial and industrial cargo for the country.

E. Recreation

About 14 percent of the surface area of the Dominican Republic is either a national park, or a scientific reserve.⁵⁷ This percentage may be slightly lower due to the Dominican Government allowing the people to settle on land in the Valle Nuevo Scientific Reserve. Some of the major

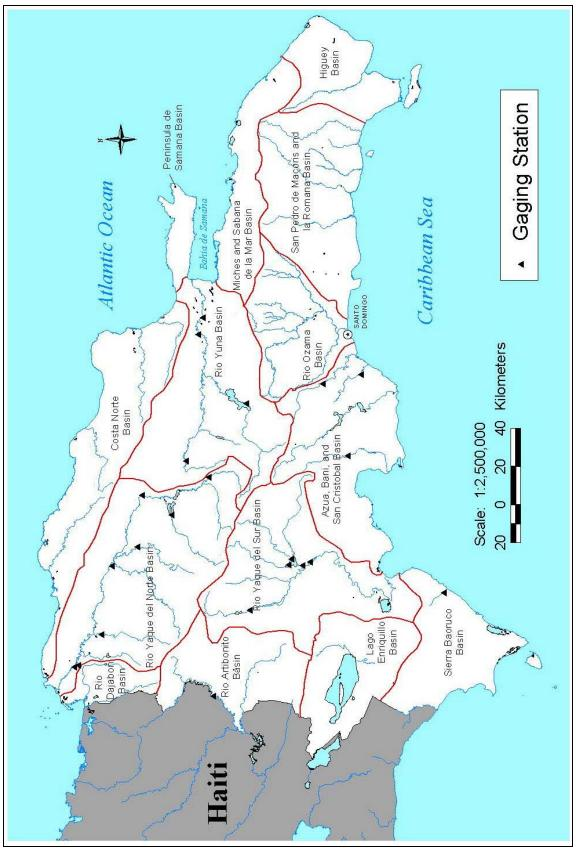


Figure 4. Hydrologic Basins and Gaging Stations

national parks are Isla Cabritos, Sierra de Bahoruco, Jaragua, Monte Cristi, Armando Bermudez, Jose del Carmen Ramirez, Los Haitises, and the Parque Nacional de Este. Major scientific reserves are the Villa Elisa, Isabel de Torres, Ebano Verde (generally south west of Concepcion de La Vega), Laguna de Rincon, and the Lagunas Redonda and Limon Scientific Reserve. Even though there are a large number of national parks, the infrastructure for maintaining the parks is rudimentary. Visitors or tourists must not expect any services and must carry their own water and other supplies. However, these parks display some spectacular scenery, from semiarid deserts to high mountains that have tropical forests on their slopes. Two parks, the Armando Bermudez and the Jose del Carmen Ramirez National Parks, are located in the upper watershed of the Cordillera Central, a huge mountain chain in central Dominican Republic. These parks, which contain the watersheds for the Rio Yaque del Norte, the Rio Yaque del Sur, and the Rio Yuna, are serving an important function for the country because they have been largely reforested. As a result, erosion and surface water runoff are being controlled, and the spread of biological and chemical contamination from household and agricultural wastes is decreasing.

Most of the tourism growth has been due to the beaches. Between 1994 and 1998, the hotel, bar, and restaurant community grew about 13 percent annually.⁵⁸ This increase has been good for the economy, but has increased demands for water and sewerage services. Many resorts have their own water purification and sewerage systems. However, some of these hotels are injecting wastes into existing wells without providing treatment, thus further contaminating the aquifer.

IV. Existing Water Resources

A. Surface Water Resources

1. Precipitation and Climate

The climate can be generally characterized as tropical. In general, the wet, humid season occurs from April to October and the dry season occurs from November to March. In some parts of the interior of the country, there are two wet seasons, one in May or June and the other in September or October. On the southern coastal plain, the wet season is from August to October. Another notable exception is San Felipe de Puerto Plata, where the rainy months are from October to May. Due to the influence of topography and trade winds, parts of the Dominican Republic are considered arid and other parts are considered humid. The most arid parts of the country are in the northwest and the southwest. In the northwest, the lower part of the Rio Yaque del Norte river basin is arid. In the southwest, the southern part of the Sierra Baoruco Basin is arid, and an area that stretches roughly east-west from Lago Enriquillo to the Rio Ocoa is arid. To a large extent, precipitation is influenced by four major mountain ranges that cause the average annual rainfall to vary from less than 508 millimeters to greater than 2,540 millimeters.⁵⁹ These mountain ranges generally extend in a northwest to southeast direction. Northeasterly (January) to east (July) trade winds bring moisture to the northern slopes of these mountains throughout the year, and less precipitation to the southern slopes and interior valleys in winter. However, some of the southern mountain slopes in the southern part of the country receive large amounts of precipitation. Precipitation amounts significantly depend on elevation; higher elevations receive more precipitation than lower elevations.

Catastrophic storms, such as tropical storms and hurricanes have frequently devastated the country. Tropical storms generally have wind speeds less than 122 kilometers per hour, and

deposit large amounts of rain on the island. These storms can occur in any month; however, the largest number of storms occur in September. On average, the Dominican Republic has 8 tropical storms per year.⁶⁰ Hurricanes, storms that have wind speeds greater than 122 kilometers per hour, generally occur between June and November. The storms affect the entire island, but generally the most destruction occurs on the southern coast where the hurricanes are more likely to come ashore. Hurricanes have damaging winds, which have been recorded as high as 244 kilometers per hour and cause tidal waves that have been recorded as high as 5 meters above mean sea level. These storms also deluge the country with huge amounts of rain, which may exceed 750 millimeters in a 24-hour period.⁶¹ This large volume of water causes wide-spread flooding, erosion, landslides, and mudslides. On average, a hurricane hits the country once every 2 years.⁶²

The average annual temperature generally ranges from 24 to 27 degrees Centigrade (75 to 80 degrees Fahrenheit), with August the hottest month and January the coolest month. Temperatures have very little variation, with the monthly average temperatures varying from the average annual temperature by 2 degrees Centigrade (6 degrees Fahrenheit).⁶³ Exceptions are in protected valleys where high temperatures of 40 degrees Centigrade (104 degrees Fahrenheit) are common and in the highest mountains where lows near 0 degrees Centigrade (32 degrees Fahrenheit) are common.⁶⁴

2. River Basins

The country can be divided into 14 hydrological basins that vary in topography and surface water resources. All surface water in streams is fresh, except when influenced by tides. These streams generally drain from the four major mountain ranges: Cordillera Central, Sierra de Baoruco, Cordillera Septentrional, and Sierra de Neiba. Due to deforestation, streams draining these mountains are generally flashy, meaning that they rapidly rise in response to rainfall until they reach their peak flow, and then quickly drop back to their original flow patterns. This rapid response to rainfall causes erosion and short duration floods. It also causes drier soil conditions than would normally be expected, because precipitation runs off and does not have a chance to infiltrate into the subsurface. This may also cause sediment to be deposited in the lower reaches of the river, building up the riverbed and increasing the intensity of flooding. Ponds and lakes are usually found near the coast and can range from fresh to saline. Mangrove swamps and marshes are also along the coast and usually contain brackish to saline water. However, fresh surface water may exist where streams enter these areas. In general, these streams, lakes, marshes, and mangrove swamps provide an abundant supply of surface water.

See figure 5 for further details on precipitation, and see table C-1 and figure C-1 for further details on surface water resources.

The Sierra Baoruco Basin (I) is in the most southwestern part of the country. The northern part of this basin contains the mountain range, Sierra de Baoruco. These mountains generally extend northwest to northeast, and local relief is generally greater than 610 meters. Many peaks in this mountain range are over 1,372 meters. Slopes on the southern side of these mountains generally range from 45 to 75 percent. South of the Sierra de Baoruco, the topography becomes a flat, relatively featureless plain, with local relief generally less than 152 meters and slopes of less than 10 percent.⁶⁵ Topography, precipitation, and stream characteristics vary greatly in the Sierra Baoruco Basin. In the Sierra de Baoruco, annual precipitation is in excess of 2,000 millimeters, but in the southern plains the annual precipitation drops to about 750 millimeters.⁶⁶ Streams in the Sierra de Baoruco are generally youthful, with steep gradients and riverbanks.

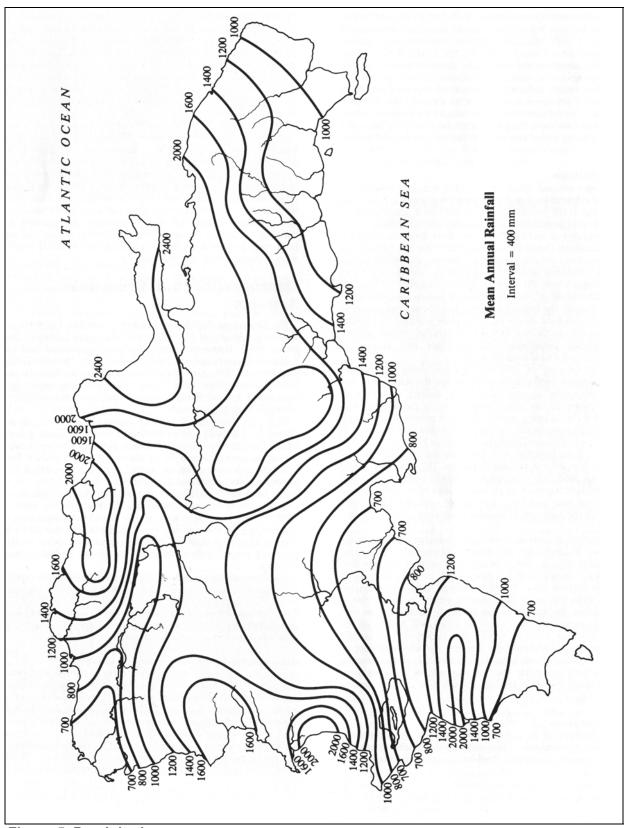


Figure 5. Precipitation Source: Gustavo Antonini, et al., *The Dominican Republic: A Country Environmental Profile*, McLean, Virginia: JRB Associates, July 1981, p. 12.

Streams in these mountains rise rapidly in response to precipitation. These streams may go dry during the low flow period. Streams that flow east from the mountains may reach the Caribbean Sea; however, streams that flow to the south quickly disappear by evaporation and by being absorbed by the underlying permeable limestone. The only perennial streams in this basin are the Rio Nizaito, which contains very small to small quantities of fresh water, and Rio Pedernales, which contains very small quantities of fresh water. Enormous quantities of saline water are available from Laguna Oviedo and from numerous elongated small ponds on the southernmost tip of the island. Brackish to saline water may be found in the mangrove swamp to the northeast of Laguna Oviedo and near the elongated ponds on the southern coast.

The Azua, Bani, and San Cristobal Basin (II) is in the south just east of Santo Domingo, and west of the Rio Yaque del Sur. The northern part of the basin is in the Cordillera Central. Local relief is generally greater than 610 meters and generally has slopes of greater than 35 percent. Toward the coast, the topography becomes hilly and levels out to coastal plains; the local relief is less than 152 meters and slopes are generally less than 10 percent.⁶⁷ Annual precipitation is highest (2.250 millimeters) in the upper elevations and decreases progressively (750 millimeters) toward the coast and the western part of the basin.⁶⁸ Streams in this basin, especially in their upper courses, tend to rise rapidly after heavy rainfall and then guickly return to their original flow patterns. Very large quantities of fresh water are available from the Aguacate, Las Barias, Jiguey, and Valdesia Reservoirs, which are located on the Rio Nizao. However, these reservoirs are significantly reduced in capacity because of the enormous amount of sediment that is carried by the Rio Nizao. The largest reservoir, Valdesia Reservoir, has lost 26.1 percent of its capacity from sedimentation.⁶⁹ About 6.3 cubic meters per second is diverted from Valdesia Reservoir by a canal for the potable water supply in Santo Domingo.⁷⁰ The largest stream in this basin is the Rio Nizao, which has small to moderate guantities of fresh water perennially available. However, there is very little discharge of the Rio Nizao due to diversions for irrigation. The Rio Haina has small to moderate quantities of fresh water perennially available. About 0.63 cubic meters per second is diverted from the Rio Haina to supply Santo Domingo.⁷¹ This water is biologically contaminated from cattle ranching directly north of the intake point. Very small to small quantities of fresh water are perennially available from the Rio Ocoa and the Rio Nigua. Currently, the flow in the Rio Nigua may be less than reflected in table C-1 due to plans to recharge the alluvial ground water aguifer with water from the river. The rest of the basin contains intermittent streams, and near the coast there are numerous canals used for irrigation. The intermittent streams may contain meager to moderate quantities of fresh water. In the western part of the basin, the Azua plain, a large amount of land has been rendered useless by the salinization of soils from poor irrigation practices.

Santo Domingo is located the Rio Ozama Basin (III). The northern boundary of this basin is in the Cordillera Oriental, a low mountain range. The local relief in this mountain range is between 152 and 610 meters, and most slopes are between 35 and 45 percent. This mountain range quickly drops down to rolling hills, dissected by streams, and then levels out to a flat plain near the coast. The local relief in the hills and plains are generally less than 152 meters, and slopes are generally less than 10 percent.⁷² Annual precipitation generally increases from 1,400 millimeters in the southeast part of this basin to 2,250 millimeters in the Northwest part of this basin.⁷³ The Rio Ozama is the major stream in this basin, and has moderate quantities of fresh water perennially available. This stream flows through Santo Domingo. Due to household and sewage effluents, this stream is heavily contaminated with biological waste. Two important tributaries to the Rio Ozama are the Rio Yabacao and the Rio Isabela, which contain small to moderate quantities of water. These streams have well developed stream valleys and are dentritic in nature. Smaller tributaries to these streams, such as the Arroyo Comate, the Rio Boya, and the Rio Mijo, probably have very small to small quantities perennially available. The

rest of the basin contains intermittent streams, which contain meager to moderate quantities of fresh water. In a small part of the northern part of the basin, fresh water is scarce or lacking; any surface water is quickly channeled or absorbed into the underlying limestone aquifer.

The San Pedro de Macoris and La Romana Basin (IV) is in the south, east of Santo Domingo, on the Caribbean Sea. Most of this basin is coastal plains with gently rolling hills. Local relief is generally less than 152 meters, and slopes are generally less than 10 percent.⁷⁴ All of the streams in this basin flow south and are dendritic. Annual precipitation in this basin generally increases from 1,000 millimeters in the southeast to 2,250 millimeters in the northwestern part of the basin.⁷⁵ Small to moderate quantities of fresh water are perennially available from the Rio Macoris, the Rio Soco, and the Rio Chavon. The Rio Cumayasa and the Rio Dulce have very small to small quantities of fresh water perennially available. The rest of the basin contains intermittent streams that have meager to moderate quantities of fresh water after storm events. Brackish to saline water may be found near the mouths of the Rio Macoris, the Rio Soco, and the Rio Cumayasa due to saltwater intrusion during low flow. Access may be difficult in the lower reaches of the Rio Chavon due to steep escarpments. The other rivers are deeply incised in their lower reaches.

The Higuey Basin (V) is on the eastern edge of the Dominican Republic, and consists of gently rolling hills and plains. The local relief is below 152 meters, and slopes are generally less than 10 percent.⁷⁶ Annual precipitation in this basin ranges from 1,000 millimeters in the southeast to 1,750 millimeters in the northwest.⁷⁷ The Rio Yuma has small to moderate quantities of fresh water perennially available. In the northern part of the basin, there are some intermittent streams that may have meager to small quantities of fresh water. The lower part of the basin has very little surface water and is composed of a series of limestone terraces. Here, any surface water quickly infiltrates or is absorbed by the underlying, permeable limestone. Occasionally, sinkholes may capture and fill with rainwater for short periods of time, usually only after large storm events. Moderate quantities of brackish to saline water are available from mangrove swamps, which are scattered along the coast.; the largest mangrove swamp is in the southern part of the basin; Enormous quantities of saline water are available from the Laguna de Bavaro and from some saline ponds on Isla Saona.

The Miches and Sabana de la Mar Basin (VI) is in the northeastern part of the country. The Bahia de Samana and the Atlantic Ocean form the northern boundary, and the Cordillera Oriental forms the southern boundary of this basin. The local relief, except for a narrow coastal plain and an area slightly southeast of Sabana de la Mar, is generally between 152 and 610 meters, with slopes of 35 to 45 percent.⁷⁸ This basin has one of the highest precipitation amounts in the country. Precipitation is less in the eastern part of the basin and increases toward the west (2,000 to 2,700 millimeters per year).⁷⁹ Enormous quantities of fresh water are available from the Laguna del Limon. All streams near the coast are generally short in length and perennially flowing due to the large amount of precipitation. Very small to small quantities of fresh water are available from streams. On the western side of this basin, slightly east of Sabana de la Mar, there is a karstic limestone area with no surface water streams. Any precipitation that may flow in channels is guickly absorbed into the limestone aguifer. This part of the basin is known as "cockpit country" or "egg carton country," due the large number of sinkholes among numerous, rounded hills. Moderate to enormous quantities of brackish to saline water are available from Laguna Redonda and from the mangrove swamps, which are scattered along the coast.

The Peninsula de Samana Basin (VII) extends off the northeast coast between the Atlantic Ocean and the Bahia de Samana. This is a rugged, hilly area with local relief between 152 and

610 meters and slopes between 35 and 45 percent.⁸⁰ The southern sides of this hilly area are steep, while the northern sides have some coastal valleys. The hills are generally aligned in an east-west direction and are highly dissected, with scattered areas of upland plains. Rainfall is abundant, with an average annual precipitation of 2,400 millimeters.⁸¹ The streams in this basin are generally seasonal, rising quickly after precipitation events and then quickly dropping back to their original flow patterns. Streams are generally closely spaced and often are dry during times of low precipitation. Moderate quantities of fresh water may be available during the high flow period, which generally occurs between April and October.

The Costa Norte Basin (VIII) is on the northwest coast between the Atlantic Ocean and the Cordillera Septentrional. In the southeastern part of this basin, the topography is mountainous, and local relief is generally greater than 610 meters, with slopes greater than 45 percent. The highest peak in this area is 1,220 meters above sea level. These mountains decrease in elevation toward the west and the coast. Near the coast and in river valleys such as the Rio Bajabonico and the Rio Boba, local relief drops to less than 152 meters, and slopes are generally less than 10 percent.⁸² Annual precipitation ranges from 2,300 millimeters in the eastern part of the basin to 1,000 millimeters in the western part of the basin.⁸³ Coffee is grown in the mountains due to the higher amounts of precipitation. The estimated total stream flow for the basin is 118 cubic meters per second.⁸⁴ Small to moderate quantities of fresh water are probably available from the Rio Bajabonico, the Rio Yasica, the Rio Boba, and the Rio Nagua. The Nagua River commonly floods from April through June. Meager to moderate quantities of fresh water are available from intermittent streams that drain the Cordillera Septentrional during high flow. The high flow season generally occurs between April and October; however, an exception to this is near San Felipe de Puerto Plata, where the high flow season occurs from October through May. These streams, especially in their upper courses are very flashy, rising guickly in response to the precipitation. Moderate to enormous guantities of brackish to saline water are available from mangrove swamps and from a series of small ponds, which are mainly in the western part of the basin but are also along the coast.

The Rio Yuna Basin (IX) is in the north-central part of the country, south of the Costa Norte Basin and east of the Peninsula de Samana Basin. This basin drains the southern slopes of the Cordillera Septentrional and a small part of the Cordillera Central. Most of the local relief in this basin is less than 152 meters. Slopes are less than 35 percent, but most are less than 10 percent.⁸⁵ Annual precipitation in this basin generally decreases from east to west, ranging from 2,250 to 1,170 millimeters.⁸⁶ Very large quantities of fresh water are available from the Rincon Reservoir and the Hatillo Reservoir. However, the capacities of these reservoirs have been greatly reduced by sedimentation. The capacity of Rincon Reservoir has been reduced by 19.3 percent, and the capacity of Hatillo Reservoir has been reduced by 14.8 percent.⁸⁷ The major river in this basin is the Rio Yuna, which carries moderate quantities of fresh water yearround; two major tributaries to this river, the Rio Camu and Rio Jima, carry small to moderate quantities of fresh water year-round. The upper reaches of the Rio Camu and the Rio Jima are swift streams with steep gradients in their upper courses. However, the rivers begin to slow and become meandering, like the Rio Yuna, once out of the mountains,. The Rio Blanco contains very small to small guantities of fresh water. Streams that drain the Cordillera Septentrional, in the northwestern part of the basin, tend to become intermittent from December through March. However, streams on the southern side of the basin are usually perennial, but may become dry during extremely dry conditions. These streams usually carry meager to moderate quantities of fresh water during the high flow period, which generally occurs between April and October. Due to the large quantity of precipitation in this basin, as well as the poor drainage, a large area near the mouth of the Rio Yuna periodically floods and has an extensive mangrove swamp. In the mangrove swamp, small to moderate quantities of fresh to brackish water may be found during

the high flow period. During the low flow period, brackish to saline water may be found due to evaporation and saltwater intrusion. Away from the coast, in the western part of the basin, there are many irrigation canals that seasonally discharge 0.5 to 29 cubic meters per second.⁸⁸ A small area in the southeastern part of the basin has little to no surface drainage. This area is called the "cockpit country" or "egg carton country," because a large amount of sinkholes are dispersed between small, rounded hills. Streams may flow for a short period after rainfall, but all surface water is quickly absorbed or channeled by fractures, sinkholes, or gullies into the underlying limestone aquifer.

The Rio Yaque del Norte Basin (X) is in the northwestern part of the country, and drains much of the southern part of the Cordillera Septentrional and the northern part of the Cordillera Central. The mountain slopes of the Cordillera Septentrional generally have slopes of greater than 45 percent, and local relief is generally greater than 610 meters. The Cordillera Septentrional becomes more rugged, and the slopes steepen farther to the east. South of the Cordillera Septentrional is the Valle del Cibao, where the Rio Yaque del Norte flows. The local relief is less than 152 meters, and slopes are less than 10 percent. Southward, the local relief becomes rugged in the mountains of the Cordillera Central. Slopes are generally greater than 45 percent, and farther south slopes are generally greater than 75 percent. The local relief in the Cordillera Central is generally greater than 610 meters. The Cordillera Central has the highest peak in the Dominican Republic, Pico Duarte, which has an elevation of 3,204 meters.⁸⁹ The Rio Yaque del Norte Basin makes up 15 percent of the drainage area of the country, making it the largest and one of the most important basins in the country.⁹⁰ This basin is the top foodproducing region in the country and has the largest, most extensive irrigation system. Canals generally divert water from the Rio Yague del Norte downstream of Santiago. The main canals generally extend parallel to the river and individually carry between 0.4 and 12 cubic meters per second.⁹¹ An exception is a main canal at Santiago that carries between 18 and 24 cubic meters per second for irrigation.⁹² Annual precipitation in this basin generally increases with elevation from west to east (500 to 2.000 millimeters). Streams flowing from the Cordillera Septentrional are generally intermittent, and only carry small quantities of fresh water for short periods after rain. Very large quantities of fresh water are available from the Maguaca, the Bao, the Lopez-Angostura, and the Tavera Reservoirs. However, the capacities of these reservoirs have been greatly reduced due to sedimentation. For example, the capacity of the Tavera Reservoir, on the Rio Yaque del Norte, has been reduced by 20.7 percent.⁹³ The largest stream in this basin is the Rio Yaque del Norte. It contains moderate quantities of water year-round and drains, along with all its major tributaries, the Cordillera Central. The tributaries to the Rio Yague del Norte have steep gradients; they generally rise rapidly in response to precipitation, and then guickly return to normal flow. Small to moderate quantities of fresh water are perennially available from the Rio Mao, Rio Bao, Rio Amina, Rio Guayubin, and Rio Jimenoa. Very small to small quantities of fresh water are perennially available from the Rio Maguaca. Moderate quantities of brackish to saline water are available from mangrove swamps and small ponds near the coast. Brackish to saline water may also exist near the mouth of the Rio Yague del Norte during the low flow period due to saltwater mixing.

The Rio Dajabon Basin (XI) is in the northwestern part of the country on the border with Haiti. Very large quantities of fresh water are available from the Laguna Saladilla and the Chacuey Reservoir. The major river in this basin is the Rio Dajabon, which has small to moderate quantities of fresh water perennially available. This river has a steady flow that fluctuates very little. The headwaters of this river drain from the Cordillera Central. In the southern part of this basin, the local relief is generally greater than 610 meters and some slopes are greater than 45 percent. As this river flows north, the topography becomes more gentle until it levels out onto the coastal plain. There, all slopes are less than 35 percent, and generally less than 10 percent. In the southern, higher elevations, annual precipitation is greater than 2,000 millimeters; in the northern, lower elevations, annual precipitation lessens to about 750 millimeters.⁹⁴ Several large irrigated areas are in this basin, mostly in the coastal plain and bordering the Rio Dajabon. In these areas, canals transmit between 0.6 and 2 cubic meters per second.⁹⁵ Very small to small quantities of fresh water are perennially available from the Rio Chacuey. In the northern part of the basin, moderate to enormous quantities of brackish to saline water are available from ponds and mangrove swamps along the coast.

The Rio Yague del Sur Basin (XII) is the second largest basin in the country, and is located in the southwest. It drains parts of the Cordillera Central and the Sierra de Neiba. The upper parts of this basin have local relief of greater than 610 meters and generally have slopes greater than 45 percent. However, the local relief quickly becomes less pronounced as the main river in this basin follows the northwest to southeast trend of the Valle de San Juan. The Valle de San Juan is a large valley extending northwest to southeast between the Cordillera Central and the Sierra de Neiba. Topography in this valley is relatively flat, with local relief less than 152 meters. Slopes are less than 30 percent, but less than 10 percent in places. Exceptions are scattered pockets of extremely hilly topography, where local relief is between 152 and 610 meters and slopes are 35 to 45 percent.⁹⁶ Annual precipitation in this basin generally decreases from about 1,500 millimeters in the north to about 700 millimeters in the south.⁹⁷ Very large quantities of fresh water are perennially available from the Laguna de Rincon, a large fresh water lake in the southern part of this basin, and from the Sabaneta and Sabana Yegua Reservoirs. However, the capacities of the reservoirs have rapidly decreased due to sedimentation. For example, the capacity of Sabaneta Reservoir has been reduced by 17.5 percent and Sabana Yegua Reservoir by 12 percent.⁹⁸ The principal river in this basin is the Rio Yaque del Sur; moderate quantities of fresh water are perennially available from the middle and lower parts the river. Very small to small quantities of fresh water are perennially available from the Rio las Cuevas. Small to moderate quantities are available from the upper reaches of the Rio Yaque del Sur, Rio del Medio, Rio Mijo, and Rio San Juan. These streams are generally swift moving and have steep gradients; they also tend to respond rapidly to precipitation, rising guickly to the peak flow. The rest of the basin has intermittent streams that carry meager to moderate quantities of fresh water during the high flow period, which generally occurs between April and October. Moderate guantities of brackish to saline water may exist near the mouth of the Rio Yague del Sur, due to saltwater intrusion and mixing, and from mangrove swamps. The Rio Yaque del Sur Basin is highly developed for irrigation and water supply.

The Lago Enriquillo Basin (XIII) is in the southwest corner along the border with Haiti. This basin is bordered on the north by the Sierra de Neiba and on the south by the Sierra de Baoruco. The topography of these mountains is rugged, with local relief greater than 610 meters and slopes greater than 45 degrees. In the Sierra de Baoruco, slopes are locally up to 75 percent. In the valley between the mountain ranges, the relief is generally less than 152 meters, with slopes of less than 10 percent.⁹⁹ Annual precipitation is about 600 millimeters in the valley between the two mountain ranges and increases to 1,200 millimeters in higher elevations.¹⁰⁰ This basin contains the largest lake in the Caribbean, Lago Enriquillo, which is saline. It has a surface area of about 265 square kilometers, a maximum depth of 2 meters, and is about 40 meters below sea level.^{101,102} The water level and the salinity of the lake can vary because of high rates of evaporation. Increasingly, Lago Enriquillo is becoming more saline due to irrigation projects that are decreasing the amount of water flowing into the lake. This basin has about 10 small river systems that drain into Lago Enriquillo.¹⁰³ The streams north of the lake begin from springs in the Sierra de Neiba mountains and are generally perennial; however, they may go dry during drought. Streams south of the lake begin in the Sierra de Baoruco and are intermittent yearround. The discharges of many of these streams are captured for irrigation. An area containing

extensive irrigation canals is east of Lago Enriquillo. Some of the major streams in this basin are the Rio Las Damas, the Rio El Manguito, the Rio Barrero, the Rio Guyaybal, and the Los Pinos Arroyo. These streams generally flow less than 1 cubic meter a second.¹⁰⁴ Rio Las Damas and Rio El Manguito have very small to small quantities of fresh water perennially available.

The Rio Artibonito Basin (XIV) is in the west, centrally located along the border with Haiti. This basin has the mountainous Cordillera Central in the northern part of the basin, and the mountainous Sierra de Neiba in the southern part of the basin. Between these mountainous regions is the Valle de San Juan. This valley generally extends northwest to southeast. Local relief is generally less than 152 meters; slopes are less than 30 percent, but generally less than 10 percent. Local relief in some of the mountainous areas is greater than 610 meters and some slopes are greater than 45 percent.¹⁰⁵ The average annual precipitation is 2,000 millimeters in the higher elevations in the northern and southern parts of the basin, and 1,200 millimeters in the central part of the basin.¹⁰⁶ The major stream in this basin is the Rio Artibonito. This is a swift-flowing perennial stream that carries small to moderate quantities of fresh water. The Rio Macasia, a tributary to the Rio Artibonito, has very small to small quantities of fresh water perennially available. The rest of the basin has intermittent streams that drain the Cordillera Central. These streams carry meager to moderate quantities of fresh water during high flow periods, which generally occur between April and October.

3. Reservoirs, Lakes, Ponds, and Swamps

Largely due to the demand for irrigation water and hydroelectric power, the Dominican Republic has built numerous reservoirs. The Rio Yuna Basin has the largest reservoir in the country, the Hatillo Reservoir, which is on the upper reaches of the Rio Yuna. This reservoir supplies water for irrigation and hydroelectricity, and it helps prevent cyclic flooding in the lower reaches of the river. The Rincon Reservoir, on the Rio Jima, is used for public water supply, irrigation, and hydroelectricity. In the Rio Yaque del Norte Basin are three large reservoirs. Two reservoirs on the Rio Bao are the Bao Reservoir, which is used for public water supply, irrigation, and hydroelectricity, and the Lopez-Angostura Reservoir, which is used for hydroelectricity. The third, on the Rio Yaque del Norte, is the Tavera Reservoir, which is used for irrigation and hydroelectricity. These reservoirs are generally fresh; however, they are probably biologically contaminated. In the western side of this basin, on the Rio Maguaca, there is a tiny reservoir, called the Maguaca Reservoir, which is strictly used for irrigation. In the Rio Dajabon Basin is another tiny reservoir, called the Chacuey Reservoir, which is also used only for irrigation. In the Rio Yaque del Sur Basin, the upper reaches of the Rio Yaque del Sur are very flashy or responsive to precipitation. After heavy rains, the streams quickly reach peak flows and then rapidly resume regular flow patterns; such events once caused the lower part of the Rio Yague del Sur to flood. To prevent flooding and to utilize the water for irrigation and hydroelectricity, the Sabana Yegua Reservoir was built at the confluence of the Rio Yague del Norte, the Rio del Medio, and the Rio Las Cuevas. On the Rio San Juan, a tributary to the Rio Yaque del Sur, the Sabaneta Reservoir supplies water for irrigation and hydroelectricity. In the Azua, Bani, San Cristobal Basin are three main reservoirs that supply irrigation and hydroelectricity; they are the Jiguey, Aguacate, and Valdesia Reservoirs, and are located on the Rio Nizao. Valdesia Reservoir supplies Santo Domingo with about 6.3 cubic meters per second.¹⁰⁷ Another small reservoir on the Rio Nizao is the Las Barias Reservoir, which is used for irrigation. Due to erosion from deforestation in upstream areas, the reservoirs in the Dominican Republic are rapidly filling with sediments, causing a reduction in storage capacities of 10 to 25 percent.¹⁰⁸

Numerous lakes and ponds exist in the Dominican Republic. Most are concentrated near the coast and are brackish to saline. Enormous quantities of fresh water are available from three

natural ponds--Laguna del Limon, Laguna Saladilla, and Laguna de Rincon. Laguna Saladilla is part of a large marsh area near the mouth of and is fed by waters from the Rio Dajabon. This lake is more accessible from the eastern side than from the western side. The extent of this lake is unknown because of the abundance of aquatic vegetation, but the annual volume of water that can be safely extracted for irrigation purposes is estimated to be 88 million cubic meters.¹⁰⁹ Laguna de Rincon is the largest fresh water pond in the country, and it is a science reserve that studies fresh water shrimp. It is also part of an extensive irrigation system that stretches from Laguna de Rincon to Lago Enriquillo. Lago Enriquillo is the largest lake in the Caribbean; it is excessively saline, with a TDS concentration of 43,000 milligrams per liter.¹¹⁰ Lago Enriquillo is also unique because it is about 40 meters below sea level.¹¹¹ The island in the middle of this lake is a national park to protect crocodiles and endangered iguanas. Laguna Oviedo, Laguna de Bavaro, and Laguna Redonda are brackish to saline ponds near the coast. In the southern part of the Sierra Baoruco Basin, parallel to the coast, are a series of elongated brackish to saline ponds. Brackish to saline ponds are also near the mouth of the Rio Yuna, on both sides of the mouth of the Rio Yaque del Norte, and along the southern coast of the Higuey Basin (V).

Mangrove swamps are scattered along the entire coastline. Some of the largest areas are near the mouth of the Rio Yaque del Norte and the Rio Yuna. These swamps are generally brackish to saline due to high evaporation rates and saltwater intrusion. Generally, salinity increases with proximity to the coast. Fresh water may be found where streams enter these swamps, especially during high flow periods, which generally occur between April and October.

4. Deforestation Effects and Other Contamination

One of the most significant environmental problems in the Dominican Republic is deforestation. An estimated 53 percent of the total land area is best suited for forest cover. However, only an estimated 7,000 square kilometers or 14 percent of the surface area is covered in forest (1998 estimate). Of that amount, only about one-third of the forests are undisturbed by fire or slash and burn agriculture.¹¹² Deforestation allows surface water to run off of the land at a faster rate, causing streams to reach their peak flows more rapidly and increasing the intensity of flooding. It also prevents water from infiltrating into the soil, causing drier than expected soil conditions; and it reduces the amount of water that recharges the underlying aquifers. As a result, most streams have high sediment loads. Also, debris and sediment from deforestation can clog drainage and irrigation systems, causing unnecessary flooding.

Uncontrolled cutting in the watersheds for fuel wood, charcoal production, grazing, agriculture, and road construction causes widespread erosion. The Dominican Republic is mountainous, and much of the soil is very poor, shallow, and easily eroded. Most of the land that is currently being developed for agriculture is marginal; the better land is already developed. Poor farming practices cause severe erosion of the topsoil, which decreases the productivity of the soils and crops. These practices eventually lead to the abandonment of the land and to further infringement of forest resources. Erosion has partially filled many of the reservoirs, decreasing the storage capacity and the amount of water available for irrigation and hydroelectricity. Erosion also tends to build up riverbeds through deposition and decreases the flow capacity of streams, accentuating flooding.

Although surface water is generally fresh, quality is threatened by industry, human and animal wastes, and pesticides and herbicides. Industrial wastes are mainly from food processing and manufacturing industries producing refined sugar, milk, carbonated beverages, alcohol, grains, cereals, soap, cement, and drugs. Effluents from these industries affect the hydrogen-ion

concentration (pH) of the stream water, and the high organic content in the wastewater can cause high levels of coliform.

Human and animal wastes are another threat to water quality in the Dominican Republic. About 53 percent of the population uses latrines, and 17 percent of the population does not use any form of managed waste disposal.¹¹³ This is a serious problem in both rural and urban sectors. Population migration to urban centers has created slums that generally do not have potable water or sewerage service. In the Distrito Nacional, some potable water is probably supplied by pipes contaminated by uncontained waste disposal. During times of low pressure in the system, contaminated water can infiltrate into the pipes through leaks. Malfunctioning sewerage-treatment facilities and household garbage and waste can cause biological contamination of surface water. In the rural sectors, surface water contamination is caused by improper human and animal waste disposal and fertilization of crops. Generally, surface water is poor near and downstream of populated places. Nutrient-rich effluents encourage the growth of algae and other plants, and increase coliform levels.

No extensive studies have been conducted on pesticide and herbicide use in the country. However, limited studies done in the 1980s show that some laborers and farmers have been poisoned from excessive application of pesticides. Due to new education on pesticide and herbicide use and the change to organic pesticides for banana crops, this may not currently be a large problem, but it is still a concern. In the Bahia de Samana, a 2000 study by the United Nations Development Program indicates that estuary mollusks have bio-accumulated pesticide and organic compounds, such as DDT and PCBs. The amounts of pesticides and herbicides entering the surface water depend on the amount of soil leaching and surface water runoff. Soil erosion, increased by deforestation and precipitation, helps to increase the amounts of pesticide and herbicide pollution in streams.

B. Ground Water Resources

A major source of potable water within the Dominican Republic is fresh ground water from wells and springs. Within Santo Domingo, ground water makes up 33 percent of the potable water source. Ground water, besides being used for human consumption, is used for industrial, mining, irrigation, and other operations.¹¹⁴ Regionally, ground water quality varies considerably.

With the exception of swamps and marshes, fresh ground water is generally plentiful throughout the lowlands, but within the mountains, fresh ground water ranges from plentiful to scarce. The alluvial plains and valleys make up 10 percent of the country but contain 82 percent of the available ground water reserves (see map unit 1).¹¹⁵ Areas containing the limestone aquifers make up about 31 percent of the country and contain about 4 percent of the available ground water reserves (see map unit 2).¹¹⁶ Areas containing mixed sedimentary rock aquifers make up about 17 percent of the country and contain about 8 percent of the available ground water reserves (map unit 3).¹¹⁷ Lacustrine deposits cover 10 percent of the country and contain about 2 percent of the available ground water reserves (map unit 3).¹¹⁷ Lacustrine deposits cover 10 percent of the country and contain about 2 percent of the available ground water reserves (map unit 4).¹¹⁸ Mixed igneous and metamorphic rocks cover 29 percent of the country but only contain 2.5 percent of the ground water reserves (map unit 5)."¹¹⁹ The marsh and swamp areas, as well as areas encompassing metamorphosed granitic rocks and basalt breccia, comprises 3 percent of the country and contains 1.5 percent of the ground water reserves (map unit 6).¹²⁰

Deforestation occurs extensively for fuel.¹²¹ Such deforestation limits recharge to the aquifers. Lack of vegetative cover facilitates erosion rates, surface water runoff, and decreases the

quantity of water infiltrating into the aquifers. In some places, this results in the lowering of ground water and causes wells to go dry.

1. Aquifer Definitions and Characteristics

To understand how ground water hydrology works and where the most likely sources of water may be, a short definition of an aquifer and its characteristics is presented and followed by specific country attributes.

Ground water supplies are developed from geologic formations that qualify as aquifers. An aguifer is made up of saturated beds or formations, either individually or in groups that yield water in sufficient quantities to be economically useful. To qualify as an aquifer, a geologic formation must contain pores or open spaces (interstices) that are filled with water, and these interstices must be large enough to transmit water toward wells at a useful rate. An aguifer may be imagined as a huge natural reservoir or system of reservoirs in rock whose capacity is the total volume of interstices that are filled with water. Ground water may be found in one continuous body or in several distinct rock or sediment layers within the borehole, at any one location. It exists in many types of geologic environments, such as intergrain pores in unconsolidated sand and gravel, cooling fractures in basalts, solution cavities in limestone, and systematic joints and fractures in metamorphic and igneous rock. Unfortunately, rock masses are rarely homogeneous, and adjacent rock types may vary significantly in their ability to hold water. In certain rock masses, such as some types of consolidated sediments and volcanic rock, water cannot flow, for the most part, through the mass; the only water flow sufficient to produce usable quantities of water may be through fractures or joints in the rock. Therefore, if a borehole is drilled in a particular location and the underlying rock formation (bedrock) is too compact (consolidated with little or no primary permeability) to transmit water through the pore spaces and the bedrock is not fractured, then little or no water will be produced. However, if a borehole is drilled at a location where the bedrock is compact and the rock is highly fractured and has water flowing through the fractures, then the borehole could yield sufficient water to be economically useful.

Since it is difficult or impossible to predict precise locations that will have fractures in the bedrock, photographic analysis can be employed to assist in selecting more suitable well site locations. Other methods are available but are generally more expensive. Geologists use aerial photography in combination with other information sources to map lithology, faults, fracture traces, and other features that aid in well site selection. In hard rock, those wells sited on fractures and especially on fracture intersections generally have the highest yields. Correctly locating a well on fracture intersections generally will ensure the highest yields and may make the difference between high versus low water yields, as well as between producing some water versus no water at all. On-site verification of probable fractures further increases the chance of siting successful wells.

Overall, the water table surface is analogous to but considerably flatter than the topography of the land surface. Ground water elevations are typically only slightly higher than the elevation of the nearest surface water body within the same drainage basin. Therefore, the depth to water is greatest near drainage divides and in areas of high relief. During the dry season, the water table drops significantly and may be marked by many smaller surface water bodies becoming dry, which are fed by ground water. The drop can be estimated based on the land elevation, on the distance from the nearest perennial stream or lake, and on the permeability of the aquifer. Areas that have the largest drop in the water table during the dry season are those that are high in elevation, far from perennial streams, and consist of fractured material. In general, some of

these conditions can be applied to calculate the amount of drawdown to be expected when wells are pumped.

2. Hydrogeology

Variations in the geological structures, geomorphology, rock types, and precipitation contribute to the wide variety of ground water conditions in different parts of the country. The primary aquifer systems in the Dominican Republic are as follows:

- Quaternary to Recent age alluvium (map unit 1);
- Tertiary to Quaternary age limestone (map unit 2);
- Tertiary differentiated and undifferentiated sedimentary rocks with minor inclusions of metamorphic rocks (map unit 3);
- Quaternary age lacustrine deposits (map unit 4);
- Cretaceous to Eocene age igneous and metamorphic rocks with minor inclusions of sedimentary rocks (map unit 5); and,
- Recent age marsh or swamp deposits and minor pockets of Cretaceous age metamorphic/igneous rocks in small areas (map unit 6).

Ground water development varies throughout the country. Within the plains and valleys, depth to ground water is less than 200 meters below ground surface. Seasonal fluctuation of the water table can be as much as 3 meters. Over several decades, deforestation for fuel and overpumping of the aquifers have resulted in the degradation of water quality through sea water intrusion and the lowering of yields. Aquifers in the mountains are generally recharged by precipitation; aquifers in the lowlands are charged by rainfall, percolation from rivers, irrigation runoff, and other aquifers.

Access to existing and potential well sites is dependent upon geography, vegetation, and road network. Within the mountains, high vegetation density, the lack of roads, and steep slopes hinder access. The plains and lowlands, however, have improved roads and denser road networks which facilitate access. Swamp and marshy conditions in low-lying areas can impede access unless all-terrain vehicles are used.

a. Alluvial Aquifers (Map Unit 1)

Fresh water is generally plentiful from Quaternary to Recent age alluvial aquifers that are composed of sand and gravel interbedded with clay. Brackish or saline water intrusion is likely along coastlines. These aquifers are primarily in the Azua Plain, the Rio Yaque del Norte Basin, the Rio San Juan Basin, and the Rio Camu Basin. Depths to these aquifers range from 5 to 50 meters but may be locally up to 200 meters below ground surface.

b. Limestone Aquifers (Map Unit 2)

Fresh water is generally plentiful from Tertiary to Quaternary age limestones. Large quantities of fresh water are likely in limestone with a high density of fractures and/or solution cavities. Brackish or saline water intrusion is likely along coastlines. Major locations of the aquifers include the north-central, southwestern, and southeastern parts of the country. Depths to these aquifers range from 5 to 200 meters below ground surface depending upon topography.

An area called the "cockpit country," which encompasses parts of the Provincia de Samana, the Provincia de Monte Plata, and the Provincia de Hato Mayo, has an unusually high density of sinkholes, fractures, mounds, and caverns. This results in very large quantities of fresh water being potentially situated in this "Cockpit Country."

c. Sedimentary Rock Aquifers (Map Unit 3)

Fresh water is locally plentiful in Tertiary age differentiated and undifferentiated sedimentary rock with minor metamorphic rock inclusions. Differentiated sedimentary rocks include conglomerate, limestone, and sandstone. Minor quantities of schist are evident. Brackish or saline water intrusion is likely along coastlines. The aquifers are primarily in the northwestern, western, and south-central parts of the country. Depths to these aquifers range from 5 to 200 meters below ground surface depending upon topography.

d. Other Aquifers (Map Units 4, 5, and 6)

Fresh water is scarce or lacking in areas containing Recent age lacustrine deposits (clay with some sand and gravel). Very small to small quantities of ground water may be available from these low-permeability aquifers. Small yields of ground water may exist in the sand and gravel lenses. These aquifers are primarily in the north-central, northeastern, and south-central parts of the country. Depths to these aquifers range from less than 1 to 10 meters below ground surface.

Fresh water is scarce or lacking in areas containing Cretaceous to Eocene age igneous and metamorphic rocks with minor amounts of sedimentary rocks. Igneous rocks include basalt, gabbro, diorite, and granite. Metamorphic rocks include schist, greenstone, amphibolite, metabreccia, and serpentinized peridotite. Minor sedimentary rocks include sandstone and conglomerate. Optimum yields are likely along fracture and/or fault zones. These aquifers are primarily in the northwestern, central, and northeastern parts of the country. Depths to these aquifers range from 50 to 200 meters below ground surface.

Fresh water is scarce or lacking in areas containing Recent age marsh or swamp deposits of clay, Cretaceous age metamorphosed granitic rocks, and Cretaceous age basalt breccia. These low-permeability clays and rocks make poor aquifers as they yield unsuitable to meager quantities of ground water less than 1 meter below ground surface. These aquifers are unevenly distributed in lowland areas across the country.

3. Ground Water Quality

Biological and chemical contamination of the shallow aquifers from uncollected human refuse and fertilizer residues are a major problem in the Dominican Republic. Biological contamination occurs most frequently in urban areas and rural communities. Application of fertilizers to crop fields allows excessive amounts of nitrogen to percolate into the water table, diminishing potability. Saltwater from the Caribbean Sea and Atlantic Ocean can invade up to 5 kilometers inland from the coasts, substantially increasing the total dissolved solids concentration of the ground water. Because garbage collection is sporadic in all cities and solid wastes are disposed of in open-air pits, protection of ground water resources remains inadequate. Limited monetary resources of the Government has resulted in limited or no oversight of sewage runoff and liquid pollutants from industry and agriculture.¹²² Additionally, saline water intrusion into the aquifers is very prevalent along the southern coast of the country, especially when wells along the southern coast have been subjected to overpumping where population growth is the greatest. See table C-2 and figure C-2 for further details on ground water. The alluvial deposits, represented by map unit 1, are highly susceptible to chemical contamination from fertilizers since most of the country's agricultural fields are situated in these deposits.

Regionally, the country has both reef and karstic limestone as represented in map unit 2. Karstic limestone allows water to move rapidly between the surface water and ground water environments via fractures, sinkholes, solution valleys, and caves which serve as conduits for

potential contaminants. This rapid movement creates a high potential for surface contaminants to pollute large volumes of ground water in a short period of time. Any high fecal coliform levels in the groundwater are the result of untreated human waste or inadequate sewerage treatment facilities.

Another area within map unit 2 highly susceptible to potential contamination is the "Cockpit Country" encompassing parts of the Provincia de Monte Plata, the Provincia de Samana, and the Provincia de Hato Mayor. This area has a high density of sinkholes, mounds, fractures, and caverns. The fractures and cavern network allow any potential contaminants to migrate laterally within the unit very rapidly and over long distances.

V. Water Resources Provincial Summary

A. Introduction

This chapter summarizes the water resources information of the country, which can be useful to water planners as a countrywide overview of the available water resources. Figure C-1, Surface Water Resources, divides the country into surface water categories identified as map units 1 through 6. Table C-1, which complements figure C-1, details the quantity, quality, and seasonality of the significant water features within each map unit and describes accessibility to these water sources. Figure C-2, Ground Water Resources, divides the country into ground water categories identified as map units 1 through 6. Table C-2, which complements figure C-2, details predominant ground water characteristics of each map unit including aquifer materials, aquifer thickness, yields, quality, and depth to water. A summary based on these figures and tables is provided for each of the 29 provinces and 1 district.

B. Water Conditions by Map Unit

Figure C-1, Surface Water Resources, divides the country into six map unit categories based on water quantity, water quality, and seasonality. Map units 1 through 3 depict areas where fresh surface water is perennially available in moderate quantities. Map unit 4 depicts areas where fresh surface water is seasonally available in meager to moderate quantities during high flows. Map units 5 and 6 depict areas where meager to moderate quantities of fresh to saline water are available from intermittent streams, streams, lakes, and swamps. Figure C-1 also divides the country into 14 hydrological basins and zones labeled I through XIV. The locations of selected stream gaging stations are also depicted on figure C-1.

Figure C-2, Ground Water Resources, divides the country into six map unit categories based on hydrogeological characteristics. Map units 1 and 2 depict areas where ground water development appears to be most favorable and fresh water is generally available. Map unit 3 depicts areas where fresh water is locally plentiful. Map units 4 through 6 depict areas where fresh water is scarce or lacking, or areas where the ground water is brackish to saline.

Surface and ground water quantity and quality for each department are described by the following terms:

$\begin{array}{llllllllllllllllllllllllllllllllllll$
Ground Water Quantitative Terms: Enormous = >100 liters per second (L/s) (1,600 gallons per minute (gal/min)) Very large = >50 to 100 L/s (800 to 1,600 gal/min) Large = >25 to 50 L/s (400 to 800 gal/min) Moderate = >10 to 25 L/s (160 to 400 gal/min) Small = >4 to 10 L/s (64 to 160 gal/min) Very small = >1 to 4 L/s (16 to 64 gal/min) Meager = >0.25 to 1 L/s (4 to 16 gal/min) Unsuitable = ≤ 0.25 L/s (4 gal/min)
Qualitative Terms:Fresh water= maximum total dissolved solids (TDS) ≤1,000 mg/L; maximum chlorides ≤600 mg/L; and, maximum sulfates ≤300 mg/LBrackish water Saline water= maximum TDS >1,000 mg/L but ≤15,000 mg/L = TDS >15,000 mg/L

C. Water Conditions by Province and District

The following information is compiled for each province and one district from figures C-1 and C-2 and tables C-1 and C-2. The write-up for each province or autonomous region consists of a general and regional summary of the surface water and ground water resources, derived from a country-scale overview. Locally, the conditions described may differ. The province and district summaries should be used in conjunction with figures C-1 and C-2 and tables C-1 and C-2. Additional information is necessary to adequately describe the water resources of a particular province or district. Specific well information is limited and in many areas is unavailable. For all areas that appear to be suitable for tactical and hand pump wells, local conditions should be investigated before beginning a well-drilling program.

Provincia de Azua

Area:	2,531.8 square kilometers (5.2 percent of the country)
Estimated Population (2000):	243,157 (2.8 percent of the population)
Population Density:	96 people per square kilometer
Province Capital:	Azua de Compostela
Location:	This province is in the southwestern part of the country bordering the Caribbean Sea to the south. Bordering provinces are Barahona and San Juan to the west and La Vega and Peravia to the east.

Surface Water:

Fresh water is perennially available from major rivers in the north and northwest parts of this province. Moderate quantities of fresh water are available from the Rio Yaque del Sur, and very large quantities are available from the Sabana Yegua Reservoir (map unit 1). The Sabana Yegua is at the confluence of the Rio Yague del Sur with the Rio del Medio and Rio Las Cuevas. In 1992 measurements showed that the capacity of the reservoir had been reduced by 12 percent because of sedimentation. Small to moderate quantities of fresh water are available from the Rio del Medio (map unit 2). Very small to small quantities of fresh water are available from the Rio Las Cuevas (map unit 3). The rest of the province generally has meager to moderate quantities of fresh water seasonally available from intermittent streams (map unit 4). Moderate quantities may be available during the high flow period, generally between April and October. In the mountainous northern part of this province that drains the Cordillera Central, but also elsewhere, torrential flows may occur after large storm events. These flows will carry large amounts of sediment and debris. All water should be considered biologically contaminated, and it is usually soft to moderately hard and very turbid. Most of this province has local relief of greater than 610 meters, and most slopes exceed 45 degrees. However, near the coast and in the southwest, plains extend in a northwest to southeast direction. These plains, which are extensively used for agriculture, have slopes of less than 30 percent (most less than 10 percent) and local relief of generally less than 152 meters. Due to arid conditions in these plains, numerous canals are used for irrigation. Most of the water for irrigation probably comes from ground water sources. In the lower parts of the Azua Plain, inadequate drainage and over-irrigation of crops have caused salinization of the soils. Salinization reduces the productivity of the soil; in places, nothing can be produced. In the northern part of the plains are isolated pockets of hills, where local relief is between 152 and 610 meters and slopes are between 30 and 45 percent. Annual precipitation generally increases with distance from the coast. Near the coast, annual precipitation is slightly less than 700 millimeters, but increases to 1,000 millimeters in the mountains.

Ground Water:

The best areas for ground water exploration are the alluvial aquifers in the southern, western, and eastern parts of the province. About 18 percent of the province is in map unit 1 where small to large quantities of fresh water are available from Quaternary to Recent age alluvial aquifers. These aquifers consist primarily of sand and gravel interbedded with clay at depths ranging from 5 to 50 meters, but locally can be up to 200 meters. Larger quantities of ground water are available as the percentage of clay content in the aquifer decreases. Ground water

is soft to moderately hard. Within or near urban areas, shallow ground water may be contaminated with biological and/or chemical wastes. Care should be taken to avoid excessive pumping along coastal areas where saline water underlies fresh water zones. Alluvial aquifers are suitable for municipal and irrigation wells.

Map unit 2 covers about 35 percent of the province and is in the central, souther, and eastern part of the province. Very small to very large quantities of ground water are available from Tertiary to Quaternary age limestone at depths ranging from 5 to 25 meters for low-lying areas and 100 to 200 meters for mountainous areas. Ground water quality is generally fresh and very hard, except near coastal areas where it is brackish to saline. Within or near urban areas, shallow ground water may be contaminated with biological and/or chemical wastes. Major aquifers include the karstic limestone in the La Toca, the Cevicos, the Arroyo Blanco, the Higuerito, the Arroyo Seco, the Sombrieto, the Lemba, the Florentino, the Abuillot, the Plaisance, and the Neiba Formations. A reef limestone unit, the Villa Trina Formation, is also present.

Map unit 3 covers about 25 percent of the province and is in the western part of the province. Very small to large quantities of fresh water are available from differentiated and undifferentiated Tertiary age sedimentary rocks with minor metamorphic rocks at depths ranging from 5 to 25 meters for low-lying areas and 100 to 200 meters for mountainous areas. Ground water is locally very hard only in areas with high hydrogen-ion concentration (pH) where limestone is encountered. Within or near urban areas, shallow ground water may be contaminated with biological and/or chemical wastes. Primary aquifers include the Miocene age Arroyo Blanco, the Arroyo Seco, and the Via Formations. Other aquifers include the Oligocene age Luperon Formation and the Eocene age La Isla Formation.

The rest of the province lies in map unit 5 where ground water exploration is not recommended during military exercises without site-specific reconnaissance.

Provincia de Baoruco

Area:	1,282.2 square kilometers (2.6 percent of the country)
Estimated Population (2000):	124,592 (1.5 percent of the population)
Population Density:	97 people per square kilometer
Province Capital:	Neiba
Location:	This province is in the southwestern part of the country. Bordering provinces are San Juan to the north and Independencia to the south and west. The Rio Yaque del Sur delineates the border to the east with the province of Barahona. A part of Lago Enriquillo is in the southwestern part of this province.

Surface Water:

Moderate quantities of fresh water are perennially available from the Rio Yaque del Sur in the eastern side of the province (map unit 1). Very small to small quantities of fresh water are perennially available from the Rio el Mangu that drains the Sierra de Neiba (map unit 3). This stream probably has a flow of 1 cubic meter per second or less, and has a spring as its source. Meager to moderate quantities of fresh water are available from intermittent streams (map unit 4). Moderate quantities of fresh water are available during large storm events. Due to the steep slopes in the northern part of the province, torrential flows may occur. These flows can carry large amounts of sediment and debris. Enormous quantities of saline water are available from Lago Enriquillo (map unit 6). The maximum depth of the lake is 2 meters. Numerous irrigation canals are in the south-central part of this province. All water should be considered biologically contaminated, and is usually soft to moderately hard and turbid. The northern two-thirds of this province is mountainous, with most slopes exceeding 45 degrees and with local relief greater than 2,000 feet. However, small areas have lesser local relief and slopes. The southern one-third of the province is generally plains, with slopes less than 30 percent and generally less than 10 percent. In the plains, local relief is generally less than 500 feet. Annual precipitation ranges from 600 millimeters in the south to about 1,000 millimeters in the northwestern mountains.

Ground Water:

Map unit 2 covers about 85 percent of the province and is in the northern and central parts of the province. Very small to very large quantities of ground water are available from Tertiary to Quaternary age limestone at depths ranging from 5 to 25 meters for low-lying areas and 100 to 200 meters for mountainous areas. Ground water quality is generally fresh and very hard. Within or near urban areas, shallow ground water may be contaminated with biological and/or chemical wastes. Major aquifers include the karstic limestone in the La Toca, the Cevicos, the Arroyo Blanco, the Higuerito, the Arroyo Seco, the Sombrieto, the Lemba, the Florentino, the Abuillot, the Plaisance, and the Neiba Formations. A reef limestone unit, the Villa Trina Formation, is also present.

Most of the rest of the province lies in map units 4 and 6 where ground water exploration is not recommended during military exercises without site-specific reconnaissance.

Provincia de Barahona

Area:	1,739.4 square kilometers (3.6 percent of the country)
Estimated Population (2000):	179,945 (2.1 percent of the population)
Population Density:	103 people per square kilometer
Province Capital:	Santa Cruz de Barahona
Location:	This province is in the southwestern part of the country, bordering the Caribbean Sea to the southeast. Bordering provinces are Azua to the northeast, Pedernales to the south, and Independencia to the west. The Rio Yaque del Sur delineates the borders to the northwest with the provinces of Barahona and Baoruco.

Surface Water:

Fresh water is perennially available in very large quantities from Laguna de Rincon and in moderate quantities from Rio Yaque del Sur (map unit 1). Very small to small quantities of fresh water are perennially available from Rio Nizaito (map unit 3). Meager to moderate quantities of fresh water are seasonally available from intermittent streams (map unit 4). Meager to small quantities of fresh water are available from streams in a small area in the southern part of the province (map unit 5). There, any surface water is guickly absorbed or infiltrated into the underlying, permeable limestone aguifer. Moderate to enormous quantities of brackish to saline water are available from the mouth of the Rio Yaque del Sur and from a small lagoon that is connected to the sea for the purposes of mining salt (map unit 6). All water should be considered biologically contaminated, especially near and downstream from populated places. Except for the Rio Yague del Sur stream valley and along the southernmost border with the province of Pedernales, much of the topography is mountainous with most slopes greater than 45 percent and local relief generally greater than 610 meters. The topography of the Rio Yaque del Sur stream valley and of the area along the border with the province of Pedernales is generally plains with slopes less than 30 percent, and generally less than 10 percent. Local relief in these areas is also generally less than 152 meters. Precipitation is highly variable in this basin. In the southwest, in the Sierra de Baoruco, annual precipitation can be as high as 2,000 millimeters, and in the northeast annual precipitation drops to about 750 millimeters.

Ground Water:

The best areas for ground water exploration are the alluvial aquifers in the northern and central parts of the province. About 20 percent of the province is in map unit 1. Small to large quantities of fresh water are available from Quaternary to Recent age alluvial aquifers. These aquifers consist primarily of sand and gravel interbedded with clay at depths ranging from 5 to 50 meters, but locally can be up to 200 meters. Large quantities of ground water are available as the percentage of clay content in the aquifer decreases. Ground water is soft to moderately hard. Within or near urban areas, shallow ground water may be contaminated with biological and/or chemical wastes. Care should be taken to avoid excessive pumping along coastal areas where saline water underlies fresh water zones. Alluvial aquifers are suitable for municipal and irrigation wells.

Map unit 2 covers about 75 percent of the province and is in the northern and southern parts of the province. Very small to very large quantities of ground water are available from Tertiary to Quaternary age limestone at depths ranging from 5 to 25 meters for low-lying areas and 100 to 200 meters for mountainous areas. Ground water quality is generally fresh and very hard except near coastal areas where it is brackish to saline. Within or near urban areas, shallow ground water may be contaminated with biological and/or chemical wastes. Major aquifers include the karstic limestone in the La Toca, the Cevicos, the Arroyo Blanco, the Higuerito, the Arroyo Seco, the Sombrieto, the Lemba, the Florentino, the Abuillot, the Plaisance, and the Neiba Formations. A reef limestone unit, the Villa Trina Formation, is also present.

Map unit 3 covers about 5 percent of the province and is in the far northern part of the province. Very small to large quantities of fresh water are available from differentiated and undifferentiated Tertiary age sedimentary rocks with minor metamorphic rocks at depths ranging from 5 to 25 meters for low-lying areas and 100 to 200 meters for mountainous areas. Ground water is locally very hard in areas with high hydrogen-ion concentration (pH) where limestone is encountered. Within or near urban areas, shallow ground water may be contaminated with biological and/or chemical wastes. Primary aquifers include the Miocene age Arroyo Blanco, the Arroyo Seco, and the Via Formations. Other aquifers include the Oligocene age Luperon Formation and the Eocene age La Isla Formation.

The rest of the province lies in map units 5 and 6 where ground water exploration is not recommended during military exercises in these areas without site-specific reconnaissance.

Provincia de Dajabon

Area:	1,020.7 square kilometers (2.1 percent of the country)
Estimated Population (2000):	78,045 (0.9 percent of the population)
Population Density:	76 people per square kilometer
Province Capital:	Dajabon
Location:	This province is in the northwestern part of the country, bordering Haiti to the west. Bordering provinces are Monte Cristi to the north, Santiago Rodriguez to the east, and Elias Pina to the southeast. A part of the upper reach of the Rio Artibonito delineates the border with Elias Pina.

Surface Water:

Fresh water is available from perennial streams throughout this province. The Rio Dajabon and the Rio Artibonito provide small to moderate quantities of fresh water, and the Chacuev Reservoir provides very large quantities of fresh water (map unit 2). Very small to small quantities are probably available from the upper reaches of the Rio Chacuey and from the Rio Maguaca (map unit 3). The rest of this province has meager to moderate quantities of fresh water seasonally available from intermittent streams (map unit 4). The intermittent streams may have moderate quantities of fresh water during the high flow period, which generally occurs between April and October. All surface water in this province should be considered biologically contaminated. Also, surface water is usually soft to moderately hard and very turbid. The northern third of the province consists of plains with slopes generally less than 30 percent, but usually under 10 percent, and local relief generally less than 152 meters. The plains grade into hills to the south and southwest; these hills have slopes that are generally between 30 and 45 percent with local relief between 152 and 610 meters. The southeast part of the province is mountainous, where most slopes exceed 45 percent and local relief is greater than 610 meters. Annual precipitation varies from 900 millimeters in the northern plains to 2,000 millimeters in the southern part of the province.

Ground Water:

Map unit 3 covers about 10 percent of the province and is in the far northern part of the province. Very small to large quantities of fresh water are available from differentiated and undifferentiated Tertiary age sedimentary rocks with minor metamorphic rocks at depths ranging from 5 to 25 meters for low-lying areas and 100 to 200 meters for mountainous areas. Ground water is locally very hard in areas with high hydrogen-ion concentration (pH) where limestone is encountered. Within or near urban areas, shallow ground water may be contaminated with biological and/or chemical wastes. Primary aquifers include the Miocene age Arroyo Blanco, the Arroyo Seco, and the Via Formations. Other aquifers include the Oligocene age Luperon Formation and the Eocene age La Isla Formation.

The rest of the province lies in map unit 5 where ground water exploration is not recommended during military exercises in these areas without site-specific reconnaissance.

Distrito Nacional

Area:	1,400.8 square kilometers (2.9 percent of the country)
Estimated Population (2000):	2,677,056 (31.3 percent of the population)
Population Density:	1,911 people per square kilometer
Province Capital:	Santo Domingo
Location:	This province is in the south-central part of the country bordering the Caribbean Sea to the south. Bordering provinces are Monte Plata to the north and San Pedro de Macoris to the east and San Cristobal to the west. Delineating part of the border with Monte Plata to the north are the Rio Ozama and the Rio Yabacao. The capital of the Dominican Republic, Santo Domingo, is in this province.

Surface Water:

Fresh water is perennially available from numerous streams that are in the central and western parts of the province. Moderate quantities of fresh water are available from middle to lower reaches of the Rio Ozama (map unit 1). Small to moderate guantities are available from the Rio Isabela, the Rio Yabacao, and the Rio Haina (map unit 2). Most of the province has meager to moderate quantities of fresh water seasonally available from intermittent streams (map unit 4). The intermittent streams may contain moderate quantities of water during the high flow period, which generally occurs from April to October. Due to saltwater intrusion, moderate to enormous quantities of brackish to saline water are available from the mouth of the Rio Ozama (map unit 6). All surface water in this province should be considered biologically contaminated, especially near and downstream from populated places. Surface water is usually soft to moderately hard and very turbid. Most of the topography in this province is plains. These plains have slopes that are generally less than 30 percent and usually less than 10 percent, and local relief is generally less than 152 meters. In a very small area in the northwestern part of the province, the topography becomes mountainous. Annual precipitation generally increases from 1.200 millimeters in the southeast to 2.400 millimeters in the northwest.

Ground Water:

The best areas for ground water exploration are the alluvial aquifers in the far northern and eastern parts of the province. About 8 percent of the province is in map unit 1. Small to large quantities of fresh water are available from Quaternary to Recent age alluvial aquifers. These aquifers consist primarily of sand and gravel interbedded with clay at depths ranging from 5 to 50 meters, but locally can be up to 200 meters. Large quantities of ground water are available as the percentage of clay content in the aquifer decreases. Ground water is soft to moderately hard. Within or near urban areas, shallow ground water may be contaminated with biological and/or chemical wastes. Care should be taken to avoid excessive pumping along coastal areas where saline water underlies fresh water zones. Alluvial aquifers are suitable for municipal and irrigation wells.

Map unit 2 covers about 45 percent of the province and is in the eastern and southern parts of the province. Very small to very large quantities of ground water are available from Tertiary to Quaternary age limestone at depths ranging from 5 to 25 meters for low-lying areas and

100 to 200 meters for mountainous areas. Ground water quality is generally fresh and very hard except near coastal areas where it is brackish to saline. Within or near urban areas, shallow ground water may be contaminated with biological and/or chemical wastes. The national capital of the Dominican republic, Santo Domingo, lies within this map unit. Major aquifers include the karstic limestone in the La Toca, the Cevicos, the Arroyo Blanco, the Higuerito, the Arroyo Seco, the Sombrieto, the Lemba, the Florentino, the Abuillot, the Plaisance, and the Neiba Formations. A reef limestone unit, the Villa Trina Formation, is also present.

The rest of the province lies in map units 4 and 5 where ground water exploration is not recommended during military exercises without site-specific reconnaissance.

Provincia Duarte

Area:	1,605.4 square kilometers (3.3 percent of the country)
Estimated Population (2000): 318,151 (3.7 percent of the population)	
Population Density:	198 people per square kilometer
Province Capital:	San Francisco de Macoris
Location:	This province is in the north-central part of the country. Bordering provinces are Samana to the east, Maria Trinidad Sanchez and Espaillat to the north, Salcedo and La Vega to the west, and Sanchez Ramirez and Monte Plata to the south.

Surface Water:

Fresh water is perennially available from several streams throughout the province. The largest stream in this basin is the Rio Yuna, and it has moderate quantities of water perennially available (map unit 1). This stream periodically floods in its lower reach. Small to moderate quantities of water are available from a tributary to the Rio Yuna, the Rio Camu, and the upper reaches of the Rio Boba and the Rio Nagua (map unit 2). Meager to moderate quantities of water are seasonally available from intermittent streams (map unit 4). In the eastern part of this province, due to saltwater intrusion into this lowland area and the periodic flooding of the Rio Yuna, meager guantities of brackish water are available (map unit 6). All surface water should be considered biologically contaminated, especially near and downstream from populated areas. Also, surface water is usually moderately hard and very turbid. The topography of the middle to lower part of the province is generally plains. Slopes are generally less than 30 percent, but generally less than 10 percent, and local relief is less than 152 meters. However, in the north-central part of the basin, near the Rio Nagua, the topography becomes hilly, with slopes generally between 30 and 45 percent and local relief generally between 152 and 610 meters. On the northwestern side of this basin, the topography becomes mountainous, with most slopes greater than 45 percent and local relief generally greater than 610 meters. Annual precipitation ranges from about 1,600 millimeters in the west to 2,400 millimeters in the east.

Ground Water:

The best areas for ground water exploration are the alluvial aquifers in the far southern and eastern parts of the province. About 15 percent of the province is in map unit 1. Small to large quantities of fresh water are available from Quaternary to Recent age alluvial aquifers. These aquifers consist primarily of sand and gravel interbedded with clay at depths ranging from 5 to 50 meters, but locally can be up to 200 meters. Large quantities of ground water are available as the percentage of clay content in the aquifer decreases. Ground water is soft to moderately hard. Within or near urban areas, shallow ground water may be contaminated with biological and/or chemical wastes. Care should be taken to avoid excessive pumping along coastal areas where saline water underlies fresh water zones. Alluvial aquifers are suitable for municipal and irrigation wells.

Map unit 2 covers about 25 percent of the province and is in the west-central to southeastern parts of the province. Very small to very large quantities of ground water are available from Tertiary to Quaternary age limestone at depths ranging from 5 to 25 meters for low-lying areas and 100 to 200 meters for mountainous areas. Ground water quality is generally fresh

and very hard except near coastal areas where it is brackish to saline. Within or near urban areas, shallow ground water may be contaminated with biological and/or chemical wastes. Major aquifers include the karstic limestone in the La Toca, the Cevicos, the Arroyo Blanco, the Higuerito, the Arroyo Seco, the Sombrieto, the Lemba, the Florentino, the Abuillot, the Plaisance, and the Neiba Formations. A reef limestone unit, the Villa Trina Formation, is also present.

The rest of the province lies in map units 4, 5, and 6 where ground water exploration is not recommended during military exercises without site-specific reconnaissance.

Provincia de Elias Pina

Area:	1,426.2 square kilometers (2.9 percent of the country)	
Estimated Population (2000): 66,267 (0.8 percent of the population)		
Population Density:	46 people per square kilometer	
Province Capital:	Comendador	
Location:	This province is in the western part of the country, bordering Haiti to the west. Bordering provinces are Dajabon and Santiago Rodriguez to the north, San Juan to the east, and Independencia to the south.	

Surface Water:

Fresh water is perennially available from two main perennial streams in this province. The largest stream is the Rio Artibonito, which contains small to moderate quantities of water (map unit 2). Very small to small quantities of fresh water are perennially available from the Rio Macasia (map unit 3). In the rest of the basin meager to moderate quantities of water are seasonally available from intermittent streams (map unit 4). Moderate quantities of water are generally available during the high flow period, which generally occurs between April and October. All surface water should be considered to be biologically contaminated, especially near and downstream of populated places. In general, most of this province is mountainous, except for plains that are located in large stream valleys and a small area in the central part of the province. This area of plains is part of the San Juan valley, which makes a broad arc from Comerdador to Azua de Compostela. The area of plains usually has slopes of less than 30 degrees, but generally less than 10 degrees, and local relief of 152 meters. The area of plains is between the southern flanks of the Cordillera Central and the northern slope of the Sierra de Neiba mountain range. These mountains generally have slopes of greater than 45 degrees and local relief of greater than 610 meters. Annual precipitation generally ranges from 1,200 to 2,000 millimeters. Precipitation is generally lowest in the area of plains and greatest in the mountainous regions.

Ground Water:

Map unit 2 covers about 25 percent of the province and is in the north and south parts of the province. Very small to very large quantities of ground water are available from Tertiary to Quaternary age limestone at depths ranging from 5 to 25 meters for low-lying areas and 100 to 200 meters for mountainous areas. Ground water quality is generally fresh and very hard. Within or near urban areas, shallow ground water may be contaminated with biological and/or chemical wastes. Major aquifers include the karstic limestone in the La Toca, the Cevicos, the Arroyo Blanco, the Higuerito, the Arroyo Seco, the Sombrieto, the Lemba, the Florentino, the Abuillot, the Plaisance, and the Neiba Formations. A reef limestone unit, the Villa Trina Formation, is also present.

Map unit 3 covers about 50 percent of the province and is in the central part of the province. Very small to large quantities of fresh water are available from differentiated and undifferentiated Tertiary age sedimentary rocks with minor metamorphic rocks at depths ranging from 5 to 25 meters for low-lying areas and 100 to 200 meters for mountainous areas. Ground water is locally very hard only in areas with high hydrogen-ion concentration (pH) where limestone is encountered. Within or near urban areas, shallow ground water may

be contaminated with biological and/or chemical wastes. Primary aquifers include the Miocene age Arroyo Blanco, the Arroyo Seco, and the Via Formations. Other aquifers include the Oligocene age Luperon Formation and the Eocene age La Isla Formation.

The rest of the province lies in map unit 5 where ground water exploration is not recommended during military exercises without site-specific reconnaissance.

Provincia de El Seibo

Area:	1,786.8 square kilometers (3.7 percent of the country)
Estimated Population (2000): 105,447 (1.2 percent of the population)	
Population Density:	59 people per square kilometer
Province Capital:	Santa Cruz de El Seibo
Location:	This province is in the northeast, bordering the Atlantic Ocean to the north. Bordering provinces are Hato Mayo to the west, San Pedro de Macoris and La Romana to the south, and La Altagracia to the east.

Surface Water:

Fresh water is perennially available in very large quantities from Laguna del Limon (map unit 1). Very small to small quantities of fresh water are perennially available from the middle to upper reaches of the Rio Soco and from short streams along the coast (map unit 3). Most of this province has meager to moderate quantities of water seasonally available from intermittent streams (map unit 4). Meager to moderate quantities of brackish to saline water are available from Laguna Redonda and swamps near the coast (map unit 6). In the swamp, the amount of water available generally decreases with distance from the coast. All surface water should be considered biologically contaminated, especially near and downstream of populated areas. Also, surface water is usually moderately hard and very turbid. Plains near the coast generally grade into hills and then quickly grade back into plains. Slopes of these plains are less than 30 percent, but generally less than 10 percent, and local relief is less than 152 meters. The hills have steeper slopes, generally between 30 and 45 percent, and local relief is between 152 and 610 meters. Annual precipitation ranges from less than 1,200 millimeters in the southeast to over 2,000 millimeters in the northwest.

Ground Water:

Map unit 2 covers about 30 percent of the province and is in the southern part of the province. Very small to very large quantities of ground water are available from Tertiary to Quaternary age limestone at depths ranging from 5 to 25 meters for low-lying areas and 100 to 200 meters for mountainous areas. Ground water quality is generally fresh and very hard. Within or near urban areas, shallow ground water may be contaminated with biological and/or chemical wastes. Major aquifers include the karstic limestone in the La Toca, the Cevicos, the Arroyo Blanco, the Higuerito, the Arroyo Seco, the Sombrieto, the Lemba, the Florentino, the Abuillot, the Plaisance, and the Neiba Formations. A reef limestone unit, the Villa Trina Formation, is also present.

Map unit 4 covers about 10 percent of the province and is in the northernmost part of the province. Very small to small quantities of fresh water are available from Quaternary age lacustrine deposits consisting of clay with some sand and gravel. Lacustrine aquifers in the coastal areas are saline. Depth to these aquifers range from less than 1 to 10 meters. Ground water is soft with low pH. Within or near urban areas, shallow ground water may be contaminated with biological and/or chemical wastes.

The rest of the province lies in map unit 5 where ground water exploration is not recommended during military exercises without site-specific reconnaissance.

Provincia Espaillat

Area:	839 square kilometers (1.7 percent of the country)
Estimated Population (2000): 228,173 (2.7 percent of the population)	
Population Density:	272 people per square kilometer
Province Capital:	Моса
Location:	This province is in the north-central part of the country, bordering the Atlantic Ocean to the north. Bordering provinces are the provinces of Puerto Plata and Santiago to the west, La Vega, Salcedo, and Duarte to the south, and Maria Trinidad Sanchez to the east.

Surface Water:

Fresh water is perennially available in very small to small quantities from the Rio Yasica (map unit 3). The rest of the province has meager to moderate quantities of fresh water seasonally available from intermittent streams (map unit 4). The peak flows for these streams are generally between April and October; during periods of light rainfall, smaller streams may disappear. All surface water should be considered biologically contaminated, especially near and downstream of populated areas. Also, surface water is usually moderately hard and very turbid. Near the coast are plains that grade into low hills that foot the mountainous Cordillera Septentrional. On the southern flanks of these mountains, the topography quickly levels out to plains that slope in a generally southern direction. The plains have slopes of less than 30 percent, but generally less than 10 percent, and have local relief of less than 152 meters. The mountains generally have slopes of greater than 45 percent and local relief greater than 610 meters. The hills have slopes and local relief generally between that of the plains and mountains. Annual precipitation varies from 1,400 millimeters in the southwest to 2,200 millimeters in the north and northwest.

Ground Water:

Map unit 2 covers about 40 percent of the province and is in the central and far eastern parts of the province. Very small to very large quantities of ground water are available from Tertiary to Quaternary age limestone at depths ranging from 5 to 25 meters for low-lying areas and 100 to 200 meters for mountainous areas. Ground water quality is generally fresh and very hard. Within or near urban areas, shallow ground water may be contaminated with biological and/or chemical wastes. Major aquifers include the karstic limestone in the La Toca, The Cevicos, the Arroyo Blanco, the Higuerito, the Arroyo Seco, the Sombrieto, the Lemba, the Florentino, the Abuillot, the Plaisance, and the Neiba Formations. A reef limestone unit, the Villa Trina Formation, is also present.

Most of the rest of the province lies in maps units 4 and 5 where ground water exploration is not recommended during military exercises without site-specific reconnaissance.

Provincia de Hato Mayor

Area:	1,329 square kilometers (9.7 percent of the country)	
Estimated Population (2000): 87,595 (1 percent of the population)		
Population Density:	66 people per square kilometer	
Province Capital:	Hato Mayor	
Location:	This province is in the northeastern part of the country, bordered by the Bahia de Samana (Samana Bay) to the north, Samana and Monte Plata to the west, San Pedro de Macoris to the south and southwest, and El Seibo to the east.	

Surface Water:

Fresh water is perennially available in very small to small quantities from the middle to upper reaches of the Rio Macoris (map unit 2). Short streams near the coast probably contain very small to small quantities of fresh water (map unit 3). Meager to moderate quantities of fresh water are seasonally available from intermittent streams (map unit 4). These streams may have moderate flows during the high flow period, generally between April and October. Smaller streams may go dry during the low flow period, which generally occurs between November and March. Meager to very small quantities are available from a large part of the northeast (map unit 5). This area is underlain by very permeable limestone that quickly channels or absorbs any surface water that flows. Streams may have larger quantities after large storm events. All surface water should be considered biologically contaminated. especially near and downstream from populated areas. Surface water is usually soft to moderately hard and very turbid. Most of the plains have slopes of less than 30 percent, but generally less than 10 percent, and local relief of less than 152 meters. The isolated pockets of hills, as well as the northwestern part of the province, generally have slopes between 30 and 45 percent and local relief between 152 and 610 meters. The area in the northwest part of the province is called "cockpit country" or "egg carton country" because of the appearance of the ground surface; abundant precipitation has created sinkholes that are surrounded by rounded hills. Annual precipitation generally increases from 1,200 millimeters in the south to about 2.200 millimeters in the northwest.

Ground Water:

Map unit 2 covers about 25 percent of the province and is in the southern and northwestern parts of the province. Very small to very large quantities of ground water are available from Tertiary to Quaternary age limestone at depths ranging from 5 to 25 meters for low-lying areas and 100 to 200 meters for mountainous areas. This unit encompasses part of the "cockpit country" where a high density of sinkholes, mounds, fractures, and caverns can potentially contain very large quantities of ground water. Ground water quality is generally fresh and very hard, except near coastal areas where it is brackish to saline. Within or near urban areas, shallow ground water may be contaminated with biological and/or chemical wastes. Major aquifers include the karstic limestone in the La Toca, the Cevicos, the Arroyo Blanco, the Higuerito, the Arroyo Seco, the Sombrieto, the Lemba, the Florentino, the Abuillot, the Plaisance, and the Neiba Formations. A reef limestone unit, the Villa Trina Formation, is also present.

The rest of the province lies in map units 4 and 5 where ground water exploration is not recommended during military exercises without site-specific reconnaissance.

Provincia de Independencia

Area:	2,006.4 square kilometers (4.1 percent of the country)
Estimated Population (2000):	41,778 (0.5 percent of the population)
Population Density:	21 people per square kilometer
Province Capital:	Jimani
Location:	This province is in the southwestern part of the country, bordering Haiti to the west. Bordering provinces are Elias Pina and Baoruco to the north, Barahona to the east and south, and Pedernales to the south. Lago Enriquillo is along part of the northern border, and Laguna de Rincon is along part of the eastern border.

Surface Water:

Fresh water is perennially available in very small to small quantities from the Rio Las Damas (map unit 3). Meager to moderate quantities of fresh water are seasonally available from intermittent streams (map unit 4). Moderate quantities may be available during the high flow period that generally occurs from April to October. Smaller streams go dry during the low flow period. The northeastern side of this province is highly developed for irrigated agriculture. Probably, some intermittent to perennial canals carry fresh to brackish water. Enormous quantities of saline water are available from Lago Enriquillo (map unit 6). All surface water should be considered biologically contaminated, especially near and downstream of populated places, and is usually soft to moderately hard and very turbid. To the north of Lago Enriquillo are the Sierra de Neiba mountains and to the south are the Sierra de Baoruco mountains. Lago Enriquillo is in a basin with a narrow fringe of plains that becomes wider east of the lake and tapers off to the west. Most of the plains have slopes of less than 30 percent, but generally less than 10 percent, and local relief of generally less than 152 meters. The mountains generally have slopes of greater than 45 percent and local relief of greater than 610 meters. Annual precipitation ranges from 600 millimeters near Lago Enriquillo to 1,400 millimeters in the mountains.

Ground Water:

Map unit 2 covers about 60 percent of the province and is in the northern, western, and southern parts of the province. Very small to very large quantities of ground water are available from Tertiary to Quaternary age limestone at depths ranging from 5 to 25 meters for low-lying areas and 100 to 200 meters for mountainous areas. Ground water quality is generally fresh and very hard. Within or near urban areas, shallow ground water may be contaminated with biological and/or chemical wastes. Major aquifers include the karstic limestone in the La Toca, The Cevicos, the Arroyo Blanco, the Higuerito, the Arroyo Seco, the Sombrieto, the Lemba, the Florentino, the Abuillot, the Plaisance, and the Neiba Formations. A reef limestone unit, the Villa Trina Formation, is also present.

The rest of the province lies in map units 4 and 6 where ground water exploration is not recommended during military exercises without site-specific reconnaissance.

Provincia de La Altagracia

• • •	2,474.3 square kilometers (6.2 percent of the country) 128,627 (1.5 percent of the population)
Population Density: Province Capital:	52 people per square kilometer Salvaleon de Higuey
Location:	This province is in the easternmost part of the country, bordering the Caribbean Sea to the south and east and the Atlantic Ocean to the north. The provinces of El Seibo and La Romana are to the west. The Rio Chavon is located along the border with La Romana province.

Surface Water:

Fresh water is perennially available from the Rio Chavon in the east and from the Rio Yuma in the central part of the province. The Rio Chavon has small to moderate quantities of fresh water (map unit 2). Very small to small quantities of fresh water are available from the Rio Yuma (map unit 3). In the northeast, fresh water is seasonally available in meager to moderate quantities from intermittent streams (map unit 4). Moderate quantities may be available during the high flow period, which generally occurs between April and October. Smaller streams go dry during the low flow period. In the southeast, meager to very small quantities of water are available (map unit 5). This area is underlain by very permeable reef limestone. Any surface water that flows on the surface is quickly absorbed or infiltrates into the subsurface aguifer. However, near the coast are several brackish to saline mangrove swamps (map unit 6). Enormous quantities of saline water are available from Laguna de Bayaro and several ponds on Isla Saona. Meager to enormous quantities of brackish to saline water are available from the mangrove swamps. All surface water should be considered to be biologically contaminated, especially near and downstream of populated places. Also, surface water is usually moderately hard and is usually very turbid. The topography of the province is generally flat plains that terrace down toward the coasts. These plains have slopes of less than 30 percent, but generally less than 10 percent, and local relief of less than 152 meters. However, in a small northwestern corner of the province, the topography guickly becomes hilly and then mountainous. The mountains generally have slopes greater than 45 percent and local relief of greater than 610 meters, with the hills having slopes and relief somewhere in between the two extremes. Annual precipitation generally ranges from less than 1,000 millimeters in the southeast to 1,500 millimeters in the northwest.

Ground Water:

Map unit 2 covers about 60 percent of the province and is in the central and southern parts of the province. Very small to very large quantities of ground water are available from Tertiary to Quaternary age limestone at depths ranging from 5 to 25 meters for low-lying areas and 100 to 200 meters for mountainous areas. Ground water quality is generally fresh and very hard except near coastal areas where it is brackish to saline. Within or near urban areas, shallow ground water may be contaminated with biological and/or chemical wastes. Major aquifers include the karstic limestone in the La Toca, the Cevicos, the Arroyo Blanco, the Higuerito, the Arroyo Seco, the Sombrieto, the Lemba, the Florentino, the Abuillot, the Plaisance, and the Neiba Formations. A reef limestone unit, the Villa Trina Formation, is also present.

The rest of the province lies in map units 4 and 5 where ground water exploration is not recommended during military exercises without site-specific reconnaissance.

Provincia de La Romana

Area:	655.0 square kilometers (1.3 percent of the country)
Estimated Population (2000):	213,628 (2.5 percent of the population)
Population Density:	326 people per square kilometer
Province Capital:	La Romana
Location:	This province is in the southeastern part of the country, bordering the Caribbean Sea to the south. Bordering provinces are San Pedro de Macoris to the west, La Altagracia to the east, and El Seibo to the north. The Rio Cumayasa delineates the border with San Pedro de Macoris, and the Rio Chavon delineates the border with La Altagracia.

Surface Water:

Fresh water is perennially available in streams throughout the country. Small to moderate quantities of fresh water are available from the Rio Chavon (map unit 2). Very small to small quantities of fresh water are available from the Rio Cumayasa and Rio Dulce (map unit 3). Most of the province has meager to moderate quantities of fresh water seasonally available from intermittent streams (map unit 4). Near the mouth of the Rio Cumayasa, small quantities of brackish to saline water are available, due to saltwater intrusion into the mouth of the stream. All surface water should be considered biologically contaminated, especially near and downstream from populated places. Also, surface water is usually moderately hard and very turbid. The topography is composed of plains with slopes of less than 30 percent, but usually less than 10 percent, and local relief of generally less than 152 meters. Annual precipitation ranges from about 1,000 to 1,200 millimeters.

Ground Water:

Map unit 2 covers nearly all of the province. Very small to very large quantities of ground water are available from Tertiary to Quaternary age limestone at depths ranging from 5 to 25 meters. Ground water quality is generally fresh and very hard, except near coastal areas where it is brackish to saline. Within or near urban areas, shallow ground water may be contaminated with biological and/or chemical wastes. Major aquifers include the karstic limestone in the La Toca, the Cevicos, the Arroyo Blanco, the Higuerito, the Arroyo Seco, the Sombrieto, the Lemba, the Florentino, the Abuillot, the Plaisance, and the Neiba Formations. A reef limestone unit, the Villa Trina Formation, is also present.

Provincia de La Vega

Area:	2,287 square kilometers (4.7 percent of the country)
Estimated Population (2000):	390,314 (4.6 percent of the population)
Population Density:	171 people per square kilometer
Province Capital:	Concepcion de La Vega
Location:	This province is in the central part of the country. Bordering provinces are Santiago, San Juan, and Azua to the west, Peravia is to the south, Monsenor Nouel, Sanchez Ramirez, and Duarte to the east, and Salcedo and Espaillat to the north.

Surface Water:

Fresh water is perennially available in the northern part of the province and near the western and southern parts. Enormous quantities of fresh water are available from the Tavera Reservoir, and moderate quantities of fresh water are available from the upper reaches of the Rio Yaque del Norte (map unit 1). In 1993 the capacity of the Tavera Reservoir had been reduced by 20.7 percent due to the reservoir filling with sediment. Small to moderate quantities of fresh water are available from the upper reaches of the Rio del Medio, Rio Nizao, Rio Jimenoa, Rio Camu, and the lower reaches of the Rio Jima (map unit 2). Very small to small quantities of fresh water are perennially available from the upper reaches of the Rio Las Cuevas and the Rio Blanco (map unit 3). In the rest of the province, meager to moderate quantities of fresh water are seasonally available (map unit 4). Moderate quantities of water may be available during the high flow period, which generally occurs from April to October. Smaller streams may go dry during the low-flow period, which generally occurs from November to March. These streams drain the Cordillera Central Mountains, and are flashy, rising guickly to their peak flow in response to precipitation. All surface water should be considered to be biologically contaminated, especially near and downstream of populated places. Also, surface water is usually moderately hard and very turbid. The topography is generally mountainous with slopes of greater than 45 percent and local relief greater than 610 meters. However, areas of plains exist in the Rio del Medio and Rio Yaque del Norte stream valleys and in the northeast near the Rio Camu. These plains have slopes of less than 30 percent, but usually less than 10 percent, and local relief of less than 152 meters. An area of hills is east of the Rio Yague del Norte stream valley. These hills have slopes of 30 to 45 percent and local relief of 152 to 610 meters. Annual precipitation for this province probably ranges from greater than 1,000 to 1,800 millimeters.

Ground Water:

The best areas for ground water exploration are the alluvial aquifers in scattered areas in the central, eastern, and northern parts of the province. About 5 percent of the province is in map unit 1. Small to large quantities of fresh water are available from Quaternary to Recent age alluvial aquifers. These aquifers consist primarily of sand and gravel interbedded with clay at depths ranging from 5 to 50 meters, but locally can be up to 200 meters. Large quantities of ground water are available as the percentage of clay content in the aquifer decreases. Ground water is soft to moderately hard. Within or near urban areas, shallow ground water may be contaminated with biological and/or chemical wastes. Alluvial aquifers are suitable for municipal and irrigation wells.

Map unit 3 covers about 15 percent of the province and is in the southern and northern parts of the province. Very small to large quantities of fresh water are available from differentiated and undifferentiated Tertiary age sedimentary rocks with minor metamorphic rocks at depths ranging from 5 to 25 meters for low-lying areas and 100 to 200 meters for mountainous areas. Ground water is locally very hard in areas with high hydrogen-ion concentration (pH) where limestone is encountered. Within or near urban areas, shallow ground water may be contaminated with biological and/or chemical wastes. Primary aquifers include the Miocene age Arroyo Blanco, the Arroyo Seco, and the Via Formations. Other aquifers include the Oligocene age Luperon Formation and the Eocene age La Isla Formation.

The rest of the province lies in map units 4 and 5 where ground water exploration is not recommended during military exercises without site-specific reconnaissance.

Provincia Maria Trinidad Sanchez

Area:	1,271.7 square kilometers (2.6 percent of the country)
Estimated Population (2000):	142,030 (1.7 percent of the population)
Population Density:	112 people per square kilometer
Province Capital:	Nagua
Location:	This province is in the north-central part of the country, bordering the Atlantic Ocean to the north and east. Bordering provinces are Samana to the east, Duarte to the south and southwest, and Espaillat to the west.

Surface Water:

Fresh water is perennially available in small to moderate quantities from the Rio Boba and the Rio Nagua (map unit 2). Fresh water is seasonally available from the rest of the province in meager to moderate quantities from intermittent streams (map unit 4). Smaller streams in this category go dry during low flow periods, which generally occur from November to March. Moderate quantities may be available after large storm events, or during high flow periods, which generally occur from April to October. All surface water should be considered biologically contaminated, especially near and downstream from populated places. Also, surface water is usually soft to moderately hard and is very turbid. The areas north of the Rio Boba and in the far eastern corner of the province are mostly plains. These plains have slopes of less than 30 percent, but usually less than 10 percent, and local relief of less than 152 meters. Isolated pockets of hills are on the northern coast, and in the west and southwest are some hills that grade into the steep Cordillera Septentrional mountains. The hills generally have slopes of greater than 45 percent and local relief of greater than 610 meters. Annual precipitation ranges from 1,600 to 2,400 millimeters.

Ground Water:

The best areas for ground water exploration are the alluvial aquifers in scattered areas in the central and southern parts of the province. About 10 percent of the province is in map unit 1. Small to large quantities of fresh water are available from Quaternary to Recent age alluvial aquifers. These aquifers consist primarily of sand and gravel interbedded with clay at depths ranging from 5 to 50 meters, but locally can be up to 200 meters. Large quantities of ground water are available as the percentage of clay content in the aquifer decreases. Ground water is soft to moderately hard. Within or near urban areas, shallow ground water may be contaminated with biological and/or chemical wastes. Care should be taken to avoid excessive pumping along coastal areas where saline water underlies fresh water zones. Alluvial aquifers are suitable for municipal and irrigation wells.

Map unit 2 covers the central and northern parts of the province (about 45 percent). Very small to very large quantities of ground water are available from Tertiary to Quaternary age limestone at depths ranging from 5 to 25 meters for low-lying areas and 100 to 200 meters for mountainous areas. Ground water quality is generally fresh and very hard, except near coastal areas where it is brackish to saline. Within or near urban areas, shallow ground water may be contaminated with biological and/or chemical wastes. Major aquifers include the karstic limestone in the La Toca, the Cevicos, the Arroyo Blanco, the Higuerito, the Arroyo

Seco, the Sombrieto, the Lemba, the Florentino, the Abuillot, the Plaisance, and the Neiba Formations. A reef limestone unit, the Villa Trina Formation, is also present.

The rest of the province lies in map units 4 and 5 where ground water exploration is not recommended during military exercises without site-specific reconnaissance.

Provincia de Monsenor Nouel

Area:	992 square kilometers (2 percent of the country)
Estimated Population (2000):	174,923 (2 percent of the population)
Population Density:	176 people per square kilometer
Province Capital:	Bonao
Location:	This province is in the central part of the country. Bordering provinces are La Vega to the north and west, Peravia and San Cristobal to the south, and Sanchez Ramirez and Monte Plata to the east.

Surface Water:

Fresh water is perennially available from streams and reservoirs throughout this province. Very large quantities of fresh water are available from the Rincon Reservoir on the Rio Jima and the Hatillo Reservoir on the Rio Yuna (map unit 1). Sedimentation had reduced the capacities of the Rincon Reservoir by 19.3 percent in 1993 and the Hatillo Reservoir by 14.8 percent in 1994. Moderate quantities of fresh water are available from the Rio Yuna (map unit 1). Small to moderate quantities of fresh water are available from the Rio Jima (map unit 2). Very small to small quantities of fresh water are available from the Rio Blanco (map unit 3). The rest of the province has meager to moderate quantities of fresh water seasonally available from intermittent streams (map unit 4). Smaller streams in this category go dry during the low flow period, which generally occurs from November to March. Moderate quantities may be available after large storm events, or during the high flow period, which generally occurs from April to October. All surface water should be considered to be biologically contaminated, especially near and downstream of populated places. Also, surface water is usually soft to moderately hard and very turbid. Almost one-half of this province is mountainous, with slopes greater than 45 percent and local relief greater than 610 meters. These mountains are in the western and southwestern parts of the province, and are part of the Cordillera Central. In the northern part of the province are hills with slopes of 30 to 45 percent and local relief of 152 to 610 meters. Plains between the mountains and in the river valleys have slopes of less than 30 percent, but generally less than 10 percent, and local relief of less than 152 meters. Annual precipitation probably ranges from 1,400 to 1.800 millimeters.

Ground Water:

The best areas for ground water exploration are the alluvial aquifers in scattered areas in the central and eastern parts of the province. About 20 percent of the province is in map unit 1. Small to large quantities of fresh water are available from Quaternary to Recent age alluvial aquifers. These aquifers consist primarily of sand and gravel interbedded with clay at depths ranging from 5 to 50 meters, but locally can be up to 200 meters. Large quantities of ground water are available as the percentage of clay content in the aquifer decreases. Ground water is soft to moderately hard. Within or near urban areas, shallow ground water may be contaminated with biological and/or chemical wastes. Alluvial aquifers are suitable for municipal and irrigation wells.

The rest of the province lies in map units 4 and 5 where ground water exploration is not recommended during military exercises without site-specific reconnaissance.

Provincia de Monte Cristi

Area:	1,924.4 square kilometers (4.5 percent of the country)
Estimated Population (2000):	103,711 (1.2 percent of the population)
Population Density:	54 people per square kilometer
Province Capital:	San Fernando de Monte Cristi
Location:	This province is in the northwestern part of the country, bordering the Atlantic Ocean to the north and west and Haiti to the southwest. Bordering provinces are Dajabon and Santiago Rodriguez to the south, Valverde to the east, and Puerto Plata to the northeast.

Surface Water:

Fresh water is available in the southern half of the province from streams, reservoirs, and a lake. The Maguaca Reservoir on the Rio Maguaca, the Chacuey Reservoir on the Rio Chacuey, and the Laguna Saladilla provide very large quantities of water (map unit 1). The primary use of the Maguaca and the Chacuey Reservoirs is for the provision of potable water. The largest stream is the Rio Yaque del Norte, which provides moderate quantities of fresh water (map unit 1). Small to moderate guantities of fresh water are available from the Rio Guavubin (map unit 2). Very small to small quantities of fresh water are available from the Rio Maguaca and the Rio Chacuey (map unit 3). Map unit 4 contains meager to moderate quantities of fresh water seasonally available from intermittent streams. Smaller streams may go dry during the low flow season, which generally occurs from November to March. Moderate quantities may be available after large storm events or during the high flow period, which generally occurs from April to October. Meager to enormous guantities of brackish to saline water are available from small lakes and ponds, mangrove swamps, swamps and the mouth of the Rio Yaque del Norte, in the northeastern part of the province (map unit 6). In general, this province is arid to semiarid and is an area of plains. An area of hills is in the northern part of the province near the coast. The plains have slopes of less than 30 percent, but generally less than 10 percent, and local relief of less than 152 meters. Most of the hills have slopes of 30 to 45 percent and local relief of 152 to 610 meters. Annual precipitation ranges from 600 millimeters in the west to over 1,000 millimeters in the south and east.

Ground Water:

The best areas for ground water exploration are the alluvial aquifers in the central parts of the province. About 30 percent of the province is in map unit 1. Small to large quantities of fresh water are available from Quaternary to Recent age alluvial aquifers. These aquifers consist primarily of sand and gravel interbedded with clay at depths ranging from 5 to 50 meters, but locally can be up to 200 meters. Large quantities of ground water are available as the percentage of clay content in the aquifer decreases. Ground water is soft to moderately hard. Within or near urban areas, shallow ground water may be contaminated with biological and/or chemical wastes. Care should be taken to avoid excessive pumping along coastal areas where saline water underlies fresh water zones. Alluvial aquifers are suitable for municipal and irrigation wells.

Map unit 3 covers about 65 percent of the province and is in the southern and northern parts of the province. Very small to large quantities of fresh water are available from differentiated

and undifferentiated Tertiary age sedimentary rocks with minor metamorphic rocks at depths ranging from 5 to 25 meters for low-lying areas and 100 to 200 meters for mountainous areas. Ground water is locally very hard only in areas with high hydrogen-ion concentration (pH) where limestone is encountered. Within or near urban areas, shallow ground water may be contaminated with biological and/or chemical wastes. Primary aquifers include the Miocene age Arroyo Blanco, the Arroyo Seco, and the Via Formations. Other aquifers include the Oligocene age Luperon Formation and the Eocene age La Isla Formation.

The rest of the province lies in map units 5 and 6 where ground water exploration is not recommended during military exercises without site-specific reconnaissance.

Provincia de Monte Plata

Area:	2,633.0 square kilometers (5.4 percent of the country)
Estimated Population (2000):	174,126 (2.0 percent of the population)
Population Density:	66 people per square kilometer
Province Capital:	Monte Plata
Location:	This province is in the eastern part of the country. Bordering provinces are Hato Mayo, Samana, and Duarte to the north; Sanchez Ramirez, Monsenor Nouel, and San Cristobal to the east; and San Pedro de Macoris to the southeast. The Distrito Nacional is to the south. Delineating this southern border are segments of the Rio Ozama and the Rio Yabacao.

Surface Water:

Fresh water is perennially available from two major rivers in the western and southern parts of the province. Moderate quantities of fresh water are available from the middle reaches of the Rio Ozama (map unit 1). Small to moderate quantities of fresh water are available from the upper reaches of the Rio Ozama and the Rio Yabacao. Fresh surface water is seasonally available in meager to moderate quantities from intermittent streams (map unit 4). During low flow seasons, which generally occur from November to March, smaller streams in this category may go dry. Moderate quantities may be found after large storm events and during high flow periods, which generally occur from April to October. Streams in an area of the northeastern part of the province provide meager to very small quantities of water. Any surface water that flows after storm events here is guickly channeled or absorbed into the underlying, very permeable limestone aquifer. This area is also called "cockpit country" or "egg carton" country because of the appearance of the ground surface; abundant precipitation has created sinkholes that are surrounded by rounded hills. The southern onethird of the basin is mostly plains with slopes of less than 30 percent, but generally less than 10 percent, and local relief of less than 152 meters. Hills are scattered throughout the northern part of the plains and in the northern and western parts of the province. These hills have slopes of 30 to 45 percent and local relief of 152 to 610 meters. Annual precipitation generally ranges from greater than 1,600 millimeters in the southeast to 2,200 millimeters in the north.

Ground Water:

Map unit 2 covers about 35 percent of the province in areas of the north and south of the province. Very small to very large quantities of ground water are available from Tertiary to Quaternary age limestone at depths ranging from 5 to 25 meters in low-lying areas and from 100 to 200 meters in mountainous areas. Ground water quality is generally fresh and very hard. Within or near urban areas, shallow ground water may be contaminated with biological and/or chemical wastes. Major aquifers include the karstic limestone in the La Toca, the Cevicos, the Arroyo Blanco, the Higuerito, the Arroyo Seco, the Sombrieto, the Lemba, the Florentino, the Abuillot, the Plaisance, and the Neiba Formations. A reef limestone unit, the Villa Trina Formation, is also present.

The rest of the province lies in map units 4 and 5 where ground water exploration is not recommended during military exercises without site-specific reconnaissance

Provincia de Pedernales

Area:	2,074.5 square kilometers (4.3 percent of the country)
Estimated Population (2000):	19,698 (0.2 percent of the population)
Population Density:	9 people per square kilometer
Province Capital:	Pedernales
Location:	This province is in the southwestern part of the country, bordering the Caribbean Sea to the south, southeast, and southwest and Haiti to the west. Bordering provinces are Independencia to the north and Barahona to the northeast.

Surface Water:

Fresh water is perennially available in very small to small quantities from the Rio Pedernales (map unit 3). In the northwestern part of the province, fresh water is seasonally available in meager to moderate quantities from intermittent streams that drain the southern flanks of the Sierra de Baoruco Mountains (map unit 4). Many of these streams are flashy and rapidly rise to their peak flows in response to precipitation. In the southern two-thirds of the province, only meager to very small quantities of fresh water are available from streams after storm events (map unit 5). This is because this area is underlain by a very permeable limestone aguifer. Any surface water guickly infiltrates or is absorbed by the underlying limestone aguifer. On the southern and eastern coasts, meager to enormous quantities of brackish to saline water are available from Laguna Oviedo, from numerous ponds, and from mangrove swamps surrounding the ponds (map unit 6). Most of the ponds are probably saline. All surface water should be considered biologically contaminated, especially near and downstream from populated places. Also, surface water is usually moderately hard and very turbid. The southern two-thirds of the country are plains with slopes of less than 30 percent, but generally less than 10 percent, and local relief of generally less than 152 meters. Isolated pockets of hills exist throughout these plains. In the northwestern part of the province, the topography becomes mountainous with slopes greater than 45 percent and local relief greater than 152 to 610 meters. Annual precipitation ranges from about 600 millimeters on the southern coast to 2,000 millimeters on the slopes of the Sierra de Baoruco.

Ground Water:

Map unit 2 covers about 95 percent of the province and is in the eastern part of the province. Very small to very large quantities of ground water are available from Tertiary to Quaternary age limestone at depths ranging from 5 to 25 meters for low-lying areas and 100 to 200 meters for mountainous areas. Ground water quality is generally fresh and very hard, except near coastal areas where it is brackish to saline. Within or near urban areas, shallow ground water may be contaminated with biological and/or chemical wastes. Major aquifers include the karstic limestone in the La Toca, the Cevicos, the Arroyo Blanco, the Higuerito, the Arroyo Seco, the Sombrieto, the Lemba, the Florentino, the Abuillot, the Plaisance, and the Neiba Formations. A reef limestone unit, the Villa Trina Formation, is also present.

Provincia de Peravia

Area:	1,647.7 square kilometers (3.4 percent of the country)
Estimated Population (2000): 223,273 (2.6 percent of the population)	
Population Density:	135 people per square kilometer
Province Capital:	Bani
Location:	This province is in the south-central part of the country, bordering the Caribbean Sea to the south. Bordering provinces are La Vega and Monsenor Nouel to the north, Azua to the west, and San Cristobal to the east. The Rio Ocoa delineates part of the western border with Azua, and the Rio Nizao delineates part of the eastern border with San Cristobal.

Surface Water:

Fresh water is perennially available from streams and reservoirs throughout the province. Very large quantities of fresh water are available from the Jiguey, the Aguacate, the Las Barias, and the Valdesia Reservoirs (map unit 1). These reservoirs probably have large sedimentation problems. By 1991 sedimentation had reduced the capacity of the Valdesia Reservoir by 26.1 percent. Small to moderate quantities of fresh water are available from the Rio Nizao (map unit 2). Very small to small quantities of fresh water are available from the Rio Ocoa and the upper reaches of the Rio Las Cuevas. The rest of the province has meager to moderate quantities of water seasonally available from intermittent streams (map unit 4). The smaller streams may go dry during low flow seasons, which generally occur from November to March. Moderate quantities may be available after large storm events. The southern part of this province is developed for agriculture, indicating the existence of numerous canals. All surface water should be considered biologically contaminated, especially near and downstream of populated places. Also, surface water is generally soft to moderately hard and very turbid. The lower one-third of the province is plains with pockets of hills. Slopes and relief are greater in the northernmost parts of these plains. The plains have slopes of less than 30 percent, but generally less than 10 percent, and local relief of less than 152 meters. Except in some stream valleys, the northern part of the province is mountainous, with slopes greater than 45 percent and local relief greater than 610 meters. Annual precipitation ranges from about 800 millimeters in the southwest to 1,500 millimeters in the northeast.

Ground Water:

Map unit 2 covers about 55 percent of the province mainly in the western and southern parts of the province. Very small to very large quantities of ground water are available from Tertiary to Quaternary age limestone at depths ranging from 5 to 25 meters in low-lying areas and 100 to 200 meters in mountainous areas. Ground water quality is generally fresh and very hard, except near coastal areas where it is brackish to saline. Within or near urban areas, shallow ground water may be contaminated with biological and/or chemical wastes. Major aquifers include the karstic limestone in the La Toca, the Cevicos, the Arroyo Blanco, the Higuerito, the Arroyo Seco, the Sombrieto, the Lemba, the Florentino, the Abuillot, the Plaisance, and the Neiba Formations. A reef limestone unit, the Villa Trina Formation, is also present.

Map unit 3 covers about 25 percent of the province and is in the southern, northern, and central parts of the province. Very small to large quantities of fresh water are available from differentiated and undifferentiated Tertiary age sedimentary rocks with minor metamorphic rocks at depths ranging from 5 to 25 meters in low-lying areas and 100 to 200 meters in mountainous areas. Ground water is locally very hard only in areas with high hydrogen-ion concentration (pH) where limestone is encountered. Within or near urban areas, shallow ground water may be contaminated with biological and/or chemical wastes. Primary aquifers include the Miocene age Arroyo Blanco, the Arroyo Seco, and the Via Formations. Other aquifers include the Oligocene age Luperon Formation and the Eocene age La Isla Formation.

The rest of the province lies in map unit 5 where ground water exploration is not recommended during military exercises in these areas without site-specific reconnaissance.

Provincia de Puerto Plata

Area:	1,856.9 square kilometers (3.8 percent of the country)
Estimated Population (2000):	302,799 (3.5 percent of the population)
Population Density:	163 people per square kilometer
Province Capital:	San Felipe de Puerto Plata
Location:	This province is in the northwestern part of the country, bordering the Atlantic Ocean to the north. Bordering provinces are Monte Cristi to the west and southwest, Valverde and Santiago to the south, and Espaillat to the east. The Rio Yasica delineates part of the eastern border with Espaillat.

Surface Water:

Fresh water is perennially available in small to moderate quantities from the Rio Bajabonico and from the Rio Yasica (map unit 2). Fresh water is seasonally available from intermittent streams (map unit 4). These intermittent streams drain the northern flanks of the Cordillera Septentrional, and may provide moderate quantities of fresh water during large storm events or high flow periods. The high flow period for the country generally occurs between April and October. All surface water should be considered to be biologically contaminated, especially near and downstream of populated places. Also, surface water is usually soft to moderately hard and very turbid. Near the coast and in stream valleys are plains where most slopes are less than 30 percent, but generally less than 10 percent, and local relief is less than 152 meters. Farther south, the topography becomes hilly, where most slopes are 30 to 45 percent and local relief is generally 152 to 610 meters. In the south-central and southeastern parts of the province, topography becomes mountainous, where most slopes are greater than 45 percent and local relief is greater than 610 meters. Due to the steep slopes, torrential flow may occur after precipitation. Annual precipitation ranges from 1,000 millimeters in the west to greater than 2,000 millimeters in the east.

Ground Water:

Map unit 1 covers a small part of the province along the Rio Bajabonico, which is the best are for exploration. Samll to large quantities of fresh water are available from Quaternanry to Recent age alluvial aquifers. These aquifers consist of primarily sand and gravel interbedded with clay at depths ranging from 5 to 50 meters, but locally can be up to 200 meters. Large quantities of ground water are available as the percentage of clay content in the aquifer decreases. Ground water is soft to moderately hard. Within or near urban areas, shallow ground water may be contaminated with biological and/or chemical wastes. Care should be taken to avoid excessive pumping along coastal areas where saline water underlies fresh water zones. Alluvial aquifers are suitable for municipal and irrigation wells.

Map unit 2 covers about 15 percent of the province mainly in the eastern part of the province. Very small to very large quantities of ground water are available from Tertiary to Quaternary age limestone at depths ranging from 5 to 25 meters for low-lying areas and 100 to 200 meters for mountainous areas. Ground water quality is generally fresh and very hard, except near coastal areas where it is brackish to saline. Within or near urban areas, shallow ground water may be contaminated with biological and/or chemical wastes. Major aquifers include the karstic limestone in the La Toca, the Cevicos, the Arroyo Blanco, the Higuerito,

the Arroyo Seco, the Sombrieto, the Lemba, the Florentino, the Abuillot, the Plaisance, and the Neiba Formations. A reef limestone unit, the Villa Trina Formation, is also present.

Map unit 3 covers about 80 percent of the province and is in the southern, northern, western, and east-central parts of the province. Very small to large quantities of fresh water are available from differentiated and undifferentiated Tertiary age sedimentary rocks with minor metamorphic rocks at depths ranging from 5 to 25 meters for low-lying areas and 100 to 200 meters for mountainous areas. Ground water is locally very hard only in areas with high hydrogen-ion concentration (pH) where limestone is encountered. Within or near urban areas, shallow ground water may be contaminated with biological and/or chemical wastes. Primary aquifers include the Miocene age Arroyo Blanco, the Arroyo Seco, and the Via Formations. Other aquifers include the Oligocene age Luperon Formation and the Eocene age La Isla Formation.

The rest of the province lies in map unit 5 where ground water exploration is not recommended during military exercises without site-specific reconnaissance.

Provincia de Salcedo

Area:	440.4 square kilometers (1.0 percent of the country)
Estimated Population (2000): 106,450 (1.2 percent of the population)	
Population Density:	242 people per square kilometer
Province Capital:	Salcedo
Location:	This province is in the north-central part of the country. Bordering provinces are Espaillat to the north and west, La Vega to the south, and Duarte to the east.

Surface Water:

Meager to moderate quantities of fresh water are seasonally available from intermittent streams (map unit 4). Topography in the southern half of the province consists of plains with streams that drain from the southern flanks of the Cordillera Septentrional mountains into the Rio Camu. Northward, into the Cordillera Septentrional, the topography becomes rugged with slopes generally greater than 45 percent and local relief greater than 610 meters. Farther north in these mountains, the topography becomes less rugged with hills where slopes are 30 to 45 percent and local relief is 152 to 610 meters. Annual precipitation generally ranges from 1,400 to 1,800 millimeters.

Ground Water:

Map unit 2 covers about 50 percent of the province in the northern and central parts of the province. Very small to very large quantities of ground water are available from Tertiary to Quaternary age limestone at depths ranging from 5 to 25 meters for low-lying areas and 100 to 200 meters for mountainous areas. Ground water quality is generally fresh and very hard. Within or near urban areas, shallow ground water may be contaminated with biological and/or chemical wastes. Major aquifers include the karstic limestone in the La Toca, the Cevicos, the Arroyo Blanco, the Higuerito, the Arroyo Seco, the Sombrieto, the Lemba, the Florentino, the Abuillot, the Plaisance, and the Neiba Formations. A reef limestone unit, the Villa Trina Formation, is also present.

The rest of the province lies in map units 4 and 5 where ground water exploration is not recommended during military exercises in these areas without site-specific reconnaissance.

Provincia de Samana

Area:	853.7 square kilometers (2 percent of the country)
Estimated Population (2000): 82,135 (1 percent of the population)	
Population Density:	96 people per square kilometer
Province Capital:	Santa Barbara de Samana
Location:	This province is mostly on a peninsula in the northeastern part of the country, bordered by the Atlantic Ocean to the north and the Bahia de Samana (Samana Bay) to the south. Bordering provinces are Maria Trinidad Sanchez and Duarte to the west, and Monte Plata and Hato Mayo to the south.

Surface Water:

Fresh water is perennially available in moderate quantities from the mouth of the Rio Yuma (map unit 1). Meager to moderate quantities of fresh water are seasonally available from intermittent streams (map unit 4). Moderate quantities of fresh water may be available during the high flow period, which generally occurs from April to October. During the low flow period, most streams go dry. Meager to enormous quantities of brackish to saline water are available near the mouth of the Rio Yuma (map unit 6). The ground surface in this area is low-lying and is periodically flooded by the Rio Yuma. All surface water should be considered biologically contaminated, especially near and downstream from populated areas. Also, surface water is usually soft to moderately hard and very turbid. The terrain is generally hilly and rugged. The hills are generally aligned in an east-west direction, and the southern-facing sides are generally steeper. In general, the slopes are 30 to 45 percent, and local relief is 152 to 610 meters. Near the coast and near the mouth of the Rio Yuma, the terrain is mostly plains. Slopes here are less than 30 percent, but generally less than 10 percent, and local relief is less than 152 meters. Annual precipitation generally ranges from 2,200 to 2,400 millimeters.

Ground Water:

The best areas for ground water exploration are the alluvial aquifers in the southern parts of the province. About 5 percent of the province is in map unit 1. Small to large quantities of fresh water are available from Quaternary to Recent age alluvial aquifers. These aquifers consist primarily of sand and gravel interbedded with clay at depths ranging from 5 to 50 meters, but locally up to 200 meters. Large quantities of ground water are available as the percentage of clay content in the aquifer decreases. Ground water is soft to moderately hard. Within or near urban areas, shallow ground water may be contaminated with biological and/or chemical wastes. Care should be taken to avoid excessive pumping along coastal areas where saline water underlies fresh water zones. Alluvial aquifers are suitable for municipal and irrigation wells.

Map unit 2 covers about 55 percent of the province and is in the central and northeastern parts of the province. Very small to very large quantities of ground water are available from Tertiary to Quaternary age limestone at depths ranging from 5 to 25 meters in low-lying areas and 100 to 200 meters in mountainous areas. The unit encompasses part of the "cockpit country" where a high density of sinkholes, mounds, fractures, and caverns can potentially contain very large quantities of ground water. Ground water quality is generally fresh and very hard, except near coastal areas where it is brackish to saline. Within or near urban

areas, shallow ground water may be contaminated with biological and/or chemical wastes. Major aquifers include the karstic limestone in the La Toca, the Cevicos, the Arroyo Blanco, the Higuerito, the Arroyo Seco, the Sombrieto, the Lemba, the Florentino, the Abuillot, the Plaisance, and the Neiba Formations. A reef limestone unit, the Villa Trina Formation, is also present.

The rest of the province lies in map units 4 and 6 where ground water exploration is not recommended during military exercises in these areas without site-specific reconnaissance.

Provincia Sanchez Ramirez

Area:	1,196.1 square kilometers (2.8 percent of the country)
Estimated Population (2000): 194,282 (2.3 percent of the population)	
Population Density:	162 people per square kilometer
Province Capital:	Cotui
Location:	This province is in the central part of the country. Bordering provinces are Duarte to the north, La Vega and Monsenor Nouel to the west, and Monte Plata to the south and east. Delineating sections of the northern border are the Rio Camu and the Rio Yuna.

Surface Water:

Fresh water is perennially available from the Hatillo Reservoir and from the Rio Camu and the Rio Yuna. Very large quantities of fresh water are available from the Rio Yuna (map unit 1). By 1994, sedimentation had reduced the capacity of the Hatillo Reservoir by 14.8 percent. Small to moderate quantities of fresh water are available from the Rio Camu (map unit 2). The rest of the province has meager to moderate quantities available from intermittent streams (map unit 4). All surface water should be considered biologically contaminated, especially near and downstream of populated areas. Also, surface water is generally soft to moderately hard and very turbid. About half of this province is plains and the other half hills. The plains are mostly in the north near the Rio Yuna and Hatillo Reservoir, with slopes are less than 30 percent, but generally less than 10 percent, and local relief is less than 152 meters. The hill areas generally have slopes between 30 and 45 percent and local relief between 152 and 610 meters. Annual precipitation generally ranges from 1,600 to 2,000 millimeters.

Ground Water:

The best areas for ground water exploration are the alluvial aquifers in the northern, southwestern, central, and southeastern parts of the province. About 20 percent of the province is in map unit 1. Small to large quantities of fresh water are available from Quaternary to Recent age alluvial aquifers. These aquifers consist primarily of sand and gravel interbedded with clay at depths ranging from 5 to 50 meters, but locally up to 200 meters. Large quantities of ground water are available as the percentage of clay content in the aquifer decreases. Ground water is soft to moderately hard. Within or near urban areas, shallow ground water may be contaminated with biological and/or chemical wastes. Alluvial aquifers are suitable for municipal and irrigation wells.

Map unit 2 covers about 5 percent of the province and is in the northeastern part of the province. Very small to very large quantities of ground water are available from Tertiary to Quaternary age limestone at depths ranging from 5 to 25 meters for low-lying areas and 100 to 200 meters for mountainous areas. Ground water quality is generally fresh and very hard. Within or near urban areas, shallow ground water may be contaminated with biological and/or chemical wastes. Major aquifers include the karstic limestone in the La Toca, the Cevicos, the Arroyo Blanco, the Higuerito, the Arroyo Seco, the Sombrieto, the Lemba, the Florentino, the Abuillot, the Plaisance, and the Neiba Formations. A reef limestone unit, the Villa Trina Formation, is also present.

The rest of the province lies in map units 4 and 5 where ground water exploration is not recommended during military exercises in these areas without site-specific reconnaissance.

Provincia de San Cristobal

Area:	1,265.8 square kilometers (2.6 percent of the country)
Estimated Population (2000): 519,906 (6.1 percent of the population)	
Population Density:	411 people per square kilometer
Province Capital:	Benemerita San Cristobal
Location:	This province is in the southern part of the country, bordered by the Caribbean Sea to the south. Bordering provinces are Monsenor Nouel and Monte Plata to the north and Peravia to the west, the Distrito Nacional is to the east, the Rio Haina delineates part of the eastern border, and the Rio Nizao delineates part of the western border.

Surface Water:

Fresh water is perennially available from reservoirs on the western border and from streams throughout this province. Very large quantities are available from the Jiguey, Aquacate, Las Barias, and Valdesia Reservoirs, which are on the Rio Nizao (map unit 1). By 1991 sedimentation had reduced the capacity of the Valdesia Reservoir by 26.1 percent. The capacities of the Jiguey and Aquacate Reservoirs are also being reduced by sedimentation. Small to moderate quantities of fresh water are available from the Rio Nizao and Rio Haina (map unit 2). Very small to small quantities of water are available from the Rio Nigua (map unit 3). The rest of the province has meager to moderate quantities of fresh water available from intermittent streams (map unit 4). All surface water should be considered biologically contaminated, especially near and downstream from populated places. Also, surface water is usually moderately hard and very turbid. Near the coast are plains with slopes of less than 30 percent, but generally less than 10 percent, and local relief of less than 152 meters. Plains are also in a small area of the northwest. These plains grade into hills that have slopes of 30 to 45 degrees and local relief of 152 to 610 meters. Over two-thirds of the province is mountainous, with slopes greater than 45 percent and local relief greater than 610 meters. Annual precipitation ranges from about 1,000 millimeters in the south to 1,800 millimeters in the northern.

Ground Water:

The best areas for ground water exploration are the alluvial aquifers in the southwestern and southeastern parts of the province. About 5 percent of the province is in map unit 1. Small to large quantities of fresh water are available from Quaternary to Recent age alluvial aquifers. These aquifers consist primarily of sand and gravel interbedded with clay at depths ranging from 5 to 50 meters, but locally up to 200 meters. Large quantities of ground water are available as the percentage of clay content in the aquifer decreases. Ground water is soft to moderately hard. Within or near urban areas, shallow ground water may be contaminated with biological and/or chemical wastes. Care should be taken to avoid excessive pumping along coastal areas where saline water underlies fresh water zones. Alluvial aquifers are suitable for municipal and irrigation wells.

Map unit 2 covers about 20 percent of the province and is in the southern part of the province. Very small to very large quantities of ground water are available from Tertiary to Quaternary age limestone at depths ranging from 5 to 25 meters in low-lying areas and

100 to 200 meters in mountainous areas. Ground water quality is generally fresh and very hard, except near coastal areas where it is brackish to saline. Within or near urban areas, shallow ground water may be contaminated with biological and/or chemical wastes. Major aquifers include the karstic limestone in the La Toca, The Cevicos, the Arroyo Blanco, the Higuerito, the Arroyo Seco, the Sombrieto, the Lemba, the Florentino, the Abuillot, the Plaisance, and the Neiba Formations. A reef limestone unit, the Villa Trina Formation, is also present.

Map unit 3 covers about 15 percent of the province and is in the south-central part of the province. Very small to large quantities of fresh water are available from differentiated and undifferentiated Tertiary age sedimentary rocks with minor metamorphic rocks at depths ranging from 5 to 25 meters in low-lying areas and 100 to 200 meters in mountainous areas. Ground water is locally very hard only in areas with high hydrogen-ion concentration (pH) where limestone is encountered. Within or near urban areas, shallow ground water may be contaminated with biological and/or chemical wastes. Primary aquifers include the Miocene age Arroyo Blanco, the Arroyo Seco, and the Via Formations. Other aquifers include the Oligocene age Luperon Formation and the Eocene age La Isla Formation.

The rest of the province lies in map units 4 and 5 where ground water exploration is not recommended during military exercises in these areas without site-specific reconnaissance.

Provincia de San Juan

Area:	3,569.4 square kilometers (7.3 percent of the country)
Estimated Population (2000): 265,562 (3.1 percent of the population)	
Population Density:	74 people per square kilometer
Province Capital:	San Juan de la Maguana
Location:	This province is in the west-central part of the country. Bordering provinces are Baoruco to the south, Santiago Rodriguez, Santiago, and La Vega to the north, Azua to the east; and Elias Pina to the west. The Rio Yaque del Sur delineates part of the eastern border.

Surface Water:

Fresh water is perennially available from numerous streams and reservoirs throughout the province. Very large quantities of fresh water are available from the Sabana Yequa Reservoir, the Sabaneta Reservoir, and the middle reaches of the Rio Yaque del Sur (map unit 1). The filling of the reservoirs with silt that has been eroded from the steep slopes of the Cordillera Central is a major problem in the Dominican Republic. By 1992 sedimentation had reduced the capacity of the Sabana Yegua by 12 percent; by 1999 the reduction was 17.5 percent. Small to moderate quantities of fresh water are available from the Rio San Juan, Rio Mijo, and the upper reaches of the Rio Yaque del Sur (map unit 2). Very small to small quantities of fresh water are available from the upper reaches of the Rio Macasia (map unit 3). The rest of the basin has meager to moderate quantities of fresh water available from intermittent streams (map unit 4). Smaller streams go dry during the low flow period, which generally occurs from November to March. Moderate guantities of water may be available during the high flow period, which generally occurs between April and October. All water should be considered biologically contaminated, especially near and downstream from populated places. Also, surface water is generally soft to moderately hard and very turbid. Most of the terrain is very mountainous, especially in the northern and southern parts of the province. In the northern part of the province are the southern slopes of the Cordillera Central mountains, and in the southern part are the northern slopes of the Sierra de Neiba mountains. These mountains have slopes greater than 45 percent and local relief greater than 610 meters. A large valley, called the Valle de San Juan, extends along the lower reaches of the Rio San Juan and eventually meets the border with Haiti. The terrain in this valley consists of plains with slopes of less than 30 percent, but generally less than 10 percent, and local relief of generally less than 152 meters. Annual precipitation for the province varies from less than 700 millimeters in the south to 1,400 millimeters in the north.

Ground Water:

The best areas for ground water exploration are the alluvial aquifers in the central and eastcentral parts of the province. About 20 percent of the province is in map unit 1. Small to large quantities of fresh water are available from Quaternary to Recent age alluvial aquifers. These aquifers consist primarily of sand and gravel interbedded with clay at depths ranging from 5 to 50 meters, but locally up to 200 meters. Large quantities of ground water are available as the percentage of clay content in the aquifer decreases. Ground water is soft to moderately hard. Within or near urban areas, shallow ground water may be contaminated with biological and/or chemical wastes. Alluvial aquifers are suitable for municipal and irrigation wells.

Map unit 2 covers about 40 percent of the province and is in the northern and southern parts of the province. Very small to very large quantities of ground water are available from Tertiary to Quaternary age limestone at depths ranging from 5 to 25 meters for low-lying areas and 100 to 200 meters for mountainous areas. Ground water quality is generally fresh and very hard. Within or near urban areas, shallow ground water may be contaminated with biological and/or chemical wastes. Major aquifers include the karstic limestone in the La Toca, the Cevicos, the Arroyo Blanco, the Higuerito, the Arroyo Seco, the Sombrieto, the Lemba, the Florentino, the Abuillot, the Plaisance, and the Neiba Formations.

Map unit 3 covers about 15 percent of the province and is in the western part of the province. Very small to large quantities of fresh water are available from differentiated and undifferentiated Tertiary age sedimentary rocks with minor metamorphic rocks at depths ranging from 5 to 25 meters for low-lying areas and 100 to 200 meters for mountainous areas. Ground water is locally very hard only in areas with high hydrogen-ion concentration (pH) where limestone is encountered. Within or near urban areas, shallow ground water may be contaminated with biological and/or chemical wastes. Primary aquifers include the Miocene age Arroyo Blanco, the Arroyo Seco, and the Via Formations. Other aquifers include the Oligocene age Luperon Formation and the Eocene age La Isla Formation.

The rest of the province lies in map units 5 and 6 where ground water exploration is not recommended during military exercises in these areas without site-specific reconnaissance.

Provincia de San Pedro de Macoris

Area:	1,255.5 square kilometers (2.6 percent of the country)
Estimated Population (2000): 260,629 (3 percent of the population)	
Population Density:	208 people per square kilometer
Province Capital:	San Pedro de Macoris
Location:	This province is in the southeastern part of the country, bordering the Caribbean Sea to the south. Bordering provinces are Monte Plata, Hato Mayo, and El Seibo to the north, and La Romana to the east, the Distrito Nacional is to the west. The Rio Cumayasa delineates the eastern border.

Surface Water:

Fresh water is perennially available in streams that are in the eastern half of the basin. The largest streams in this province are the Rio Macoris and the Rio Soco, which have small to moderate quantities of fresh water (map unit 2). Very small to small quantities of water are available from the Rio Cumayasa (map unit 3). In the rest of the province, meager to moderate quantities of fresh water are available from intermittent streams (map unit 4). Moderate quantities of fresh water may be available from the larger streams during the high flow period, which generally occurs from April to October. Near the mouths of the Rio Macoris, the Rio Soco, and the Rio Cumayasa, small to enormous quantities of brackish to saline water are available, due to saltwater intrusion into the mouths of these rivers (map unit 6). All surface water should be considered biologically contaminated, especially near and downstream of populated places. Also, surface water is usually moderately hard and very turbid. Most of the terrain, except for some hills in the extreme northern part of the province, consists of flat plains. Slopes are less than 30 percent, but generally less than 10 percent, and local relief is less than 152 meters. Annual precipitation generally ranges from 1,100 millimeters in the east to over 1,600 millimeters in the northwest.

Ground Water:

Map unit 2 covers about 90 percent of the province and is in the central and southern parts of the province. Very small to very large quantities of ground water are available from Tertiary to Quaternary age limestone at depths ranging from 5 to 25 meters for low-lying areas and 100 to 200 meters for mountainous areas. Ground water quality is generally fresh and very hard, except near coastal areas where it is brackish to saline. Within or near urban areas, shallow ground water may be contaminated with biological and/or chemical wastes. Major aquifers include the karstic limestone in the La Toca, the Cevicos, the Arroyo Blanco, the Higuerito, the Arroyo Seco, the Sombrieto, the Lemba, the Florentino, the Abuillot, the Plaisance, and the Neiba Formations. A reef limestone unit, the Villa Trina Formation, is also present.

Map unit 3 covers about 90 percent of the province and is in the northern and southern parts of the province. Very small to large quantities of fresh water are available from differentiated and undifferentiated Tertiary age sedimentary rocks with minor metamorphic rocks at depths ranging from 5 to 25 meters in low-lying areas and 100 to 200 meters in mountainous areas. Ground water is locally very hard only in areas with high hydrogen-ion concentration (pH) where limestone is encountered. Within or near urban areas, shallow ground water may be

contaminated with biological and/or chemical wastes. Primary aquifers include the Miocene age Arroyo Blanco, the Arroyo Seco, and the Via Formations. Other aquifers include the Oligocene age Luperon Formation and the Eocene age La Isla Formation.

The rest of the province lies in map unit 4 where ground water exploration is not recommended during military exercises without site-specific reconnaissance.

Provincia de Santiago

Area:	2,839 square kilometers (5.8 percent of the country)
Estimated Population (2000): 836,614 (9.8 percent of the population)	
Population Density:	295 people per square kilometer
Province Capital:	Santiago de los Caballeros
Location:	This province is in the northwestern part of the country. Bordering provinces are Puerto Plata and Valverde to the north, Santiago Rodriguez to the west, San Juan and La Vega to the south and southeast, and Espaillat to the east. Rio Mao delineates part of the western border.

Surface Water:

Fresh water is perennially available in numerous streams and reservoirs throughout the province. All of the major streams in this province drain the mountainous Cordillera Central. Very large quantities of fresh water are available from the Bao Reservoir and the Lopez-Angostura Reservoir, which are on the Rio Bao, and from the Tavera Reservoir on the Rio Yaque del Norte (map unit 1). Sedimentation is a major problem for these reservoirs. By 1993 sedimentation had reduced the capacity of the Tavera Reservoir by 20.7 percent. Moderate guantities of fresh water are available from the Rio Yague del Norte (map unit 1). Small to moderate quantities of fresh water are available from the Rio Mao, the Rio Amina. the Rio Bao, and from the upper reaches of the Rio Yasica (map unit 2). Meager to moderate quantities of fresh water are seasonally available from intermittent streams throughout the province (map unit 4). Smaller streams may go dry during the low flow season, which generally occurs from November to March. Moderate quantities may be available during the high flow period, which generally occurs from April to October. Downstream from Santiago de los Caballeros, both sides of the Yaque del Norte are highly developed for irrigated agriculture. All surface water should be considered biologically contaminated, especially near and downstream of populated places. Also, surface water is usually moderately hard and very turbid. A narrow strip of plains extends north of the Rio Yaque del Norte and along some of the stream valleys. These plains have slopes of less than 30 percent, but generally less than 10 percent, and local relief of less than 152 meters. South of the Rio Yague del Norte is a series of hills with slopes of 30 to 45 percent and local relief of 152 to 610 meters. The lower two-thirds of this basin has mountainous terrain, with slopes generally greater than 45 percent and local relief greater than 610 meters. Annual precipitation generally ranges from 900 to 1,300 millimeters.

Ground Water:

Map unit 3 covers about 40 percent of the province and is in the northern part of the province. Very small to large quantities of fresh water are available from differentiated and undifferentiated Tertiary age sedimentary rocks with minor metamorphic rocks at depths ranging from 5 to 25 meters in low-lying areas and 100 to 200 meters in mountainous areas. Ground water is locally very hard only in areas with high hydrogen-ion concentration (pH) where limestone is encountered. Within or near urban areas, shallow ground water may be contaminated with biological and/or chemical wastes. Primary aquifers include the Miocene age Arroyo Blanco, the Arroyo Seco, and the Via Formations. Other aquifers include the Oligocene age Luperon Formation and the Eocene age La Isla Formation.

Most of the rest of the province lies in map units 4 and 5 where ground water exploration is not recommended during military exercises without site-specific reconnaissance.

Provincia de Santiago Rodriguez

Area:	1,111.1 square kilometers (2.3 percent of the country)
Estimated Population (2000): 65,853 (0.8 percent of the population)	
Population Density:	59 people per square kilometer
Province Capital:	Sabaneta
Location:	This province is in the northwestern part of the country. Bordering provinces are Monte Cristi and Valverde to the north, Dajabon to the west, Elias Pina and San Juan to the south, and Santiago to the east. The Rio Mao delineates part of the eastern border.

Surface Water:

Fresh water is perennially available in small to moderate quantities from the Rio Guayubin and the Rio Mao (map unit 2). Fresh water is seasonally available in meager to moderate quantities from numerous intermittent streams (map unit 4). Smaller streams may go dry during the low flow period, which generally occurs from November to March. Moderate quantities may be available after storm events or during the high flow period, which generally occurs from April to October. All surface water should be considered biologically contaminated, especially near and downstream of populated places. Also, surface water generally is soft to moderately hard and very turbid. Topography consists of mostly plains in the northwestern section. These plains grade into hills to the southeast and into mountains to the south. An area of exception is the Rio Bao stream valley, where topography consists of flat plains. These plains have slopes of less than 30 percent, but generally less than 10 percent, and local relief of less than 152 meters. The mountains generally have slopes of greater than 45 percent and local relief of greater than 610 meters. The hills have slopes and local relief somewhere between that of the plains and mountains. Annual precipitation generally ranges from 1,200 to 1,600 millimeters.

Ground Water:

Map unit 3 covers about 25 percent of the province and is in the northern part of the province. Very small to large quantities of fresh water are available from differentiated and undifferentiated Tertiary age sedimentary rocks with minor metamorphic rocks at depths ranging from 5 to 25 meters for low-lying areas and 100 to 200 meters for mountainous areas. Ground water is locally very hard only in areas with high hydrogen-ion concentration (pH) where limestone is encountered. Within or near urban areas, shallow ground water may be contaminated with biological and/or chemical wastes. Primary aquifers include the Miocene age Arroyo Blanco, the Arroyo Seco, and the Via Formations. Other aquifers include the Oligocene age Luperon Formation and the Eocene age La Isla Formation.

The rest of the province lies in map unit 5 where ground water exploration is not recommended during military exercises without site-specific reconnaissance.

Provincia de Valverde

Area:	823.4 square kilometers (1.6 percent of the country)
Estimated Population (2000)	: 198,979 (2.3 percent of the population)
Population Density:	242 people per square kilometer
Province Capital:	Мао
Location:	This province is in the northern part of the country. Bordering provinces are Puerto Plata to the north, Monte Cristi to the west, Santiago Rodriguez to the south, and Santiago to the south and east.

Surface Water:

Fresh water is perennially available from numerous streams in the central and southern parts of this province. The largest stream is the Rio Yaque del Norte, which has moderate quantities perennially available (map unit 1). Small to moderate quantities of fresh water are available from the lower reaches of the Rio Mao and the Rio Amina (map unit 2). The rest of the basin has meager to moderate quantities of fresh water perennially available from intermittent streams (map unit 4). Moderate quantities of fresh water may be available during the high flow periods, which generally occur between April and October. During the low flow period, the smaller streams can go dry. The area around the Rio Yague del Norte is highly developed for irrigated agriculture, indicated by numerous canals in the plains to the north of this stream and probably in the stream valleys of the Rio Mao and the Rio Amina. All surface water should be considered biologically contaminated, especially near and downstream of populated places. Surface water is also generally soft to moderately hard, very turbid, and may be slightly brackish, due to the reuse of irrigation water. The plains to the north of the Rio Yaque del Norte, the stream valleys, and small areas in the southern part of the province have slopes of less than 30 percent, but generally less than 10 percent, and local relief of generally less than 152 meters. Hills in small areas to the south of the Rio Yague del Norte have slopes between 30 and 45 percent and local relief between 152 and 610 meters. Annual precipitation generally ranges from 800 millimeters in the west to 1,400 millimeters in the east.

Ground Water:

The best areas for ground water exploration are the alluvial aquifers in the central part of the province. About 10 percent of the province is in map unit 1. Small to large quantities of fresh water are available from Quaternary to Recent age alluvial aquifers. These aquifers consist primarily of sand and gravel interbedded with clay at depths ranging from 5 to 50 meters, but locally can be up to 200 meters. Large quantities of ground water are available as the percentage of clay content in the aguifer decreases. Ground water is soft to moderately hard. Within or near urban areas, shallow ground water may be contaminated with biological and/or chemical wastes. Alluvial aquifers are suitable for municipal and irrigation wells. Map unit 3 covers about 90 percent of the province and is in the northern and southern parts of the province. Very small to large quantities of fresh water are available from differentiated and undifferentiated Tertiary age sedimentary rocks with minor metamorphic rocks at depths ranging from 5 to 25 meters in low-lying areas and 100 to 200 meters in mountainous areas. Ground water is locally very hard only in areas with high hydrogen-ion concentration (pH) where limestone is encountered. Within or near urban areas, shallow ground water may be contaminated with biological and/or chemical wastes. Primary aguifers include the Miocene age Arroyo Blanco, the Arroyo Seco, and the Via Formations. Other aguifers include the Oligocene age Luperon Formation and the Eocene age La Isla Formation.

VI. Recommendations

A. General

In the Assessment of Drinking Water and Sanitation, 2000 in the Americas: Dominican Republic Analytical Report, several recommendations are made to improve the potable water and sanitation sector of the country.¹²³ A need exists for the government to re-establish priorities to increase investment in providing safe water and modernizing sanitation services. A comprehensive national water law is also warranted. Additional qualified professional and technical personnel are needed at the National Institute of Potable Water and Sewerage System (INAPA) and wastewater treatment plants. Such personnel include engineers, environmental scientists, wastewater treatment operators, geologists, biologists, and chemists. More extensive involvement and funding by non-governmental entities (e.g. the World Health Organization and the United Nations Children's Fund) are necessary to augment existing government resources in water-related construction projects, such as latrines. Adequate funding is necessary to the regions of the country that lack potable water supplies. Education of the population is necessary to curb open dumping of household garbage in surface water bodies.

Other actions needed to improve the sector are:

- Improve drinking water treatment technology;
- Promote health education for the population;
- Provide adequate operation and maintenance of drinking water treatment systems;
- Upgrade national drinking water quality to World Health Organization standards; and,
- Develop a comprehensive national plan for drinking water supply and sanitation.

B. National Water Resources Management and Policy

Water resources development and management programs are decentralized. The primary problem is the lack of a national commission for potable water supply and sanitation. Data related to wells and the various agencies and users maintain surface water systems. As a result, lack of coordination exists between agencies and users, as well as within the different sectors. This creates duplication of effort and a lack of exchange of technical knowledge and data.

The potential benefits of improved water resources management and policy are enormous. The broad goals should focus on public health, economic development, social well being, and environmentally sustainable development. With an established framework, certain national policy issues and management strategies would emerge. This would require an assessment of the purposes of various water resources projects such as water supply, water quality, irrigation, navigation, hydropower, and fish and wildlife. The in-country evaluation of all needs could lead to a restructuring of the water resources management and to a more defined national interest and policy.

Water resources management and policy are the core of efficient and equitable development. Recommended approaches for gradual improvement of the current management system are as follows:

- Form a national water commission;
- Establish a national water law;
- Form a water resources council;
- Conduct comprehensive water resources evaluations;
- Establish a national clearinghouse;
- Sponsor national and international meetings; and,
- Form task forces to address water resources issues.

These approaches are explained in the following paragraphs.

1. National Water Commission

A centralized national water commission within the country would regulate all water users and all water resources. The users would include hydropower, domestic water supply, irrigation, industry, and tourism. Users such as agriculture, environment, health, and electricity already have a national commission; but one institution, the National Institute of Hydrological Resources (INDRHI) is the maximum national authority for water resources. INDRHI has the authority to control and regulate the use of water and its analyses. However, other institutions have supporting roles for potable water and sanitation. These include (1) the National Institute for Potable Water and Sewerage Systems (INAPA); (2) the Corporation for Water Supply and Sanitation in Santo Domingo (CAASD); (3) the Corporation for Water Supply and Sanitation in Santiago (CORASSAN); and (4) the Moca Sewerage System Corporation (CORAAMOCA). Still other water institutions include the Electrical Dominican Corporation, which regulates hydroelectric production and electrical distribution; the Secretary of the State for Agriculture, which oversees water uses in agricultural production; and the Dominican Agrarian Institute which oversees water uses by settlements of farmers and for land distribution.

Another variation of the task force and the water resources council concepts is to establish a water resources commission. The task of this commission would be to evaluate the same national water policy issues discussed in the previous paragraph, with a view toward making recommendations on water policy and the appropriate level of Federal involvement. These recommendations should be documented in a report by the commission. The commission would consist of three to six high-level officials in the Dominican Republic. The President would appoint the commission members for 1 to 3 years with staggered terms for consistency and fresh approaches. Members should have a blend of various backgrounds; engineers, scientists, agricultural scientists, university professors, politicians, economists, and geologists are all good candidates. This commission would need a small staff to manage the details of the commission operation and to prepare and disseminate reports. The commission members would hold a series of public meetings and/or use a format of requesting testimony from a wide spectrum of professionals, agencies, and the public. Members would also solicit input from various national and international agencies. This, in effect, could result in a cost-free (to the Dominican Republic) task force representing a variety of entities. From this pool of manpower, several committees and subcommittees could be formed to thoroughly evaluate various subjects related to national water policy, water agencies involvement, and other national water resources needs.

2. National Water Law

Currently, the Dominican Republic has no comprehensive water law. Existing laws, which address water resources, conflict with one another. Therefore, a national water law would need to be put in place that is uncomplicated and enforceable.

3. Water Resources Council

Formation of a water resources council at the national or international level would encourage information exchange and possibly shared organizational funding for common needs. The council should be made up of high-level executives from member entities. At the national level, candidate members would be heads of national offices and development corporation presidents. At the international level, candidate members would include the heads of the United States Agency for International Development (USAID), the Cooperative of American Relief to Everywhere (CARE), and the European Economic Community (EEC). Each of the members could assign staff to help with special studies and evaluations. The focus of this council would be to discuss water resources activities in the Dominican Republic and act as a policy advisor to the Dominican Republic President. It is conceivable that member nations or other entities could contribute to a fund that would finance common water resources development or interrelated needs. Examples of common needs are: (1) development of a national database for hydrology and hydraulics information; (2) conservation of soil and water resources; and (3) environmental enhancement. The permanent establishment of a Water Resources Council to oversee the water resources policy is encouraged.

4. Comprehensive Water Resources Evaluations

The potential savings that could result from conducting comprehensive evaluations of all water resources and interrelated activities are enormous. These evaluations would require staffing for several years or a significant outside staffing contract. Objectives would be to analyze all ongoing and proposed water resources activities in the country. This would require discussions with hundreds of entities involved. These discussions would be followed with extensive field evaluations. After all the necessary field information is collected, the long and arduous task of research and analysis can begin. This task would uncover many commonalities and duplications, which could then be eliminated, allowing for a more cost-effective operation. Potential exists for significant savings by consolidating numerous similar or identical efforts into one.

5. National Clearinghouse

Another method of assimilating information among various national and international entities would be through the establishment of a clearinghouse. The first duty of this office would be to develop a mailing list of all entities with shared interests in a particular subject matter. Next, the parties involved in water resources development would be encouraged to forward their respective water resources proposals to the clearinghouse. The function of the clearinghouse would be to simply mail pertinent data to appropriate parties upon request. A primary difficulty with this alternative would be the high expenses for the staffing required. Another difficulty would be the process of obtaining uniform cooperation from all agencies involved. The only known examples of success with clearinghouses are in environments where the use of the process is mandated by force of law.

6. National and International Meetings

National and international symposia or meetings are established formats for encouraging the exchange of information. These meetings can be an excellent forum for scientists, engineers, and water managers to exchange ideas, concepts, and proven water resources management experiences. However, for effectiveness, the subject matter must not be too theoretical. Proposals should be realistic and immediately implementable, and suggestions for long-range projects established. A national gathering, with selected international participation, would be a

good initial meeting. This meeting would also be a good forum to discuss other national water policy alternatives, i.e., water resources council, comprehensive water resources evaluations, and national clearinghouses. The meeting with a suggested duration of 3 to 7 days should be held in an easily accessible place, such as Santo Domingo. Suggested topics and workshops to be covered include: national water policy issues, water conservation, drought management, major water resources projects either planned or under construction, experiments in changing crops, reforestation, soil erosion, irrigation techniques, well drilling, water quality, water treatment, and hydropower.

7. Formulation of Task Forces

The idea of a formulation of task forces is somewhat similar to other approaches previously discussed. The difference is that one major national agency would have to take the initiative to lead the program. The first step would be to identify the national needs of entities operating in the Dominican Republic. Such needs might include: a national water law, a national education program, a national database for technical data, national surveys and mapping, and a national program for soil and water conservation. The lead agency would then correspond with the various national and international entities to co-sponsor projects by assigning members of their organization to the task force.

8. Suggested Strategy

It is difficult to suggest a strategy because of a lack of knowledge of the reality of the bureaucracy and the political arena in the Dominican Republic. A well-designed program in any of the areas discussed could conceivably be worthwhile. From the perspective of an outsider, it appears that a two-pronged approach consisting of the permanent establishment of a National Water Commission and the passing of a National Water Law would produce the greatest results.

C. Watershed Protection and Management

A common concern of government officials and technical experts working in the Dominican Republic are the impacts of deforestation, hillside farming, and pollution on watersheds within the country. The development of a comprehensive watershed management plan is needed to minimize these impacts. Watershed planning involves developing permanent monitoring mechanisms to gauge pollution, educating residents (mainly poor farmers) within the river basin of the importance of reclamation, and developing economic incentives for users of the watershed basin.

In 1993 the Junta Agroempresarial Dominicana, on advice from the USAID, organized a workshop to seek ideas from government and non-government entities. As a result of this workshop, the following actions were recommended:¹²⁴

- Focus and develop a conservation plan on those watersheds with a large production of water (e.g., the Rio Ocoa-Rio Nizao, the Rio Yaque del Norte, the Rio Yuna, and the Rio Yaque del Sur);
- Draft an environmental education manual that is easily understood;
- Develop a program to monitor and maintain the quality of water at different levels of the watershed;

- Relocate poor farmers away from the watersheds, and provide an alternative source of income to ensure erosion and sedimentation levels are minimized to allow revegetated areas in or near watershed areas to stabilize; and,
- Regulate the use of pesticides in farmed areas where runoff or ground water flows directly into the river basin.

D. Troop Exercise Opportunities

U.S. Southern Command currently provides assistance to Latin American and Caribbean countries through its Humanitarian Civic Assistance exercises, which can include water well drilling. Wells are sometimes drilled and used as water supply for troops during these exercises. Upon completion of an exercise, any successful wells are appropriately fitted and turned over to the local communities for use as a water supply. Small surface impoundments could also be constructed by U.S. troops during troop engineering exercises, if conditions warrant. However, small surface impoundments should be constructed only in areas where no surface water contamination exists.

1. Well Exercises

Ground water is an indispensable complement to insufficient surface water supplies for domestic use in the Dominican Republic. Generally, ground water quality is considered good throughout the country. Installing small hand pump wells, which are in great demand especially in rural areas, as part of U.S. troop engineering exercises, could be of great benefit; these wells could be a source of safe water, replacing contaminated surface water supplies in certain areas of the country.

2. Small Surface Impoundments

In certain areas of the country, the construction of small impoundments for capturing water for water supply should be considered. In mountainous areas, depth to aquifers may be too great for troop exercises, and accessibility may be difficult. Other areas where small impoundments should be not considered are areas where aquifer drawdown is associated with the impacts of deforestation and where ground water exploration may be too difficult for troop exercises. Surface impoundments may also be beneficial for decreasing surface runoff and erosion, and for aiding aquifer recharge. Extreme caution should be exercised in site selection because of the potential for water contamination. These impoundments should be considered only in areas where the surface water is not heavily polluted, such as upstream from populated places, away from untreated domestic wastewater discharge, and away from industrial sites and major cities. The impoundments should be sited where water contamination would not be a problem. Designs of these impoundments will not be difficult, and construction techniques will be very similar to local construction techniques. The other main factors to successful siting are selecting a suitable site, sizing the embankment, and designing the outlet structures. The construction of these sites can be accomplished by U.S. troops.

E. Water Quality and Supply Involvement

Much of the population lacks access to water supply and sanitation services, which directly affects the quality of life. Wastewater treatment is also lacking throughout the country, with much effluent discharged into the waterways without treatment. Wastewater treatment is needed to improve the quality of the surface water resources of the country, because much of

the population uses surface water for water supply needs. Demand for potable water is growing, and funding is needed to improve the existing wastewater infrastructure to meet this demand.

Establishment of a periodic water quality monitoring system is recommended for both surface and ground water. Little chemical data exists on the state of health of the country's rivers and lakes. Wastewater discharge to surface water would need to be regulated and controlled through the use of permits. Regulations for the treatment of effluents to meet acceptable water quality standards should be established. The quality of surface and ground water would be assessed by sampling for inorganic and organic compounds, reviewing the analytical results, and preparing detailed maps of the concentrations. This would be useful to identify and characterize, if possible, contaminant sources and for any future remediation that might be warranted. For ground water, a well administrated protection program would need to be established, whereby a designated area around a known well would be off-limits to any activity that could potentially cause ground water contamination.

VII. Summary

Water resources, water supply, and proper sanitation services are the responsibilities of many government agencies. Uneven distribution of potable water and sewer services exist between urban and rural communities. Saline water intrusion in coastal areas, especially the southern part of the country, affects the potability of water supply wells in urban areas due to overuse. Some factors contributing to water resources, supply, and sanitation problems include:

- Uneven distribution/availability of potable water to the population;
- No comprehensive national water law;
- Lack of qualified personnel in water agencies;
- Improper solid waste disposal and inadequate wastewater treatment;
- Inadequate government funding to develop potable water supply; and
- Inadequate drainage and structures to control flooding.

The lack of a centralized water policy and the lack of regulatory enforcement of existing laws present major problems for the country. For example, the INAPA supposedly regulates the country's potable water and sanitation. However, this regulatory role is not being performed because of the lack of trained personnel. Also, existing laws are very conflictive, leading to doubts about how to enforce the regulations.

The recommendations offered in this report present some of the opportunities to improve the water resources situation. If adopted, these actions can have positive, long-term impacts. Many of the other issues discussed in this report require long-term institutional commitments to effect change. Water is critical, a main source of life and socioeconomic development of a country. Water and its use should be protected and managed responsibly in a sustainable way. Proper management of the abundant water resources can provide adequately for the needs of the country.

Endnotes

¹ Paul Simon, "Tapped Out: The Coming World Crisis in Water and What We Can Do About It," New York: Welcome Rain Publishers, 1998, p. 198.

² Paul Simon, "Tapped Out: The Coming World Crisis in Water and What We Can Do About It," New York: Welcome Rain Publishers, 1998, p. 198.

³ George Tchobanoglous and Edward D. Schroeder, "Water Quality," Reading, Massachusetts: Addison-Wesley Publishing Company, 1987, p. 1-4.

⁴ S. Caircross, Developing World Water, "The Benefits of Water Supply," Hong Kong: Grosvenor Press International, 1987, p. 30-34.

⁵ Library of Congress, Dominican Republic: A Country Study, Internet, http://lcweb2.loc.gov/cgi-bin/query/r?frd/cstdy:@field(DOCID+do0029), Accessed 13 December 2001, p. 1.

⁶ University of Texas, Paleo-seismic Investigation of the North American-Caribbean Strike-slip Plate Boundary, Dominican Republic, Internet,

http://www.ig/utexas.edu/rresearch/projects/dom.rep/dom.rep.htm, Accessed 13 December 2001, p. 1.

⁷ Library of Congress, Dominican Republic: A Country Study, Internet, http://lcweb2.loc.gov/cgi-bin/query/r?frd/cstdy:@field(DOCID+do0032), Accessed 13 December 2001, pp. 1-2.

⁸ Library of Congress, Dominican Republic: A Country Study, Internet, http://lcweb2.loc.gov/cgi-bin/query/r?frd/cstdy:@field(DOCID+do0034), Accessed 13 December 2001, p. 1.

⁹ Organization of American States, Case Study 1--Natural Resouces and Regional Development in the Dominican Republic, Internet,

http://www.oas.org/usde/publications/Unit/oea03e/ch06.htm, Accessed 14 December 2001, p. 1.

¹⁰ United Nations, ECLAC/CDCC Caribbean Sustainable Development, Internet, http://www.sdnp.undp.org/~eclac/CARMIN/DOCS/domrep.htm, Accessed 14 December 2001, p. 2.

¹¹ USA Today, "Georges Devastates Dominican Republic," Internet,

http://www.usatoday.com/weather/news/1998/wgdomini.htm, Accessed 14 December 2001, p. 1.

¹² Weatherwise, Weather Around the World, A Year of Epic Disasters, Internet, http://www.weatherwise.org/99ma.lecomte.int.html, Accessed 14 December 2001, p. 3.

¹³ R.D. Santiago, Proyecto de Manejo y Recuperacion de La Cuenca Del Rio Yaque Del Norte, Santiago: Instituto Superior De Agricultura, 2000, p. 3.

¹⁴ International Resources Group, Ltd., Dominican Republic Environmental Assessment, Contract No. PCE-1-00-96-00002-00, Santo Domingo: U.S. Agency for International Development, 2001, p. 12. ¹⁵ U.S. Agency for International Development, Seminar-Workshop, Sustainability of Water Resources in the Dominican Republic, Conclusions and Recommendations, Santo Domingo: Junta Agroempresarial Dominicana, Inc., 2001, p. 12-14.

¹⁶ Tomas Gonzalez, The Water in Dominican Republic, Santo Domingo: Instituto Nacional de Aguas Potables y Alcantarillados, No date, p. 4.

¹⁷ Organizacion Panamericana de la Salud, and Organizacion Mundial de la Salud, Division de Salud y Ambiente. Analisis Sectorial de Agua Potable y Saneamiento de Republica Dominicana, July 1998, p. 7.

¹⁸ International Resources Group, Ltd., Dominican Republic Environmental Assessment, Contract No. PCE-I-00-96-00002-00, Santo Domingo, September 2001, p. 12.

¹⁹ International Resources Group, Ltd., Dominican Republic Environmental Assessment, Contract No. PCE-I-00-96-00002-00, Santo Domingo, September 2001, p. 12.

²⁰ Pan American Health Organization, Assessment of Drinking Water and Sanitation, 2000 in the Americas: Dominican Republic Analytical Report, Internet,

http://www.cepis.ops-oms.org/indexeng.html, Accessed 24 January 2002.

²¹ Pan American Health Organization, Assessment of Drinking Water and Sanitation 2000 in the Americas: Dominican Republic Analytical Report, Internet,

http://www.cepis.ops-oms.org/indexeng.html, Accessed 24 January 2002.

²² Pan American Health Organization, Assessment of Drinking Water and Sanitation 2000 in the Americas: Dominican Republic Analytical Report, Internet,

http://www.cepis.ops-oms.org/indexeng.html, Accessed 24 January 2002.

²³ Pan American Health Organization, Assessment of Drinking Water and Sanitation 2000 in the Americas: Dominican Republic Analytical Report, Internet,

http://www.cepis.ops-oms.org/indexeng.html, Accessed 24 January 2002.

²⁴ International Resources Group, Ltd., Dominican Republic Environmental Assessment, Contract No. PCE-I-00-96-00002-00, Santo Domingo, September 2001, p. 36.

²⁵ International Resources Group, Ltd., Dominican Republic Environmental Assessment, Contract No. PCE-I-00-96-00002-00, Santo Domingo, September 2001, p. 36.

²⁶ International Resources Group, Ltd., Dominican Republic Environmental Assessment, Contract No. PCE-I-00-96-00002-00, Santo Domingo, September 2001, p. 35

²⁷ International Resources Group, Ltd., Dominican Republic Environmental Assessment, Contract No. PCE-I-00-96-00002-00, Santo Domingo, September 2001, p. 35.

²⁸ Oral communication, Freddy D. de Leon Montes de Oca, Corporacion del Acueducto y Alcantarillado de Santo Domingo, Santo Domingo, November 2001.

²⁹ Written correspondence, Freddy D. de Leon Montes de Oca, Corporacion del Acueducto y Alcantarillado de Santo Domingo, Santo Domingo, November 2001.

³⁰ Oral communication, Freddy D. de Leon Montes de Oca, Corporacion del Acueducto y Alcantarillado de Santo Domingo, Santo Domingo, November 2001.

³¹ Oral communication, Freddy D. de Leon Montes de Oca, Corporacion del Acueducto y Alcantarillado de Santo Domingo, Santo Domingo, November 2001.

³² Oral communication, Freddy D. de Leon Montes de Oca, Corporacion del Acueducto y Alcantarillado de Santo Domingo, Santo Domingo, November 2001.

³³ Written correspondence, Freddy D. de Leon Montes de Oca, Corporacion del Acueducto y Alcantarillado de Santo Domingo, Santo Domingo, November 2001.

³⁴ Oral communication, Dr. Pedro A. Castillo and Dr. Victor R. Vinas Nicolas, Universidad Nacional Pedro Henriquez Urena, Programa de Post-Grado en Ingemieria Sanitaria y Ambiental, Santo Domingo, November 2001.

³⁵ Pan American Health Organization, Assessment of Drinking Water and Sanitation, 2000 in the Americas: Dominican Republic Analytical Report, Internet,

http://www.cepis.ops-oms.org/indexeng.html, Accessed 24 January 2002.

³⁶ International Resources Group, Ltd., Dominican Republic Environmental Assessment, Contract No. PCE-I-00-96-00002-00, Santo Domingo, September 2001, p. 36.

³⁷ Oral communication, Freddy D. de Leon Montes de Oca, Corporacion del Acueducto y Alcantarillado de Santo Domingo, Santo Domingo, November 2001.

³⁸ International Resources Group, Ltd., Dominican Republic Environmental Assessment, Contract No. PCE-I-00-96-00002-00, Santo Domingo, September 2001, p. 35.

³⁹ Pan American Health Organization, Assessment of Drinking Water and Sanitation, 2000 in the Americas: Dominican Republic Analytical Report, Internet,

http://www.cepis.ops-oms.org/indexeng.html, Accessed 24 January 2002.

⁴⁰ International Resources Group, Ltd., Dominican Republic Environmental Assessment, Contract No. PCE-I-00-96-00002-00, Santo Domingo, September 2001, p. 36.

⁴¹ Instituto Nacional de Aguas Potables y Alcantarillados, Departamento de Diseno y Supervision Plantas de Tratamiento (Map), Distribucion Nacional de Plantas Potabilizadoras, Santo Domingo, August 2000.

⁴² International Resources Group, Ltd., Dominican Republic Environmental Assessment, Contract No. PCE-I-00-96-00002-00, Santo Domingo, September 2001, p. 41.

⁴³ Pan American Health Organization, Assessment of Drinking Water and Sanitation, 2000 in the Americas: Dominican Republic Analytical Report, Internet,

http://www.cepis.ops-oms.org/indexeng.html, Accessed 24 January 2002.

⁴⁴ International Resources Group, Ltd., Dominican Republic Environmental Assessment, Contract No. PCE-I-00-96-00002-00, Santo Domingo, September 2001, p. 38.

⁴⁵ International Resources Group, Ltd., Dominican Republic Environmental Assessment, Contract No. PCE-I-00-96-00002-00, Santo Domingo, September 2001, p. 38.

⁴⁶ International Resources Group, Ltd., Dominican Republic Environmental Assessment, Contract No. PCE-I-00-96-00002-00, Santo Domingo, September 2001, p. 38.

⁴⁷ Agency for International Development, LA-ID Rural Development Division, Resources Inventory: Dominican Republic, Santo Domingo, No date, p. T1.

⁴⁸ International Resources Group, Ltd., Dominican Republic Environmental Assessment, Contract No. PCE-I-00-96-00002-00, Santo Domingo, September 2001, p. 14. ⁴⁹ International Resources Group, Ltd., Dominican Republic Environmental Assessment, Contract No. PCE-I-00-96-00002-00, Santo Domingo, September 2001, p. 14.

⁵⁰ International Resources Group, Ltd., Dominican Republic Environmental Assessment, Contract No. PCE-I-00-96-00002-00, Santo Domingo, September 2001, p. 15.

⁵¹ International Resources Group, Ltd., Dominican Republic Environmental Assessment, Contract No. PCE-I-00-96-00002-00, Santo Domingo, September 2001, p. 9.

⁵² Herve Plusquellec, Bank's World, World Bank (International), "The Dominican Republic Takes the Lead," Vol. 8, No. 3, March 1989, p. 7.

⁵³ International Resources Group, Ltd., Dominican Republic Environmental Assessment, Contract No. PCE-I-00-96-00002-00, Santo Domingo, September 2001, p. 15.

⁵⁴ Pan American Health Organization, Dominican Republic: Basic Country Health Profiles, Summaries, 1999, Internet, http://www.paho.org/English/SHA/prfldor.htm, Accessed 24 August 2001.

⁵⁵ International Resources Group, Ltd., Dominican Republic Environmental Assessment, Contract No. PCE-I-00-96-00002-00, Santo Domingo, September 2001, p. 36.

⁵⁶ General Secretariat of the Organization of American States, Natural Resources Unit of the Department of Economic Affairs, Survey of the Natural Resources of the Dominican Republic: Study on the Development and Planning of Natural Resources, Washington, DC, 1969, p. 116.

⁵⁷ International Resources Group, Ltd., Dominican Republic Environmental Assessment, Contract No. PCE-I-00-96-00002-00, Santo Domingo, September 2001, p. 35.

⁵⁸ International Resources Group, Ltd., Dominican Republic Environmental Assessment, Contract No. PCE-I-00-96-00002-00, Santo Domingo, September 2001, p. 2.

⁵⁹ K.K. Framji and I.K. Mahajan, Irrigation and Drainage in the World: A Global Review, Edition 2, Vol. 1, New Deli, India: Caxton Press Private, Ltd., 1969, p. 249.

⁶⁰ Agency for International Development, LA-ID Rural Development Division, Resources Inventory: Dominican Republic, Santo Domingo, No date, p. T8.

⁶¹ Agency for International Development, LA-ID Rural Development Division, Resources Inventory: Dominican Republic, Santo Domingo, No date, p. T8.

⁶² Jose E. Marcano, Dominican Republic, Internet, http://crosswinds.net/~jmarcano/ingles/geography/climate.html, Accessed June 2001.

⁶³ Agency for International Development, LA-ID Rural Development Division, Resources Inventory: Dominican Republic, Santo Domingo, No date, p. T8.

⁶⁴ Jose E. Marcano, Dominican Republic, Internet,

http://crosswinds.net/~jmarcano/ingles/geography/climate.html, Accessed June 2001.

⁶⁵ Agency for International Development, LA-ID Rural Development Division, Resources Inventory: Dominican Republic, Santo Domingo, No date, p. T1.

⁶⁶ Gustavo Antonini, et al., The Dominican Republic: A Country Environmental Profile, McLean, Virginia: JRB Associates, July 1981, p. 12.

⁶⁷ Agency for International Development, LA-ID Rural Development Division, Resources Inventory: Dominican Republic, Santo Domingo, No date, p. T1.

⁶⁸ Gustavo Antonini, et al., The Dominican Republic: A Country Environmental Profile, McLean, Virginia: JRB Associates, July 1981, p. 12.

⁶⁹ International Resources Group, Ltd., Dominican Republic Environmental Assessment, Contract No. PCE-I-00-96-00002-00, Santo Domingo, September 2001, p. 16.

⁷⁰ Corporacion Dominicana de Electricidad, Internet, http://www.cde.gov.do, Accessed August 2001.

⁷¹ Gustavo Antonini, et al., The Dominican Republic: A Country Environmental Profile, McLean, Virginia: JRB Associates, July 1981, p. 41.

⁷² Agency for International Development, LA-ID Rural Development Division, Resources Inventory: Dominican Republic, Santo Domingo, No date, p. T1.

⁷³ Gustavo Antonini et al., The Dominican Republic: A Country Environmental Profile, McLean, Virginia: JRB Associates, July 1981, p. 12.

⁷⁴ Agency for International Development, LA-ID Rural Development Division, Resources Inventory: Dominican Republic, Santo Domingo, No date, p. T1.

⁷⁵ Gustavo Antonini et al., The Dominican Republic: A Country Environmental Profile, McLean, Virginia: JRB Associates, July 1981, p. 12.

⁷⁶ Agency for International Development, LA-ID Rural Development Division, Resources Inventory: Dominican Republic, Santo Domingo, No date, p. T1.

⁷⁷ Gustavo Antonini et al., The Dominican Republic: A Country Environmental Profile, McLean, Virginia: JRB Associates, July 1981, p. 12.

⁷⁸ Agency for International Development, LA-ID Rural Development Division, Resources Inventory: Dominican Republic, Santo Domingo, No date, p. T1.

⁷⁹ Gustavo Antonini et al., The Dominican Republic: A Country Environmental Profile, McLean, Virginia: JRB Associates, July 1981, p. 12.

⁸⁰ Agency for International Development, LA-ID Rural Development Division, Resources Inventory: Dominican Republic, Santo Domingo, No date, p. T1.

⁸¹ Gustavo Antonini et al., The Dominican Republic: A Country Environmental Profile, McLean, Virginia: JRB Associates, July 1981, p. 12.

⁸² Agency for International Development, LA-ID Rural Development Division, Resources Inventory: Dominican Republic, Santo Domingo, No date, p. T1.

⁸³ Gustavo Antonini et al., The Dominican Republic: A Country Environmental Profile, McLean, Virginia: JRB Associates, July 1981, p. 12.

⁸⁴ General Secretariat of the Organization of American States, Natural Resources Unit of the Department of Economic Affairs, Survey of the Natural Resources of the Dominican Republic: Study on the Development and Planning of Natural Resources, Washington, DC, 1969, p. 116.

⁸⁵ Agency for International Development, LA-ID Rural Development Division, Resources Inventory: Dominican Republic, Santo Domingo, No date, p. T1.

⁸⁶ Gustavo Antonini et al., The Dominican Republic: A Country Environmental Profile, McLean, Virginia: JRB Associates, July 1981, p. 12.

⁸⁷ International Resources Group, Ltd., Dominican Republic Environmental Assessment, Contract No. PCE-I-00-96-00002-00, Santo Domingo, September 2001, p. 16.

⁸⁸ Dominican Republic Instituto Nacional de Recursos Hidraulicos, Mapa General de Canales de La Republica Dominicana, Santo Domingo: Division de Disenos Unidad de Cartografia, May 1981.

⁸⁹ Agency for International Development, LA-ID Rural Development Division, Resources Inventory: Dominican Republic, Santo Domingo, No date, p. T1.

⁹⁰ Gustavo Antonini et al., The Dominican Republic: A Country Environmental Profile, McLean, Virginia: JRB Associates, July 1981, p. 32.

⁹¹ Dominican Republic Instituto Nacional de Recursos Hidraulicos, Mapa General de Canales de La Republica Dominicana, Santo Domingo: Division de Disenos Unidad de Cartografia, May 1981.

⁹² Oral communication, Domingo A. Carrasco, and Cesar Edmundo Cruz, Instituto Superior de Agricultura, Santiago, November 2001.

⁹³ International Resources Group, Ltd., Dominican Republic Environmental Assessment, Contract No. PCE-I-00-96-00002-00, Santo Domingo, September 2001, p. 16.

⁹⁴ Agency for International Development, LA-ID Rural Development Division, Resources Inventory: Dominican Republic, Santo Domingo, No date, p. T1.

⁹⁵ Dominican Republic Instituto Nacional de Recursos Hidraulicos, Mapa General de Canales de La Republica Dominicana, Santo Domingo: Division de Disenos Unidad de Cartografia, May 1981.

⁹⁶ Agency for International Development, LA-ID Rural Development Division, Resources Inventory: Dominican Republic, Santo Domingo, No date, p. T1.

⁹⁷ Gustavo Antonini et al., The Dominican Republic: A Country Environmental Profile, McLean, Virginia: JRB Associates, July 1981, p. 12.

⁹⁸ International Resources Group, Ltd., Dominican Republic Environmental Assessment, Contract No. PCE-I-00-96-00002-00, Santo Domingo, September 2001, p. 16.

⁹⁹ Agency for International Development, LA-ID Rural Development Division, Resources Inventory: Dominican Republic, Santo Domingo, No date, p. T1.

¹⁰⁰ Gustavo Antonini et al., The Dominican Republic: A Country Environmental Profile, McLean, Virginia: JRB Associates, July 1981, p. 12.

¹⁰¹ Jose E. Marcano, Dominican Republic, Internet,

http://www.crosswinds.net/~jmarcano/ingles/geography/rivers.html, Accessed 20 June 2001.

¹⁰² International Lake Environment Committee, World Lakes Database, Internet, http://www.ilec.or.jp/database/nam/dsnam150.html, Accessed 21 June 2001.

¹⁰³ Jose E. Marcano, Dominican Republic, Internet,

http://www.crosswinds.net/~jmarcano/ingles/geography/rivers.html, Accessed 20 June 2001.

¹⁰⁴ General Secretariat of the Organization of American States, Natural Resources Unit of the Department of Economic Affairs, Survey of the Natural Resources of the Dominican Republic: Study on the Development and Planning of Natural Resources, Washington, DC, 1969, p. 135.

¹⁰⁵ Agency for International Development, LA-ID Rural Development Division, Resources Inventory: Dominican Republic, Santo Domingo, No date, p. T1.

¹⁰⁶ Gustavo Antonini et al., The Dominican Republic: A Country Environmental Profile, McLean, Virginia: JRB Associates, July 1981, p. 12.

¹⁰⁷ Oral communication, Freddy D. de Leon Montes de Oca, Corporacion del Acueducto y Alcantarillado de Santo Domingo, Santo Domingo, November 2001.

¹⁰⁸ International Resources Group, Ltd., Dominican Republic Environmental Assessment, Contract No. PCE-I-00-96-00002-00, Santo Domingo, September 2001, p. viii.

¹⁰⁹ General Secretariat of the Organization of American States, Republica Dominicana: Plan de Accion Para el Desarrollo Regional de la Linea Noroeste, Santo Domingo: Unidad Tecnica del Proyecto DELNO, 1977, p. 399.

¹¹⁰ United Nations, Department of Economic and Social Affairs, Natural Resources: Water Series No. 4, Ground Water in the Western Hemisphere, New York, 1976, p. 144.

¹¹¹ International Travel Maps, An International Travel Map: Dominican Republic, Scale 1:500,000, Vancouver, Canada: ITMB Publishing, Ltd., 1994.

¹¹² William R. Chaney et al., Fuelwood and Charcoal Research in the Dominican Republic, Springfield, Virginia: Department of Commerce, 1998, p. 7.

¹¹³ Organizacion Panamericana de la Salud and Organizacion Mundial de la Salud, Division de Salud y Ambiente, Analisis Sectorial de Agua Potable y Saneamiento de Republica Dominicana, Santo Domingo, July 1998, p. 22.

¹¹⁴ U.S. Agency for International Development, The Dominican Republic: Country Environmental Profile, McLean Virginia: JRB Associates, 1981, p. 94.

¹¹⁵ Y. Gilboa, Hydrological Sciences Bulletin, "The Aquifer Systems of the Dominican Republic," Vol. 25, No. 4, Oxford, United Kingdom: International Association of Hydrological Sciences, 1980, p. 381.

¹¹⁶ Y. Gilboa, Hydrological Sciences Bulletin, "The Aquifer Systems of the Dominican Republic," Vol. 25, No. 4, Oxford, United Kingdom: International Association of Hydrological Sciences, 1980, p. 389.

¹¹⁷ Y. Gilboa, Hydrological Sciences Bulletin, "The Aquifer Systems of the Dominican Republic," Vol. 25, No. 4, Oxford, United Kingdom: International Association of Hydrological Sciences, 1980, p. 389.

¹¹⁸ Y. Gilboa, Hydrological Sciences Bulletin, "The Aquifer Systems of the Dominican Republic," Vol. 25, No. 4, Oxford, United Kingdom: International Association of Hydrological Sciences, 1980, p. 386.

¹¹⁹ Y. Gilboa, Hydrological Sciences Bulletin, "The Aquifer Systems of the Dominican Republic," Vol. 25, No. 4, Oxford, United Kingdom: International Association of Hydrological Sciences, 1980, p. 386.

¹²⁰ Y. Gilboa, Hydrological Sciences Bulletin, "The Aquifer Systems of the Dominican Republic," Vol. 25, No. 4, Oxford, United Kingdom: International Association of Hydrological Sciences, 1980, p. 386.

¹²¹ U.S. Agency for International Development, The Dominican Republic: Country Environmental Profile, McLean Virginia: JRB Associates, 1981, p. 10.

¹²² Pan American Health Organization, Dominican Republic: Basic Country Health Profiles, Summaries, 1999, Internet, http://www.paho.org/English/SHA/prfldor.htm, Accessed 21 September 2001, p. 12.

¹²³ Pan American Health Organization, Assessment of Drinking Water and Sanitation 2000 in the Americas: Dominican Republic Analytical Report, Internet,

http://www.cepis.ops-oms.org/indexeng.html, Accessed 23 January 2002, p. 1-14.

¹²⁴ U.S. Agency for International Development, Seminar-Workshop, Sustainability of Water Resources in the Dominican Republic, Conclusions and Recommendations, Santo Domingo: Junta Agroempresarial Dominicana, Inc., 2001, pp. 11-22.

Bibliography

Agency for International Development, LA-ID Rural Development Division. *Resources Inventory: Dominican Republic*. Santo Domingo, No date.

Antonini, Gustavo, et al. *The Dominican Republic: A Country Environmental Profile*. McLean, Virginia: JRB Associates, July 1981.

Caircross, S. *Developing World Water*, "The Benefits of Water Supply." Hong Kong: Grosvenor Press International, 1987.

Chaney, William R., et al. *Fuelwood and Charcoal Research in the Dominican Republic*. Springfield, Virginia: Department of Commerce, 1998.

Corporacion Dominicana de Electricidad. Internet, <u>http://www.cde.gov.do</u>, Accessed August 2001.

Dominican Republic Instituto Nacional de Recursos Hidraulicos. *Mapa General de Canales de La Republica Dominicana*. Santo Domingo: Division de Disenos Unidad de Cartografia, May 1981.

Framji, K.K., and I.K. Mahajan. *Irrigation and Drainage in the World: A Global Review*. Edition 2, Vol. 1, New Deli, India: Caxton Press Private, Ltd., 1969.

General Secretariat of the Organization of American States, Natural Resources Unit of the Department of Economic Affairs. *Survey of the Natural Resources of the Dominican Republic: Study on the Development and Planning of Natural Resources*. Washington, DC, 1969.

General Secretariat of the Organization of American States. *Republica Dominicana: Plan de Accion Para el Desarrollo Regional de la Linea Noroeste*. Santo Domingo: Unidad Tecnica del Proyecto DELNO, 1977.

Gilboa, Y. *Hydrological Sciences Bulletin*, "The Aquifer Systems of the Dominican Republic." Vol. 25, No. 4, Oxford, United Kingdom: International Association of Hydrological Sciences, 1980.

Gonzalez, Tomas. *The Water in Dominican Republic*. Santo Domingo: Instituto Nacional de Aguas Potables y Alcantarillados, No date.

Instituto Nacional de Aguas Potables y Alcantarillados, Departamento de Diseno y Supervision Plantas de Tratamiento (Map). *Distribucion Nacional de Plantas Potabilizadoras*. Santo Domingo, August 2000.

International Lake Environment Committee. *World Lakes Database*. Internet, <u>http://www.ilec.or.jp/database/nam/dsnam150.html</u>, Accessed 21 June 2001.

International Resources Group, Ltd. *Dominican Republic Environmental Assessment*, Contract No. PCE-I-00-96-00002-00, Santo Domingo, September 2001.

International Travel Maps. *An International Travel Map: Dominican Republic*. Scale 1:500,000, Vancouver, Canada: ITMB Publishing, Ltd., 1994.

Library of Congress. *Dominican Republic: A Country Study*. Internet, <u>http://lcweb2.loc.gov/cgi-bin/query/r?frd/cstdy:@field(DOCID+do0029)</u>, Accessed 13 December 2001.

Marcano, Jose E. *Dominican Republic*. Internet, <u>http://crosswinds.net/~jmarcano/ingles/geography/climate.html</u>, Accessed June 2001.

Oral communication, Domingo A. Carrasco, and Cesar Edmundo Cruz, Instituto Superior de Agricultura, Santiago, November 2001.

Oral communication, Dr. Pedro A. Castillo and Dr. Victor R. Vinas Nicolas, Universidad Nacional Pedro Henriquez Urena, Programa de Post-Grado en Ingemieria Sanitaria y Ambiental, Santo Domingo, November 2001.

Oral communication, Freddy D. de Leon Montes de Oca, Corporacion del Acueducto y Alcantarillado de Santo Domingo, Santo Domingo, November 2001.

Organizacion Panamericana de la Salud and Organizacion Mundial de la Salud, Division de Salud y Ambiente, *Analisis Sectorial de Agua Potable y Saneamiento de Republica Dominicana*, Santo Domingo, July 1998.

Organization of American States. *Case Study 1--Natural Resouces and Regional Development in the Dominican Republic.* Internet, <u>http://www.oas.org/usde/publications/Unit/oea03e/ch06.htm</u>, Accessed 14 December 2001.

Organization of American States. *Rainwater Harvesting from Rooftop Catchments*. Internet, <u>http://www.oas.org/usde/publications/Unit/oea59e/ch10.htm</u>, Accessed 24 September 2001.

Pan American Center for Sanitary Engineering and Environmental Science. *Assessment of Drinking Water and Sanitation, 2000 in the Americas: Dominican Republic.* Internet, <u>http://www.cepis.ops-oms.org/indexeng.html</u>, Accessed 24 January 2002.

Pan American Health Organization. *Assessment of Drinking Water and Sanitation 2000 in the Americas: Dominican Republic Analytical Report.* Internet, http://www.cepis.ops-oms.org/indexeng.html, Accessed 23 January 2002.

Pan American Health Organization. *Dominican Republic: Basic Country Health Profiles, Summaries, 1999*. Internet, <u>http://www.paho.org/English/SHA/prfldor.htm</u>, Accessed 24 August and 21 September 2001.

Plusquellec, Herve. *Bank's World, World Bank (International)*, "The Dominican Republic Takes the Lead." Vol. 8, No. 3, March 1989.

Santiago, R.D. *Proyecto de Manejo y Recuperacion de La Cuenca Del Rio Yaque Del Norte*. Santiago: Instituto Superior De Agricultura, 2000.

Simon, Paul. "Tapped Out: The Coming World Crisis in Water and What We Can Do About It." New York: Welcome Rain Publishers, 1998.

Tchobanoglous, George, and Edward D. Schroeder. "Water Quality." Reading, Massachusetts: Addison-Wesley Publishing Company, 1987.

U.S. Agency for International Development. *Seminar-Workshop, Sustainability of Water Resources in the Dominican Republic, Conclusions and Recommendations*. Santo Domingo: Junta Agroempresarial Dominicana, Inc., 2001.

U.S. Agency for International Development. *The Dominican Republic: Country Environmental Profile*. McLean Virginia: JRB Associates, 1981.

United Nations, Department of Economic and Social Affairs, *Natural Resources: Water Series No. 4, Ground Water in the Western Hemisphere*. New York, 1976.

United Nations. *ECLAC/CDCC Caribbean Sustainable Development*. Internet, <u>http://www.sdnp.undp.org/~eclac/CARMIN/DOCS/domrep.htm</u>, Accessed 14 December 2001.

University of Texas. *Paleo-seismic Investigation of the North American-Caribbean Strike-slip Plate Boundary, Dominican Republic.* Internet,

http://www.ig/utexas.edu/rresearch/projects/dom.rep/dom.rep.htm, Accessed 13 December 2001.

USA Today, "Georges Devastates Dominican Republic." Internet, <u>http://www.usatoday.com/weather/news/1998/wgdomini.htm</u>, Accessed 14 December 2001.

Weatherwise. *Weather Around the World, A Year of Epic Disasters*. Internet, <u>http://www.weatherwise.org/99ma.lecomte.int.html</u>, Accessed 14 December 2001.

Written correspondence, Freddy D. de Leon Montes de Oca, Corporacion del Acueducto y Alcantarillado de Santo Domingo, Santo Domingo, November 2001.

APPENDIX A

List of Officials Consulted

and

List of Agencies Contacted

Many individuals in the public and private sectors were consulted and provided exceptional cooperation and support:

Name, Title	Agency/Firm	Address	Tel/Fax/Email
Major Pedro A. Nunez, U.S. Army, MAAG Operations Officer	Military Assistance and Advisory Group (MAAG)	MAAG/Dominican Republic Unit 5539 APO AA 34041	Tel: (809) 682-4835 Fax: (809) 682-3991 Email: pnunez@san.osd.mil
LTC Naber, U.S. Army, Chief of the MAAG	MAAG	MAAG/Dominican Republic Unit 5539 APO AA 34041	
2LT Cesar Mejia Gonzalez, Dominican Army	MAAG	MAAG/Dominican Republic Unit 5539 APO AA 34041	Email: mejiac@santodomingo.mg.southcom.mil
Tte. Coronel Ramon A. Guerrero Severino, Dominican Army	Instituto Cartografico Militar	Av. E. Jimenez Moya Centro de Los Heroes Santo Domingo, R.D.	Tel: (809) 508-3311 Fax: (809) 534-7276 Email: inst.cartograf@codetel.net.do
Francisco Nunez, Director	Fundacion Moscos Puello, Inc.	Apartado Postal No. 1968 Zona 1 Santo Domingo, Republica Dominicana	Tel: (809) 566-8404 Fax: (809) 567-9622 Email: moscoso.puello@codetel.nt.do
Andres A. Ferrer, Director Ejecutivo	Fundacion Moscos Puello, Inc.	Apartado Postal No. 1968 Zona 1 Santo Domingo, Republica Dominicana	Tel: (809) 566-8404 Fax: (809) 567-9622 Email: moscoso.puello@codetel.nt.do
Dr. Pedro A. Castillo, Director	Universidad Nacional Pedro Henriquez Urena, Programa de Post-Grado en Ingemieria Sanitaria y Ambiental (UNPHU)	Apartado Postal 1423 Av. John F. Kennedy, Km 5.5 Santo Domingo, R.D.	Tel: (809) 562-6601 Ext. 1230 Email: mm@unphu.edu.do
Victor R. Vinas Nicolas, Ph.D., Decano	UNPHU	Apartado Postal 1423 Av. John F. Kennedy, Km 5.5 Santo Domingo, R.D.	Tel: (809) 562-6601 Ext: 522, 523 Fax: (809) 565-1750 Email: vvinas@unphu.edu.do
Ing. Jose Ma. Duquela, Director Nacional	Oficina Nacional de Meteorolgía	Ave. Juan Moline-Los Mameyes Apartado de Correos No. 1153 Santo Domingo, R.D.	Tel: (809) 788-1122 Fax: (809) 594-8844 Email: dir.met@codetel.net.do
Jose M. Placido Cabrera, MS, Sub-Director Nacional	Oficina Nacional de Meteorolgía	Ave. Juan Moline-Los Mameyes Apartado de Correos No. 1153 Santo Domingo, R.D.	Tel: (809) 788-1122 Ext. 226 Fax: (809) 594-8844 Email: j.placido@codetel.net.do
Ing. Odalis Perez, Environmental Officer Energy & Environment Team Leader	U.S. Agency for International Development (USAID)	C.N. Penson & Leopoldo c/o U.S. Embassy P.O. Box 22201 Santo Domingo, Dominican Republic	Tel: (809) 221-1100 Fax: (809) 221-0444 Email: operez@usaid.gov
Ing. Freddy D. De Leon Montes de Oca	Corporacion del Acueducto y Alcantarillado de Santo Domingo (CAASD)	Euclides Morillo No. 65-Arroyo Hondo Apartado Postal 1346 Santo Domingo, R.D.	Tel: (809) 562-3500 Ext. 2386 Fax: (809) 540-2862

List of Officials Consulted

List of Officials Consulted, Continued

Name, Title	Agency/Firm	Address	Tel/Fax/Email
Ing. Manuel Garcia, Gerente Ingenieria	Corporacion del Acueducto y Alcantarillado de Santiago (CORAASAN)		Tel: (809) 582-4343 Ext. 2309 Fax: (809) 582-8451
Ing. Hector Jaquez, Gerente de Operacion y Mantehimiento	CORAASAN	Ave. Circunvalacion, S/N P.O. 801 Nibaje, Santiago, R.D.	Tel: (809) 582-4343 Ext. 2314 Fax: (809) 582-8451
Lic. Amarily Regalado, Enc. Laboratorio Calidad Agua	CORAASAN	Ave. Circunvalacion, S/N P.O. 801 Nibaje, Santiago, R.D	Tel: (809) 582-4343 Ext. 2416 Fax: (809) 582-4749
Ing. Roberto Rodriguez, Director Ejecutivo	Instituto Nacional de Aguas Potables y Alcantarillados (INAPA)	Calle Guarocuya, Edif. INAPA Centro Comercial el Millon Apartado Postal 1503 Santo Domingo, R.D.	Tel: (809) 567-1241 Fax: (809) 567-8972 Email: direccionejecutivainapa@hotmail.com
Lic. Margarita Morillo, Enc. Laboratorio	INAPA	Calle Guarocuya, Edif. INAPA Centro Comercial el Millon Apartado Postal 1503 Santo Domingo, R.D.	Tel: (809) 567-1241 Ext. 361 Fax: (809) 567-8972
Ing. Cesar Valentin Gonzalez Moquete, Civil Engineer	INAPA	Calle Guarocuya, Edif. INAPA Centro Comercial el Millon Apartado Postal 1503 Santo Domingo, R.D.	Tel: (809) 567-1241 Ext. 335, 336, 337
Ing. Rafael Jhonny Jimenez Ramirez, Civil Engineer	INAPA	Calle Guarocuya, Edif. INAPA Centro Comercial el Millon Apartado Postal 1503 Santo Domingo, R.D.	Tel: (809) 567-1241 Ext. 227 Fax: (809) 683-0414
Juan M. Tejeda Lachspel, Civil Engineer	INAPA	Calle Guarocuya, Edif. INAPA Centro Comercial el Millon Apartado Postal 1503 Santo Domingo, R.D.	Tel: (809) 567-1241 Ext. 400, 335
Tomas Gonzalez	INAPA	Calle Guarocuya, Edif. INAPA Centro Comercial el Millon Apartado Postal 1503 Santo Domingo, R.D.	Tel: (809) 566-1124
Domingo A. Carrasco, Ph.D. Vice-Rector de Investigacion y Director Dpto. De Recursos Naturales	Instituto Superior de Agricultura (ISA)	Apartado de Correos 166 La Herradura, Santiago Republica Dominicana	Tel: (809) 247-0082 Fax: (809) 247-0085 Email: isa.drn@codetel.net.do
Ing. Agr. Cesar Edmundo Cruz, Director, Oficina de Desarrollo	ISA	Apartado de Correos 166 La Herradura, Santiago Republica Dominicana	Tel: (809) 247-2000 Fax: (809) 247-2626 Email: iagrultura@codetel.net.do
Ing. Luis Ernesto Segura	Instituto Nacional de Recursos Hidricos (INDRHI)	Ave. Jimenez Moya esq. Republica del Libano Centro de los Heroes Apartado Postal 1407 Santo Domingo, R.D.	Tel: (809) 532-3271 Ext. 3268

List of Officials Consulted, Continued

Name, Title	Agency/Firm	Address	Tel/Fax/Email
Ing. Rahl Perez	INDRHI	Ave. Jimenez Moya esq. Republica del Libano Centro de los Heroes Apartado Postal 1407 Santo Domingo, R.D.	Tel: (809) 532-3271 Ext. 3200
Roberto Cruz	Asociacion para la Conservacion y Desarrollo Sostenido de los Recursos Naturales (ACODESO)	Manzana 1, Edif. 7, Apto. No. 403 Residencial Jose Contreras Santo Domingo, R.D.	Tel: (809) 530-4822 Email: roberto.cruz@codetel.net.do
Rafael Marte	ACODESO	Manzana 1, Edif. 7, Apto. No. 403 Residencial Jose Contreras Santo Domingo, R.D.	Tel: (809) 530-4822 Email: roberto.cruz@codetel.net.do
Ana Lucia Valenzuela	ACODESO	Manzana 1, Edif. 7, Apto. No. 403 Residencial Jose Contreras Santo Domingo, R.D.	Tel: (809) 530-4822 Email: roberto.cruz@codetel.net.do
Agustria Gerran	ACODESO	Manzana 1, Edif. 7, Apto. No. 403 Residencial Jose Contreras Santo Domingo, R.D.	Tel: (809) 530-4822 Email: roberto.cruz@codetel.net.do
Josefina Vasquez	ACODESO	Manzana 1, Edif. 7, Apto. No. 403 Residencial Jose Contreras Santo Domingo, R.D.	Tel: (809) 530-4822 Email: roberto.cruz@codetel.net.do
Jose F. Febrillel	ACODESO	Manzana 1, Edif. 7, Apto. No. 403 Residencial Jose Contreras Santo Domingo, R.D.	Tel: (809) 530-4822 Email: roberto.cruz@codetel.net.do
Ing. Agron Fernando Campos, MS, Sub-secretario	Secretaria de Estado de Medio Ambiente y Recursos Naturales	Ave. John F. Kennedy, Km. 6.5 Aut. Duarte, Los Jardines (Agricultura) Santo Domingo, D.N., Republica Dominicana	Tel: (809) 547-3888 Ext. 2203/2204 Email: suelo-agua@codetel.net.do
Lic Bruno Cedeno, Director General de Salud Ambiental	Secretaria de Estado de Salud Publico y Asistencia Social		Tel: (809) 544-2083

List of Agencies Contacted

Organization	Acronym	Translation	Area of Responsibility
U.S. Agency for International Development	USAID	U.S. Agency for International Development	Independent agency that provides economic, development, and humanitarian assistance.
Asociacion para la Conservacion y Desarrollo Sostenido de los Recursos Naturales, Inc.	ACODESO	Association for the Conservation and Maintained Development of Natural Resources, Inc.	Non-governmental agency that concentrates on making environmental education part of the process of community development. This helps the community to understand how environmental education relates to available resources and improving the quality of life.
Corporacion de Agua y Alcantarillado de Santiago	CORAASAN	Corporation of Water and Sewerage Systems in Santiago	Provides safe drinking water and sewerage system for the population of Santiago and surrounding areas.
Corporacion de Agua y Alcantarillado de Santo Domingo	CAASD	Corporation of Water and Sewerage Systems in Santo Domingo	Responsible for creating a development plan for the provision and distribution of potable water. Also responsible for the development, studies, construction, administration, operation, and maintenance of systems for potable water distribution for the city of Santo Domingo.
Fundacion Moscoso Puello	Moscoso Puello Foundation		Nonprofit institution concerned with the conservation of natural resources through scientific research and community education and development. Most of the work is done in the Cordillera Central Mountains, specifically in the Armando Bermudez and Juan B. Perez Rancier National Parks.
Oficina Nacional de Meteorologia	ONAMET	National Meteorological Office	Provides meteorological services to the country, in order to protect life and property from atmospheric conditions. Generally, this organization oversees, forecasts, and gives technical assistance for maritime and aerial navigation.
Instituto Cartografico Militar		Military Cartographic Institute	Provides cartographic services to the Dominican Republic's military.
Instituto Nacional de Aguas Potables y Alcantarillados	INAPA	National Institute of Potable Water and Sewerage Systems	Formulates and executes plans, programs, and projects for water administration systems and for wastewater in urban and rural areas. This organization provides safe drinking water; treats rainwater in rural and urban areas; maintains, coordinates, and operates all potable water services nationwide; and promotes the reforestation of river basins to protect sources of potable water.
Instituto Nacional de Recursos Hidricos	INDRHI	National Institute of Hydrological Resources	Controls and regulates ground water, underground water, and management and conservation of river basins.
Instituto Superior de Agricultura (Departamento de Recursos Naturales)	ISA (DNR)	Higher Institute of Agriculture (Department of Natural Resources)	Academic institute that promotes economic, social, and environmental development through the use of human resources, investigation, and agricultural and natural resource services.

APPENDIX B

Glossary

Glossary

algal limestone	A limestone composed largely or remains of calcium-secreting algae or one in which algae serve to bind together the fragments of other calcium- secreting forms, common in Paleozoic Era.
alluvial	Pertaining to processes or materials associated with transportation or deposition by running water.
aquifer	A formation, group of formations, or part of a formation that contains sufficient saturated permeable material to yield significant quantities of water to wells and springs.
amphibolite(s)	Crystalline metamorphic rock mainly consisting of amphibole and plagioclase with little or no quartz.
basalt	A dense, hard, fine-grained, dark-colored to black, mafic (basic) extrusive igneous rock, commonly consisting of small holes or vesicles and columnar jointing. Basalt occurs as thick, massive lava flows covering vast areas, and it is very difficult to drill through.
brackish water	Water that contains greater than 1,000 milligrams per liter, but not more than 15,000 milligrams per liter of total dissolved solids.
breccia	A coarse-grained (gravel-size or larger) clastic rock composed of angular broken rock fragments in a finer grained material.
cavern	A system or series of caves or cave chambers.
chloride (CI)	A negatively charged ion present in all natural waters. Excessive concentrations are undesirable for many uses of water. Chloride may be used as an indicator of domestic and industrial contamination.
clay	As a soil textural class, soil material that contains 40 percent or more clay, less than 45 percent sand, and less than 40 percent silt.
conglomerate	Gravel-size or larger, consolidated, rounded to semirounded rock fragments in a finer grained material. Depending upon the degree of cementation, the drillability and ground water potential can vary significantly.
DDT	Abbreviation for dichlorodiphneyltrichloroethane; a colorless and odorless insecticide that tends to accumulate in ecosystems and has toxic effects on many vertebrates.
differentiated	For military purposes, describes rock formations that are clearly distinguishable, or well-defined igneous rock intrusion with more than one type of rock.
diorite	A medium- to coarse-grained, dark-colored, hard, intrusive igneous rock.
effluent	Solid, liquid, or gas wastes which enter the environment as a by-product of man-oriented processes. The discharge or outflow of water from ground or subsurface storage.
Eocene	A division of geologic time from 38 to 55 million years ago. Falls chronologically after the Paleocene and before the Oligocene. Included in the Tertiary period.
fault	A fracture or fracture zone of the Earth along which there has been displacement of one side with respect to the other.

fracture	A crack, joint, fault, or other break in rocks, with no significant displacement across the break.
fresh water	Water that contains 600 milligrams per liter or less of chlorides, 300 milligrams per liter or less of sulfates, and 1,000 milligrams per liter or less of total dissolved solids.
gabbro	A group of dark-colored, igneous rock, composed of dark-colored minerals.
gneiss	A medium- to coarse-grained, banded to weakly foliated, hard, metamorphic rock composed of alternating bands of light- and dark- colored minerals. Gneiss is associated with mountains and rugged terrain and is considered to have some engineering uses.
granite	A coarsely crystalline, hard, massive, light-colored igneous rock. Granite is generally good for construction purposes. If not highly fractured or weathered, it is difficult to drill through and normally yields little ground water.
gravel	Individual rock or mineral particles that range in diameter from the upper limit of sands (4.76 millimeters to a diameter of 76 millimeters) according to the Unified Soil Classification.
greenstone	A dark-green altered or metamorphosed igneous rock.
ground water	Water beneath the Earth's surface, often between saturated soil and rock, that supplies wells and springs.
igneous	A class of rock formed by the solidification of molten material. If the material is erupted onto the Earth's surface, the rock is called an extrusive or volcanic rock; if the material solidifies within the Earth, the rock is called an intrusive or plutonic rock. If not fractured or weathered, it will normally yield only small amounts of ground water.
karstic	A topography formed over soluble rock (limestone, dolomite) characterized by sinkholes, caves, and underground drainage.
lacustrine	Pertaining to, produced by, or formed in a lake or lakes.
lens	A body of rock or water that is thick in the middle and thin at the edges similar to double-convex lenses.
limestone	 (1) For military purposes, the rock types which refer to all carbonate sedimentary rocks. (2) Soft to moderately hard rock composed of calcium carbonate mainly in the form of shells, crystals, grains, or cementing material. Colors range from white through shades of gray to black. Commonly thick bedded, jointed, and containing fossils. Limestone is often highly fractured and soluble.
metabasalt	A slightly metamorphosed basalt. A basalt that has undergone slight metamorphism.
metabasic	A rock, similar in composition to a basalt and contains a high concentration of dark minerals, has undergone slight metamorphism.
metamorphic	Any rock (e.g. schists, gneiss, etc.) that was formed in some fashion from a pre-existing rock, through heat, pressure, the effect of superheated fluids, or any combination of these forces.

Miocene	A division of geologic time from 5 and 24 million years ago, during which certain rocks were formed. The Miocene falls chronologically after the Oligocene and before the Pliocene. Included in the Tertiary period.
Oligocene	A division of geologic time from 24 to 38 million years ago. Falls chronologically after the Eocene and before the Miocene. Included in the Tertiary period.
PCB	Abbreviation for polychlorinated biphenyls. Refers to several compounds that are produced by replacing hydrogen atoms in biphenyl with chlorine. PCB has various industrial applications, and is a poisonous pollutant that tends to accumulate in animal tissue.
peridotite	A coarse-grained plutonic rock composed of the mineral olivine; commonly altered to serpentinite.
permeability (rock)	The property or capacity of a porous rock for transmitting a fluid. Permeability is a measure of the relative ease of fluid flow under unequal pressure. The customary unit of measure is a millidarcy.
rainfall catchments	Systems that are used in some areas of the country that have significant amounts of rainfall, but lack any supply system of ground water or good- quality freshwater. These systems generally collect precipitation from the roofs of homes or buildings, and channel the water through gutters or pipes to a cistern or other container for storage and later use. The water gathered is mainly used for domestic water supplies, but in some places for agriculture and livestock.
saline water	Water containing greater than 15,000 milligrams per liter of total dissolved solids. Saline water is undrinkable without treatment.
sandstone	A medium- to coarse-grained, soft to moderately hard sedimentary rock composed primarily of quartz grains held together by compaction in the presence of clay or through cementation by silica, iron oxides, carbonates, or clay. Sandstone is mostly well stratified, thin to thick bedded, and sometimes massive; many aquifers and oil reservoirs are composed of limestone.
schist	A fine- to coarse-grained, foliated, metamorphic rock composed of discontinuous thin layers of parallel minerals. Because of a tendency to split along these layers into thin slabs or flakes, schist is avoided by construction engineers.
serpentinized	A rock that has been metamorphosed to produce serpentine mineral.
sinkhole	A circular depression in a karst area.
solution cavities	Caves or channels in limestone or dolomite formed by the effects of carbonic acid over a period of thousands or millions of years.
structural basin	A tectonically depressed region of the Earth's crust.
undifferentiated	For military purposes, describes rock formations that are not clearly defined or distinguishable.

APPENDIX C

Surface Water Resources

and

Ground Water Resources

Map Unit No.	Table C-1. Surface Water Resources				
(See Fig. C-1)	Sources	Quantity ¹	Quality ²	Accessibility	Remarks
1 Fresh water perennially available	Major perennial streams, ponds, and reservoirs throughout the country. Major streams, lakes, and	Moderate quantities are available year-round from streams. Large quantities of water are available after large storm events, such as hurricanes or tropical storms. Hurricanes	Surface water is generally fresh, moderately hard to hard, highly turbid, and heavily contaminated with human and animal wastes. Biological contamination is most	Topography, transportation network, and vegetation may limit access and development of water points.	In the Rio Yaque del Norte Basin, the Tavera Reservoir (1916N07042W) has lost about 21 percent of its storage capacity.
	reservoirs are listed below. Azua, Bani, and San Cristobal Basin (II): Aguacate Reservoir (1829N07018W), ³ Las Barias Reservoir (1822N07017047M)	typically occur between June and November, but can occur during any month of the year. Very large quantities are available from lakes and reservoirs. Selected stream gaging stations and average flows are listed below. Azua, Bani, and San	severe around and downstream of populated places. Azua, Bani, and San Cristobal Basin (II): Valdesia Reservoir (1823N07016W), measuring location unknown, averaged from January to June 2001:	In the Rio Ozama Basin (III), the Rio Ozama (1828N06953W) is incised over 40 m in its lower course. Therefore, there is no threat of flooding. Rio Yuna	The Rio Yaque del Norte (1951N07141W) is deeper than 1.1 m downstream from Santiago (1927N07042W). In the Azua, Bani, and San Cristobal Basin (II), 6.30 m ³ /s of water is diverted
	(1822N07017W), Jiguey Reservoir (1832N07022W), and Valdesia Reservoir (1823N07016W). Rio Ozama	Cristobal Basin (II): The Aguacate Reservoir (1829N07018W) on the Rio Nizao has a volume of 6.9 Mm ³ . The Las Barias Reservoir	Cl 12.5 mg/L, SO₄ 9.5 mg/L, Na 12.0 mg/L, pH 7.6, TDS 170.0 mg/L, Turbidity 2.7 NTU, Hardness 125 mg/L, Total coliform (range) <300 to 2,300 MPN/100 mL.	Basin (IX): About 7 km of the lower reach of the Rio Yuna (1912N06937W) is subject to flooding. There, the elevation is	from the Valdesia Reservoir (1823N07016W) to Santo Domingo (1828N06954W). This water is used for potable water. By December 1991,
	Basin (III): Rio Ozama (1828N06953W).	(1822N07017W) on the Rio Nizao has a volume of 3.0 Mm ³ .	Rio Ozama Basin (III): Rio Ozama	generally <1 m, and the water table is very high.	the capacity of the Valdesia Reservoir (1823N07016W) was reduced
	Miches and Sabana de la Mar Basin (VI): Laguna Limon (1859N06851W).	The Jiguey Reservoir (1832N07022W) on the Rio Nizao has a volume of 168 Mm ³ . The Valdesia Reservoir	(1828N06953W), measured near Batey Guanuma (1841N06955W) in February 1997: Cl 8.0 mg/L,	In the Rio Yaque del Norte Basin (X) near the mouth of the Rio Yaque	26.1 percent due to sedimentation. The sedimentation rate in this reservoir is about 3,218 m ³ /km ² /yr.
	Rio Yuna Basin (IX): Rio Yuna (1912N06937W),	(1823N07016W) on the Rio Nizao had a volume of 137 Mm ³ in December 1991. Rio Ozama Basin (III):	SO₄ 2.0 mg/L, Fe 0.1 mg/L,	del Norte (1951N07141W), short-term flooding occurs generally around May or June.	In the Rio Ozama Basin (III), the Rio Ozama (1828N06953W) is navigable and is used to transport
	Hatillo Reservoir (1857N07015W),	The Rio Ozama (1828N06953W) has an	Total coliform 2,300 MPN/100 mL.		sugar. The Rio Ozama
	and Rincon Reservoir (1906N07024W).	average annual flow of 89 m ³ /s. Rio Yuna Basin (IX):	The Rio Ozama (1828N06953W) has high levels of TDS, TSS, dissolved gasses,		(1828N06953W) is 9.2 m deep about 8 km upstream from the mouth of the
	Rio Yaque del Norte Basin (X): Rio Yaque del Norte (1951N07141W),	1 Rio Yuna (1912N06937W), measured near El Limon (1909N06949W) from1976 to 1984, had a mean annual flow of	and microorganisms near Santo Domingo (1828N06954W). In addition, elevated levels of chloride, lead, iron, and nickel have		The Rio Yabacao (1834N06947W) is the largest tributary to the Rio Ozama
	Bao Reservoir (1918N07045W),	75.8 m ³ /s. The minimum-recorded flow was 7.8 m ³ /s in March	been detected. This stream is very turbid.		(1828N06953W).

Table C-1. Surface Water Resources

Map Unit No.		le C-1. Surface Wat		lindody	
(See Fig. C-1)	Sources	Quantity ¹	Quality ²	Accessibility	Remarks
1	Jimenoa Reservoir	1977, and the	Rio Yuna Basin (IX):		In the Rio Yuna
Fresh water	(1901N07035W),	maximum recorded flow	The Rio Yuna		Basin (IX), the upper
perennially	Lopez-Angostura	was 377 m ³ /s in May	(1912N06937W) has		mountainous
available	Reservoir	1981.	high levels of TSS,		reaches of the
(continued)	(1919N07042W),	2 Rio Yuna	dissolved gasses, and		Rio Yuna
,		(1912N06937W),	microorganisms.		(1912N06937W) are swift moving,
	Maguaca Reservoir	measured near Villa	High lovels of moreury		and carry large
	(1937N07131W),	Riva (1911N06955W),	High levels of mercury in near-shore areas of		amounts of
	(1937110713177),	has an average flow	Bahia de Samana		sediment. However,
	and	from 42 to 162 m ³ /s	(1910N06925W) and		once on the plain,
	Tavera Reservoir	and a mean annual flow	the bio-accumulation of		this river slows down
	(1917N07044W).	of 91 m³/s.	pesticides and organic		and becomes
	. ,	3 Rio Yuna	compounds, such as		meandering.
	Rio Dajabon	(1912N06937W),	DDT and PCBs also		The Rio Yuna
	Basin (XI):	measured near Hatillo	indicate that the Rio		(1912N06937W) is
	Chacuey Reservoir	Reservoir	Yuna (1912N06937W)		>1.1 m deep
	(1937N07132W),	(1857N07015W), has	and other small		downstream from the
		an average monthly	tributaries to the bay		confluence with the
	and	flow from 20 to 50 m ³ /s	are contaminated.		Rio Camu.
	Laguna Saladilla	and a mean annual flow	In 2000, above the		By 1994 the capacity
	(1940N07143W).	of 35.2 m ³ /s. Hatillo	Hatillo Reservoir		of the Hatillo
	. ,	Reservoir	(1857N07015W) in		Reservoir
		(1857N07015W) on the	several small tributaries		(1857N07015W) had
	Basin (XII):	Rio Yuna has a volume of 376 Mm ³ .	to the Rio Yuna		been reduced by
	Rio Yaque del Sur	Rincon Reservoir	(1912N06937W),		14.8 percent due to
	(1817N07106W),	(1906N07024W) on the	elevated levels of		sedimentation. The
	Laguna de Rincon	Rio Jima has a volume	cadmium, chromium,		sedimentation rate in
	(1817N07114W),	of 60 Mm ³ .	and other heavy metals		this reservoir is about
			were detected. The		4,575 m ³ /km ² /yr.
	Sabana Yegua	Rio Yaque del Norte	contamination is from		
	Reservoir	Basin (X):	the El Rosario gold		By 1993 the capacity
	(1843N07103W),	4 Rio Yaque del Norte	mine (location unknown).		of the Rincon Reservoir
	and	(1951N07141W),			(1906N07024W) had
		measured near Palo	Rincon Reservoir		been reduced by
	Sabaneta	Verde (1946N07133W)	(1906N07024W),		19.3 percent, due to
	Reservoir	between 1976 and	measuring location		sedimentation. The
	(1858N07118W).	1978, had a mean	unknown, averaged in		sedimentation rate in
		annual flow of	December 1994 and		this reservoir is about
		43.3 m ³ /s. The	April 1996: Cl 3.0 mg/L,		4,442 m ³ /km ² /yr.
		minimum-recorded flow was 0.9 m ³ /s in March	SO₄ 8.5 mg/L, Na 3.0 mg/L,		
		1977, and the	CO_2 4.0 mg/L,		In the Rio Yaque del
		maximum recorded flow			Norte Basin (X), by
		was 286 m ³ /s in	TDS 111.0 mg/L,		1993 the capacity of
		September 1979.	Hardness 78.5 mg/L,		the Tavera Reservoir
		•	Turbidity 3.4 NTU.		(1916N07042W) had
		5 Rio Yaque del Norte	-		been reduced by 20.7 percent, due to
		(1951N07141W),	Rio Yaque del Norte		sedimentation. The
		measured near Baitoa	Basin (X):		sedimentation rate
		(1943N07134W), has an average flow from	The Rio Yaque del		in this reservoir
		14.3 to 26.5 m^3 /s and a	Norte (1951N07141W)		is about
		mean annual flow of	is highly contaminated		2,284 m ³ /km ² /yr.
		$20.5 \text{ m}^3/\text{s}.$	with human and animal		
			wastes, agricultural		In the Rio Yuna
		6 Rio Yaque del Norte	chemicals, household		Basin (IX) and the
		(1951N07141W),	garbage, and petroleum		Rio Yaque del Sur
		measured near	and gas products; it		Basin (XII), irrigation
		Puente San Rafael	also has a large		canals must be

Map Unit No.	1 44	ble C-1. Surface Wat			
(See Fig. C-1)	Sources	Quantity ¹	Quality ²	Accessibility	Remarks
1		(1935N07104W), has	sediment load.		periodically cleaned,
Fresh water		an average flow from	Water quality of the		due to large
perennially		14.2 to 86.2 m ³ /s and a	Rio Yaque del Norte		sediment loads.
available		mean annual flow of	(1951N07141W)		In the Rie Daiabon
(continued)		44.4 m ³ /s.	immediately upstream		In the Rio Dajabon Basin (XI), especially
(,		7 Rio Yaque del Norte	of Santiago		on the western side
		(1951N07141W),	(1927N07042W):		of Laguna Saladilla
		measured near	CI 6.74 mg/L,		(1940N07143W),
		Santiago de los	SO₄ 6.88 mg/L,		access may be
		Caballeros	NO ₂ 0.04 mg/L,		hindered by low,
		(1927N07042W), has	BOD 14.3 mg/L,		marshy ground.
		an average flow from	DO 7.76 mg/L,		marony ground.
		29.7 to 5.1 m ³ /s and a	pH 7.67,		In the Rio Yaque del
		mean annual flow of	TDS 86.14 mg/L,		Sur Basin (XII), the
		44.3 m ³ /s. However,	TSS 31.48 mg/L,		Rio Yaque del Sur
		somewhere between 18			(1817N07106W)
		to 24 m ³ /s of water is	89,556 MPN/100 mL,		rises rapidly to its
		5	Fecal coliform		peak flow after
		los Caballeros	51,375 MPN/100 mL.		precipitation and
		(1927N07042W) for	Water quality of the		then quickly recedes
		irrigation.	Rio Yaque del Norte		to its regular flow
		Bao Reservoir	(1951N07141W)		pattern.
			immediately		
		Rio Bao has a volume	downstream of		On the Rio Yaque
		of 280 Mm ³ .	Santiago		del Sur
			(1927N07042W):		(1817N07106W)
		Chacuey Reservoir	CI 57.88 mg/L,		south of Villarpando
		(1937N07132W), on	SO ₄ 142.51 mg/L,		(1839N7102W),
		the Rio Chacuey has a	$NO_2 0.22 \text{ mg/L},$		depth is generally
		volume of 19.3 Mm ³ .	BOD 126 mg/L,		>1.1 m.
		Jimenoa Reservoir	DO 5.61 mg/L,		By 1992 the capacity
		(1901N07035W), on	pH 7.55,		of the Sabana Yegua
		the Rio La Palma,	TDS 344.2 mg/L,		Reservoir
		which is at the	TSS 152.49 mg/L,		(1843N07103W) had
		confluence with the	Total coliform		been reduced
		Rio Jimenoa, has a	10,633,333 MPN/100 mL,		12 percent, due to
		volume of 39 Mm ³ and	Fecal coliform 4,736,667		sedimentation. The
		a usable volume of	MPN/100 mL.		sedimentation rate in
		33 Mm ³ .	Rio Yaque del Norte		this reservoir is abou
		Lopez-Angostura	(1951N07141W),		2,644 m ³ /km ² /yr.
		Reservoir	measured near Monte		
		(1919N07042W) on the	Cristi (1952N07139W)		By 1999 the capacity
		Rio Bao has a volume	in August 1993:		of the Sabaneta
		of 4.40 Mm^3 .	Cl 80 mg/L,		Reservoir
			SO₄ 100 mg/L,		(1858N07118W) had
		Maguaca Reservoir	$CO_2 5 mg/L$,		been reduced
		(1937N07131W), on	Fe 0.2 mg/L,		17.5 percent, due to
		the Rio Maguaca has a	Na 50 mg/L,		sedimentation. The
		volume of 13 Mm ³ .	TDS 721 mg/L,		sedimentation rate in
		Tavera Reservoir	Hardness 315 mg/L,		this reservoir is about $4.002 \text{ m}^3/(\text{m}^2/\text{m})$
		(1916N07042W), on	Turbidity 4.5 NTU.		1,963 m ³ /km ² /yr.
		the Rio Yaque del	2		
		Norte (1951N07141W)	The water in the Tavera		
		has a volume of	(1916N07042W) and		
		137 Mm^3 .	Bao (1918N07045W)		
			reservoirs contains high		
		Rio Dajabon	levels of fecal coliform.		
		Basin (XI):			

Table C-1. Surface Water Resources (Continued)					
Map Unit No. (See Fig. C-1)		Quantity ¹	Quality ²	Accessibility	Remarks
1 Fresh water perennially available (continued)		The area and the volume of Laguna Saladilla (1940N07143W) are unknown. However, it is estimated that 88 Mm ³ of water annually can be safely extracted for irrigation. Rio Yaque del Sur Basin (XII): 8 Rio Yaque del Sur (1817N07106W), measured near El Puente (1841N07104W) from 1976 to 1984, had a mean annual flow of 18.12 m ³ /s. The minimum recorded flow was 1.2 m ³ /s in June 1984, and the maximum recorded flow was 119 m ³ /s in September 1979. 9 Rio Yaque del Sur (1817N07106W), measured near Villarpando (1839N07102W), has a mean annual flow of 52 m ³ /s. The Sabana Yegua Reservoir (1843N07103W) on the Rio Yaque del Sur has a volume of 422 Mm ³ . The Sabaneta Reservoir (1858N07118W) on the Rio San Juan has a volume of 63 Mm ³ .	Rio Dajabon Basin (XI): The Laguna Saladilla (1940N07143W) has an approximate TDS of 374 mg/L and has about 1,300 to 1,700 coliform bacteria per liter. Rio Yaque del Sur Basin (XII): The Rio Yaque del Sur (1817N07106W) has a high level of TSS.		
2 Fresh water perennially available	Major perennial streams throughout the country. Azua, Bani, and San Cristobal Basin (II): Rio Haina (1825N07001W), and Rio Nizao (1814N07011W).	Small to moderate quantities of water are available year-round. Large quantities are occasionally available after large storm events, such as hurricanes or tropical storms. Moderate quantities are available during the high flow period, which generally occurs April through October.	Surface water is generally fresh, moderately hard to hard, highly turbid, and heavily contaminated with human and animal wastes. Biological contamination is most severe around and downstream of populated places. Azua, Bani, and San Cristobal Basin (II):	Topography, transportation network, and vegetation may limit access and development of water points. In the San Pedro de Macoris de and La Romana Basin (IV), access to the Rio Chavon (1824N06853W)	Larger streams in the Azua, Bani, and San Cristobal Basin (II) usually have streambanks between 9.2 and 15.4 m high near the mouths of rivers. In the San Pedro de Macoris de and La Romana Basin (IV), the Rio Macoris (1826N06919W) is navigable for several

Table C-1. Surface	Water	Resources	(Continued)
	H ator	1.0000010000	

Map Unit No.		le C-1. Surface wat		· · · · /	
(See Fig. C-1)		Quantity ¹	Quality ²	Accessibility	Remarks
2 Fresh water perennially	Rio Ozama Basin (III): Rio Isabela	Selected stream gaging stations and average flows are listed below.	Streams in this basin have high levels of TSS.	is difficult due to high, steep escarpments.	kilometers, and is used to transport sugar.
available (continued)	(1831N06954W),	Azua, Bani, and San Cristobal Basin (II):	Rio Ozama Basin (III):	Other rivers in this basin may	The Rio Yabacao
(continued)	and		Rio Isabela	be steeply	(1834N06947W) is the largest tributary
	Rio Yabacao (1834N06947W).	10 Rio Haina (1825N07001W), measured near	(1831N06954W), measuring location unknown, averaged	incised in their lower reaches.	to the Rio Ozama (1828N06953W).
	San Pedro de Macoris de and La Romana Basin (IV): Rio Chavon	El Caobal (1835N07010W), has an average flow from 4 to 18.5 m ³ /s and a mean annual flow of	from January to June 2001: Cl 26.5 mg/L, SO₄ 7 mg/L, Na 24.8 mg/L, pH 7.1, TDS 223 mg/L,	In the Costa Norte Basin (VIII), the Rio Nagua (1922N06950W)	In the San Pedro de Macoris de and La Romana Basin (IV), the Rio Macoris (1826N06919W) is
	(1824N06853W),	9.6 m ³ /s. 11 Rio Nizao,	Turbidity 9.9 NTU, Hardness 151 mg/L, Tatal coliform (rango)	flows through a mangrove swamp. It may	generally deeper than 1.1 m.
	Rio Macoris (1826N06919W), and	measured near Higuana (1822N07016W), has	Total coliform (range) <300 to 1,100,000 MPN/100 mL.	briefly disappear in its lower	In the Costa Norte Basin (VIII), the
	Rio Soco (1827N06912W).	an average flow from 9.6 to 22 m ³ /s and a mean annual flow of $15.8 \text{ m}^3/\text{s}$.	San Pedro de Macoris de and La Romana Basin (IV):	course through the swamp.	Rio Bajabonico (1953N07105W) and the Rio Yasica (1942N07022W)
	Costa Norte Basin (VIII):	Rio Ozama Basin (III):	The rivers in this basin all have high levels of	ł	have high banks in their upper reaches.
	Rio Bajabonico (1953N07105W),	The total average discharge from the	TSS. Costa Norte		The Rio Bajabonico (1953N07105W) is
	Rio Boba	streams in this basin is 50 m ³ /s.	Basin (VIII): Streams in this basin		only deeper than 1.1 m near its mouth.
	Rio Nagua (1922N06950W),	San Pedro de Macoris de and La Romana Basin (IV):	have high TDS. Rio Yuna Basin (IX):		The lower 16.2 to 32.4 km of the Rio Yasica
	and Rio Yasica	Rio Chavon (1824N06853W) has an	The Rio Jima (1910N07023W) and Rio Camu		(1942N07022W) is deeper than 1.1 m.
	(1942N07022W). Rio Yuna	average flow from 3 to 15.1 m ³ /s and a	(1909N07006W) have high levels of TSS.		In the Rio Dajabon Basin (XI), the
	Basin (IX): Rio Camu	mean annual flow of 7.9 m ³ /s.	Rio Yaque del Norte Basin (X):		Rio Dajabon (1942N07145W) disappears in its
	(1909N07006W), and	Rio Macoris (1826N06919W) has an average flow from 3.8			lower course into a swamp. Access in
	Rio Jima (1910N07023W).		the Rio Mao have high levels of TSS. Rio Guayubin		this area is difficult due to low, marshy ground.
	Rio Yaque del Norte Basin (X):	Rio Soco (1827N06912W) has an average flow from	(1940N07124W),		In the Rio Yaque del Sur Basin (XII), the Rio Yaque del Sur
	(1920N07043W), 5 t Rio Mao (1935N07103W), 12	5 to 21 m ³ /s and a	Na 3 mg/L, Fe 2 mg/L, CO ₂ 9 mg/L, TDS 355 mg/L,		(1817N07106W), Rio del Medio (1843N07102W),
		Rio Yuna Basin (IX):	Hardness 102 mg/L, Turbidity 70 NTU,		Rio Mijo (1843N06953W),
		12 Rio Camu (1909N07006W), measured near Concepcion de La	Total Coliform 93,000 MPN/100 mL, Fecal Coliform 15,000 MPN/100 mL.		and Rio San Juan (1840N07104W) rise rapidly to peak flows after precipitation
					and then quickly

Table C-1	. Surface	Water	Resources	(Continued)
-----------	-----------	-------	-----------	-------------

Map Unit No.			e e e e e e e e e e e e e e e e e e e	Pomarke
-			Accessionity	
Map Unit No. (See Fig. C-1) 2 Fresh water perennially available (continued)	Quantity ¹ Vega (1913N07031W), has an average flow from 5.2 to 23.3 m ³ /s and a mean annual flow of 11.7 m ³ /s. Rio Jima (1910N07023W) has an average flow from 4.1 to 15 m ³ /s and a mean annual flow of 8.8 m ³ /s. Rio Yaque del Norte Basin (X): 13 Rio Guayubin (1940N07124W), measured near La Antonia (1938N07124W), has an average flow from 3.1 to 11.5 m ³ /s and a mean annual flow of 7.6 m ³ /s. 14 Rio Amina (1933N07101W), measured near Potrero (1928N07056W), has an average flow from 3.2 to 10.3 m ³ /s and a mean annual flow of 6.6 m ³ /s. 15 Rio Bao (1845N06948W), measured near Bao (1918N07048W), has an average flow from 7.4 to 22.2 m ³ /s and a mean annual flow of 10.6 m ³ /s. 16 Rio Jimenoa (1909N07039W), measured near Hato Viejo (1908N07037W), has an average flow from 5.4 to 8.4 m ³ /s and a mean annual flow of 6.9 m ³ /s. Rio Mao (gaging station location unknown) has an average flow from 8.2 to 33.3 m ³ /s and a mean annual flow of 16.9 m ³ /s. Rio Dajabon Basin (XI):	Quality2Rio Yaque del Sur Basin (XII):Rivers in this basin have high levels of TSS.Rio San Juan (1840N07104W) measured below Sabaneta Reservoir (1858N07118W) in June 2000: pH 7.3, TDS 304 mg/L, PO4 0.2 mg/L, NO3 9.2 mg/L, Total Coliform 360 MPN/100 mL, Fecal coliform 360 MPN/100 mL.Rio San Juan (1840N07104W) measured at the San Juan Bridge (1849N07114W) in June 2000: pH 7.9, TDS 267 mg/L, PO4 0.4 mg/L, NO3 10.6 mg/L, Total coliform >110,000 MPN/100 mL, Fecal coliform >100 00 MPN/100 mL, Fecal coliform >100 00 MPN/100 mL, Fecal coliform >10,000 MPN/100 mL, Fecal coliform >100 00 MPN/100 mL, Fecal coliform >10,000 MPN/100 mL, Fecal coliform >10,000 MPN/100 mL, Fecal coliform >10,000 MPN/100 mL, Fecal coliform >10,000 MPN/100 mL, Fecal coliform 9,300 MPN/100 mL, Fecal	Accessibility	Remarks recede to regular flow patterns. In the Rio Artibonito Basin (XIV), the Rio Artibonito (1856N07153W) is very swift.

Sources	Quantity ¹	Qualitv ²	Accessibility	Remarks
0001005	19 m ³ /s and a mean annual flow of 11.8 m ³ /s. Rio Yaque del Sur Basin (XII):	duanty		Kennarks
	17 Rio del Medio (1843N07102W), measured near Boca de los Rios (1845N07102W), has an average flow from 3.3 to 13.3 m ³ /s and a mean annual flow of 7.2 m ³ /s.			
	18 Rio San Juan (1840N07104W), measured near Guazumal (1856N07116W), has an average flow from 4 to 20.1 m ³ /s and a mean annual flow of 10.2 m ³ /s.			
	19 Rio Yaque del Sur (1817N07106W), measured near Boca de los Rios (1845N07102W), has an average flow from 4.6 to 16 m ³ /s and a mean annual flow of 9 m ³ /s.			
	Rio Mijo (gaging station location unknown) has an average flow from 2.4 to 9.6 m ³ /s and a mean annual flow of 5.5 m ³ /s.			
	Rio Artibonito Basin (XIV):			
	(1915N07247W), measured near Pedro Santana (1906N07142W) from 1976 to 1984, has a mean annual flow of 18.83 m ³ /s. The minimum-recorded flow was 2.60 m ³ /s in March 1983, and the maximum recorded flow			
	Sources	 19 m³/s and a mean annual flow of 11.8 m³/s. Rio Yaque del Sur Basin (XII): 17 Rio del Medio (1843N07102W), measured near Boca de los Rios (1845N07102W), has an average flow from 3.3 to 13.3 m³/s and a mean annual flow of 7.2 m³/s. 18 Rio San Juan (1840N07104W), measured near Guazumal (1856N07116W), has an average flow from 4 to 20.1 m³/s and a mean annual flow of 10.2 m³/s. 19 Rio Yaque del Sur (1817N07106W), measured near Boca de los Rios (1845N07102W), has an average flow from 4.6 to 16 m³/s and a mean annual flow of 9 m³/s. Rio Mijo (gaging station location unknown) has an average flow from 2.4 to 9.6 m³/s and a mean annual flow of 5.5 m³/s. Rio Artibonito Basin (XIV): 20 Rio Artibonito (1915N07247W), measured near Pedro Santana (1906N07142W) from 1976 to 1984, has a mean annual flow of 18.83 m³/s. The minimum-recorded flow was 2.60 m³/s in March 1983, and the 	 19 m³/s and a mean annual flow of 11.8 m³/s. Rio Yaque del Sur Basin (XII): 17 Rio del Medio (1843N07102W), measured near Boca de los Rios (1845N07102W), has an average flow from 3.3 to 13.3 m³/s and a mean annual flow of 7.2 m³/s. 18 Rio San Juan (1840N07104W), measured near Guazumal (1856N07116W), has an average flow from 4 to 20.1 m³/s and a mean annual flow of 10.2 m³/s. 19 Rio Yaque del Sur (1817N07106W), measured near Boca de los Rios (1845N07102W), has an average flow from 4.6 to 16 m³/s and a mean annual flow of 9 m³/s. Rio Mijo (gaging station location unknown) has an average flow from 2.4 to 9.6 m³/s and a mean annual flow of 9 m³/s. Rio Artibonito Basin (XIV): 20 Rio Artibonito (1915N07247W), measured near Pedro Santana (1906N07142W) from 1976 to 1984, has a mean annual flow of 18.83 m³/s. The minimum-recorded flow was 2.60 m³/s in March 1983, and the maximum recorded flow was 54.5 m³/s in 	 19 m³/s and a mean annual flow of 11.8 m³/s. Rio Yaque del Sur Basin (XII): 17 Rio del Medio (1843N07102W), measured near Boca de los Rios (1845N07102W), has an average flow from 3.3 to 13.3 m³/s and a mean annual flow of 7.2 m³/s. 18 Rio San Juan (1840N07104W), measured near Guazumal (1866N07116W), has an average flow from 4 to 20.1 m³/s and a mean annual flow of 10.2 m³/s. 19 Rio Yaque del Sur (187N07106W), measured near Boca de los Rios (1845N07102W), has an average flow from 4 to 20.1 m³/s and a mean annual flow of 10.2 m³/s. 19 Rio Yaque del Sur (187N07106W), measured near Boca de los Rios (1845N07102W), has an average flow from 4.6 to 16 m³/s and a mean annual flow of 9 m³/s. Rio Mijo (gaging station location unknown) has an average flow from 2.4 to 9.6 m³/s and a mean annual flow of 5.5 m³/s. Rio Artibonito Basin (XIV): 20 Rio Artibonito Basin (190007142W) from 1976 to 1984, has a mean annual flow of 18.83 m³/s. The minimum-recorded flow was 5.4 5 m³/s in March 1983, and the maximum recorded flow was 5.4 5 m³/s.

Map Unit No.	I able C-1. Surface Water Resources (Continued)							
(See Fig. C-1)		Quantity ¹	Quality ²	Accessibility	Remarks			
3 Fresh water	•	Very small to small quantities of water are	Surface water is generally fresh,	Topography, transportation	Streams in the Sierra Baoruco Basin (I)			
perennially available	the country. Sierra Baoruco	available year-round. Small quantities are available during the	moderately hard to hard, highly turbid, and heavily contaminated	network, and vegetation may limit access and	and in the Rio Yaque del Sur Basin (XII) are swift and in their			
	Basin (I): Rio Nizaito	high flow period, which generally occurs in	with human and animal wastes. Biological	development of water points.	youthful stages.			
	(1800N07110W),	May. An exception to this is in the Cordillera	contamination is most severe around and		Larger streams in the Azua, Bani, and San			
	and Rio Pedernales	Septentrional (1935N07045W), where	downstream of populated places.		Cristobal Basin (II) usually have streambanks			
	(1802N07144W). Azua, Bani, and	the high flow period generally occurs	Azua, Bani, and San Cristobal Basin (II):		between 9.2 and 15.4 m high near the			
	San Cristobal Basin (II):	between November and January. Large quantities are	Streams in this basin		mouths of rivers.			
	Rio Ocoa	occasionally available after large storm	have high levels of TSS.					
	(1816N07035W), and	events, such as hurricanes or tropical	Rio Ozama Basin (III): Arroyo Comate					
	Rio Nigua (1822N07003W).	storms. Selected stream gaging	(1843N06937W), measuring location					
	Rio Ozama	stations and average flows are listed below.	unknown in November 1996: pH 7.6,					
	Basin (III): Arroyo	Sierra Baoruco Basin (I):	CI 9 mg/L, SO ₄ 4 mg/L, CO ₂ 6 mg/L,					
	37W), Rio Boya	21 Rio Nizaito	TDS 198 mg/L, Hardness 183 mg/L, Turbidity 2.1 NTU,					
	(1845N06948W), and	(1800N07110W), measured near Villa Nizao (1801N07111W)	Total coliform 2,300 MPN/100 mL.					
	Rio Mijo (1843N06953W).	from 1976 to 1984, has a mean annual flow of	Rio Boya (1845N06948W),					
	San Pedro de	3.79 m ³ /s. The minimum recorded flow	measuring location unknown, averaged					
	Macoris and la Romana Basin (IV):	was 0.49 m ³ /s in May 1981, and the	between 1995 and 1997: CI 8.8 mg/l					
	Rio Cumayasa	maximum recorded flow was 9.30 m ³ /s in June 1981, Rio Pedernales	SO ₄ 5 mg/L, Na 7.6 mg/L, CO ₂ 9.2 mg/L, pH 7.6,					
	(1823N06905W), and	(1802N07144W) has an average flow from 0.5	TDS 206.6 mg/L, Hardness 161.8 mg/L,					
	Rio Dulce (1825N06857W).	to 1.1 m ³ /s and a mean annual flow of 0.9 m ³ /s.	Turbidity 3.2 NTU, Total coliform (range)					
	Higuey Basin (V):	Azua, Bani, and San Cristobal Basin (II):	>360 to 15,000 MPN /100 mL, Fecal coliform (range) 300 to 2,300 MPN/100 mL					
	Rio Yuma (1823N06836W).	22 Rio Nigua (1822N07003W),	Rio Mijo measuring					
	Rio Yaque del Norte Basin (X):	measured near San Cristobal	location unknown, averaged in 1997:					
	Rio Maguaca (1942N07131W).	(1825N07006W), has a mean annual flow of	Cl 8.3 mg/L, SO₄ 6.7 mg/L, Na 11.3 mg/L,					
	Rio Dajabon	2.7 m ³ /s. The average flow during March, the lowest flow period, is	Fe 0.3 mg/ًL, CO₂ 5 mg/L, pH 7.4,					
	Basin (XI): Rio Chacuey	0.6 m ³ /s.	TDS 103 mg/L, Hardness 50.3 mg/L,					
	(1941N07139W).	23 Rio Ocoa (1816N07035W),	Turbidity 20.6 NTU, Total coliform					

Mon Unit Na		le C-1. Sullace Wa	ter Resources (Con	unueu)	
Map Unit No. (See Fig. C-1)	Sources	Quantity ¹	Quality ²	Accessibility	Remarks
3 Fresh water perennially available (continued)		measured near Mendez (1829N07029W), has an average flow from 1 to 3 m ³ /s and a mean annual flow of 1.9 m ³ /s. Parts of this river may go dry during extremely dry periods. A spring, La Toma, location unknown, supplies an average flow of 0.6 m ³ /s to the Nigua River. San Pedro de Macoris and La Romana Basin (IV): Rio Cumayasa (1823N06905) has average flow from 0.09 to 5.1 m ³ /s and a mean annual flow of 3.2 m ³ /s.			
		Rio Dulce (1825N06857W) has an average flow from 0.5 to 3.3 m ³ /s and a mean annual flow of 1.6 m ³ /s. Higuey Basin (V): Rio Yuma (1912N06937W) has an average flow from 0.5 to 2.1 m ³ /s and a mean annual flow of 1.1 m ³ /s. Rio Yaque del Sur Basin (XII):	measured near Duverge (1822N07131W) in June 2001: CI 6 mg/L, SO ₄ 2 mg/L, F 0.2 mg/L, CO ₂ 8 mg/L, pH 7.6, TDS 175 mg/L, Turbidity 0.58 NTU, Hardness 162 mg/L, Total coliform 93 MPN/100 mL, Fecal coliform		
		Rio las Cuevas (gaging station location unknown) has an average flow from 1.5 to 8.4 m ³ /s and a mean annual flow of 4.5 m ³ /s. Lago Enriquillo Basin (XIII): Rio Las Damas (1823N07132W) has a	23 MPN/100 mL. Rio Manguito, measuring location unknown, in July 2001: CI 15 mg/L, SO ₄ 5 mg/L, F 0.3 mg/L, CO ₂ 3 mg/L, pH 8.1, TDS 210 mg/L, Turbidity 2.4 NTU, Hardness 175 mg/L, Total coliform		
		flow of <1 m ³ /s. Rio Manguito (1827N07130W) has a flow of <1 m ³ /s. Rio Artibonito Basin (XIV):	23,000 MPN/100 mL, Fecal coliform 2,300 MPN/100 mL. Rio Artibonito Basin (XIV): Rio Macasia (1856N07152W),		

Map Unit No.			er Resources (Con		
(See Fig. C-1)	Sources	Quantity ¹	Quality ²	Accessibility	Remarks
3 Fresh water perennially available (continued)		Rio Macasia (1856N07152W) has an average flow from 1 to 7 m ³ /s and a mean annual flow of 3.3 m ³ /s.	measured near Las Matas de Farfan (1852N07131W) in July 2001: Cl 14 mg/L, SO ₄ 5 mg/L, F 0.1 mg/L, F 0.5 mg/L, CO ₂ 7, pH 7.7, TDS 233 mg/L, Turbidity 14.8 NTU, Hardness 208 mg/L, Total coliform 23,000 MPN/100 mL, Fecal coliform 4,300 MPN/100 mL.		
4 Fresh water seasonally available	Major intermittent streams throughout the country.	Meager to moderate quantities are available during the high flow period, which generally occurs from April to October. An exception to this is in the Cordillera Septentrional (1935N07045W), where the high flow period generally occurs between November and January. These streams may go dry during the low flow period which occurs from November to March.		Topography, transportation network, and vegetation may limit access and development of water points.	
5 Fresh water scarce or lacking	Fresh water that is quickly absorbed or channeled into the subsurface limestone aquifer. Sources are in areas of the following locations: Sierra Baoruco Basin (I); Rio Ozama Basin (III); Higuey Basin (V); Miches and Sabana de la Mar Basin (VI); Rio Yuna Basin (IX).	Meager to very small quantities of fresh water are available from streams immediately following heavy precipitation, usually from April to October. However, there is generally little to no surface drainage. These areas are underlain by karstic limestone. Any rain that falls may temporarily flow on the surface, but is quickly channeled into the subsurface through gullies, sinkholes, and caves.	Water in these areas is generally fresh, but very hard.	The rugged nature of the cockpit country, transportation network, and vegetation may limit access and development of water points.	
6 Fresh water scarce or lacking	Basin (IX). Brackish to saline streams, lakes, mangrove swamps, and marshes.	Meager to enormous quantities of brackish to saline water may be available in streams due to saltwater	Water in these areas is generally brackish to saline. However, fresh water may exist in these areas during high	Topography, transportation network, and vegetation may limit access and	In the Rio Yaque del Sur Basin (XII), the Rio Yaque del Sur (1817N07106W) rises rapidly to its

	Ιαυ	le C-1. Surface Wat	ter Resources (Con	unueu)	
Map Unit No. (See Fig. C-1)	Sources	Quantity ¹	Quality ²	Accessibility	Remarks
6 Fresh water scarce or	Mangrove swamps and marshes are	intrusion. Very large to enormous quantities of	flow, which generally occurs from April to October. An exception	development of water points.	peak flow after precipitation and then quickly recedes
lacking (continued)	entire coast. Sierra Baoruco	are available year- round from lakes and	to this is in the Cordillera Septentrional		to its regular flow patterns.
	Basin (I): Laguna Oviedo (1745N07122W).	ponds. Lago Enriquillo Basin (XIII):	(1935N07045W) where the high flow period generally occurs between November and		
	Rio Ozama Basin (II):	Lago Enriquillo (1831N07140W) has a maximum depth of 2 m	January. Miches and Sabana de la Mar Basin (VI):		
	The lower reaches of the Rio Ozama (1828N06910W).	and a surface area of 265 km ² .	Laguna Redonda (1901N06857W) is brackish.		
	San Pedro de Macoris and La Romana		Lago Enriquillo Basin (XIII):		
	Basin (IV): The lower reaches of the Rio Macoris (1826N06919W),		Lago Enriquillo (1831N07140W), TDS 43,000 mg/L.		
	Rio Soco (1827N06912W),				
	and				
	Rio Cumayasa (1823N06905W).				
	Higuey Basin (V):				
	Laguna de Bavaro (1839N06823W).				
	Miches and Sabana de la Mar Basin (VI):				
	Laguna Redonda (1901N06857W).				
	Costa Norte Basin (VIII):				
	Numerous mangrove swamps and marshes along the coast.				
	Rio Yaque del Norte Basin (X):				
	The lower reaches of the Rio Yaque del Norte (1951N07141W).				
	Rio Yaque del Sur Basin (XII):				
	The lower reaches of the Rio Yaque				

Map Unit No. (See Fig. C-1)		Quantity ¹	Quality ²	Accessibility	Remarks
6 Fresh water	del Sur (1817N07106W).				
scarce or lacking	Lago Enriquillo Basin (XIII):				
(continued)	Lago Enriquillo (1831N07140W).				

¹ Quantitative T	erms:	² Qualitative Tern	าร:
Enormous	$= >5,000 \text{ m}^3/\text{s} (176,550 \text{ ft}^3/\text{s})$	Fresh water	= maximum TDS <1,000 mg/L;
Very large	= >5,000 m ³ /s (176,550 ft ³ /s) = >500 to 5,000 m ³ /s (17,655 to 176,550 ft ³ /s)		maximum chlorides <600 mg/L; and maximum sulfates <300 mg/L
Large	$= >100 \text{ to } 500 \text{ m}^3/\text{s} (3,530 \text{ to} 17,655 \text{ ft}^3/\text{s})$	Brackish water	= maximum TDS >1,000 mg/L but <15,000 mg/L
Moderate	= >10 to 100 m ³ /s (350 to 3.530 ft ³ /s)	Saline water	= TDS >15,000 mg/L
Small	= >1 to 10 m ³ /s (35 to 350 ft ³ /s)		
Very small	= >0.1 to 1 m ³ /s (3.5 to 35 ft ³ /s)	Hardness Terms	
Meager	= >0.01 to 0.1 m ³ /s (0.35 to	Soft	= 0 to 60 mg/L CaCO ₃
	3.5 ft ³ /s)	Moderately hard	
Unsuitable	3.5 ft ³ /s) = <0.01 m ³ /s (0.35 ft ³ /s)	Hard Very hard	= 121 to 180 mg/L CaCO ₃ = >180 mg/L CaCO ₃

U.S. Surface Water Criteria:

The Safe Drinking Water Act states that the number of coliforms must be less than 1 per 100 milliliters for water to be considered potable.

³Geographic coordinates list latitude first for the Northern (N) or Southern (S) Hemisphere and longitude second for the Eastern (E) or Western (W) Hemisphere. For example:

Aguacate Reservoir.....(1829N07018W)

Geographic coordinates for the Aguacate Reservoir that are given as 1829N07018W equal 18°29' N, 70°18' W and can be written as a latitude of 18 degrees and 29 minutes north and a longitude of 70 degrees and 18 minutes west. Coordinates are approximate. Geographic coordinates are sufficiently accurate for locating features on the countryscale map. Geographic coordinates for rivers are generally at the river mouth.

Note:					
As	= arsenic	Hg	= mercury	NO₃	= nitrate
BOD	= biological oxygen	km ²	= square kilometers	NTU	= nephelometric turbidity
	demand	L/min	= liters per minute		units
CaCO₃	= calcium carbonate	m³/s	= cubic meters per second	pН	= potential of hydrogen
Cd	= cadmium	m/s	= meters per second	PO ₄	= phosphate
CO_2	= carbon dioxide	mg/L	= milligrams per liter	Pb	= lead
DO	= dissolved oxygen	mĽ	= milliliters	SO4	= sulfate
F	= fluoride	Mm ³	= million cubic meters	TDS	= total dissolved solids
Fe	= iron	MPN	= most probable number	TSS	= total suspended solids
gal/min	= gallons per minute	Na	= sodium	yr	= year

Conversion Chart:		
To Convert	Multiply by	To Obtain
cubic meters per second	15,800	gallons per minute
cubic meters per second	60,000	liter per minute
cubic meters per second	35.31	cubic feet per second

Table C-2. Ground Water Resources					
Map Unit No. (See Fig. C-2)	Aquifer Characteristics	Quantity ¹	Quality ²	Aspects of Ground Water Development	Remarks
1	Quaternary to	Small to large	Ground water is	Depth to aquifer	Aquifers are
Fresh water	Recent age	quantities of	generally fresh.	generally ranges from	recharged by
generally	alluvial aquifers	ground water are	CI concentrations	5 to 50 m, but can be	rainfall and by
plentiful	are composed	available from	generally range	locally up to 200 m.	percolation from
P	primarily of sand	alluvial aquifers.	from 10 to		rivers and canals.
	and gravel	Large quantities of	100 mg/L. TDS are	Care should be taken	
	interbedded with	ground water are	100 to 600 mg/L.	to avoid excessive	Alluvial aquifers
	clay. Maximum	available as	Ground water is soft	pumping along coastal	are suitable for
	observable	percentage of clay	to moderately hard.	areas where saline	municipal or
	thickness is	content in the		water underlies fresh	irrigation wells.
	200 m.	aquifer decreases.	Near coastlines	water zones. In these	
	200 11.		where seawater	coastal areas, reverse	
	These aquifers are	Provincia de Azua	intrusion is likely,	osmosis purification	
	located in the	(1835N07040W):	ground water may	units may be needed	
	following areas:	Yields from 84	be nonpotable	to treat nonpotable	
	_	drilled wells range	unless treated.	saline water.	
	Provincia de Azua	from 1.4 to 28 L/s			
	(1835N07040W)	with an average	Within or near urban		
	in the Azua Plain	yield of 14 L/s.	areas, shallow	measurements in the	
	(1830N07045W), ³	Most of the ground	ground water,	alluvium within the	
	Provincia de	water extracted is		Provincia de Azua	
		used for irrigation.	areas, is	indicate a 2.9 m	
	Barahona	doca for inigation.	contaminated with	decrease in the water	
	(1810N07115W),	Aquifer test	biological and/or	table.	
	Provincia de	parameters from	chemical wastes		
	Dajabon	several wells	from the problem of	The alluvium within	
	(1930N07135W),	recorded in 1966 in	uncollected	the Provincia de la	
		the Azua Plain	garbage.	Romana has	
	Provincia de	(1830N07045W)		experienced an annual	
	Duarte	area showed	Within close	decrease of 0.3 m in	
	(1915N07005W),	transmissivity	proximity to farm	the water table.	
	Provincia de	ranged from 2,300	fields, fertilizers	Provincia de San	
		to 15,000 m ² /d.	diminish the	Cristobal	
	Independencia		potability of shallow	(1833N07012W):	
	(1815N07130W),	Provincia de la	ground water with	Within the Arroyo	
	Provincia de la	Vega	nitrogen and other	Nigua	
	Romana	(1907N07037W):	chemicals.	(1822N07030W)	
	(1830N06858W),	Yields from 15	1 A spring near El	basin, all wells sited	
		drilled wells range	Rosario	for long-term pumping	
	Provincia de la	from 14 to 28 L/s			
	Vega	with an average	(1845N07112W) had the following	must be situated at	
	(1907N07037W),	well yield of 21 L/s.		least 3,030 m	
	Provincia Maria	Drovincia do	water quality	upstream from the mouth of the river.	
	Trinidad Sanchez	Provincia de Puorto Plata	parameters	mouth of the river.	
		Puerto Plata	recorded in 1966:	Access is easy on	
	(1930N07000W),	(1945N07045W): Violdo from opob of	TDS 511 mg/L,	unimproved or	
	Provincia de	Yields from each of		improved roads, but	
	Monsenor Nouel		Mg 64 mg/L,	may be locally	
	(1855N07025W),	are just under	CI 64 mg/L.	hindered in areas due	
		1.4 L/s.	2 One well in Las	to dense scrub forest	
	Provincia de	Provincia de San	Yayas	or thorn brush.	
	Monte Cristi	Cristobal	(1915N07029W)		
	(1940N07125W),	(1833N07012W):	had the following	Provincia de Azua	
	Provincia de	Before 1990, 80	water quality results	(1835N07040W):	
	Monte Plata	boreholes drilled in	. ,	Well depths of 285	
		the Rio Nigua	sampled on	drilled wells range	
	(1850N06950W),	(1922N06950W)	21 June 2001:	from <25 m to >200 m	
	Provincia de	area showed the	pH 7.2,	with an average depth	
	Pedernales	saturated zone of	SO₄ 34 mg/L,	of 100 m.	
	(1804N07129W),				
		the alluvial aquifer	CI 50 mg/L.	Provincia de Dajabon	
	Provincia de	is at least 16 m	3 Near Los Jovillos	(1930N07135):	
	-		J INCAL LUS JUVIIIUS		

	Table (C-2. Ground Wat	ter Resources, C	ontinued	
Map Unit No. (See Fig. C-2)	Aquifer Characteristics	Quantity ¹	Quality ²	Aspects of Ground Water Development	Remarks
1 Fresh water generally plentiful (continued)	Peravia (1830N07027W), Provincia de Puerto Plata (1945N07045W), Provincia de San Cristobal (1833N07012W), Provincia de San Juan (1850N07115W), and Provincia de Santiago (1925N07055W).	thick. Also, the aquifer test parameters in the alluvial aquifers, as observed in 1990, transmissivity ranges from 620 to 4,960 m ² /d. Storage coefficient ranges from 0.0002 to 0.001. Provincia de San Juan (1850N07115W): Yields from 77 wells range from 1.4 to 14 L/s with	(1846N06959W),the following ground water quality results were recorded from a well in 1966 with a water depth of 30 m below ground surface:	Well depths of 40 drilled wells range from <25 m to 50 m with an average depth	
2 Fresh water generally plentiful	Tertiary to Quaternary age limestone that is fractured and/or faulted. Major aquifers include the following rock units: The Eocene to Oligocene age La Toca	Very small to very large quantities of ground water are available. Large quantities of fresh water are likely in limestone with a high density of fractures and/or solution cavities. Provincia de Altagracia (1835N06838W):	Ground water is generally fresh, except near coastal areas where it is brackish to saline and is generally very hard with high pH. Within or near urban areas, shallow ground water, especially in coastal areas, is	Depth to aquifer generally ranges from 5 to 25 m for low-lying areas and 100 to 200 m for mountainous areas. Most water is contained within solution cavities and fractures within the limestone. Care should be taken to avoid excessive	Aquifers are recharged by rainfall and by percolation from rivers. Most areas are suitable for hand pump wells. Well sites on large fractures or solution cavities may be suitable for tactical, high-

Table C-2. G	Ground V	Water	Resources,	Continued
--------------	----------	-------	------------	-----------

	Table C	C-2. Ground Wat	ter Resources, C	ontinued	
Map Unit No. (See Fig. C-2)	Aquifer Characteristics	Quantity ¹	Quality ²	Aspects of Ground Water Development	Remarks
	Formation (karstic	Yields from 201	contaminated with	pumping along coastal	•
		wells range from	biological and/or	areas where saline	and irrigation
	Neogene age Villa	1.4 to >56.2 L/s	chemical wastes	water underlies fresh	wells. Successful
plentiful	Trina Formation	with an average	from the problem of	water zones. In these	wells in
(continued)	(reef limestone),	yield of 25.1 L/s.	uncollected	coastal areas, reverse	mountainous
(continued)	and the Oligocene	Dravinaia da	garbage.	osmosis purification	areas are difficult.
	to Miocene age	Provincia de	Within close	units may be needed	Deferentation in
	Cevicos Formation	Baoruco	Within close	to treat saline water.	Deforestation is
	(karstic	(1830N07121W):	proximity to farm	Dravinaia da	increasing runoff
	limestone). The		fields, fertilizers	Provincia de	and decreasing
	Cevicos Formation	range from 50 to	diminish the	Altagracia	the amount of
	is primarily located	200 L/s.	potability of shallow	(1835N06838W):	water available for
	in the northern	Distrito Nacional	ground water with	Well depths of 195	recharge.
	part of the	(1833N06950W):	nitrogen and other	drilled wells range	Deforestation and
	Provincia de	Yields from 1,225	chemicals.	from 50 to 100 m with	overuse of
	Monte Plata and	wells range from	CI concentrations	an average depth of	aquifers are
	the southern part	1.4 to >56.2 L/s	generally range	75 m.	lowering yields,
	of the Provincia de	with an average	from 10 mg/L in the	Provincia de Baoruco	dropping water
	Samana.	vield of 25 L/s.	Provincia de San	(1830N07121W):	levels, degrading
	Maximum	,	Juan to 2,000 mg/L	Well depths of 9 drilled	
	observable	Campo Lindo-	toward the Haitian	wells range from <25	increasing the
	thickness of the	La Caleta	border by Lago	to 75 m with an	amount of
	Villa Trina	(1827N06941W):	Enriquillo.	average depth of	seasonal
	Formation is	Well field is a	Previously used		fluctuation.
	500 m.	multiple well	wells near the	00 111.	
		system that	perimeter of Lago	Distrito Nacional	Remote sensing
	Other Miocene	supplies potable	Enriquillo have been	(1833N06950W):	techniques and
	age karstic	water to La Caleta	abandoned due to	Well depths of 1,225	geophysical
	limestone units	(1827N06943W),	saline intrusion into	drilled wells range	exploration are
	include parts of	Bonito	ground water.	from <25 to 75 m with	recommended,
	the Arroyo Blanco,	(1832N06947W),	•	an average depth of	since optimum
		Valiente	5 One well in	37 m.	well yields may be
	the Arroyo Seco	(1827N06943W),	Barende	Provincia de Elias	found at fracture
	Formations.	and Dos	(1918N07035W)	Pina (1900N07135W):	intersections or
	Other Oliogocene	Hermanas	had the following	Well depths of 58	solution cavities.
	age karstic	(1826N06909W).	analytical results		Limestone
	limestone units	A multiple well	from ground water	wells range from 25 to	
	include parts of	A multiple well	sampled on	50 m with an average depth of 37 m.	aquifers are suitable for hand
	the Sombrieto	system is	12 September 1997:		
		estimated to serve	pH 7.3,	Provincia de	pump wells and
		a population of 69,673 inhabitants.	SO₄ 11 mg/L,	Pedernales	also for tactical,
	and the Florentino	03,073 initiabiliants.	CI 24 mg/L.	(1803N07129W):	municipal, or irrigation wells if
	Formation.	The Los Marenos	6 One well in San	Well depths of 31	
		(1837N06944W):		drilled wells range	rock units are
	Other Eocene age	Well field has 14	Francisco de	from <25 to 100 m	fractured or
	karstic limestone	wells, with each	Marcoris	with an average depth	contain solution
	units include the	well yielding	(1918N07015W)	of 87 m.	cavities.
	Abuillot Formation,	85 L/s.	had the following		
	the Plaisance		analytical results	Provincia de la	
	Formation, and	The proposed	from ground water	Romana	
	the Neiba	Mata Los Indios	sampled on 7 July	(1830N06858W):	
	Formation.	(1836N06946W)	1990:	Well depths of 50	
	Those equifers are	well field will	pH 7.7,	drilled wells range	
		consist of 7 wells	Fe 0.2 mg/L,	from <25 to 100 m	
	located in the	to supply potable	SO ₄ 18 mg/L,	with an average depth	
	following areas:	water to the	CI 5 mg/L.	of 62 m.	
	Provincia de	inhabitants of Villa	7 One well in	Provincia de San	
	Altagracia	Mella	Santana	Cristobal	
	(1835N06836W),	(1833N06954W).	(1848N06929W)	(1833N07012W):	
		Provincia de la	had the following	Well depths of 77	
1	Provincia de				

Table C-2. G	Fround Water	Resources,	Continued
--------------	--------------	------------	-----------

	Table C-2. Ground Water Resources, Continued					
Map Unit No. (See Fig. C-2)	Aquifer Characteristics	Quantity ¹	Quality ²	Aspects of Ground Water Development	Remarks	
2 Fresh water generally plentiful (continued)	Baoruco (1830N07121W), Provincia de Barahona (1810N07115W), Provincia Duarte (1915N07005W), Provincia Espaillat (1930N07027W), Provincia de Elias Pina (1900N07135W), Provincia de Ia Romana (1815N07130W), Provincia de Ia Romana (1830N06858W), Provincia de Ia Romana (1830N06858W), Provincia de Ia Romana (1830N06858W), Provincia de Ia Romana (1830N06858W), Provincia de Ia Romana (1930N07000W), Provincia de Pedernales (1804N07130W), Provincia de Puerto Plata (1945N07045W), Provincia de Salcedo (1925N07020W), Provincia de Samana (1915N06927W), Provincia de San Cristobal (1833N07012W), Provincia de San Juan (1850N07115W), and Provincia de San Pedro de Macoris (1830N06920W).	Romana (1830N06858W): Yields from each of 48 wells average 1.4 L/s. Provincia de Monte Plata (1850N06950W): Yields from 44 wells average 1.4 L/s. Provincia de San Juan (1850N07115W): Yields from 34 wells average 1.4 L/s. Provincia de San Pedro de Macoris (1830N06920W): Proposed well field would capture ground water from the watersheds of the Rio Casui (1835N06923W) and Rio Brujuela (1830N06936W). Water would then be transported to supply potable water to 230,400 inhabitants on the east side of Santo Domingo.	21 December 1997: pH 6.7, SO ₄ 3 mg/L, Cl 18 mg/L. 8 One well in Villa Jaragua (1829N07130W) had the following	drilled wells range from <25 to 100 m with an average depth of 50 m. Provincia de San Pedro de Marcoris (1830N06920W): Wells depths of 274 drilled wells range from <25 to 75 m with an average depth of 50 m.		
3 Fresh water locally plentiful	Primarily differentiated and undifferentiated Tertiary age sedimentary rocks with minor amounts of metamorphic	Very small to large quantities of ground water are available. Very large quantities may be available locally.	is locally very hard with high pH in limestone.	Depth to water ranges from 5 to 25 m for low- lying areas and 100 to 200 m for mountainous areas. Care should be taken to avoid excessive pumping along coastal	Aquifers are recharged by rainfall and by percolation from rivers and canals. The low-lying areas are suitable for hand pump	

Table C-2. Ground Water Resources, Continued

	Table C-2. Ground Water Resources, Continued						
Map Unit No. (See Fig. C-2)	Aquifer Characteristics	Quantity ¹	Quality ²	Aspects of Ground Water Development	Remarks		
3 Fresh water locally plentiful (continued)	rocks. Differentiated rocks consist of conglomerate, limestone, sandstone, and schist with minor clay. Major aquifers include parts of the following Miocene age rock units all consisting of conglomerate, sandstone, and schist: the Arroyo Blanco Formation, the Arroyo Seco Formation, and the Via Formation. Other aquifers include the probable Oligocene age Luperon Formation (calcareous sandstone and limestone) and the probable Eocene age La Isla Formation (algal limestone). The aquifers are located in the following areas: Provincia de Azua (1835N07040W), Provincia de Elias Pina (1900N07135W), Provincia de Ia Vega (1907N07037W), Provincia de Monte Cristi (1940N0725W), Provincia de Peravia (1830N07027W),	Provincia de Santiago (1925N07055W): La Joya (1923N07107W) well field has 16 wells, with each well yielding about 100 L/s.	especially in coastal areas, is contaminated with biological and/or chemical wastes from the problem of uncollected garbage. Cl concentrations are about 70 mg/L.	areas where saline water underlies fresh water zones. In these coastal areas, reverse osmosis purification units may be needed to treat nonpotable saline water. Lack of adequate road network, steep slopes, and dense vegetation hinder accessibility in mountainous areas. Provincia de Santiago Rodriquez (1925N07120W): Well depths of 34 drilled wells range from <25 to 200 m.	wells. Well sites on fractures or solution cavities may be suitable for tactical wells. Areas suitable for high-yield municipal and irrigation wells are encountered in conglomerate, sandstone, and limestone. Remote sensing techniques and geophysical exploration are recommended for optimum well yields. Deforestation is increasing runoff and decreasing the amount of water available for recharge. Deforestation and overuse of aquifers are lowering yields, dropping water levels, degrading water quality, and increasing the amount of seasonal fluctuation.		

Table C-2.	Ground	Water	Resources,	Continued
	Ciculia	H ator	1.000010000,	oomaaa

	Table C-2. Ground Water Resources, Continued						
Map Unit No.	Aquifer			Aspects of Ground			
(See Fig. C-2)	Characteristics	Quantity ¹	Quality ²	Water Development	Remarks		
3 Fresh water locally plentiful (continued)	Provincia de Puerto Plata (1945N07045W), Provincia de San Cristobal (1833N07012W),						
	Provincia de Santiago (1925N07055W), and Provincia de Santiago Rodriquez (1925N07120W).						
4 Fresh water scarce or lacking	Quaternary age lacustrine deposits consisting of clay with some sand and gravel. Unit frequently occurs close to the coastline in narrow banded deposits. Maximum thickness of the unit is 10 m. These aquifers are located in the following areas: Provincia de Baoruco (1830N07121W), Distrito Nacional (1833N06950W), Provincia de Duarte (1915N07005W), Provincia Espaillat (1930N07027W), Provincia de El Seibo (1848N06903W), Provincia de Independencia (1815N07130W), Provincia de la Altagracia (1835N06838W), Provincia Maria Trinidad Sanchez (1930N07000W), Provincia de	ground water are available. Enormous quantities of water may be situated in sand and gravel lenses. Distrito Nacional (1833N06950W): Guaricano (1833N06956W) well field has 6 wells that supply potable water to the town of Guaricano (1833N06956W). Each well has a yield of 19 to 28 L/s. Provincia de San Cristobal (1940N07125W): Yields from 40 wells range from 1.4 to 4.21 L/s with an average yield of 2 L/s. The proposed Los Alcarizos (1831N07001W): Well field will exploit ground water from the watershed of the	generally fresh and soft in the inland areas and saline along coastal areas and east of Lago Enriquillo. The pH of the ground water in the inland areas is low. Within or near urban areas, shallow ground water, especially in coastal areas, shallow ground water, especially in coastal areas, is contaminated with biological and/or chemical wastes from the problem of uncollected garbage. 9 One well in Fantino (1907N07018W) had the following water quality results from ground water sampled on 23 April 1996: pH 7.4, SO4 8 mg/L, Cl 3 mg/L. 10 One well in Los Indios de Cenovi (1916N07022W) had the following water quality results from ground water	Depth to water ranges from <1 to 10 m. Care should be taken to avoid excessive pumping along coastal areas where saline water underlies fresh water zones. In these coastal areas, reverse osmosis purification units may be needed to treat nonpotable saline water. Provincia de San Cristobal (1833N07012W): Well depths of 41 drilled wells range from 25 to 75 m with an average depth of 50 m.	Aquifers are recharged by rainfall and by percolation from rivers. Most areas are unsuitable for hand pump wells, except where pockets of sand and gravel are encountered. Pockets of sand and gravel can be found utilizing geophysical techniques. Deforestation is increasing runoff and decreasing the amount of water available for recharge. Deforestation and overuse of aquifers are lowering yields, dropping water levels, degrading water quality, and increasing the amount of seasonal fluctuation.		

		2-2. Ground wa	<u>ter Resources, C</u>		
Map Unit No.	Aquifer			Aspects of Ground	
(See Fig. C-2)	Characteristics	Quantity ¹	Quality ²	Water Development	Remarks
Map Unit No. (See Fig. C-2) 4 Fresh water scarce or lacking (continued)		Quantity ¹ Alcarizos (1831N07001W).	Quality ² Cl 121 mg/L. 11 One well in Los Llanos (1836N06959W) had the following analytical results from ground water sampled on 29 September 2001: pH 7.6, CaCO ₃ 174 mg/L, SO ₄ 6.0 mg/L, Cl 29 mg/L. 12 One well in Pimentel (1911N07006W) had the following water quality results from ground water sampled on 22 July 2001: pH 7.6, CaCO ₃ 141 mg/L, SO ₄ 16 mg/L, Cl 10 mg/L, TDS 189 mg/L. 13 One well in Pueblo Viejo (1917N07032W) had the following water quality results from ground water sampled on 16 April 1998: pH 8.4, SO ₄ 76 mg/L,		Remarks
5 Fresh water scarce or lacking	Primarily faulted and/or fractured igneous and metamorphic rocks. Major aquifers include the following Cretaceous age rock units: The Rio San Juan Complex includes the Jagna Clara Melange (metamorphic breccia), Puerca Gorda Schist (foliated greenschist), Arroyo Sabana	Meager to very small quantities of ground water are available. Provincia de El Seibo (1848N06903W): Yields from 83 wells range from 1.4 to 7.02 L/s with an average yield of 2 L/s. Provincia de Santiago (1925N07055W): Yields from each of the 20 wells averaged 1.4 L/s.	Cl 46 mg/L. Ground water is generally fresh and soft with low pH. Cl concentrations range from 15 to 50 mg/L. 14 One well in Cotui (1903N07009W) had the following analytical results from ground water sampled on 23 November 1995: pH 7.2, SO ₄ 25 mg/L, Cl 10 mg/L. 15 One well in Santa Cruz de El Seibo (1846N06902W)	Depth to water varies from <50 to 200 m depending upon structural conditions in bedrock. Depth to water is probably <50 m where fractures are abundant. Beyond 50 m in depth, fractures generally disappear, but isolated pockets of water may exist in fault zones up to 200 m in depth. Ground water exploration costs are probably very expensive and may not be economically feasible.	Aquifers are recharged by rainfall and by percolation from rivers. Most areas are unsuitable for hand pump wells, except where fractures can be encountered during drilling. Deforestation is increasing runoff and decreasing the amount of water available for recharge. Deforestation and overuse of

 Table C-2. Ground Water Resources, Continued

		2-2. Ground Wa	<u>ter Resources, C</u>		
Map Unit No.	Aquifer	Que m414 .1	Quality ²	Aspects of Ground	Demerike
(See Fig. C-2)	Characteristics	Quantity ¹	Quality ²	Water Development	Remarks
5 Fresh water scarce or lacking (continued)	Melange (metamorphic and altered volcanics), Hicotea Schist (fractured greenschist), Rio Boba Intrusive (gabbros and diorites), and Cuaba Amphibolites (gneiss).		had the following analytical results from ground water sampled on 26 February 2001: pH 7.6, Fe 0.1 mg/L, CaCO ₃ 109 mg/L, SO ₄ 3.0 mg/L, CI 7 mg/L.	Lack of adequate road network, steep slopes, and dense vegetation hinder accessibility in mountainous areas. Hard rock drilling methods are recommended, such as air rotary or percussion drilling.	
	The Duarte Complex includes a mix of metamorphic rocks to include greenstone, amphibolite, and metabasic rocks intruded by grantic plutons.				exploration are recommended, since optimum well yields are usually found at fault and/or fracture intersections.
	The Tireo Group includes a mix of tuff, metabasalt, and lava flows. Total thickness of the Tireo Group is >4,000 m.				
	The Maimon Formation includes metavolcanics (metabasalts and schists), Loma Caribe Peridotite (serpentinized peridotite).				
	Other major aquifers (Palocene to Eocene age) include: Imbert Formation (interbedded sandstone, conglomerate, and tuff); and the Gasper Hernandez Serpentinites				
	(serpentinite). Total thickness of the Imbert Formation is 200 m.				
	These aquifers are located in the				

Table C-2	. Ground	Water	Resources,	Continued
-----------	----------	-------	------------	-----------

Table C-2. Ground Water Resources, Continued							
Map Unit No.	Aquifer	- 1	2	Aspects of Ground			
(See Fig. C-2)	Characteristics	Quantity ¹	Quality ²	Water Development	Remarks		
5 Fresh water scarce or	following areas: Provincia de Azua (1835N07040W),						
lacking (continued)	Provincia de Barahona (1810N07115W),						
	Provincia de Dajabon (1930N07135W),						
	Provincia de Duarte (1915N07005W),						
	Provincia de El Seibo (1848N06903W),						
	Provincia de Espaillat (1930N07027W),						
	Provincia de Hato Mayor (1850N06920W),						
	Provincia de la Vega (1907N07037W),						
	Provincia de Monsenor Nouel (1855N07025W),						
	Provincia de Monte Plata, (1850N069450W),						
	Provincia de Peravia (1830N07027W),						
	Provincia de Puerto Plata (1945N07045W),						
	Provincia de Salcedo (1925N07020W),						
	Provincia de San Cristobal (1833N07012W),						
	Provincia de Sanchez Ramirez (1900N07010W),						
	and						
	Provincia de Santiago (1925N07055W).						

 Limited fresh water metamorphosed granitic rocks are present. Within the Provincia de San Juan, a probable Cretaceous age basalt breccia is present. These aquifers are located in the following areas: Provincia de Baoruco (1835N07040W), Provincia de Barahona (1815N07130W), Limited fresh water is available from pore spaces of the clay and from any fractures in the savailable form present. Swampy or marshy conditions hinder accessibility. Exploration for ground water is not economically feasible. All-terrain drill rig is recommended if exploration is pursued. Deforestation and overuse of aquifers are lowering yields, dropping water levels, degrading water quality, and increasing the amount of seasonal fluctuation. 	Table C-2. Ground Water Resources, Continued						
6 Generally Recent age marsh or swamp deposits consisting of clay. Insuitable to meager quantities generally brackish to saline near coastal areas and available for doruch water is probably <1 m, except within the Provincia de Samana, Cretaceous age silghtly metamorphosed granitic rocks. Depth to water is probable (1915N06927W) Aquifers are recharged by mich to water is probably <1 m, except within the Provincia de Samana, Cretaceous age granitic rocks. Within the Provincia de Samana, Cretaceous age present. Limited fresh water is available for more spaces of the clay and from any fractures in the slightly metamorphosed granitic rocks. Ground water is generally soft with low Pt. Swampy or marshy conditions hinder accessibility. Deforestation is vert available for marshes. Within the Provincia de Samana, Luca i provincia de Samana, Cretaceous age marsho receastra recharge. Deforestation is sightly metamorphosed granitic rocks (com provincia de Samana. Swampy or marshy conditions hinder accessibility. Deforestation is vert available for mater available for echarge. Juan, a probable Cretaceous age basalt brecia is present. These aquifers are located in the following areas: Provincia de Samana. Deforestation is generally and increasing the amount of seasonal fluctuation. Provincia de Baarhona (1810N07115W), Provincia de Lucate (1915N07005W), Provincia de Independencia (1815N07130W), Provincia de Independencia (1815N07130W), Now presente (1915N0705W), Provincia de Independencia (1815N07130W), Now presente (1915N0705W), Provincia de Independencia (1815N07130W), Now presente (1915N0705W),				2			
Fresh water scarce or lackingage marish or swamp deposits consisting of clay. In the eastern part of Provincia de Samana, Cretaceous age slightly metamorphosed granitic rocks are present.meager quantities of ground water metamorphosed granitic rocks are lis available from any fractures in the slightly metamorphosed granitic rocks are low pH.generally brackish to saline near casilia reas and inland marshes. Ground water is generally soft with out period to water is probably between to and 50 m.recharged by rainfall and by metamorphosed granitic rocks. Limited fresh water so spaces of the provincia de Samana.meanorphosed granitic rocks (savailable from any fractures in the slightly metamorphosed granitic rocksgenerally soft with to saline near casila lareas and (1915N06927W) where depth to water is available from any fractures in the slightly metamorphosed granitic rocksgenerally soft with to saline near casila lareas and (1915N06927W) where depth to water accessibility.probably ±1 m, except metamorphosed granitic rocks (<50 m) in the Provincia de Baoruco (1830N07121W), Provincia de Barahona (1815N07130W),metamorphosed granite rocks (1915N07060W), Provincia de Barahona (1815N07130W),metamorphosed granite rocks (1915N07040W), Provincia de lindependencia (1815N07130W),metamorphosed granite rocks (1915N07030W),generally soft with metamorphosed granite rocks (1915N07030W),Deving ideal accessible deving and accessible deving and accessible deving and accessible deving and accessible deving and accessible deving and accessible deving and acce	(See Fig. C-2)						
Provincia de Pedernales (1804N07130W), Provincia de Samana (1915N06927W), and	(See Fig. C-2) 6 Fresh water scarce or	Aquifer Characteristics Generally Recent age marsh or swamp deposits consisting of clay. In the eastern part of Provincia de Samana, Cretaceous age slightly metamorphosed granitic rocks are present. Within the Provincia de San Juan, a probable Cretaceous age basalt breccia is present. These aquifers are located in the following areas: Provincia de Azua (1835N07040W), Provincia de Baoruco (1830N07121W), Provincia de Barahona (1810N07115W), Provincia de Duarte (1915N07005W), Provincia de Independencia (1815N07130W), Provincia de Samana (1915N06927W),	Quantity ¹ Unsuitable to meager quantities of ground water are seasonally available from clay and slightly metamorphosed granitic rocks. Limited fresh water is available from pore spaces of the clay and from any fractures in the slightly metamorphosed granitic rocks (<50 m) in the Provincia de Samana.	Quality ² Ground water is generally brackish to saline near coastal areas and inland marshes. Ground water is generally soft with	Aspects of Ground Water Development Depth to water is probably <1 m, except within the Provincia de Samana (1915N06927W) where depth to water is probably between 10 and 50 m. Swampy or marshy conditions hinder accessibility. Exploration for ground water is not economically feasible. All-terrain drill rig is recommended if	Aquifers are recharged by rainfall and by percolation from rivers. Nearly all areas are unsuitable for hand pump wells. Deforestation is increasing runoff and decreasing the amount of water available for recharge. Deforestation and overuse of aquifers are lowering yields, dropping water levels, degrading water quality, and increasing the amount of seasonal	

¹ Quantitative Terms:		² Qualitative Terms:		
Enormous	= >100 L/s (1,600 gal/min)	Fresh water	= maximum TDS <1,000 mg/L;	
Very large	= >50 to 100 L/s (800 to 1,600 gal/min)		maximum chlorides <600 mg/L; and maximum sulfates <300 mg/L	
Lorgo	5 ,	Brackish water	= maximum TDS >1,000 mg/L but	
Large	= >25 to 50 L/s (400 to 800 gal/min)	DIACKISH WALE	ý č	
Moderate	= >10 to 25 L/s (160 to 400 gal/min)		<15,000 mg/L	
Small	= >4 to 10 L/s (64 to 160 gal/min)	Saline water	= TDS >15,000 mg/L	
Very small	= >1 to 4 L/s (16 to 64 gal/min)			
Meager	= >0.25 to 1 L/s (4 to 16 gal/min)	Hardness Terms	S:	
Unsuitable	= <0.25 L/s (4 gal/min)	Soft	= 0 to 60 mg/L CaCO ₃	
		Moderately hard = 61 to 120 mg/L CaCO ₃		
		Hard	= 121 to 180 mg/L CaCO ₃	
		Very hard	= >180 mg/L CaCO ₃	
		. e. j nara		

³Geographic coordinates list latitude first for the Northern (N) or Southern (S) Hemisphere and longitude second for the Eastern (E) or Western (W) Hemisphere. For example:

Azua Plain.....(1830N07045W)

Geographic coordinates for the Azua Plain that are given as 1830N07045W equal 18°30' N, 45° 00' W and can be written as a latitude of 18 degrees and 30 minutes north and a longitude of 70 degrees and 45 minutes west. Coordinates are approximate. Geographic coordinates are sufficiently accurate for locating features on the country scale map.

Conversion Chart:			
To Convert	Multiply by	To Obtain	
liters per second	15.84	gallons per minute	
liters per second	60	liters per minute	
liters per second	950	gallons per hour	
liters per minute	380.52	gallons per day	
gallons per minute	0.063	liters per second	
gallons per minute	3.78	liters per minute	

~