

Water security in atolls through improved groundwater management

July 2017

Peter Sinclair¹, Sandra Galvis Rodriquez¹, Adrian Werner⁴, Vincent Post⁴, Aminisitai Loco¹, Itienang Timona², Reenate Willie³, David Hebblethwaite¹, Uatea Salesa¹

¹Secretariat of the Pacific Community - Geoscience Division, Suva, Fiji

²Public Utilities Board, Betio, Kiribati

³Ministry of Public Works and Utilities, Betio, Kiribati


⁴Flinders University, Adelaide, South Australia















Atoll only

Limestone

Volcanic

Volcanic, limestone and atolls - composite

Volcanic, limestone, sand, mixed - complex



Water security in the Pacific

What does it mean?

- Sufficient fresh water for a communities needs at all times for a variety of uses, potable, domestic, agricultural, and industrial
- Develop and manage from more than water source to meet their needs, (eggs and baskets)
- Water supply systems are affordable, and can be maintained and operated locally self sufficiency.
- Develop management systems which can accommodate the variability of the water source, and the variable demands that are placed upon it.
- Pre positioned plans and management approaches to address water needs when a water source is threatened by natural events, eg. droughts, overtopping, cyclones
- Water quality is just as important as water quantity (water, water everywhere, nor any drop to drink) Samuel Taylor Coleridge 1874



Development of the sustainable yield concepts and definition

- Quantity of water that can be pumped permanently without dangerous depletion of the storage reserve (Lee 1915)
- Is the pumping rate that can be maintained indefinitely without dewatering or mining an aquifer (Sophocleous 2002)
- The groundwater extraction regime measured over a specified planning time frame that allow acceptable levels of stress and protects dependent economic, social and environmental values (Australian National Groundwater Committee)

Sustainable yield estimates

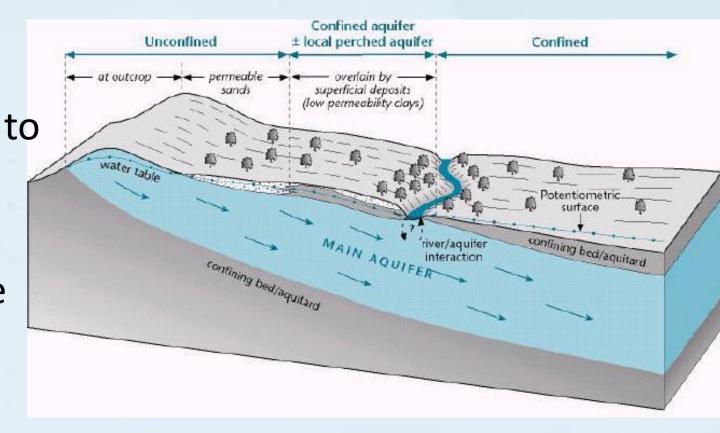


Traditionally

 Estimates of sustainable yield calculated on a % of annual average rainfall recharge

 Determine a volume of water to be abstracted long term.

 Useful in large groundwater systems with longer residence times where the systems are less dynamic with residence time measured in 10's or 100's of years

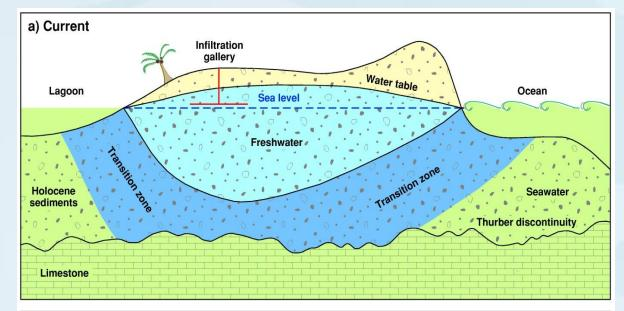


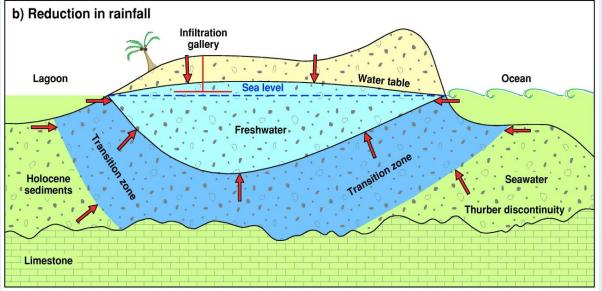
Sustainable yield in atolls



Do the same assumptions apply?

- Residence time are measured in months
- Fresh groundwater system very responsive to rainfall recharge and abstraction
- Quantity of abstraction is not a limiting factor, quality is.
- Thinning of the lens is natural and common. The lens recovers with returning rains






Application of sustainable yield in atolls

Traditional approach for groundwater development and management

- Identify the resource
- Determine a pumping yield for the well
- Define a sustainable yield based on rainfall
- Pump and forget maintain water quantity
- Accept the salinity of the water quality
 provided deterioration of water quality
 over time
- Water quality defines the use poor water quality - lower beneficial use





Consider a management approach for atolls which is impact based, focuses on quality, is dynamic, and more commensurate with the groundwater system it operates in.

A dynamic sustainable yield approach






Dynamic sustainable yield

- A longterm sustainable yield is determined based on average available recharge – long term abstraction under longterm recharge
- Indicators are put in place which trigger certain responses. (Rainfall percentile indices, salinity of water where the abstraction occurs)
- As recharge decreases salinity in the wells can increase. To avoid upconing and induce further salinisation the volume of water abstracted is reduced in sensitive wells to ensure acceptable water quality is maintained
- In effect a new short term sustainable yield is determined based on
 impact to the resource from climatic conditions at the time, → dynamic
 sustainable yield



Sustainable groundwater management in atolls

- Uses rainfall as an indicator
 - 3-6 months shallow systems
 - 12 months for larger systems
 to trigger a response early warning
- Uses groundwater monitoring to assess lens status
- Uses salinity at the pumping well to identify impact and manage to agreed thresholds.
- Focus management on the top of the freshwater lens. Last to be impacted, first to recover



Operational groundwater management 🥌



- Considers
 - Spatial and temporal variability of rainfall, abstraction, and salinity
 - Relies on the observation and analysis of these parameters, historical and forecast.
- Pragmatic builds confidence for water operators/managers
 - Uses predefined triggers to vary abstraction and maintain agreed salinities
 - Pragmatic operational rules developed in a programmed approach plan and prepare



Summary



- We have a management approach that is technically robust, and fit for purpose,
- maintains water quality and maximises beneficial use of the resource
- provides warning, and makes use of existing monitoring systems
- Prescriptive approach and pragmatic responses promotes accountability and identifies responsibility
- economically beneficial- cost benefits indicates that the management approach makes economical sense by considerably reducing costs when compared against no management,
- transferrable

Yay us!



Is that enough!

- How to get the approach accepted, and embedded or mainstreamed into Govt and its operations?
- How to communicate the messaging to the community to demonstrate its value and assist in behaviour change?
- Approaches to date technical reports, workshops, role play.
- Requires time building on relationships and opportunities from other project and Actions, refining and reshaping the approach to match the communities needs until it takes on its own life.
- Suggestions to mainstream?

