Number 31

Juan Bautista de Anza National Historic Trail

October 2006

Widow Arballo was a "Mulata Libre"



Artist's rendition of 1775-76 Anza Expedition in Pima Co, AZ.

María Feliciana Arballo was the widow who convinced Anza to allow her and her two daughters to join the expedition to San Francisco. During the expedition, Pedro Font mentions her in his journal on December 17, 1775 in regards to a celebration after crossing the desert.


"At night, with the joy at the arrival of all the people, they held a fandango here. It was somewhat discordant, and a very bold widow who came with the expedition sang some verses which were not at all nice, applauded and cheered by all the crowd." (Camp #49 San Sebastián Marsh. See map on page 7).

Recently, researcher and Los Californianos member, Cindy LoBuglio of Janesville, California (María Feliciana's descendant), found Arballo's 1768 marriage information to Juan José Gutierrez on the Mission 2000 database maintained by Don Garate at Tumacácori National Historical Park. The database has baptismal, marriage, and burial records for numerous Spanish missions in southern Arizona and northern Sonora, Mexico.

Professor Rina Cuellar of Culiacán, Sinaloa, Mexico compiled marriage records from the Cathedral of Culiacán and allowed them to be posted on the database under "Other Spanish Colonial Records."

Arballo's marriage record for July 25 includes the names of the priest, bride, groom, parents, witnesses, and godparents, as well her race...."mulata libre," a free black woman either of African, or of mixed African and Hispanic ancestry. This is news. Arballo's descendants have been looking for this information for some time. Her record is now included in the Mission 2000 database available from the park's website at www.nps.gov/tuma.

María Feliciana Arballo left the Anza Expedition at San Gabriel in Alta California. On March 6, 1776, she married Juan Francisco López who was a soldier of the guard. Thirteen years later, her daughter, María Eustaquia, married José María Pico who was also a member of the expedition as an 11 year old boy. They became the parents of Pio Pico, the last Spanish Governor of California. María Feliciana's daughter from her second marriage, María Ignacia de la Candelaria López, married Joaquín Carillo and became the mother of five daughters, one of whom married General Vallejo. ❖



María Ignacia Alvarado and Pio Pico. Photo: "The Census of 1790" book

Table of Contents

National Park Service	2
Horse Manure article	3
Along the Trail	5
Memoriam: George Obern 6	
Trail Guide-Imperial Co.	7
Books for Sale	10
Anuncios	11
View from the Trail	12

National Park Service

From the Superintendent



Stanley C. Bond

The Anza Trail: What Does It Mean To You?

Now that the Anza trail has settled down with a new superintendent and interpretive specialist, we need to hear from you. We need your views and opinions, so we can work collaboratively towards the future of the Anza Trail.

What is your vision for the future of the Anza Trail? Do you see how your local community's portion of the Anza Trail connects with the larger Anza Trail program? What do you find exciting about the Anza Trail-the historical Anza story, the recreational use of the Anza Trail, a combination of the two, or some other part of this long distance trail?

How do we bring in new people and organizations that might be interested in the Anza Trail but are not yet Anza Trail partners? How do we interest young people in the Anza history and get them outdoors?

We believe that the answers to these questions will be our guide to future Anza Trail programs. We also need to hear from you, so we know how we can help support programs in your community.

There are several upcoming events listed in the *Anuncios* section of this newsletter (pg II). Come to one that the Trail staff is attending, so we can meet you and talk face to face about Anza Trail issues. Or call me at (510)817-1438.

This is your trail and I look forward to connecting with as many of you as possible.

Until then-Happy Trails!! ❖

Upcoming Conferences, Symposiums, Trips & Training

California Indian Conference Dominican University, San Rafael, CA October 13-15, 2006

Contact Arthur Scott at (415) 482-3545

History: Who Cares?

Riverside County Historical Commission 4th Annual History

Symposium - \$15-30

October 27, 2006 in Cherry Valley, CA Contact Lori Norris (951) 955-4306 or 4310

Indios and Californios on the Anza Trail
Arizona Historical Society Auditorium, Tucson, AZ
November 16, 2006, 7:00-8:30 pm
Presented by Heyday Books. Followed by reception.
Contact Diana Hadley (520) 621-6279

Anza Society Conference
Hermosillo, Sonora, Mexico
March 8-11, 2007
For information, call (858) 693-4926 or visit the Society
website at www.colonialmaiolica.com/index.html

New Frontiers, Next Stages
Association of Partners for Public Lands
March 18-22, 2007 in Sacramento, CA
For information, call (877) 647-2775 or visit www.appl.org

Tour Anza's Basque Country in Spain
April 10-23, 2007
Led by Don Garate.
Contact Terra Travel at (800) 835-8646, or Linda at (602)
993-1162

National Park Service On-line Credit Courses Newly launched website offering courses with continuing education credit for park partners. Visit www.ParkTraining.org

NOTICIAS DE ÂNZA

Number 31 October 2006

Noticias de Anza is a free quarterly publication of the National Park Service. Unless otherwise noted, all articles and images are in the public domain and may be used by any interested party. Articles and photographs from the public are welcome. Please email your submissions and images to margaret_styles@nps.gov.

<u>Deadlines</u>

December 1 for January issue March 1 for April issue June 1 for July issue September 1 for October issue

2 Noticias de Anza

Anza Web Junior Ranger Program

"Dear Ranger

My son A.J. really enjoyed the Web Ranger for the Trail. It was especially great, since we just returned from a two-week trip to the [San Francisco] Bay Area, during which we visited Fort Point (where I got to teach him in-depth about de Anza's mission to found the Presidio) and Mission Dolores.

During our eight years' time in CA [California], I was a school teacher, so I got quite good at interpreting CA history for kids my son's age. It was nice to be able to do it for him, and this Web Ranger program was a particularly nice follow-up.

Thanks, Roberta, A.J.'s mom"


The Anza Trail Web Junior Ranger program is managed by the South Coast Railroad Museum.



To earn your Anza Junior Ranger Badge, visit www.nps.gov/juba and link from the front page.

National Historic and Scenic Trails Accomplishments 2001-2005

Juan Bautista de Anza National Historic Trail is one of many National Trails throughout the country from Hawaii to Maine and Alaska into Mexico. These trails are part of the National Trails System and administered



by several Federal agencies. The primary goal of the System is preservation and public enjoyment of nationally significant scenic and historic trails which commemorate our nation's rich natural and cultural heritage. An excellent document was recently released giving an overview of each of these 16 trails with photographs

and short descriptions. To view this booklet, visit www.nps.gov/nts.

Do you present or lead Anza Trail programs to the public?

You may be eligible to become a National Park Service (NPS) volunteer. As an official NPS volunteer, you would have personal liability coverage while you perform your specific approved activities.

This could include public programs, staffing an information booth, research, or building/maintaining sections of the Anza Trail. The visitors you lead on programs or talk to about the Anza Trail can be counted in the official Anza Trail annual visitor statistics.

If you think you might be volunteering without knowing if you are an Anza Trail volunteer, contact the Volunteer Program Manager, Margaret Styles at (510) 817-1323 or margaret_styles@nps.gov.

Invasive Plant Species in Horse Manure

(Article adapted from the Pacific Coast Science and Learning Center Research Project Summary, July 2006. The 1775-76 Anza Expedition traveled to Alta California with 1,000 head of livestock.)

The Question: Does horse manure aid in the spread of invasive and noxious plant species in natural areas?

Fourty-two percent of threatened and endangered species in the U.S. are declining, in part, because of invasive species. Invasive plants, in particular, threaten ecological processes and cause extreme biodiversity losses in natural areas. Evidence from



Horses may introduce weed seeds into wilderness areas. Photo: NPS

previous studies has shown that non-native plant seeds germinate following digestion by large herbivores, but manure sampling techniques in those studies were not always reliable. Meticulous sampling of horse manure, along with correlation to diet, is essential for understanding impacts of horse manure in natural areas.

The Project: Monitor the spread of invasive plants through observance of horse manure samples in a laboratory setting.

Twenty San Francisco Bay area locations were chosen for the initial trial of this 2005 study. In each location, barn stalls, paddocks, and stables were visited and central portions of horse manure were sampled. The central portion was used in order to avoid contamination by wayward seeds

and to ensure accuracy of manure contents. Each of ninety manure samples was planted in 100 grams of sterile, weed free soil. The samples were then placed in a nursery that was enclosed by netting to prevent contamination from outside sources. Germinating plants were then identified by a taxonomic specialist. and crossed-checked against the California Invasive Plant Council's (Cal-IPC) list of problematic invasive species. A 2006 trial was started from samples collected in five specific National Park areas, including the Anza Trail. This trial is currently underway, and a third trial will sample manure from southern California National parks.

The Results: The collected horse manure samples contained viable seeds for invasive plants identified on the Cal-IPC's list of problematic invasive species list.

Based on these trials, it is proven that reliablysampled horse manure can harbor and potentially spread invasive plants in California's wildlands. Future trials will evaluate germination from horse manure on a regional scale throughout California.

For the full article, visit www.nps.gov/pore and search for "manure." ❖

New Website Design! www.nps.gov/juba

The National Park Service has re-designed all of their park websites, including Juan Bautista de Anza National Historic Trail. The current webpages include:

- General background information
- Maps
- Places to visit
- Anza Trail Links
- Back issues of Noticias de Anza
- Teacher information
- 1996 Comprehensive Management Plan

The website will have more pages added. If you have suggestions for the site, contact the web coordinator at margaret_styles@nps.gov or (510) 817-1323. We value your input.

4

Along the Trail

Eagle Scouts Re-mark Burned Sections of Trail

Santa Monica Mountains National Rec Area, CA April & June

Two Eagle Scouts from Troop 127 of Agoura Hills organized community members to re-mark the Anza Trail this last spring and summer. Matt Jacobson's project installed marker posts in Upper Las Virgenes Canyon Open Space Preserve in Calabasas, connecting with the Anza Trail in



Matt Grabowski

Matt Grabowski's

project repaired and replaced the trail markers after a fire burned the Cheeseboro Canyon area. Congratulations and thanks to both Matt's on your accomplishments!



Sienna, 6, proudly displays a puppet she made. Photo: Susan Corl

Tubac Center of the Arts. AZ

June, July, October
Tubac Center of the
Arts Children's
SummerArts program
included classes to
create masks and
puppets for the
upcoming October
revival of the
children's play, "How
Far Felipe!" (see pg
11). Over 80 students,
ranging in age from 6
to 15, attended the

summer arts program from Sahuarita, Green Valley, Amado, Rio Rico and Nogales. They participated in painting, mask and puppet making, fabric arts, mosaics, drama and enameling classes.

Mission Alter Stone Stolen, CA

July 31

The original altar stone from Mission San Antonio de Pala in San Diego County was stolen. It is a solid

piece of natural stone, 12 by 12 inches, that is consecrated by a bishop. This altar stone may have come from Spain. The Mission was established in 1816 and is the only



surviving Asistencia in the mission system still ministering to an Indian population. The chapel and cemetery are open to the public. Anyone with information, call local deputies at (760) 751-4400.

San Juan Bautista, CA

August

For spectacular views of San Juan Valley, wonder up the newly graded Old Stage Road, also the Anza Trail. In the late 1990s, it was an abandoned county-maintained road. Today, the commercial road building company called Graniterock has adopted the 3.8 mile recreation road. They have devoted \$50,000 from 1999-2009 for the project.



Save Juana Briones' House, CA

September 13

One of Santa Clara County's oldest homes may be bulldozed due to a recent lawsuit verdict in Palo

(continues on pg 6)

Along the Trail

(continued from pg 5)

Alto. In 1840s, Juana Briones, Anza expedition descendant, built a small adobe which has been heavily modified over the years. The current property owners applied to have it demolished in 1998, but the city denied the request because it had signed a contract with previous owners under a state historic preservation law called the Mills Act to preserve the home. Since the city did not enforce renovation restrictions on the home after the 1989 earthquake, the judge ruled the city missed their enforcement opportunity for preservation under the statute of limitations.

Calabasas Anza Heritage Association, CA Two projects underway. 1) Pursue complete renovation of the Sepulveda Adobe in Malibu Creek State Park. Built in 1863 by Pedro Alcantara Sepulveda, direct descendant of five expedition members including María Feliciana Arballo and José Bartolomé Tapia. 2) Planning for their annual "Anza en Calabazas - 1776" event for *February 25, 2007* celebrating Anza's Feb 22, 1776 local encampment.

Early California Research Databases Available Online!

Early Californian Population Project
The Huntington Library, Art Collections, and
Botanical Gardens has announced the general
public will now be able to access a database of
historical records documenting 110,000
Californians between 1769-1850. Visit
www.huntington.org.

Calendar of California Mission Documents
Includes calendars for J.Serra documents, four
volumes of the California Mission documents, and
Apostolic College. Visit www.sbmal.org and click
"Historic Documents."

George & Vivian Obern in period clothing

In Memoriam

Earl George Obern 1918-2006

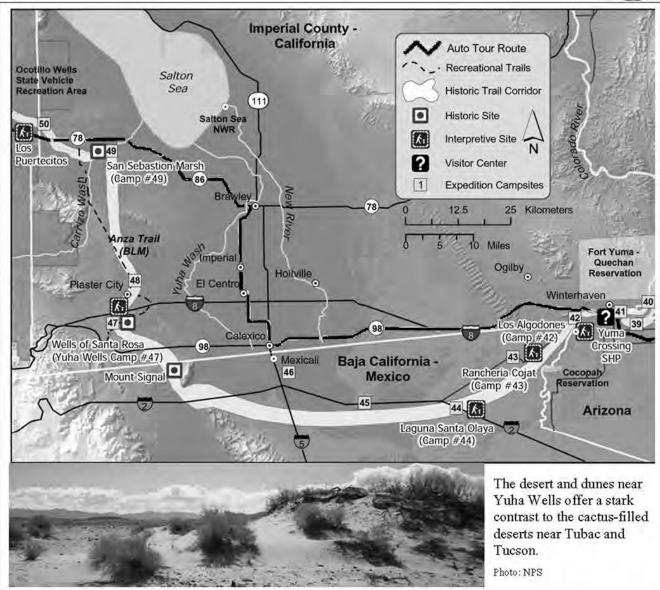
On June 19, 2006, Anza Trail enthusiast and activist, George Obern, quietly passed away in his Santa Barbara home with his beloved wife, Vivian, by his side. Two days prior, on June 17, they were recognized with a Community Service Award from the environmental studies program at UCSB, a fitting cap for a lifetime of community service.

The Oberns were involved with promoting the Anza Trail from the very beginning. In 1976, they joined the Bicentennial re-enactment of the Anza Expedition and rode their horses from Santa Barbara to San Francisco. They actively pursued marking the Anza Trail and Anza's historic campsites in their community. In addition, he was active and sometimes President of the Old Spanish Days celebrations, Santa Barbara County Riding Club, Santa Barbara County Parks Foundation, Santa Barbara County Trails Council, Santa Barbara Trust for Historic Preservation, and many, many more...all as a volunteer!

George, you will be missed by many.

Imperial County – Across the Desert to San Sebastian





Driving Directions for Auto Route

At Yuma, Arizona, the historic route dips into Baja California, Mexico, and then turns north through the California desert on Bureau of Land Management land to arrive at the San Felipe Wash. The auto route takes the driver from Yuma to the San Felipe Wash on roads well east of, but parallel to, the historic route. Follow I-8 west from Yuma to CA 98. In Calexico, turn north from CA 98 to CA 111. At Heber Road, turn west on CA 86. Turn west on CA 78 which parallels San Felipe Wash, the historic trail. The climate of this route is one of the most extreme anywhere along the Anza Trail. Summertime temperatures frequently reach over 120 degrees for extended periods of time.

Hiking/Biking Ideas

Thirty-eight miles of the Anza Trail are marked within Bureau of Land Management (BLM) lands in the Yuha Desert area east of El Centro. Always carry drinking water, and seek shade if needed. The Plaster City, and Ocotillo Wells State Vehicular Recreation Areas allow off road vehicles in designated areas. The Salton Sea National Wildlife Refuge is a great place for bird watching.

NOTICIAS DE ÁNZA 7



Father Garcés and a Native at Mission La Purisima Concepción. Photo: Ron Ory

Fandango

For December 17, 1775, Father Font writes, "... At night, with the joy at the arrival of all the people, they held a fandango here. It was somewhat discordant, and a very bold widow who came with the expedition sang some verses which were not at all nice, applauded and cheered by all the crowd...the fandango, which lasted until very late." Today, less than 10 miles away at the Salton Sea, over 30,000 white pelicans give visitors an equally exuberant and flamboyant spectacle as they migrate to the area each year. The Salton Sea International Bird Festival in February celebrates over 380 species of birds.

About Your Visit to Imperial County

Anza followed the Colorado River south into what is now Mexico. The 1775/76 colonizing expedition remained south of the present border for several days to rest before crossing the desert in three groups (plus a fourth with the cattle). They looped back into what would become the U.S. at a point southwest of El Centro. They then continued north to the San Sebastian Marsh, turned west and followed San Felipe Creek into San Diego County.

Sites of Interest

A. Mission Purísima Concepción and Expedition Camp #42

Expedition Camp #42 was just south of Pilot Knob. Along their way, Font and Anza paused at a granite bluff to view the Colorado River plain on December 4, 1775. Nearby, in 1780, Father Garcés founded Mission *Purisima Concepción*, only to have it destroyed by the *Quechan* uprising of July 1781. In the process, Father Garcés, Fernando de Rivera y Moncada, and many soldiers and settlers were killed. The mission site (32°43.833'N 114°36.937'W) is probably where the St. Thomas Indian Mission stands today (on Picacho Rd, Fort Yuma, 1 mile South of Winterhaven).

B. Santa Olalla and Expedition Camps #43-46 (Baja California)

Although these camps in Baja California are not part of the Juan Bautista de Anza National Historic Trail, they are marked as Ruta Histórica (Hwy 2). Camp #44 (Santa Olalla) was where Anza wrote a letter to Viceroy Bucareli during the 1774 expedition, telling of its difficulties and the trustworthiness of the Quechan and their chief (Palma). During the 1775/76 expedition, the second fandango was held here, and Anza wrote five letters. In one to Bucareli, he tells of two births, the one death, and the expedition's difficulties. It was here that the local natives (probably the Cocopah and Cajuenches tribes) gave the colonists fish and watermelons which Anza thought improved the health of those who were sick. It was also here that the expedition split up into three groups to cross the desert without depleting the watering holes.

C. Wells of Santa Rosa (Yuha Well) and Expedition Camps #47 and #48 The well, called Santa Rosa de las Lajas (Flat Rocks) by Anza, was used on March 8, 1774. On December 11–15, 1775, the three divisions of Anza's colonizing expedition used this site as the first good watering spot beyond the Colorado River. It is about 7 miles northwest of Mexico's Mount Signal, on the southwest side of Dunaway Rd. in the Yuha Desert. California State Historic Landmark No. 1008 plaque is found at the Eastbound Sunbeam Roadside Rest Area, between Drew and Forrester Rds., on I-8 near Seeley. The Vista de Anza Historical Marker is found off Hwy 98 northeast of Calexico, 6 miles south of Coyote Wells. Camp #48 was near the Plaster City OHV (Off-Highway Vehicle) area.

D. San Sebastián Marsh/San Felipe Creek and Expedition Camp #49
San Sebastián Marsh is the site of prehistoric villages and represented a stable water source in the desert environment. It was a campsite for both the 1774 and 1775–76 expeditions. Named for Anza's Indian guide, Sebastián Tarabal, it is located 18 miles northeast of Westmoreland in the vicinity of the junction of state highways 86 and 78. Ironically, the nearby Salton Sea, formed when a canal broke in 1905, is today a 35 mile long desert oasis and includes a National Wildlife Refuge.

8 Noticias de Anza

Learning On The Trail in Imperial County

Questions on the Trail

Sebastián Tarabal was an American Indian from Baja California who accompanied Portolá on his 1769 expedition. He was later taken to Mission San Gabriel. He escaped with his wife and another native across the desert, reaching a frontier outpost of New Spain while Anza was preparing to leave for his 1774 expedition. Anza took Sebastián along



with him as a guide. For his help in crossing the treacherous desert, Anza named camp #49 after him. Anza took Sebastián with him again on this 1775-76 expedition, and Sebastián later accompanied Father Garcés on a remarkable trek to California through the Mojave Desert and the Sierras during the same year. Anza called him *el Peregrino*, the traveler/pilgrim. Question: Name one American Indian who might be honored in the Anza Trail Logo. From Yuma county, name another.



Tiles outside Pacific House in Monterey. Photo: Greg Smestad

On the CD: Desert Fandangos

Cattle on the move (recorded on a Sinaloa Cattle Drive); Chacona, "To the Good Life" by Juan Arañés (guitar); Music for the Fandango: El Minuet de Cuatro (guitar)

The campsite for December 6-8, 1775 was at Santa Olalla south of Imperial County in *Baja California*. When the herd of cattle caught the sight and smell of the water at their destination, they rushed for the water to drink. It was here that the second Fandango was held. It was also where Anza decided to divide the march through the desert into three groups, plus a fourth consisting of the *vaqueros* and the cattle.

The diaries do not record the music played during the Fandangos. One can be sure that it did not include the same religious music mentioned by Father Font. Perhaps the highly popular Chacona, used in plays and in the theatre in Spain during from the 16th century onward, was imitated on whatever instruments were available. After they crossed the desert, the third Fandango (December 17) was held at San Sebastián, a camp named after Anza's Indian guide, Sebastián Tarabal. Font later censures the young widow Feliciana Arballo here for the lyrics of a song she sang while dancing.

Additional Resources

St. Thomas Indian Mission

– Indian Hill on Picacho
Rd., Winterhaven, CA
92283;

tel.: 760-572-0992

Fort Yuma
Quechan Nation —
P.O. Box 1899,
Yuma, AZ 85366;
tel.: 760-572-0213;
web:
itcaonline.com/tribes_quechan.html

Remember that entering the U.S. or Mexico without using a port of entry is dangerous and illegal. For example, use the Port of Entry at Mexicali or Algadones = tel: 760-572-0089, and tel.:760-768-2330, web: customs.gov

Cocopah Indian
Reservation – County 15th
and Avenue G, Somerton
AZ 85350;
tel.: 928-627-1992,
web: cocopah.com

BLM El Centro Field Office –1661 South Fourth St., El Centro, CA 92243; tel.: 760-337-4400, web: ca.blm.gov/elcentro/

Salton Sea National Wildlife Refuge – 906 West Sinclair Rd., Calipatria, CA 92233-9744; tel.: 760-348-5278, web: http://pacific.fws.gov/refuges/

NOTICIAS DE ÁNZA

Books for Sale


Changes in Landscape: The Beginnings of Horticulture in the California Missions by Michael R. Hardwick

(Excerpt from promotional brochure)

"Long before Europeans mapped the region, California's tallest mountains, largest lakes, longest rivers and oldest trees all had names. What was labeled wilderness by European explorers was a human homeland for Native Americans. Native peoples gathered wild plants for their harvests. They regularly burned the landscape to rejuvenate it.

Introduction of the agriculture through the California Missions changed the ecosystem...Natural plantings gave way to introduced ones, and livestock grazing facilitated dispersal of introduced plants...Franciscans introduced agriculture in an attempt to make Missions self-supporting...Missions located on the coast became experimental stations for horticulture as ships brought plants to them...

The Secularization Act of 1833 changed all of this. Newly-granted ranches focused on livestock. Mission communities disintegrated and horticulture fostered by them. California landscape changed, again...Mission Santa Bárbara...is propagating and preserving heirloom plants that grew at the Missions...[It] is a living museum and a resource for those interested in restoring original Mission plant communities." •



Available from publisher

Trade paperback ISBN: 1-891030-558 \$15.00 156 pp, 2nd edition Paragon Agency P.O. Box 1281 Orange, CA 92856 (714) 771-0652 www.specialbooks.com

Also at www.bordersstores.com

Los Californianos Publications

Antepasados, Vol. XI: A Guide to the Juan Bautista de Anza National Historic Trail by Greg Bernal-Mendoza Smestad \$22.06 128 pages and CD See sample pages of Imperial County in this newsletter (pp. 7-9)

For more information or to order, visit www.loscalifornianos.org/publications.htm

Great for a resource library!

Antepasados, Vol. XII: The Juan
Bautista de Anza - Fernando de Rivera
y Moncada Letters of 1775-1776:
Personalities in Conflict
by Donald T. Garate
\$37.00

\$37.00 282 pages



October

15 Peralta Hacienda Historical Park Grand Opening: Oakland, CA

Noon-5:00 pm

2465 34th Avenue, Oakland, CA 94601

Activities will include outdoor exhibits, children's crafts, live entertainment, costumed interpreters, tours of the restored 1870 Peralta House, indigenous peoples' ceremonies, and more. The park will unveil a 100 ft. long by 3 ft. thick adobe wall commemorating the Peralta Family rancho, the first European built structure in the East Bay. (510) 532-9142 or www.peraltahacienda.org. (NPS Anza Trail staff)

21-22 Anza Days: Tubac Presidio State Historic Park, AZ

10:00-4:00pm

Annual celebration of Anza's trek from Tubac to San Francisco and 50th anniversary of Arizona State Parks. A living history event of the Indian, Mexican, and Spanish Colonial periods. Enjoy "Los Tubaquenos," military demonstrations, folkloric dancers, ethnic music, and children's activities, including the play revival of "How Far Felipe!" For information, call (520) 398-2252 or www.azstateparks.com/Parks/parkhtml/tubac.html (NPS AnzaTrail staff)

November

5 Price Historical Park Ice Cream Social and Mini Pow Wow: Pismo Beach, CA Noon-4:00 pm

Family fun, ice cream, food, music, drumming, dancing. Old West attire encouraged. Kids and adults in Western, Pioneer, Victorian, Native American, Vaquero & Vaquera outfits. Prizes and raffle drawing to benefit historical preservation. Admission free. For more information, call Gabriel Miossi at 773-2875 or visit www.pricehictoricalpark.org

18 Founder's Day Fandango: Historic Bernal Ranch, CA

11:00-3:00 pm

Santa Clara County Parks - Santa Teresa Park, 260 Bernal Rd, San Jose, CA 95119

Celebrate the 230th anniversary of the founding of San Jose with a rancho-style fandango. Join us for a celebration of dancing and demonstrations with hands on activities for all ages to commemorate our founders' contributions to the history of our area and the vibrancy of our community. For information, call (408) 846-5632. (NPS Anza Trail staff)

19 Founder's Day Celebration: Luis Maria Peralta Adobe, CA

Noon-5:00 pm

175 West St. John Street, San Jose, CA 95110

A free public celebration marking the founding of El Pueblo de San José de Guadalupe on November 29, 1777. Enjoy costumed interpreters, music and dance, cooking demonstrations, exhibits and hands-on activities for kids of all ages. For information, call (408) 918-1050 or visit www.historysanjose.org.

December & January No anuncios

See your announcement here! Send to margaret_styles@nps.gov.

NOTICIAS DE ÂNZA

Noticias de Anza

The Newsletter of the Juan Bautista de Anza National Historic Trail

> One of 23 National Trails A Millennium Trail

National Park Service

1111 Jackson Street, Suite 700 Oakland, California 94607 Attention: Stanley Bond Address Correction Requested



Printed on recycled paper



Last Issue...

...if you received a 'request address update letter' and did not respond. Not everyone received a letter. To check your status, contact us at (510)817-1323 or www.nps.gov/juba.

The National Park Service cares for the special places saved by the American people so that all may experience our heritage.

View from the Anza Trail





Soldados from the Royal Presidio of Santa Barbara opened the 2006 Fiesta Pequeña with a musket salute in Santa Barbara, California. The event was staged on the steps of the Old Mission Santa Barbara, as it was in colonial times. Authentic period flintlock muskets were used. From left to right: R.C. Ruiz (drummer), J. E. Martinez (Lt. Ortega), M. Hardwick, D. Martinez, B. Valenzuela, J. Ramero, and M. Aberle. Photo: Santa Barbara News Press, Aug 6, 2006